

Contract No. HY/2011/03

Hong Kong-Zhuhai-Macao Bridge Hong Kong Link Road Section between Scenic Hill and Hong Kong Boundary Crossing Facilities

Quarterly EM&A Report No. 49 (September to November 2024)

03 February 2025

**Revision 0** 

**Main Contractor** 







## **Contents**

## **Executive Summary**

1	Introduction	1
1.1	Basic Project Information	1
1.2	Project Organisation	1
1.3	Construction Programme	1
1.4	Construction Works Undertaken During the Reporting Period	2
2	EM&A Requirement	3
2.1	Summary of EM&A Requirements	3
2.2	Action and Limit Levels	4
2.3	Event Action Plans	5
2.4	Mitigation Measures	5
3	Environmental Monitoring and Audit	6
3.1	Implementation of Environmental Measures	6
3.2	Air Quality Monitoring Results	6
3.3	Noise Monitoring Results	7
3.4	Water Quality Monitoring Results	7
3.5	Dolphin Monitoring Results	8
3.6	Mudflat Monitoring Results	. 16
3.7	Solid and Liquid Waste Management Status	. 34
3.8	Environmental Licenses and Permits	. 34
4	Environmental Complaint and Non-compliance	. 35
4.1	Environmental Exceedances	. 35
4.2	Summary of Environmental Complaint, Notification of Summons and Successful Prosecution	35
5	Comments, Recommendations and Conclusion	. 36
5.1	Comments	. 36
5.2	Recommendations	. 36
5.3	Conclusions	. 36

## **Figures**

Figure 1.1 Location of the Site

Figure 2.1 **Environmental Monitoring Stations** 

Figure 2.2 Transect Line Layout in Northwest and Northeast Lantau Survey Areas

# **Appendices**

Appendix A	Environmental Management Structure
Appendix B	Construction Programme
Appendix C	Location of Works Areas
Appendix D	Event and Action Plan
Appendix E	Implementation Schedule of Environmental Mitigation Measures
Appendix F	Site Audit Findings and Corrective Actions
Appendix G	Air Quality Monitoring Data and Graphical Plots
Appendix H	Noise Monitoring Data and Graphical Plots
Appendix O	Water Quality Monitoring Data and Graphical Plots
Appendix J	Dolphin Monitoring Results
Appendix K	Waste Flow Table
Appendix L	Summary of Environmental Licenses and Permits
Appendix M	Record of "Notification of Environmental Quality Limit Exceedances" and Record of "Notification of
	Summons and Prosecutions"
Appendix N	Cumulative Statistics on Complaints
Appendix O	Mudflat Monitoring Results

#### **Executive Summary**

The Hong Kong-Zhuhai-Macao Bridge (HZMB) Hong Kong Link Road (HKLR) serves to connect the HZMB Main Bridge at the Hong Kong Special Administrative Region (HKSAR) Boundary and the HZMB Hong Kong Boundary Crossing Facilities (HKBCF) located at the north eastern waters of the Hong Kong International Airport (HKIA).

The HKLR project has been separated into two contracts. They are Contract No. HY/2011/03 Hong Kong-Zhuhai-Macao Bridge Hong Kong Link Road-Section between Scenic Hill and Hong Kong Boundary Crossing Facilities (hereafter referred to as the Contract) and Contract No. HY/2011/09 Hong Kong-Zhuhai-Macao Bridge Hong Kong Link Road-Section between HKSAR Boundary and Scenic Hill.

China State Construction Engineering (Hong Kong) Ltd. was awarded by Highways Department as the Contractor to undertake the construction works of Contract No. HY/2011/03. The main works of the Contract include land tunnel at Scenic Hill, tunnel underneath Airport Road and Airport Express Line, reclamation and tunnel to the east coast of the Airport Island, at-grade road connecting to the HKBCF and highway works of the HKBCF within the Airport Island and in the vicinity of the HKLR reclamation. The Contract is part of the HKLR Project and HKBCF Project, these projects are considered to be "Designated Projects", under Schedule 2 of the Environmental Impact Assessment (EIA) Ordinance (Cap 499) and EIA Reports (Register No. AEIAR-144/2009 and AEIAR-145/2009) were prepared for the Project. The current Environmental Permit (EP) EP-352/2009/D for HKLR and EP-353/2009/K for HKBCF were issued on 22 December 2014 and 11 April 2016, respectively. These documents are available through the EIA Ordinance Register. The construction phase of Contract was commenced on 17 October 2012.

BMT Hong Kong Limited was appointed by the Contractor to implement the Environmental Monitoring & Audit (EM&A) programme for the Contract in accordance with the Updated EM&A Manual for HKLR (Version 1.0) and provided environmental team services to the Contract until 31 July 2020.

Meinhardt Infrastructure and Environment Limited has been appointed by the Contractor to implement the Environmental Monitoring & Audit (EM&A) programme for the Contract in accordance with the Updated EM&A Manual for HKLR (Version 1.0) and provide environmental team services to the Contract with effective from 1 August 2020.

Ramboll Hong Kong Limited was employed by HyD as the Independent Environmental Checker (IEC) and Environmental Project Office (ENPO) for the Project until 30 September 2022.

ANewR Consulting Limited has been employed by HyD as the Independent Environmental Checker (IEC) and Environmental Project Office (ENPO) for the Project with effective from 1 October 2022.

This is the forty-ninth Quarterly EM&A report for the Contract which summarizes the monitoring results and audit findings of the EM&A programme during the reporting period from 1 September 2024 to 30 November 2024.

#### **Environmental Monitoring and Audit Progress**

The EM&A programme were undertaken in accordance with the Updated EM&A Manual for HKLR (Version 1.0). A summary of the monitoring activities during this reporting period is presented as below:

Monitoring Activity		Monitoring Date			
		September 2024	October 2024	November 2024	
	1-hr TSP at AMS5	4, 10, 16, 20 and 26	2, 8, 14, 17, 23 and 29	4, 8, 14, 20 and 26	
	1-hr TSP at AMS6	4, 10, 16, 20 and 26	2, 8, 14, 17, 23 and 29	4, 8, 14, 20 and 26	
Air Quality	24-hr TSP at AMS5	3, 9, 13, 19 and 25	2, 7, 10, 16, 23 and 28	1, 7, 13, 19, 25 and 29	
	24-hr TSP at AMS6	3, 9, 13, 19 and 27	2, 7, 14, 16 and 22	13, 19, 25 and 29	

Monitoring Activity	Monitoring Date			
Monitoring Activity	September 2024	October 2024	November 2024	
Noise	4, 10, 16 and 25	2, 8, 14, 23 and 29	4, 14, 20 and 26	
Water Quality	2, 4, 9, 11, 13, 16, 18, 20, 23, 25, 27 and 30	2, 4, 7, 9, 11, 14, 16, 18, 21, 23, 25, 28 and 30	1, 4, 6, 8, 11, 15, 18, 20, 22, 25, 27 and 29	
Chinese White Dolphin	4, 10, 12 and 16	3, 8, 10 and 14	4, 8, 15 and 18	
Mudflat Monitoring (Ecology)	1, 2 and 3	-	-	
Mudflat Monitoring (Sedimentation rate)	16	-	-	
Site Inspection	5, 11, 19 and 27	2, 9, 16, 25 and 30	6, 13, 20 and 29	

#### Remarks:

- The existing air quality monitoring location AMS6 Dragonair / CNAC (Group)Building (HKIA) was handed over to Airport Authority Hong Kong on 31 March 2021. 1-hr and 24-hr TSP monitoring at AMS6 was temporarily suspended starting from 1 April 2021 and resumed on 7 August 2024.
- 2) 24-hr TSP monitoring results on 3 September, 9 September and 13 September at AMS6 were voided due to unstable electricity supply on site. The 24-hr TSP monitoring on 25 September 2024 was interrupted due to unstable electricity supply on site. Remeasurement was reconducted on 27 September 2024.
- 3) Due to unstable electricity supply, 24-hr TSP monitoring at AMS5 and AMS6 on 1 October 2024 have been rescheduled to 2 October 2024.
- 4) Due to unstable electricity supply, 24-hr TSP monitoring at AMS6 on 10 October 2024 has been rescheduled to 14 October 2024.
- 5) Due to equipment malfunction, 24-hr TSP monitoring at AMS5 on 22 October 2024 has been rescheduled to 23 October 2024.
- 6) Due to equipment malfunction, 24-hr TSP monitoring results at AMS6 on 28 October 2024 has been voided.
- 7) Due to equipment malfunction, 24-hr TSP monitoring at AMS6 on 1 and 7 November 2024 has been cancelled. 24-hr TSP at AMS6 has been resumed on 13 November 2024.
- 8) Due to Strong Wind Signal No.3, the water quality monitoring for mid-flood tide on 13 November 2024 will be cancelled and no substitute monitoring will be conducted.

The access to the WQM station SR4(N2) (Coordinate: E814688, N817996) is being blocked by the silt curtains of the Tung Chung New Town Extension (TCNTE) project. Water quality monitoring has been temporarily conducted at alternative stations, namely SR4(N3) (Coordinate: E814779, N818032) until 1 March 2023. Proposal for permanently relocating the SR4(N2) was approved by EPD on 3 March 2023. The water quality monitoring has been conducted at stations SR4(N3) since 3 March 2023.



#### **Breaches of Action and Limit Levels**

A summary of environmental exceedances for this reporting period is as follows:

Environmental Monitoring Parameters		Action Level (AL)	Limit Level (LL)
Air Quality	1-hr TSP	0	0
Air Quality	24-hr TSP	0	0
Noise L <sub>eq (30 min)</sub>		0	0
	Suspended solids level (SS)	0	0
Water Quality	Turbidity level	0	0
	Dissolved oxygen level (DO)	0	0
Dolphin Monitoring	Quarterly Analysis (September 2024 to November 2024)	0	1

The Environmental Team investigated all exceedance and found that they were not project related.

All investigation report for exceedance of the Contract has been submitted to ENPO/IEC for comments and/or follow up to identify whether the exceedances occurred related to other HZMB contracts.

### **Implementation of Mitigation Measures**

Site inspections were carried out to monitor the implementation of proper environmental pollution control and mitigation measures for the Project. Potential environmental impacts due to the construction activities were monitored and reviewed.

#### **Complaint Log**

There was no complaints received in relation to the environmental impacts during this reporting period.

### **Notifications of Summons and Prosecutions**

There were no notifications of summons or prosecutions received during this reporting period.

### **Reporting Changes**

This report has been developed in compliance with the reporting requirements for the subsequent EM&A reports as required by the Updated EM&A Manual for HKLR (Version 1.0).

The proposal for the change of Action Level and Limit Level for suspended solid and turbidity was approved by EPD on 25 March 2013.

The revised Event and Action Plan for dolphin monitoring was approved by EPD on 6 May 2013.

The original monitoring station at IS(Mf)9 (Coordinate: 813273E, 818850N) was observed inside the perimeter silt curtain of Contract HY/2010/02 on 1 July 2013, as such the original impact water quality monitoring location at IS(Mf)9 was temporarily shifted outside the silt curtain. As advised by the Contractor of HY/2010/02 in August 2013, the perimeter silt curtain was shifted to facilitate safe anchorage zone of construction barges/vessels until end of 2013 subject to construction progress. Therefore, water quality monitoring station IS(Mf)9 was shifted to 813226E and 818708N since 1 July 2013. According to the water quality monitoring team's observation on 24 March 2014, the original monitoring location of IS(Mf)9 was no longer enclosed by the perimeter silt curtain of Contract HY/2010/02. Thus, the impact water quality monitoring works at the original monitoring location of IS(Mf)9 has been resumed since 24 March 2014.

Transect lines 1, 2, 7, 8, 9 and 11 for dolphin monitoring have been revised due to the obstruction of the permanent structures associated with the construction works of HKLR and the southern viaduct of TM-CLKL, as well as provision of adequate buffer distance from the Airport Restricted Areas. The EPD

issued a memo and confirmed that they had no objection on the revised transect lines on 19 August 2015.

The water quality monitoring stations at IS10 (Coordinate: 812577E, 820670N) and SR5 (811489E, 820455N) are located inside Hong Kong International Airport (HKIA) Approach Restricted Areas. The previously granted Vessel's Entry Permit for accessing stations IS10 and SR5 were expired on 31 December 2016. During the permit renewing process, the water quality monitoring location was shifted to IS10(N) (Coordinate: 813060E, 820540N) and SR5(N) (Coordinate: 811430E, 820978N) on 2, 4 and 6 January 2017 temporarily. The permit has been granted by Marine Department on 6 January 2017. Thus, the impact water quality monitoring works at original monitoring location of IS10 and SR5 has been resumed since 9 January 2017.

Transect lines 2, 3, 4, 5, 6 and 7 for dolphin monitoring have been revised and transect line 24 has been added due to the presence of a work zone to the north of the airport platform with intense construction activities in association with the construction of the third runway expansion for the Hong Kong International Airport. The EPD issued a memo and confirmed that they had no objection on the revised transect lines on 28 July 2017. The alternative dolphin transect lines are adopted starting from August's dolphin monitoring.

A new water quality monitoring team has been employed for carrying out water quality monitoring work for the Contract starting from 23 August 2017. Due to marine work of the Expansion of Hong Kong International Airport into a Three-Runway System (3RS Project), original locations of water quality monitoring stations CS2, SR5 and IS10 are enclosed by works boundary of 3RS Project. Alternative impact water quality monitoring stations, naming as CS2(A), SR5(N) and IS10(N) was approved on 28 July 2017 and were adopted starting from 23 August 2017 to replace the original locations of water quality monitoring for the Contract.

The role and responsibilities as the ET Leader of the Contract was temporarily taken up by Mr Willie Wong instead of Ms Claudine Lee from 25 September 2017 to 31 December 2017.

The topographical condition of the water monitoring stations SR3 (Coordinate: 810525E, 816456N), SR4 (Coordinate: 814760E, 817867N), SR10A (Coordinate: 823741E, 823495N) and SR10B (Coordinate: 823686E, 823213N) cannot be accessed safely for undertaking water quality monitoring. The water quality monitoring has been temporarily conducted at alternative stations, namely SR3(N) (Coordinate 810689E, 816591N), SR4(N) (Coordinate: 814705E, 817859N) and SR10A(N) (Coordinate: 823644E, 823484N) since 1 September 2017. The water quality monitoring at station SR10B was temporarily conducted at Coordinate: 823683E, 823187N on 1, 4, 6, 8 September 2017 and has been temporarily fine-tuned to alternative station SR10B(N2) (Coordinate: 823689E, 823159N) since 11 September 2017. Proposal for permanently relocating the aforementioned stations was approved by EPD on 8 January 2018.

The works area WA5 was handed over to other party on 22 June 2013.

According to latest information received in July 2018, the works area WA7 was handed over to other party on 28 February 2018 instead of 31 January 2018.

Original WQM stations IS8 and SR4(N) are located within the active work area of TCNTE project and the access to the WQM stations IS8 (Coordinate: E814251, N818412) and SR4(N) (Coordinate: E814705, N817859) are blocked by the silt curtains of the Tung Chung New Town Extension (TCNTE) project. Alternative monitoring stations IS8(N) (Coordinate: E814413, N818570) and SR4(N2) (Coordinate: E814688, N817996) are proposed to replace the original monitoring stations IS8 and SR4(N). Proposal for permanently relocating the aforementioned stations was approved by EPD on 20 August 2019. The water quality monitoring has been conducted at stations IS8(N) and SR4(N2) on 21 August 2019.

There were no marine works conducted by Contract No. HY/2011/03 since July 2019. A proposal for temporary suspension of marine related environmental monitoring (water quality monitoring and dolphin monitoring for the Contract No. HY/2011/03) was justified by the ET leader and verified by IEC in mid of September 2019 and it was approved by EPD on 24 September 2019. Water quality monitoring and dolphin monitoring for the Contract will not be conducted starting from 1 October 2019 until marine works (i.e. toe loading removal works) be resumed. As discussed with Contract No. HY/2012/08, they will take up the responsibility from Contract No. HY/2011/03 for the dolphin monitoring works starting from 1 October 2019.



According to information received in January 2020, the works area WA3 and WA4 were handed over to Highways Department on 23 December 2019 and 14 March 2019 respectively.

The role and responsibilities as the IEC of the Contract has been taken up by Mr. Manson Yeung instead of Mr. Ray Yan since 18 May 2020.

Mr. Leslie Leung was Environmental Team Leader of the Contract for July 2020. The role and responsibilities as the Environmental Team Leader of the Contract has been taken up by Ms. Claudine Lee with effective from 1 August 2020.

The existing air quality monitoring location AMS6 – Dragonair / CNAC (Group) Building (HKIA) was handed over to Airport Authority Hong Kong on 31 March 2021. 1-hr and 24-hr air quality monitoring at AMS6 was temporarily suspended starting from 1 April 2021 and resumed on 7 August 2024. Average flow rate is used for calculation of 24-hr air quality results of AMS6 in August 2024 due to unstable electricity supply on site.

The role and responsibilities as the IEC of the Contract has been taken up by Mr Brian Tam instead of Mr Manson Yeung since 12 April 2021.

The role and responsibilities as the IEC of the Contract has been taken up by Mr Adi Lee instead of Mr Brian Tam since 3 May 2022.

The role and responsibilities as the IEC of the Contract has been taken up by Mr Brian Tam instead of Mr Adi Lee since 25 July 2022.

The role and responsibilities as the ENPO Leader of the Contract has been taken up by Mr Louis Kwan from ANewR Consulting Limited instead of Mr H.Y. Hui from Ramboll Hong Kong Limited Since 1 October 2022.

The role and responsibilities as the IEC of the Contract has been taken up by Mr James Choi from ANewR Consulting Limited instead of Mr Brian Tam from Ramboll Hong Kong Limited since 1 October 2022



#### 1 Introduction

### 1.1 Basic Project Information

- 1.1.1 The Hong Kong-Zhuhai-Macao Bridge (HZMB) Hong Kong Link Road (HKLR) serves to connect the HZMB Main Bridge at the Hong Kong Special Administrative Region (HKSAR) Boundary and the HZMB Hong Kong Boundary Crossing Facilities (HKBCF) located at the north eastern waters of the Hong Kong International Airport (HKIA).
- 1.1.2 The HKLR project has been separated into two contracts. They are Contract No. HY/2011/03 Hong Kong-Zhuhai-Macao Bridge Hong Kong Link Road-Section between Scenic Hill and Hong Kong Boundary Crossing Facilities (hereafter referred to as the Contract) and Contract No. HY/2011/09 Hong Kong-Zhuhai-Macao Bridge Hong Kong Link Road-Section between HKSAR Boundary and Scenic Hill.
- 1.1.3 China State Construction Engineering (Hong Kong) Ltd. was awarded by Highways Department (HyD) as the Contractor to undertake the construction works of Contract No. HY/2011/03. The Contract is part of the HKLR Project and HKBCF Project, these projects are considered to be "Designated Projects", under Schedule 2 of the Environmental Impact Assessment (EIA) Ordinance (Cap 499) and EIA Reports (Register No. AEIAR-144/2009 and AEIAR-145/2009) were prepared for the Project. The current Environmental Permit (EP) EP-352/2009/D for HKLR and EP-353/2009/K for HKBCF were issued on 22 December 2014 and 11 April 2016, respectively. These documents are available through the EIA Ordinance Register. The construction phase of Contract was commenced on 17 October 2012. The works area WA5 and WA7 were handed over to other party on 22 June 2013 and 28 February 2018 respectively. The works area WA3 and WA4 were handed over to Highways Department on 23 December 2019 and 14 March 2019 respectively. Figure 1.1 shows the project site boundary. The works areas are shown in Appendix C.
- 1.1.4 BMT Hong Kong Limited was appointed by the Contractor to implement the EM&A programme for the Contract in accordance with the Updated EM&A Manual for HKLR (Version 1.0) and provided environmental team services to the Contract until 31 July 2020.
- 1.1.5 Meinhardt Infrastructure and Environment Limited has been appointed by the Contractor to implement the Environmental Monitoring & Audit (EM&A) programme for the Contract in accordance with the Updated EM&A Manual for HKLR (Version 1.0) and provide environmental team services to the Contract with effective from 1 August 2020. Ramboll Hong Kong Limited was employed by HyD as the Independent Environmental Checker (IEC) and Environmental Project Office (ENPO) for the Project until 30 September 2022. ANewR Consulting Limited has been appointed by HyD as the Independent Environmental Checker (IEC) and Environmental Project Office (ENPO) for the Project since 1 October 2022. The project organization with regard to the environmental works is provided in **Appendix A**.
- 1.1.6 This is the forty-ninth Quarterly Environmental Monitoring and Audit (EM&A) report for the Contract which summarizes the monitoring results and audit findings of the EM&A programme during the reporting period from 1 September 2024 to 30 November 2024.

### 1.2 **Project Organisation**

1.2.1 The project organization structure and lines of communication with respect to the on-site environmental management structure with the key personnel contact names and numbers are shown in **Appendix A**.

### 1.3 Construction Programme

1.3.1 A copy of the Contractor's construction programme is provided in **Appendix B**.





# 1.4 Construction Works Undertaken During the Reporting Period

1.4.1 A summary of the construction activities undertaken during this reporting period is shown in **Table 1.1.** The works areas of the Contract are showed in **Appendix C**.

Table 1.1 Construction Activities during Reporting Period

Description of Activities	Site Area
Removal of Temporary Toe Loading Platform	Portion X



#### 2 EM&A Requirement

## 2.1 Summary of EM&A Requirements

- 2.1.1 The EM&A programme requires environmental monitoring of air quality, noise, water quality, dolphin monitoring and mudflat monitoring as specified in the approved EM&A Manual.
- 2.1.2 A summary of Impact EM&A requirements is presented in **Table 2.1**. The locations of air quality, noise and water quality monitoring stations are shown as in **Figure 2.1**. The transect line layout in Northwest and Northeast Lantau Survey Areas is presented in **Figure 2.2**.

Table 2.1 Summary of Impact EM&A Requirements

		-		
Environmental Monitoring	Description	Monitoring Station	Frequencies	Remarks
Air Quality	1-hr TSP	AMS 5 & AMS 6	At least 3 times every 6 days	While the highest dust impact was expected.
7 iii Quality	24-hr TSP	ANNO O CA ALIVIO O	At least once every 6 days	
Noise	L <sub>eq</sub> (30mins), L <sub>10</sub> (30mins) and L <sub>90</sub> (30mins)	NMS 5	At least once per week	Daytime on normal weekdays (0700-1900 hrs).
Water Quality	<ul> <li>Depth</li> <li>Temperature</li> <li>Salinity</li> <li>Dissolved Oxygen (DO)</li> <li>Suspended Solids (SS)</li> <li>DO Saturation</li> <li>Turbidity</li> <li>pH</li> </ul>	Impact Stations: IS5, IS(Mf)6, IS7, IS8/IS8(N), IS(Mf)9 & IS10(N), Control/Far Field Stations: CS2(A) & CS(Mf)5, Sensitive Receiver Stations: SR3(N), SR4(N)/ SR4(N2), SR5(N), SR10A(N) & SR10B(N2)	Three times per week during mid-ebb and mid-flood tides (within ± 1.75 hour of the predicted time)	3 (1 m below water surface, mid-depth and 1 m above sea bed, except where the water depth is less than 6 m, in which case the mid-depth station may be omitted. Should the water depth be less than 3 m, only the mid-depth station will be monitored).
Dolphin	Line-transect Methods	Northeast Lantau survey area and Northwest Lantau survey area	Twice per month	
Mudflat	Horseshoe crabs, seagrass beds, intertidal soft shore communities, sedimentation rates and water quality	San Tau and Tung Chung Bay	Once every 3 months	

#### Remarks:

<sup>1)</sup> Original WQM stations IS8 and SR4(N) are located within the active work area of TCNTE project and the access to the WQM stations IS8 (Coordinate: E814251, N818412) and SR4(N) (Coordinate: E814705, N817859) are blocked by the silt curtains of the Tung Chung New Town Extension (TCNTE) project. Alternative monitoring stations IS8(N) (Coordinate: E814413, N818570) and SR4(N2) (Coordinate: E814688, N817996) are proposed to replace the original monitoring stations IS8 and SR4(N).

Proposal for permanently relocating the aforementioned stations was approved by EPD on 20 August 2019. The water quality monitoring has been conducted at stations IS8(N) and SR4(N2) on 21 August 2019.

2) The access to the WQM station SR4(N2) (Coordinate: E814688, N817996) is being blocked by the silt curtains of the Tung Chung New Town Extension (TCNTE) project. Water quality monitoring has been temporarily conducted at alternative stations, namely SR4(N3) (Coordinate: E814779, N818032) until 1 March 2023. Proposal for permanently relocating the SR4(N2) was approved by EPD on 3 March 2023. The water quality monitoring has been conducted at stations SR4(N3) since 3 March 2023.

## 2.2 Action and Limit Levels

#### 2.2.1 **Table 2.2** presents the Action and Limit Levels for the 1-hour TSP, 24-hour TSP and noise level.

Table 2.2 Action and Limit Levels for 1-hour TSP, 24-hour TSP and Noise

Environmental Monitoring	Parameters	Monitoring Station	Action Level	Limit Level
	1-hr TSP	AMS 5	352 μg/m³	500 ug/m³
Air Quality	1-111 13F	AMS 6	360 μg/m <sup>3</sup>	500 μg/m <sup>3</sup>
Air Quality	24-hr TSP	AMS 5	164 μg/m³	260 ug/m³
	24-11 13P	AMS 6	173 μg/m³	260 μg/m³
Noise	Leq (30 min)	NMS 5	When one documented complaint is received	75 dB(A)

### 2.2.2 The Action and Limit Levels for water quality monitoring are given as in Table 2.3.

Table 2.3 Action and Limit Levels for Water Quality

Parameter (unit)	Water Depth	Action Level	Limit Level
Dissolved Oxygen	Surface and Middle	5.0	4.2 except 5 for Fish Culture Zone
(mg/L)	Bottom	4.7	3.6
		27.5 or 120% of upstream control station's turbidity at the same tide of the same day;	47.0 or 130% of turbidity at the upstream control station at the same tide of same day;
Turbidity (NTU)	Depth average	The action level has been amended to "27.5 <b>and</b> 120% of upstream control station's turbidity at the same tide of the same day" since 25 March 2013.	The limit level has been amended to "47.0 <b>and</b> 130% of turbidity at the upstream control station at the same tide of same day" since 25 March 2013.
Suspended Solid (SS) (mg/L)	Depth average	23.5 or 120% of upstream control station's SS at the same tide of the same day;  The action level has been amended to "23.5 <b>and</b> 120% of upstream control station's SS at the same tide of the same day" since 25 March 2013.	34.4 or 130% of SS at the upstream control station at the same tide of same day and 10mg/L for Water Services Department Seawater Intakes;  The limit level has been amended to "34.4 and 130% of SS at the upstream control station at the same tide of same day and 10mg/L for Water Services Department Seawater Intakes" since 25 March 2013

Notes:





- (1) Depth-averaged is calculated by taking the arithmetic means of reading of all three depths.
- (2) For DO, non-compliance of the water quality limit occurs when monitoring result is lower that the limit.
- (3) For SS & turbidity non-compliance of the water quality limits occur when monitoring result is higher than the limits.
- (4) The change to the Action and limit Levels for Water Quality Monitoring for the EM&A works was approved by EPD on 25 March 2013. Therefore, the amended Action and Limit Levels are applied for the water monitoring results obtained on and after 25 March 2013.
- 2.2.3 The Action and Limit Levels for dolphin monitoring are shown in Tables 2.4 and 2.5.

Table 2.4 Action and Limit Level for Dolphin Impact Monitoring

	North Lan	tau Social Cluster
	NEL	NWL
Action Level	STG < 70% of baseline & ANI < 70% of baseline	STG < 70% of baseline & ANI < 70% of baseline
Limit Level	STG < 40% of baseline & ANI < 40% of baseline	

#### Remarks:

- (1) STG means quarterly average encounter rate of number of dolphin sightings.
- (2) ANI means quarterly average encounter rate of total number of dolphins.
- (3) For North Lantau Social Cluster, AL will be triggered if either NEL or NWL fall below the criteria; LL will be triggered if both NEL and NWL fall below the criteria.

Table 2.5 Derived Value of Action Level (AL) and Limit Level (LL)

	North Lantau Social Cluster		
	NEL NWL		
Action Level	STG < 4.2 & ANI < 15.5	STG < 6.9 & ANI < 31.3	
Limit Level	(STG < 2.4 & ANI < 8.9) a	and (STG < 3.9 & ANI < 17.9)	

#### Remarks:

- (1) STG means quarterly average encounter rate of number of dolphin sightings.
- (2) ANI means quarterly average encounter rate of total number of dolphins.
- (3) For North Lantau Social Cluster, AL will be triggered if either NEL or NWL fall below the criteria; LL will be triggered if both NEL and NWL fall below the criteria.

## 2.3 Event Action Plans

2.3.1 The Event Actions Plans for air quality, noise, water quality, dolphin monitoring and mudflat monitoring and Action Plan for Landscape Works are annexed in **Appendix D**.

### 2.4 Mitigation Measures

2.4.1 Environmental mitigation measures for the contract were recommended in the approved EIA Report. **Appendix E** lists the recommended mitigation measures and the implementation status.



## 3 Environmental Monitoring and Audit

## 3.1 Implementation of Environmental Measures

- 3.1.1 Details of site audit findings and the corrective actions during the reporting period are presented in **Appendix F**.
- 3.1.2 A summary of the Implementation Schedule of Environmental Mitigation Measures (EMIS) is presented in **Appendix E**. Most of the necessary mitigation measures were implemented properly.
- 3.1.3 Regular marine travel route for marine vessels were implemented properly in accordance to the submitted plan and relevant records were kept properly.
- 3.1.4 Dolphin Watching Plan was implemented during the reporting period. No dolphins inside the silt curtain were observed. The relevant records were kept properly.

## 3.2 Air Quality Monitoring Results

3.2.1 The monitoring results for 1-hour TSP and 24-hour TSP are summarized in **Tables 3.1** and **3.2** respectively. Detailed impact air quality monitoring results and relevant graphical plots are presented in **Appendix G**. The existing air quality monitoring location AMS6 – Dragonair / CNAC (Group) Building (HKIA) was handed over to Airport Authority Hong Kong on 31 March 2021. 1-hr and 24-hr TSP monitoring at AMS6 was temporarily suspended starting from 1 April 2021 and resumed on 7 August 2024. Average flow rate is used for calculation of 24-hr air quality results of AMS6 during August 2024 due to unstable electricity supply on site.

Table 3.1 Summary of 1-hour TSP Monitoring Results Obtained During the Reporting Period

Reporting Period	Monitoring Station	Average (μg/m³)	Range (μg/m³)	Action Level (μg/m³)	Limit Level (μg/m³)
Son 2024	AMS5	49	30-67	352	
Sep 2024	AMS6	66	39-93	360	
Oct 2024	AMS5	111	70-160	352	500
OCI 2024	AMS6	100	44-163	360	000
Nov 2024	AMS5	104	71-128	352	
Nov 2024	AMS6	106	80-135	360	

Table 3.2 Summary of 24-hour TSP Monitoring Results Obtained During the Reporting Period

Reporting Period	Monitoring Station	Average (μg/m³)	Range (μg/m³)	Action Level (μg/m³)	Limit Level (μg/m³)
Son 2024	AMS5	30	18-50	164	
Sep 2024	AMS6	47	45-48	173	
Oct 2024	AMS5	43	31-54	164	260
OCI 2024	AMS6	54	23-77	173	200
Nov 2024	AMS5	40	25-68	164	
	AMS6	23	9-58	173	

3.2.2 No Action and Limit Level exceedances of 1-hr TSP and 24-hr TSP were recorded at AMS5 and AMS6 during the reporting period.

## 3.3 Noise Monitoring Results

3.3.1 The monitoring results for construction noise are summarized in **Table 3.3** and the monitoring results and relevant graphical plots for this reporting period are provided in **Appendix H.** 

Table 3.3 Summary of Construction Noise Monitoring Results Obtained During the Reporting Period

Reporting period	Monitoring Station	Average L <sub>eq (30 mins)</sub> , dB(A)*	Range of L <sub>eq</sub> (30 mins), dB(A)*	Action Level	Limit Level L <sub>eq (30 mins)</sub> , dB(A)
Sep 2024		61	56-67	When one	
Oct 2024	NMS5	62	58-68	documented complaint is	75
Nov 2024		64	59-71	received	

<sup>\*</sup>A correction factor of +3dB(A) from free field to facade measurement was included.

- 3.3.2 No Action/Limit Level exceedances for noise were recorded during daytime on normal weekdays of the reporting period.
- 3.3.3 Other noise sources during the noise monitoring included aircraft/helicopter noise, construction activities by other parties and human activities nearby.

## 3.4 Water Quality Monitoring Results

- 3.4.1 Impact water quality monitoring was conducted at all designated monitoring stations during the reporting period. Impact water quality monitoring results and relevant graphical plots are provided in **Appendix O**.
- 3.4.2 Water quality impact sources during water quality monitoring were nearby construction activities by other parties and nearby operating vessels by other parties.

3.4.3 For marine water quality monitoring, no Action Level and Limit Level exceedances of dissolved oxygen level, turbidity level and suspended solid level were recorded during the reporting month.

## 3.5 Dolphin Monitoring Results

#### **Data Analysis**

- 3.5.1 Distribution Analysis The line-transect survey data was integrated with the Geographic Information System (GIS) in order to visualize and interpret different spatial and temporal patterns of dolphin distribution using sighting positions. Location data of dolphin groups were plotted on map layers of Hong Kong using a desktop GIS (ArcView© 3.1) to examine their distribution patterns in details. The dataset was also stratified into different subsets to examine distribution patterns of dolphin groups with different categories of group sizes, young calves and activities.
- 3.5.2 Encounter rate analysis Encounter rates of Chinese White Dolphins (number of on-effort sightings per 100 km of survey effort, and total number of dolphins sighted on-effort per 100 km of survey effort) were calculated in NEL and NWL survey areas in relation to the amount of survey effort conducted during each month of monitoring survey. Dolphin encounter rates were calculated in two ways for comparisons with the HZMB baseline monitoring results as well as to AFCD long-term marine mammal monitoring results.
- 3.5.3 Firstly, for the comparison with the HZMB baseline monitoring results, the encounter rates were calculated using primary survey effort alone, and only data collected under Beaufort 3 or below condition would be used for encounter rate analysis. The average encounter rate of sightings (STG) and average encounter rate of dolphins (ANI) were deduced based on the encounter rates from six events during the present quarter (i.e. six sets of line-transect surveys in North Lantau), which was also compared with the one deduced from the six events during the baseline period (i.e. six sets of line-transect surveys in North Lantau).
- 3.5.4 Secondly, the encounter rates were calculated using both primary and secondary survey effort collected under Beaufort 3 or below condition as in AFCD long-term monitoring study. The encounter rate of sightings and dolphins were deduced by dividing the total number of on-effort sightings (STG) and total number of dolphins (ANI) by the amount of survey effort for the present quarterly period.
- 3.5.5 Quantitative grid analysis on habitat use To conduct quantitative grid analysis of habitat use, positions of on-effort sightings of Chinese White Dolphins collected during the quarterly impact phase monitoring period were plotted onto 1-km² grids among Northwest Lantau (NWL) and Northeast (NEL) survey areas on GIS. Sighting densities (number of on-effort sightings per km²) and dolphin densities (total number of dolphins from on-effort sightings per km²) were then calculated for each 1 km by 1 km grid with the aid of GIS.
- 3.5.6 Sighting density grids and dolphin density grids were then further normalized with the amount of survey effort conducted within each grid. The total amount of survey effort spent on each grid was calculated by examining the survey coverage on each line-transect survey to determine how many times the grid was surveyed during the study period. For example, when the survey boat traversed through a specific grid 50 times, 50 units of survey effort were counted for that grid. With the amount of survey effort calculated for each grid, the sighting density and dolphin density of each grid were then normalized (i.e. divided by the unit of survey effort).
- 3.5.7 The newly-derived unit for sighting density was termed SPSE, representing the number of oneffort sightings per 100 units of survey effort. In addition, the derived unit for actual dolphin density was termed DPSE, representing the number of dolphins per 100 units of survey effort.

Among the 1-km² grids that were partially covered by land, the percentage of sea area was calculated using GIS tools, and their SPSE and DPSE values were adjusted accordingly. The following formulae were used to estimate SPSE and DPSE in each 1-km² grid within the study area:

SPSE =  $((S / E) \times 100) / SA\%$ DPSE =  $((D / E) \times 100) / SA\%$ 

where S = total number of on-effort sightings

D = total number of dolphins from on-effort sightings

E = total number of units of survey effort

SA% = percentage of sea area

- 3.5.8 Behavioural analysis When dolphins were sighted during vessel surveys, their behaviour was observed. Different activities were categorized (i.e. feeding, milling/resting, traveling, socializing) and recorded on sighting datasheets. This data was then input into a separate database with sighting information, which can be used to determine the distribution of behavioural data with a desktop GIS. Distribution of sightings of dolphins engaged in different activities and behaviours would then be plotted on GIS and carefully examined to identify important areas for different activities of the dolphins.
- 3.5.9 Ranging pattern analysis Location data of individual dolphins that occurred during the 3-month baseline monitoring period were obtained from the dolphin sighting database and photo-identification catalogue. To deduce home ranges for individual dolphins using the fixed kernel methods, the program Animal Movement Analyst Extension, was loaded as an extension with ArcView© 3.1 along with another extension Spatial Analyst 2.0. Using the fixed kernel method, the program calculated kernel density estimates based on all sighting positions, and provided an active interface to display kernel density plots. The kernel estimator then calculated and displayed the overall ranging area at 95% UD level.

#### **Summary of Survey Effort and Dolphin Sightings**

- 3.5.10 During the period of September to November 2024, six sets of systematic line-transect vessel surveys were conducted to cover all transect lines in NWL and NEL survey areas twice per month.
- 3.5.11 From these surveys, a total of 813.60 km of survey effort was collected, with 99.7% of the total survey effort being conducted under favourable weather conditions (i.e. Beaufort Sea State 3 or below with good visibility). Among the two areas, 295.30 km and 518.30 km of survey effort were conducted in NEL and NWL survey areas respectively.
- 3.5.12 The total survey effort conducted on primary lines was 575.36 km, while the effort on secondary lines was 238.24 km. Survey effort conducted on both primary and secondary lines were considered to be on-effort survey data. A summary table of the survey effort is shown in **Annex I of Appendix J.**
- 3.5.13 During the six sets of monitoring surveys conducted between September and November 2024, only a single group of one Chinese White Dolphin was sighted, with the summary table of dolphin sighting shown in **Annex II of Appendix J**. This lone dolphin was sighted on primary line during on-effort search.
- 3.5.14 Notably, the only dolphin sighted during the quarter was made in NWL, and no dolphin was sighted at all in NEL.

#### **Encounter Rate**

3.5.15 During the present three-month study period, the encounter rates of Chinese White Dolphins deduced from the survey effort and on-effort sighting data from the primary transect lines under favourable conditions (Beaufort 3 or below) for each set of the surveys in NEL and NWL are shown in **Table 3.4**. The average encounter rates deduced from the six sets of surveys were also compared with the ones deduced from the baseline monitoring period (September – November 2011) (**Table 3.5**).

Table 3.4 Dolphin Encounter Rates (Sightings Per 100 km of Survey Effort) During Reporting Period (September 2024 to November 2024)

SURVEY AREA	DOLPHIN MONITORING DATES	Encounter rate (STG)  (no. of on-effort dolphin sightings per 100 km of survey effort)  Primary Lines Only	Encounter rate (ANI) (no. of dolphins from all on-effort sightings per 100 km of survey effort)  Primary Lines Only
	Set 1 (4 & 10 Sep 2024)	0.00	0.00
	Set 2 (12 & 16 Sep 2024)	0.00	0.00
	Set 3 (3 & 8 Oct 2024)	0.00	0.00
Northeast Lantau	Set 4 (10 & 14 Oct 2024)	0.00	0.00
Lantau	Set 5 (4 & 8 Nov 2024)	0.00	0.00
	Set 6 (15 & 18 Nov 2024)	0.00	0.00
	Set 1 (4 & 10 Sep 2024)	0.00	0.00
	Set 2 (12 & 16 Sep 2024)	0.00	0.00
Nonthinest	Set 3 (3 & 8 Oct 2024)	0.00	0.00
Northwest Lantau	Set 4 (10 & 14 Oct 2024)	0.00	0.00
Lantau	Set 5 (4 & 8 Nov 2024)	1.66	1.66
	Set 6 (15 & 18 Nov 2024)	0.00	0.00

Table 3.5 Comparison of average dolphin encounter rates from impact monitoring period (September 2024 to November 2024) and baseline monitoring period (September – November 2011)

	Encounter rate (STG)  (no. of on-effort dolphin sightings per 100 km of survey effort)		Encounter rate (ANI)  (no. of dolphins from all on-effort sightings per 100 km of survey effort)	
	September - September -		September –	September –
	November 2024 November 2011		November 2024	November 2011
Northeast Lantau	0.0	6.00 ± 5.05	0.0	22.19 ± 26.81
Northwest Lantau	0.28 ± 0.68	9.85 ± 5.85	0.28 ± 0.68	44.66 ± 29.85

#### Notes

- 1) The encounter rates deduced from the baseline monitoring period have been recalculated based only on survey effort and on-effort sighting data made along the primary transect lines under favourable conditions.
- 2) ± denotes the standard deviation of the average encounter rates.
- 3.5.16 To facilitate the comparison with the AFCD long-term monitoring results, the encounter rates were also calculated for the present quarter using both primary and secondary survey effort. The encounter rates of sightings (STG) and dolphins (ANI) in NWL were 0.19 sightings and 0.19 dolphins per 100 km of survey effort respectively, while the encounter rates of sightings (STG) and dolphins (ANI) in NEL were both nil for this quarter.
- 3.5.17 In NEL, the average dolphin encounter rates (both STG and ANI) in the present three-month impact monitoring period were both zero with no on-effort sighting being made, and such extremely low occurrence of dolphins in NEL have been consistently recorded in past autumn quarters of HKLR03/ TMCLKL monitoring since HKLR03 construction began in late 2012 (Table 3.6). This is a serious concern as the dolphin occurrence in NEL in the past few years (0.0-1.0 for ER(STG) and 0.0-3.9 for ER(ANI)) have remained exceptionally low when compared to the baseline period (Table 3.6). Dolphins have been virtually absent from NEL waters since August 2014 despite consistent and intensive survey effort being conducted in this survey area.
- 1.1.1. Table 3.6 Comparison of average dolphin encounter rates in Northeast Lantau survey area from all summer quarters of impact monitoring period and baseline monitoring period (September-November 2011)

	Encounter rate (STG)  (no. of on-effort dolphin sightings per 100 km of survey effort)	Encounter rate (ANI) (no. of dolphins  from all on-effort sightings per 100  km of survey effort)
September-November 2011 (Baseline)	6.00 ± 5.05	22.19 ± 26.81
September-November 2013 (HKLR03 Impact)	1.01 ± 1.59	3.77 ± 6.49
September-November 2014 (HKLR03 Impact)	0.00	0.00



September-November 2015 (HKLR03 Impact)	0.00	0.00
September-November 2016 (HKLR03 Impact)	0.00	0.00
September-November 2017 (HKLR03 Impact)	0.00	0.00
September-November 2018 (HKLR03 Impact)	0.00	0.00
September-November 2019 (HKLR03 Impact)	0.00	0.00
September-November 2020 (TMCLKL Post-	0.00	0.00
Construction)		
September-November 2021 (TMCLKL Post-	0.00	0.00
Construction)		
September-November 2022 (HKLR03 Impact)	0.00	0.00
September-November 2023 (HKLR03 Impact)	0.00	0.00
September-November 2024 (HKLR03 Impact)	0.00	0.00

#### Notes:

- 1) The encounter rates deduced from the baseline monitoring period have been recalculated based only on survey effort and on-effort sighting data made along the primary transect lines under favourable conditions.
- 2)  $\pm$  denotes the standard deviation of the average encounter rates.
- 3.5.18 On the other hand, the average dolphin encounter rates (STG and ANI) in NWL during the present impact phase monitoring period were only tiny fractions of the ones recorded during the three-month baseline period, indicating a dramatic decline in dolphin usage of this survey area as well during the present impact phase period (**Table 3.7**).
- 3.5.19 Notably, when comparing among the 12 quarterly periods in autumn months since 2013, the quarterly encounter rates in NWL in the past six autumn periods of 2019-24 plummeted to the lowest level (**Table 3.7**). In fact, the present quarterly period has also recorded the third lowest ER(STG) ever during the HKLR03 construction period (the lowest was recorded during the autumn of 2022 for the post-construction monitoring of TMCLKL with zero occurrence). Such dramatic drop in dolphin occurrence in NWL in recent years should raise serious concerns, and such temporal trend should be closely monitored in the upcoming monitoring quarters as the construction activities of HKLR03 works will soon be completed in coming months.

Table 3.7 Comparison of Average Dolphin Encounter Rates in Northwest Lantau Survey Area from All Summer Quarters of Impact Monitoring Period and Baseline Monitoring Period (Sep – Nov 2011)

	Encounter rate (STG)	Encounter rate (ANI) (no.
	(no. of on-effort dolphin sightings per 100 km of survey	of dolphins from all on-
	effort)	effort sightings per 100
September-November 2011 (Baseline)	9.85 ± 5.85	44.66 ± 29.85
September-November 2013 (HKLR03 Impact)	8.04 ± 1.10	32.48 ± 26.51



September-November 2014 (HKLR03 Impact)	5.10 ± 4.40	20.52 ± 15.10
September-November 2015 (HKLR03 Impact)	3.94 ± 1.57	21.05 ± 17.19
September-November 2016 (HKLR03 Impact)	2.86 ± 1.98	10.89 ± 10.98
September-November 2017 (HKLR03 Impact)	3.12 ± 1.91	10.35 ± 9.66
September-November 2018 (HKLR03 Impact)	1.51 ± 2.25	2.70 ± 3.78
September-November 2019 (HKLR03 Impact)	0.83 ± 0.91	1.10 ± 1.34
September-November 2020 (TMCLKL Post-Construction)	0.54 ± 0.84	1.09 ± 1.69
September-November 2021 (TMCLKL Post-Construction)	0.81 ± 1.36	1.35 ± 2.61
September-November 2022 (HKLR03 Impact)	0.0	0.0
September-November 2023 (HKLR03 Impact)	0.27 ± 0.66	1.62 ± 3.98
September-November 2024 (HKLR03 Impact)	0.28 ± 0.68	0.28 ± 0.68

- 3.5.20 A two-way ANOVA with repeated measures and unequal sample size was conducted to examine whether there were any significant differences in the average encounter rates between the baseline and impact monitoring periods. The two variables that were examined included the two periods (baseline and impact phases) and two locations (NEL and NWL).
- 3.5.21 For the comparison between the baseline period and the present quarter (38th quarter of the impact phase being assessed), the p-values for the differences in average dolphin encounter rates of STG and ANI were 0.0003 and 0.0024 respectively. If the alpha value is set at 0.01, significant differences were still detected between the baseline and present quarters in both the average dolphin encounter rates of STG and ANI.
- 3.5.22 For the comparison between the baseline period and the cumulative quarters in impact phase (i.e. the first 49 quarters of the HKLR03/TMCLKL monitoring programme being assessed), the p-values for the differences in average dolphin encounter rates of STG and ANI were 0.000000 and 0.000000 respectively. Even if the alpha value is set at 0.00001, significant differences were still detected in both the average dolphin encounter rates of STG and ANI (i.e. between the two periods and the locations).
- 3.5.23 As indicated in both dolphin distribution patterns and encounter rates, dolphin usage has been dramatically and significantly reduced in both NEL and NWL survey areas during the present quarterly period when compared to the baseline period, and such low occurrence of dolphins has also been consistently documented in previous quarters of the past eight years throughout the HZMB construction.
- 3.5.24 The significant decline in dolphin usage of North Lantau region raises serious concern, as the timing of the decline in dolphin usage in North Lantau waters coincided well with the construction schedule of the HZMB-related projects (Hung 2018). Not only there has been no sign of recovery of dolphin usage, such usage has continued to fall to near-absence level for the entire region, even though almost all marine works associated with the HZMB construction have been completed, and the Brothers Marine Park has been established in late 2016 as a compensation measure for the permanent habitat loss in association with the HKBCF reclamation works.



#### **Group Size**

3.5.25 Only a single group of a lone dolphin was sighted during September to November 2024, and the average group size of one from this quarter was compared with the ones deduced from the baseline period in September to November 2011, as shown in **Table 3.8**.

Table 3.8 Comparison of average dolphin group sizes from impact monitoring period (September – November 2024) and baseline monitoring period (September – November 2011) (Note: ± denotes the standard deviation of the average group size)

	Average Dolphin Group Size				
	September – November 2024 September – November 2011				
Overall	1.00 (n = 1)	3.72 ± 3.13 (n = 66)			
Northeast Lantau		3.18 ± 2.16 (n = 17)			
Northwest Lantau	1.00 (n = 1)	3.92 ± 3.40 (n = 49)			

3.5.26 The average dolphin group size in NWL waters during September to November 2024 was much lower than the one recorded during the three-month baseline period, but it should be noted with cautions that the sample size of only one dolphin group in the present quarter was a tiny fraction of the sample size of 66 dolphin groups sighted during the baseline period (**Table 3.8**).

#### **Habitat Use**

- 3.5.27 From September to November 2024, only one grid in North Lantau waters recorded dolphin occurrence during on-effort search, which was located to the southwest of the airport platform in very low density as only one dolphin was sighted in that grid (**Figures 3a and 3b of Appendix J**).
- 3.5.28 Notably, all grids near HKLR03/HKBCF reclamation sites as well as TMCLKL bridge alignments did not record any presence of dolphins at all during on-effort search in the present quarterly period (**Figures 3a and 3b of Appendix J**).
- 3.5.29 It should be emphasized that the amount of survey effort collected in each grid during the three-month period was fairly low (6-12 units of survey effort for most grids), and therefore the habitat use pattern derived from the three-month dataset should be treated with caution. A more complete picture of dolphin habitat use pattern should be examined when more survey effort for each grid is collected throughout the impact phase monitoring programme.
- 3.5.30 When compared with the habitat use patterns during the baseline period, dolphin usage in NEL and NWL has drastically diminished in both areas during the present impact monitoring period (Figure 4 of Appendix J). During the baseline period, many grids between Siu Mo To and Shum Shui Kok in NEL recorded moderately high to high dolphin densities, which was in stark contrast to the complete absence of dolphins there during the present impact phase period.
- 3.5.31 The density patterns were also drastically different in NWL between the baseline and impact phase monitoring periods, with high dolphin usage recorded throughout the area during the baseline period, especially around Sha Chau, near Black Point, to the west of the airport, as well as between Pillar Point and airport platform. In contrast, only one grid with a single dolphin recorded its density was located at the southwest corner of the survey area during the present impact phase period (**Figure 4 of Appendix J**).

#### **Mother-calf Pairs**

3.5.32 During the present quarterly period, no young calf was sighted with the lone dolphin.

### Activities and associations with fishing boats

3.5.33 During the present quarterly period, the single dolphin sighted was not engaged in any activities. Furthermore, it was not found to be associated with any operating fishing vessel during the present impact phase period.

#### **Summary of Photo-identification Works**

- 3.5.34 From September to November 2024, only 85 digital photographs were taken during the impact phase monitoring surveys for the photo-identification work.
- 3.5.35 During the lone sighting, one individual dolphin (WL243) was identified (see summary table in Annex III of Appendix J and photograph of the identified individuals in Annex IV of Appendix J).

#### Individual Range Use

3.5.36 Ranging patterns of the lone individual identified during the three-month study period was determined by fixed kernel method, and is shown in **Annex V of Appendix J**. Notably, WL243 mainly utilized West Lantau waters in the past, and seldom ventured into North Lantau waters. In fact, when it was previously re-sighted in North Lantau waters, such re-sightings always occurred near the southwestern end of the NWL survey area adjacent to the WL survey area.

#### Conclusion

- 3.5.37 During the present quarter of dolphin monitoring, no adverse impact from the activities of this construction project on Chinese White Dolphins was noticeable from general observations.
- 3.5.38 Although dolphins rarely occurred in the area of HKLR03 construction in the past and during the baseline monitoring period, it is apparent that dolphin usage has been dramatically reduced in NEL since 2012, and many individuals have shifted away completely from the important habitat around the Brothers Islands.
- 3.5.39 It is critical to continuously monitor the dolphin usage in North Lantau region to determine whether the dolphins are continuously affected by the construction activities in relation to the HZMB-related works, and whether suitable mitigation measure can be applied to revert the situation.

## 3.6 Mudflat Monitoring Results

## **Sedimentation Rate Monitoring**

3.6.1 The baseline sedimentation rate monitoring was in September 2012 and impact sedimentation rate monitoring was undertaken on 16 September 2024. The mudflat surface levels at the four established monitoring stations and the corresponding XYZ HK1980 GRID coordinates are presented in **Table 3.8** and **Table 3.9**.

Table 3.8 Measured Mudflat Surface Level Results

	Baseline Monitoring (September 2012)			Impact Mo	onitoring (Septe	ember 2024)
Monitoring Station	Easting (m)	Northing (m)	Surface Level (mPD)	Easting (m)	Northing (m)	Surface Level (mPD)
S1	810291.160	816678.727	0.950	810291.147	816678.717	1.115
S2	810958.272	815831.531	0.864	810958.300	815831.517	1.025
S3	810716.585	815953.308	1.341	810716.579	815953.314	1.469
S4	811221.433	816151.381	0.931	811221.430	816151.404	1.118

Table 3.9 Comparison of Measurement

	Con	nparison of Meas	surement	Remarks and Recommendation	
Monitoring Station	Easting (m)	Northing (m)	Surface Level (mPD)		
S1	-0.013	-0.010	0.165	Level continuously increased, need attention	
S2	0.028	-0.014	0.161	Level continuously increased, need attention	
S3	-0.006	0.006	0.128	Level continuously increased, need attention	
S4	-0.003	0.023	0.187	Level continuously increased, need attention	

3.6.2 This measurement result was generally and relatively higher than the baseline measurement at S1, S2, S3 and S4. The mudflat level is continuously increased.

## **Water Quality Monitoring**

- 3.6.3 The mudflat monitoring covered water quality monitoring data. Reference was made to the water quality monitoring data of the representative water quality monitoring station (i.e. SR3(N)) as in the EM&A Manual. The water quality monitoring location (SR3(N)) is shown in **Figure 2.1** of Appendix O.
- 3.6.4 Water quality monitoring in San Tau (monitoring station SR3(N)) was conducted in September 2024 as part of mudflat monitoring. The monitoring parameters included dissolved oxygen (DO), turbidity and suspended solids (SS).
- 3.6.5 The water monitoring result for SR3(N) were extracted and summarised in **Table 3.10**:

Table 3.10 Impact Water Qual	tv Monitorina Results	(Depth Average)	) at Station SR3(N)

	Mid Ebb Tide			Mid Flood Tide		
	DO (mg/L)	Turbidity (NTU)	SS (mg/L)	DO (mg/L)	Turbidity (NTU)	SS (mg/L)
2-Sep-2024	5.3	3.3	5.8	5.4	3.4	3.2
4-Sep-2024	5.2	3.2	6.2	5.3	3.2	5.9
9-Sep-2024	5.9	3.3	4.6	5.8	3.3	4.2
11-Sep-2024	6.6	3.2	2.0	6.8	2.9	2.8
13-Sep-2024	6.4	2.6	3.1	6.6	2.6	3.8
16-Sep-2024	6.4	2.6	5.3	6.7	3.2	6.0
18-Sep-2024	6.2	3.4	3.7	6.1	3.3	4.4
20-Sep-2024	6.0	3.4	7.6	6.1	3.6	5.6
23-Sep-2024	6.7	2.6	4.3	7.0	3.2	2.9
25-Sep-2024	6.6	2.9	2.0	7.1	3.3	3.3
27-Sep-2024	6.4	2.9	2.5	6.8	3.0	2.3
Average	6.1	3.1	4.4	6.3	3.2	4.0

## **Mudflat Ecology Monitoring**

#### Sampling Zone

- 3.6.6 To collect baseline information of mudflats in the study site, the study site was divided into three sampling zones (labeled as TC1, TC2, TC3) in Tung Chung Bay and one zone in San Tau (labeled as ST) (**Figure 2.1 of Appendix O**). The horizontal shoreline of sampling zones TC1, TC2, TC3 and ST were about 250 m, 300 m, 300 m and 250 m, respectively (**Figure 2.2 of Appendix O**). Survey of horseshoe crabs, seagrass beds and intertidal communities were conducted in every sampling zone. The present survey was conducted in September 2024 (totally 3 sampling days 1st (for ST), 2nd (for TC3), 3rd (for TC2 and TC1).
- 3.6.7 Since the field survey of June 2016, increasing number of trashes and even big trashes (**Figure 2.3 of Appendix O**) were found in every sampling zone. It raised a concern about the solid waste dumping and current-driven waste issues in Tung Chung Wan. Respective measures (e.g., manual clean-up) should be implemented by responsible governmental agency units.

## **Horseshoe Crabs**

3.6.8 Active search method was adopted for horseshoe crab monitoring by two experienced surveyors in every sampling zone. During the search period, any accessible and potential area would be investigated for any horseshoe crab individuals within 2-3 hour of low tide period (tidal level below 1.2 m above Chart Datum (C.D.)). Once a horseshoe crab individual was found, the species was identified referencing to Li (2008). The prosomal width, inhabiting substratum and respective GPS coordinate were recorded. A photographic record was taken for future investigation. Any grouping behavior of individuals, if found, was recorded.

3.6.9 In June 2017, a big horseshoe crab was tangled by a trash gill net in ST mudflat (**Figure 2.3 of Appendix O**). It was released to sea once after photo recording. The horseshoe crab of such size should be inhabiting sub-tidal environment while it forages on intertidal shore occasionally during high tide period. If it is tangled by the trash net for few days, it may die due to starvation or overheat during low tide period. These trash gill nets are definitely 'fatal trap' for the horseshoe crabs and other marine life. Manual clean-up should be implemented as soon as possible by responsible governmental agency units.

#### **Seagrass Beds**

3.6.10 Active search method was adopted for seagrass bed monitoring by two experienced surveyors in every sampling zone. During the search period, any accessible and potential area would be investigated for any seagrass beds within 2-3 hours of low tide period. Once seagrass bed was found, the species, estimated area, estimated coverage percentage and respective GPS coordinates were recorded.

#### **Intertidal Soft Shore Communities**

- 3.6.11 The intertidal soft shore community surveys were conducted in low tide period. In every sampling zone, three 100m horizontal transect lines were laid at high tidal level (H: 2.0m above C.D.), mid tidal level (M: 1.5m above C.D.) and low tidal level (L: 1.0m above C.D.). Along every horizontal transect line, ten random quadrats (0.5 m x 0.5m) were placed.
- 3.6.12 Inside a quadrat, any visible epifauna was collected and was in-situ identified to the lowest practical taxonomical resolution. Whenever possible a hand core sample (10 cm internal diameter × 20 cm depth) of sediments was collected in the quadrat. The core sample was gently washed through a sieve of mesh size 2.0 mm in-situ. Any visible infauna was collected and identified. Finally, the top 5 cm surface sediment was dug for visible infauna in the quadrat regardless of hand core sample was taken.
- 3.6.13 All collected fauna were released after recording except some tiny individuals that were too small to be identified on site. These tiny individuals were taken to laboratory for identification under dissecting microscope.
- 3.6.14 The taxonomic classification was conducted in accordance to the following references: Polychaetes: Fauchald (1977), Yang and Sun (1988); Arthropods: Dai and Yang (1991), Dong (1991); Mollusks: Chan and Caley (2003), Qi (2004), AFCD (2018).

### **Data Analysis**

3.6.15 Data collected from direct counting and core sampling was pooled in every quadrat for data analysis. Shannon-Weaver Diversity Index (H') and Pielou's Species Evenness (J) were calculated for every quadrat using the formulae below,

$$H'= -Σ$$
 (Ni/N) In (Ni/N)(Shannon and Weaver, 1963)  
 $J = H' / In S$  (Pielou, 1966)

where S is the total number of species in the sample, N is the total number of individuals, and Ni is the number of individuals of the i<sup>th</sup> species.

### **Mudflat Ecology Monitoring Results and Conclusion**

## **Horseshoe Crabs**

3.6.16 Two juvenile horseshoe crabs were recorded in present surveys. Photo records of previously and currently observed horseshoe crab is shown in **Figure 3.1 of Appendix O** and the present

survey result regarding horseshoe crab are presented in **Table 3.1 of Appendix O**. The complete survey records are presented in **Annex II of Appendix O**.

- In the survey of March 2015, there was one important finding that a mating pair of Carcinoscorpius rotundicauda was found in ST (prosomal width: male 155.1mm, female 138.2mm). It indicated the importance of ST as a breeding ground of horseshoe crab. In June 2017, mating pairs of Carcinoscorpius rotundicauda were found in TC2 (male 175.27 mm, female 143.51 mm) and TC3 (male 182.08 mm, female 145.63 mm) (Figure 3.2 of Appendix O). In December 2017 and June 2018, one mating pair was of Carcinoscorpius rotundicauda was found in TC3 (December 2017: male 127.80 mm, female 144.61 mm; June 2018: male 139 mm, female 149 mm). In June 2019, two mating pairs of Tachypleus tridentatus with large body sizes (male 150mm and Female 200mm; Male 180mm and Female 220mm) were found in TC3. Another mating pair of Tachypleus tridentatus was found in ST (male 140mm and Female 180mm). In March 2020, a pair of Tachypleus tridentatus with large body sizes (male 123mm and Female 137mm was recorded in TC1. Figure 3.2 of Appendix O shows the photographic records of the mating pair found. The recorded mating pairs were found nearly burrowing in soft mud at low tidal level (0.5-1.0 m above C.D.). The smaller male was holding the opisthosoma (abdomen carapace) of larger female from behind. A mating pair was found in TC1 in March 2020, it indicated that breeding of horseshoe crab could be possible along the coast of Tung Chung Wan rather than ST only, as long as suitable substratum was available. Based on the frequency of encounter, the shoreline between TC3 and ST should be more suitable mating ground. Moreover, suitable breeding period was believed in wet season (March - September) because tiny individuals (i.e. newly hatched) were usually recorded in June and September every year (Figure 3.3 of Appendix O). One mating pair was found in June 2022. 3 adult individuals (prosomal width >100mm) of Carcinoscorpius rotundicauda were recorded in September 2022 survey, with one alive, one dead in TC3 and one dead in TC2. June 2022, 7 large individuals (prosomal width >100mm) of Carcinoscorpius rotundicauda was recorded (prosomal width ranged 131.4mm - 140.3mm) in TC3. In December 2018, one large individual of Carcinoscorpius rotundicauda was found in TC3 (prosomal width 148.9 mm). In March 2019, 3 large individuals (prosomal width ranged 220 - 310mm) of Carcinoscorpius rotundicauda were observed in TC2. In June 2019, there were 3 and 7 large individuals of Tachypleus tridentatus recorded in ST (prosomal width ranged 140 - 180mm) and TC3 (prosomal width ranged 150 – 220mm), respectively. In March 2020, a mating pair of Tachypleus tridentatus was recorded in TC1 with prosomal width 123 mm and 137mm. Base on their sizes, it indicated that individuals of prosomal width larger than 100 mm would progress its nursery stage from intertidal habitat to sub-tidal habitat of Tung Chung Wan. The photo records of the large horseshoe crab are shown in Figure 3.4 of Appendix O. These large individuals might move onto intertidal shore occasionally during high tide for foraging and breeding. Because they should be inhabiting sub-tidal habitat most of the time. Their records were excluded from the data analysis to avoid mixing up with juvenile population living on intertidal habitat.
- 3.6.18 Some marked individuals were found in the previous surveys of September 2013, March 2014, and September 2014. All of them were released through a conservation programme in charged by Prof. Paul Shin (Department of Biology and Chemistry, The City University of Hong Kong (CityU)). It was a re-introduction trial of artificial bred horseshoe crab juvenile at selected sites. So that the horseshoe crab's population might be restored in the natural habitat. Through a personal conversation with Prof. Shin, about 100 individuals were released in the sampling zone ST on 20 June 2013. All of them were marked with color tape and internal chip detected by specific chip sensor. There should be second round of release between June and September 2014 since new marked individuals were found in the survey of September 2014.

3.6.19 The artificial bred individuals, if found, would be excluded from the results of present monitoring programme in order to reflect the changes of natural population. However, the mark on their prosoma might have been detached during moulting after a certain period of release. The artificially released individuals were no longer distinguishable from the natural population without the specific chip sensor. The survey data collected would possibly cover both natural population and artificially bred individuals.

Population difference among the sampling zones

- 3.6.20 **Figure 3.5 and 3.6 of Appendix O** show the changes of number of individuals, meaning prosomal width and search record of horseshoe crabs *Carcinoscorpius rotundicauda* and *Tachypleus tridentatus* in respectively in each sampling zone throughout the monitoring period.
- To consider the entire monitoring period for TC3 and ST, medium to high search records (i.e. number of individuals) of both species (Carcinoscorpius rotundicauda and Tachypleus tridentatus) were usually found in wet season (June and September). The search record of ST was higher from September 2012 to June 2014 while it was replaced by TC3 from September 2014 to June 2015. The search records were similar between two sampling zones from September 2015 to June 2016. In September 2016, the search record of Carcinoscorpius rotundicauda in ST was much higher than TC3. From March to June 2017, the search records of both species were similar again between two sampling zones. It showed a natural variation of horseshoe crab population in these two zones due to weather condition and tidal effect. No obvious difference of horseshoe crab population was noted between TC3 and ST. In September 2017, the search records of both horseshoe crab species decreased except the Carcinoscorpius rotundicauda in TC3. The survey results were different from previous findings that there were usually higher search records in September. One possible reason was that the serial cyclone hit decreased horseshoe crab activity (totally 4 cyclone records between June and September 2017, to be discussed in 'Seagrass survey' section). From December 2017 to September 2018, the search records of both species increased again to low-moderate level in ST and TC3. From December 2018 to September 2019, the search records of Carcinoscorpius rotundicauda change from very low to low while the change of Tachypleus tridentatus was similar during this period. Relatively higher population fluctuation of Carcinoscorpius rotundicauda was observed in TC3. From March 2020 to September 2020, the search records of both species, Carcinoscorpius rotundicauda and Tachypleus tridentatus, were increased to moderate level in ST. However, the search records of both species, Carcinoscorpius rotundicauda and Tachypleus tridentatus, were decreased from very low to none in TC3 in this period. From March 2021 to September 2021, the search records of both species, Carcinoscorpius rotundicauda and Tachypleus tridentatus, were kept at low-moderate level in both ST and TC3. It is similar to the previous findings of June. It shows another growing phenomenon of horseshoe crabs and it may due to the weather variation of starting of wet season. The survey results were different from previous findings that there were usually higher search records in September. One possible reason was that September of 2021 was one of the hottest month in Hong Kong in record. As such, hot and shiny weather decreased horseshoe crab activity. In December 2021, no juvenile was recorded similar to the some previous in December due to the season. In March 2022, only juvenils recorded in both ST and TC3, no adult specimen was observed. In June 2022, total of 13 individuals of Carcinoscorpius rotundicauda and Tachypleus tridentatus were found, with 6 juveniles, 6 adults and 1 died recorded. In September 2022, total of 7 individuals of were found, with 4 juveniles, 3 adults (1 alive and 2 died) recorded. In March 2024, total of 12 individuals of juveniles Carcinoscorpius rotundicauda and Tachypleus tridentatus were found and recorded. In September 2023, a total of 2 individuals of juveniles Tachypleus tridentatus were found and recorded. In December 2023,

- no horseshoe crab was found. In March and September 2024, 2 individuals of juveniles *Tachypleus tridentatus* were found for each month.
- 3.6.22 For TC1, the search record was at low to moderate level throughout the monitoring period. The change of *Carcinoscorpius rotundicauda* was relatively more variable than that of *Tachypleus tridentatus*. Relatively, the search record was very low in TC2. There were occasional records of 1 to 4 individuals between March and September throughout the monitoring period. The maximum record was 6 individuals only in June 2016.
- About the body size, larger individuals of Carcinoscorpius rotundicauda were usually found in ST and TC1 relative to that in TC3 from September 2012 to June 2017. But the body size was higher in TC3 and ST followed by TC1 from September 2017 to March 2020. From June 2020 to December 2020, there was no individuals of Carcinoscorpius rotundicauda recorded in TC3 but in ST. The body size of Carcinoscorpius rotundicauda in ST was recorded gradually increased (from mean prosomal width 23.6mm to 49.6mm) since March 2020 to September 2020. From December 2020 to March 2021, the body size of Carcinoscorpius rotundicauda in ST was recorded decreased (from mean prosomal width 49.6mm to 43.3mm). In March 2021, the body size of Carcinoscorpius rotundicauda in TC3 (mean prosomal width 46.2mm) was recorded larger than that in ST (mean prosomal width 43.3mm). From September 2021 to June 2022, the body size of Carcinoscorpius rotundicauda in ST was recorded increased (from mean prosomal width 39.8mm to 54.42mm). For Tachypleus tridentatus, larger individuals were usually found in ST and TC3 followed by TC1 throughout the monitoring period. In June 2019, all found horseshoe crabs were large individuals and mating pairs. It is believed that the sizes of the horseshoe crabs would be decrease and gradually rise afterward due to the stable growth of juveniles after the spawning season. From March 2019 to September 2021, Tachypleus tridentatus were only recorded in TC3 and ST. The body size in TC3 was increased from September 2019 to December 2019 then decreased in March 2020 and no recorded species in TC3 for three consecutive quarters from June 2020 to December 2020. From March 2020 to Sep 2021, the body size of Tachypleus tridentatus in TC3 increased (from mean prosomal width 34.00mm to 38.8mm). It showed a natural variation of horseshoe crab population in TC3. Apart from natural mortality, migration from nursery soft shore to subtidal habitat was another possible cause. The body size in ST was gradually growth since December 2019 to September 2020 then slightly dropped in December 2020. In June 2022, Tachypleus tridentatus were only recorded in ST, the body size in ST decreased from mean prosomal width 77.59mm to 54.02mm in March 2022. In September 2022 Tachypleus tridentatus were only recorded in TC3. The mean prosomal was 61.09mm. In March 2023, 7 Tachypleus tridentatus were recorded in ST and TC3. The mean prosomal was 62.68mm. In March 2024, 2 Tachypleus tridentatus were recorded in ST with a mean prosomal width 70.55mm. No horseshoe crab was recorded in all sites in June 2024, and 2 Tachypleus tridentatus were recorded in ST with a mean prosomal width 40.00mm.
- 3.6.24 In general, it was obvious that the shoreline along TC3 and ST (western shore of Tung Chung Wan) was an important nursery ground for horseshoe crab especially newly hatched individuals due to larger area of suitable substratum (fine sand or soft mud) and less human disturbance (far from urban district). Relatively, other sampling zones were not a suitable nursery ground especially TC2. Possible factors were less area of suitable substratum (especially TC1) and higher human disturbance (TC1 and TC2: close to urban district and easily accessible). In TC2, large daily salinity fluctuation was a possible factor since it was flushed by two rivers under tidal inundation. The individuals inhabiting TC1 and TC2 were confined in small foraging area due to limited area of suitable substratum. Although there were mating pairs seldomly found in TC1 and TC2, the hatching rate and survival rate of newly hatched individuals were believed very low.

### Seasonal variation of horseshoe crab population

- Throughout the monitoring period, the search records of horseshoe crabs were fluctuated and at moderate - very low level in June (Figure 3.5 and 3.6 of Appendix O). Low - Very low search record was found in June 2013, totally 82 individuals of Tachypleus tridentatus and 0 ind. of Carcinoscorpius rotundicauda were found in TC1, TC3 and ST. Compare with the search record of June 2013, the numbers of Tachypleus tridentatus were gradually decreased in June 2014 and 2015 (55 ind. in 2014 and 18 ind. in 2015); the number of Carcinoscorpius rotundicauda raise to 88 and 66 ind. in June 2014 and 2015 respectively. In June 2016, the search record increased about 3 times compare with June 2015. In total, 182 individuals of Carcinoscorpius rotundicauda and 47 individuals of Tachypleus tridentatus were noted, respectively. Then, the search record was similar to June 2016. The number of recorded Carcinoscorpius rotundicauda (133 ind.) slightly dropped in June 2017. However, that of Tachypleus tridentatus rapidly increased (125 ind.). In June 2018, the search record was low to moderate while the numbers of Tachypleus tridentatus dropped sharply (39 ind.). In June 2019, 10 individuals of *Tachypleus tridentatus* were observed in TC3 and ST. All of them, however, were large individuals (prosomal width >100mm), their records are excluded from the data analysis to avoid mixing up with the juvenile population living on intertidal habitat. Until September 2020, the number of Carcinoscorpius rotundicauda and Tachypleus tridentatus gradually increased to 39 ind. and 28 ind., respectively. In December 2020, the number of Carcinoscorpius rotundicauda and Tachypleus tridentatus greatly decreased to 3 ind. and 7 ind., respectively. In March 2022, the number of Carcinoscorpius rotundicauda and Tachypleus tridentatus gradually decreased to 7 ind. and 2 ind., respectively in comparing with the March of previous record. The drop of abundance may be related to the unusual cold weather in the beginning of March 2022. Throughout the monitoring period, similar distribution of horseshoe crab population was found.
- The search record of horseshoe crab declined obviously in all sampling zones during dry season especially December (Figure 3.5 and 3.6 of Appendix O) throughout the monitoring period. Very low - low search record was found in December from 2012 to 2015 (0-4 ind. of Carcinoscorpius rotundicauda and 0 – 12 ind. of Tachypleus tridentatus). The horseshoe crabs were inactive and burrowed in the sediments during cold weather (<15 °C). Similar results of low search record in dry season were reported in a previous territory-wide survey of horseshoe crab. For example, the search records in Tung Chung Wan were 0.17 ind. hr<sup>-1</sup> person<sup>-1</sup> and 0.00 ind. hr<sup>-1</sup> person<sup>-1</sup> in wet season and dry season respectively (details see Li, 2008). Compare with the search record of December from 2012 to 2015, which of December 2016 were much higher relatively. There were totally 70 individuals of Carcinoscorpius rotundicauda and 24 individuals of Tachypleus tridentatus in TC3 and ST. Since the survey was carried in earlier December with warm and sunny weather (~22 °C during dawn according to Hong Kong Observatory database, Chek Lap Kok station on 5 December 2016), the horseshoe crab was more active (i.e. move onto intertidal shore during high tide for foraging and breeding) and easier to be found. In contrast, there was no search record in TC1 and TC2 because the survey was conducted in mid December with colder and cloudy weather (~20°C during dawn on 19 December). The horseshoe crab activity would decrease gradually with the colder climate. In December of 2017, 2018 and 2019, very low search records were found again as mentioned above. No record of houseshoe crab was recorded in December 2022 and 2023.
- 3.6.27 From September 2012 to December 2013, Carcinoscorpius rotundicauda was less common species relative to Tachypleus tridentatus. Only 4 individuals were ever recorded in ST in December 2012. This species had ever been believed of very low density in ST hence the encounter rate was very low. In March 2014, it was found in all sampling zones with higher abundance in ST. Based on its average size (mean prosomal width 39.28 49.81 mm), it

indicated that breeding and spawning of this species had occurred about 3 years ago along the coastline of Tung Chun Wan. However, these individuals were still small while their walking trails were inconspicuous. Hence there was no search record in previous sampling months. Since March 2014, more individuals were recorded due to larger size and higher activity (i.e. more conspicuous walking trail).

- For Tachypleus tridentatus, sharp increase of number of individuals was recorded in ST during the wet season of 2013 (from March to September). According to a personal conversation with Prof. Shin (CityU), his monitoring team had recorded similar increase of horseshoe crab population during wet season. It was believed that the suitable ambient temperature increased its conspicuousness. However similar pattern was not recorded in the following wet seasons. The number of individuals increased in March and June 2014 and followed by a rapid decline in September 2014. Then the number of individuals fluctuated slightly in TC3 and ST until March 2017. Apart from natural mortality, migration from nursery soft shore to subtidal habitat was another possible cause. Since the mean prosomal width of Tachypleus tridentatus continued to grow and reached about 50 mm since March 2014. Then it varied slightly between 35-65 mm from September 2014 to March 2017. Most of the individuals might have reached a suitable size (e.g. prosomal width 50 - 60 mm) strong enough to forage in sub-tidal habitat. In June 2017, the number of individuals increased sharply again in TC3 and ST. Although mating pair of Tachypleus tridentatus was not found in previous surveys, there should be new round of spawning in the wet season of 2016. The individuals might have grown to a more conspicuous size in 2017 accounting for higher search record. In September 2017, moderate numbers of individual were found in TC3 and ST indicating a stable population size. From September 2018 to March 2020, the population size was low while natural mortality was the possible cause. From June 2020 to September 2020, the population size of Tachypleus tridentatus increased to moderate level in ST while the mean proposal width of them conitued to grow and reach about 55mm. The population size of Tachypleus tridentatus slightly decreased in ST from March 2021 to March 2022 and the mean proposal width of them increased to about 77.59mm.
- 3.6.29 In recent year, the *Carcinoscorpius rotundicauda* was a more common horseshoe crab species in Tung Chung Wan. It was recorded in the four sampling zones while the majority of population located in TC3 and ST. Due to potential breeding last year, the number of *Tachypleus tridentatus* increased in ST. Since TC3 and ST were regarded as important nursery ground for both horseshoe crab species, box plots of prosomal width of two horseshoe crab species were constructed to investigate the changes of population in details.

Box plot of horseshoe crab populations in TC3

- 3.6.30 **Figure 3.7 of Appendix O** shows the changes of prosomal width of *Carcinoscorpius rotundicauda* and *Tachypleus tridentatus* in ST. As mentioned above, *Carcinoscorpius rotundicauda* was rarely found between September 2012 and December 2013 hence the data were lacking. From March 2014 to September 2018, the size of major population decreased, and more small individuals (i.e. lower whisker) were recorded after June of every year. It indicated a new round of spawning. Also, there were similar increasing trends of body size from September to June of next year between 2014 and 2017. It indicated a stable growth of individuals. The larger juveniles (i.e. upper whisker usually ranged 60 80 mm in prosomal width except one individual (prosomal width 107.04 mm) found in March 2017. It reflected that juveniles reaching this size would gradually migrate to sub-tidal habitats.
- 3.6.31 For *Tachypleus tridentatus*, the major size ranged 20-50 mm while the number of individuals fluctuated from September 2012 to June 2014. Then a slight but consistent growing trend was observed from September 2014 to June 2015. The prosomal width increased from 25 35 mm to 35 65 mm. As mentioned, the large individuals might have reached a suitable size for

migrating from the nursery soft shore to subtidal habitat. It accounted for the declined population in TC3. From March to September 2016, slight increasing trend of major size was noticed again. From December 2016 to June 2017, similar increasing trend of major size was noted with much higher number of individuals. It reflected new round of spawning. In September 2017, the major size decreased while the trend was different from previous two years. Such decline might be the cause of serial cyclone hit between June and September 2017 (to be discussed in the 'Seagrass survey' section). From December 2017 to September 2018, increasing trend was noted again. It indicated a stable growth of individuals. From September 2018 to that of next year, the average prosomal widths were decreased from 60mm to 36mm. It indicated new rounds of spawning occurred during September to November 2018. In December 2019, an individual with larger body size (prosomal width 65mm) was found in TC3 which reflected the stable growth of individuals. In March 2020, the average prosomal width (middle line of the whole box) of Tachypleus tridentatus in TC3 was 33.97mm which is smaller than that in December 2019. It was in normal fluctuation. From June 2020 to December 2020, no horseshoe crab was recorded in TC3. In Sep 2021, only one Tachypleus tridentatus with body size (prosomal width 38.78mm) was found in TC3. The decrease in the species population was considered to be related to hot weather in September, which may affect their activity. Across the whole monitoring period, the larger juveniles (upper whisker) usually reached 60 - 80 mm in prosomal width, even 90 mm occasionally. The juveniles reaching this size might gradually migrate to sub-tidal habitats.

### Box plot of horseshoe crab populations in ST

- 3.6.32 **Figure 3.8 of Appendix O** shows the changes of prosomal width of *Carcinoscorpius rotundicauda* and *Tachypleus tridentatus* in ST. As mentioned above, *Carcinoscorpius rotundicauda* was rarely found between September 2012 and December 2013 hence the data were lacking. From March 2014 to September 2018, the size of major population decreased and more small individuals (i.e. lower whisker) were recorded after June of every year. It indicated new round of spawning. Also there were similar increasing trends of body size from September to June of next year between 2014 and 2017. It indicated a stable growth of individuals. The larger juveniles (i.e. upper whisker usually ranged 60 80 mm in prosomal width except one individual (prosomal width 107.04 mm) found in March 2017. It reflected juveniles reaching this size would gradually migrate to sub-tidal habitats.
- For Tachypleus tridentatus, a consistent growing trend was observed for the major population 3.6.33 from December 2012 to December 2014 regardless of change of search record. The prosomal width increased from 15 - 30 mm to 60 - 70 mm. As mentioned, the large juveniles might have reached a suitable size for migrating from the nursery soft shore to subtidal habitat. From March to September 2015, the size of major population decreased slightly to a prosomal width 40 - 60 mm. At the same time, the number of individuals decreased gradually. It further indicated some of large juveniles might have migrated to sub-tidal habitat, leaving the smaller individuals on shore. There was an overall growth trend. In December 2015, two big individuals (prosomal width 89.27 mm and 98.89 mm) were recorded only while it could not represent the major population. In March 2016, the number of individual was very few in ST that no box plot could be produced. In June 2016, the prosomal width of major population ranged 50 - 70 mm. But it dropped clearly to 30 - 40 mm in September 2016 followed by an increase to 40 - 50 mm in December 2016, 40 - 70 mm in March 2017 and 50 - 60mm in June 2017. Based on overall higher number of small individuals from June 2016 to September 2017, it indicated another round of spawning. From September 2017 to June 2018, the major size range increased slightly from 40 – 50 mm to 45 – 60 mm indicating a continuous growth. In September 2018, decrease of major size was noted again that might reflect new round of spawning. Throughout the

monitoring period, the larger juveniles ranged 60-80 mm in prosomal width. Juveniles reaching this size would gradually migrate to sub-tidal habitats.

- 3.6.34 As a summary for horseshoe crab populations in TC3 and ST, there were spawning ground of *Carcinoscorpius rotundicauda* from 2014 to 2018 while the spawning time should be in spring. The population size was consistent in these two sampling zones. For *Tachypleus tridentatus*, small individuals were rarely found in both zones from 2014 to 2015. It was believed no occurrence of successful spawning. The existing individuals (that recorded since 2012) grew to a mature size and migrated to sub-tidal habitat. Hence the number of individuals decreased gradually. From 2016 to 2018, new rounds of spawning were recorded in ST while the population size increased to a moderate level.
- 3.6.35 In March 2019 to June 2019 and Dec 2021, no horseshoe crab juveniles (prosomal width <100mm) were recorded in TC3 and ST. All recorded horseshoe crabs were large individuals (prosomal width >100mm) or mating pairs which were all excluded from the data analysis. From September 2019 to September 2020, the population size of both horseshoe crab species in ST gradually increased to moderate level while their body sizes were mostly in small to medium range (~23 55mm). It indicated the natural stable growth of the horseshoe crab juveniles. In December 2020, the population size of both horseshoe crab species in ST dropped to low level while their body sizes were mostly in small to medium range (~28 56mm). It showed the natural mortality and seasonal variation of horseshoe crab. In June 2022, the population size of both horseshoe crab species in ST was kept as low-moderate level while their body sizes were mostly in small to medium range (~51–78mm). In September 2022, the population size of both horseshoe crab species in TC3 and ST was kept as low-moderate level while their body sizes were mostly in small to medium range (~56–62mm). In September 2023, the population size of both horseshoe crab species in TC3 and ST was kept as low-moderate level while their body sizes were mostly in small to medium range (~44-79mm).

### Impact of the HKLR project

3.6.36 It was the 49th survey of the EM&A programme during the construction period. Based on the monitoring results, no detectable impact on horseshoe crab was revealed due to HKLR project. The population change was mainly determined by seasonal variation, no abnormal phenomenon of horseshoe crab individual, such as large number of dead individuals on the shore had been reported.

### **Discussion**

3.6.37 There are two horseshoe crabs recorded in September 2024. The population of horseshoe crabs recorded in recent years has been in a decreasing trend since 2021, referring to Figure 3.5. It is noted that the inter-tidal habitat for the juvenile horseshoe crabs within the monitoring sites is become smaller in area due to increased seagrass colonization as indicated by seagrass monitoring results, i.e. seagrasses cover area increased in recent years (refer to **Figure 3.11 of Appendix O**). The juvenile horseshoe crabs prefer open soft mud/sand habitat as they can easily burrow in the mud/sand to hide themselves when the habitat exposed during low tide. When the mud/sand habitat was colonized by seagrasses, the roots of seagrasses made it difficult for horseshoe crab to burrow and hide. In this situation, horseshoe crabs may avoid habitat or being easily predated by predators such as birds.

#### **Seagrass Beds**

- 3.6.38 Two seagrass species Halophila ovalis and Zostera japonica were found in September 24. Halophila ovalis was found in TC3 and ST and Zostera japonica was found only in ST. In ST, there were six large sized of Halophila ovalis found at tidal zone 1.5m above C.D up to mangroves margin. Similar to last monitoring, the larger strand had an area of ~10000m2 in moderate vegetation coverage (60-80%), ~9000m2 in moderate vegetation coverage (50-60%),~1000m2 in moderate vegetation coverage (30-50%) and three ~600-900m2 in low to moderate vegetation coverage (10 30%). In TC3, 3 large patches of Halophila ovalis were found in tidal zone 1.5m above C.D. The larger strand had area ~10000m2 in moderate vegetation coverage (50-60%), ~4000m2 in moderate vegetation coverage (40-50%) and ~2000m2 in low to moderate vegetation coverage (15-30%). At close vicinity to mangrove, one small sized (25m2) of Zostera japonica beds were observed at tidal zone 2.0m above C.D in ST along part of mangrove margin. Table 3.2 summarizes the results of the present seagrass beds survey, and the photograph records of the seagrass are shown in Figure 3.9 of Appendix O. The complete record throughout the monitoring period is presented in Annex III of Appendix O.
- 3.6.39 Since the commencement of the EM&A monitoring programme, two species of seagrass *Halophila ovalis* and *Zostera japonica* were recorded in TC3 and ST (**Figure 3.10 of Appendix O**). In general, *Halophila ovalis* was occasionally found in TC3 in few small to medium patches. But it was commonly found in ST in medium to large seagrass bed. Moreover, it had sometimes grown extensively and had covered significant mudflat area at 0.5 2.0 m above C.D. between TC3 and ST. Another seagrass species *Zostera japonica* was found in ST only. It was relatively lower in vegetation area and co-existed with *Halophila ovalis* nearby the mangrove strand at 2.0 m above C.D.
- 3.6.40 According to the previous results, majority of seagrass bed was confined in ST, the temporal change of both seagrass species was investigated in details:

Temporal variation of seagrass beds in ST

3.6.41 Figure 3.11 of Appendix O shows the changes of estimated total area of seagrass beds in ST along the sampling months. For Zostera japonica, it was not recorded in the 1st and 2nd surveys of monitoring programme. Seasonal recruitment of few, small patches (total seagrass area: 10 m²) was found in March 2013 that grew within the large patch of seagrass Halophila ovalis. Then, the patch size increased and merged gradually with the warmer climate from March to June 2013 (15 m<sup>2</sup>). However, the patch size decreased and remained similar from September 2013 (4 m<sup>2</sup>) to March 2014 (3 m<sup>2</sup>). In June 2014, the patch size increased obviously again (41 m²) with warmer climate followed by a decrease between September 2014 (2 m²) and December 2014 (5 m²). From March to June 2015, the patch size increased sharply again (90 m<sup>2</sup>). It might be due to the disappearance of the originally dominant seagrass Halophila ovalis resulting in less competition for substratum and nutrients. From September 2015 to June 2016, it was found coexisting with seagrass Halophila ovalis with steady increasing patch size (from 44 m<sup>2</sup> to 115 m<sup>2</sup>) and variable coverage. In September 2016, the patch size decreased again to (38 m²) followed by an increase to a horizontal strand (105.4 m²) in June 2017. And it did no longer co-exist with Halophila ovalis. Between September 2014 and June 2017, an increasing trend was noticed from September to June of next year followed by a rapid decline in September of next year. It was possibly the causes of heat stress, typhoon and stronger grazing pressure during wet season. However, such increasing trend was not found from September 2017 to March 2021, while no patch of Zostera japonica was found. From June 2021, the species was recorded again in area of 45m<sup>2</sup>. The recorded area of the seagrass bed in September 2021 survey was slightly decreased to 15m<sup>2</sup>.

- 3.6.42 For *Halophila ovalis*, it was recorded as 3 4 medium to large patches (area 18.9- 251.7 m<sup>2</sup>; vegetation coverage 50 – 80%) beside the mangrove vegetation at tidal level 2 m above C.D. in September 2012. The total seagrass bed area grew steadily from 332.3 m<sup>2</sup> in September 2012 to 727.4 m<sup>2</sup> in December 2013. Flowers were observed in the largest patch during its flowering period. In March 2014, 31 small to medium patches were newly recorded (variable area 1 – 72 m<sup>2</sup> per patch, vegetation coverage 40-80% per patch) in lower tidal zone between 1.0 and 1.5 m above C.D. The total seagrass area increased further to 1350 m<sup>2</sup>. In June 2014, these small and medium patches grew and extended to each other. These patches were no longer distinguishable and were covering a significant mudflat area of ST. It was generally grouped into 4 large patches (1116 - 2443 m<sup>2</sup>) of seagrass beds characterized of patchy distribution, variable vegetable coverage (40-80%) and smaller leaves. The total seagrass bed area increased sharply to 7629 m<sup>2</sup>. In September 2014, the total seagrass area declined sharply to 1111m<sup>2</sup>. There were only 3-4 small to large patches (6 – 253 m<sup>2</sup>) at high tidal level and 1 large patch at low tidal level (786 m<sup>2</sup>). Typhoon or strong water current was a possible cause (Fong, 1998). In September 2014, there were two tropical cyclone records in Hong Kong (7th – 8<sup>th</sup>September: no cyclone name, maximum signal number 1; 14<sup>th</sup> – 17<sup>th</sup> September: Kalmaegi, maximum signal number 8SE) before the seagrass survey dated 21st September 2014. The strong water current caused by the cyclone, Kalmaegi especially, might have given damage to the seagrass beds. In addition, natural heat stress and grazing force were other possible causes reducing seagrass beds area. Besides, very small patches of Halophila ovalis could be found in other mud flat area in addition to the recorded patches. But it was hardly distinguished due to very low coverage (10 – 20%) and small leaves.
- 3.6.43 In December 2014, all the seagrass patches of *Halophila ovalis* disappeared in ST. **Figure 3.12 of Appendix O** shows the difference of the original seagrass beds area nearby the mangrove vegetation at high tidal level between June 2014 and December 2014. Such rapid loss would not be seasonal phenomenon because the seagrass beds at higher tidal level (2.0 m above C.D.) were present and normal in December 2012 and 2013. According to Fong (1998), similar incident had occurred in ST in the past. The original seagrass area had declined significantly during the commencement of the construction and reclamation works for the international airport at Chek Lap Kok in 1992. The seagrass almost disappeared in 1995 and recovered gradually after the completion of reclamation works. Moreover, incident of rapid loss of seagrass area was also recorded in another intertidal mudflat in Lai Chi Wo in 1998 with unknown reason. Hence, *Halophila ovalis* was regarded as a short-lived and *r* strategy seagrass that could colonize areas in short period but disappears quickly under unfavourable conditions (Fong, 1998).

### Unfavourable conditions to seagrass Halophila ovalis

- 3.6.44 Typhoon or strong water current was suggested as one unfavorable condition to *Halophila ovalis* (Fong, 1998). As mentioned above, there were two tropical cyclone records in Hong Kong in September 2014. The strong water current caused by the cyclones might have given damage to the seagrass beds.
- 3.6.45 Prolonged light deprivation due to turbid water would be another unfavorable condition. Previous studies reported that *Halophila ovalis* had little tolerance to light deprivation. During experimental darkness, seagrass biomass declined rapidly after 3-6 days and seagrass died completely after 30 days. The rapid death might be due to shortage of available carbohydrate under limited photosynthesis or accumulation of phytotoxic end products of anaerobic respiration (details see Longstaff *et al.*, 1999). Hence the seagrass bed of this species was susceptible to temporary light deprivation events such as flooding river runoff (Longstaff and Dennison, 1999).

- 3.6.46 In order to investigate any deterioration of water quality (e.g. more turbid) in ST, the water quality measurement results at two closest monitoring stations SR3 and IS5 of the EM&A programme were obtained from the water quality monitoring team. Based on the results from June to December 2014, the overall water quality was in normal fluctuation except there was one exceedance of suspended solids (SS) at both stations in September. On 10th September 2014, the SS concentrations measured during mid-ebb tide at stations SR3 (27.5 mg/L) and IS5 (34.5 mg/L) exceeded the Action Level (≤ 23.5 mg/L and 120% of upstream control station's reading) and Limit Level (≤ 34.4 mg/L and 130% of upstream control station's reading) respectively. The turbidity readings at SR3 and IS5 reached 24.8 – 25.3 NTU and 22.3 – 22.5 NTU, respectively. The temporary turbid water should not be caused by the runoff from upstream rivers. Because there was no rain or slight rain from 1st to 10th September 2014 (daily total rainfall at the Hong Kong International Airport: 0 – 2.1 mm; extracted from the climatological data of Hong Kong Observatory). The effect of upstream runoff on water quality should be neglectable in that period. Moreover the exceedance of water quality was considered unlikely to be related to the contract works of HKLR according to the 'Notifications of Environmental Quality Limits Exceedances' provided by the respective environmental team. The respective construction of seawall and stone column works, which possibly caused turbid water, was carried out within silt curtain as recommended in the EIA report. Moreover there was no leakage of turbid water, abnormity or malpractice recorded during water sampling. In general, the exceedance of suspended solids concentration was considered to be attributed to other external factors, rather than the contract works.
- 3.6.47 Based on the weather condition and water quality results in ST, the co-occurrence of cyclone hit and turbid waters in September 2014 might have combined the adverse effects on *Halophila ovalis* that leaded to disappearance of this short-lived and *r*-strategy seagrass species. Fortunately *Halophila ovalis* was a fast-growing species (Vermaat *et al.*, 1995). Previous studies showed that the seagrass bed could be recovered to the original sizes in 2 months through vegetative propagation after experimental clearance (Supanwanid, 1996). Moreover it was reported to recover rapidly in less than 20 days after dugong herbivory (Nakaoka and Aioi, 1999). As mentioned, the disappeared seagrass in ST in 1995 could recover gradually after the completion of reclamation works for international airport (Fong, 1998). The seagrass beds of *Halophila ovalis* might recolonize in the mudflat of ST through seed reproduction as long as there was no unfavourable condition in the coming months.

## Recolonization of seagrass beds

3.6.48 Figure 3.12 of Appendix O shows the recolonization of seagrass bed in ST from December 2014 to September 2024. From March to June 2015, 2 - 3 small patches of Halophila ovalis were newly found co-inhabiting with another seagrass species Zostera japonica. But the total patch area of Halophila ovalis was still very low compared with previous records. The recolonization rate was low while cold weather and insufficient sunlight were possible factors between December 2014 and March 2015. Moreover, it would need to compete with seagrass Zostera japonica for substratum and nutrient, because Zostera japonica had extended and covered the original seagrass bed of Halophila ovalis at certain degree. From June 2015 to March 2016, the total seagrass area of *Halophila ovalis* had increased rapidly from 6.8 m<sup>2</sup> to 230.63 m<sup>2</sup>. It had recolonized its original patch locations and covered its competitor Zostera japonica. In June 2016, the total seagrass area increased sharply to 4707.3m2. Like the previous records of March to June 2014, the original patch area of Halophila ovalis increased further to a horizontally long strand. Another large seagrass beds colonized the lower tidal zone (1.0 – 1.5 m above C.D.). In September 2016, this patch extended much and covered significant soft mud area of ST, resulting in sharp increase of total area (24245 m<sup>2</sup>). It indicated the second extensive colonization of this r-selected seagrass. In December 2016, this extensive seagrass

patch decreased in size and had been separated into few, undistinguishable patches. Moreover, the horizontal strand nearby the mangrove vegetation decreased in size. The total seagrass bed decreased to 12550  $\text{m}^2$ . From March to June 2017, the seagrass bed area remained generally stable (12438- 17046.5  $\text{m}^2$ ) but the vegetation coverage fluctuated (20 – 50% in March 2017 to 80 – 100% in June 2017). The whole recolonization process took about 2.5 years.

#### Second disappearance of seagrass bed

- 3.6.49 In September 2017, the whole seagrass bed of *Halophila ovalis* disappeared again along the shore of TC3 and ST (**Figure 3.12 of Appendix O**). Like the first disappearance of seagrass bed occurred between September and December 2014, strong water current (e.g. cyclone) or deteriorated water qualities (e.g. high turbidity) was the possible cause.
- 3.6.50 Between the survey periods of June and September 2017, there were four tropical cyclone records in Hong Kong (Merbok in 12- 13<sup>th</sup>, June; Roke in 23<sup>rd</sup>, Jul.; Hato in22 23<sup>rd</sup>, Aug.; Pakhar in 26 27<sup>th</sup>, Aug.) (Online database of Hong Kong Observatory) All of them reached signal 8 or above, especially Hato with highest signal 10.
- 3.6.51 According to the water quality monitoring results (July to August 2017) of the two closest monitoring stations SR3 and IS5 of the respective EM&A programme, the overall water quality was in normal fluctuation. There was an exceedance of suspended solids (SS) at SR3 on 12 July 2017. The SS concentration reached 24.7 mg/L during mid-ebb tide, which exceeded the Action Level (≤ 23.5 mg/L). But it was far below the Limit Level (≤ 34.4 mg/L). Since such exceedance was slight and temporary, its effect to seagrass bed should be minimal.
- Overall, the disappearance of seagrass beds in ST has believed the cause of serial cyclone hit in July and August 2017. Based on previous findings, the seagrass beds of both species were expected to recolonize in the mudflat if the vicinal water quality was normal. The whole recolonization process (from few, small patches to extensive strand) would gradually lasting at least 2 years. From December 2017 to March 2018, there was still no recolonization of few, small patches of seagrass at the usual location (Figure 3.12 of Appendix O). It was different from the previous round (March 2015 – June 2017). Until June 2018, the new seagrass patches with small-medium size were found at the usual location (seaward side of mangrove plantation at 2.0 m C.D.) again, indicating the recolonization. However, the seagrass bed area decreased sharply to 22.5 m<sup>2</sup> in September 2018. Again it was believed that the decrease was due to the hit of the super cyclone in September 2018 (Mangkhuton 16th September, highest signal 10). From December 2018 to June 2019, the seagrass bed area increased from 404 m<sup>2</sup> to 1229 m<sup>2</sup> while the vegetation coverage is also increased (December 2018: 5-85%; March 2019: 50 -100% and June 2019: 60 - 100%). Relatively, the whole recolonization process would occur slower than the previous round (more than 2 years). From September 2019 to March 2021, the seagrass bed area in ST slightly decreased from 1200 m<sup>2</sup> to 942.05 m<sup>2</sup>, which were in normal fluctuation. From March 2021 to December 2021, the seagrass bed area in ST decreased from 942.05 m<sup>2</sup> to 680m<sup>2</sup>, which were in normal fluctuation. In March 2022, the seagrass bed area in ST increased significantly to approximately 2040 m<sup>2</sup>, which believed to be related to more rain in current dry season. It was observed that the brown filamental algae bloom occurred at ST site in March 2022. Distribution of the algae was overlapped with seagrass beds, mainly the species Halophila ovalis and the algae was grown over the top of the seagrass. In some areas, the brown filamental algae fully covered the seagrass bed, referring to Figure 3.9. The seagrass was still alive when checked during the field survey. Whether the algae bloom will kill seagrass in longer period time is unknown. The seagrass distribution and health condition should be checked in the coming June monitoring. The algae bloom of the brown filamental algae at the seagrass bed disappeared as observed in June 2022, referring to Figure 3.9. Seagrass in December 2022 and September 2022 have decreased compared to June 2022 due to normal

seasonal change. Seagrass in March 2023 have increased compare to previous quarter due to normal seasonal change. Seagrass in June 2023 have further increased around 20% compared to the previous period. Seagrass in September and December 2023 have decreased compared to previous quarter due to normal seasonal change. In March 2024, seagrass increased compared to the previous quarter. In September 2024, seagrass coverage increased compare to the previous quarter.

### Impact of the HKLR project

3.6.53 It was the 49th survey of the EM&A Programme during construction period. Throughout the monitoring period, the disappearance of seagrass beds was believed to be the cause of cyclone hits rather than impact of HKLR project. The seagrass bed was recolonized since there had been a gradual increase in size and number from December 2018 to June 2019 after the hit of the super cyclone in September 2018. The seagrass bed area decreased from March 2021 to December 2021, which was in normal fluctuation. It is observed that the seagrass *Halophila ovalis* covered a larger area than before. Total seagrass bed area significantly increased from March 2022 to June 2022 and slightly reduced in September 2022. Seagrass in September and December 2023 have decreased compared to previous quarter and increased in March, June, and September 2024.

#### **Intertidal Soft Shore Communities**

#### Substratum

- 3.6.54 **Table 3.3** and **Figure 3.13 of Appendix O** show the substratum types along the horizontal transect at every tidal level in all sampling zones. The relative distribution of substratum types was estimated by categorizing the substratum types (Gravels & Boulders / Sands / Soft mud) of the ten random quadrats along the horizontal transect. The distribution of substratum types varied among tidal levels and sampling zones:
  - In TC1, high percentages of 'Gravels and Boulders' (85%) were recorded at a high tidal level. At mid tidal level, 'Gravels and Boulders' was the main substratum type (80%), following by 'Sands' (10%) and 'Soft mud' (10%). At low tidal level, 'Soft mud' was the main substratum type (90%), followed by 'Sands' (10%).
  - In TC2, high percentages of 'Gravels and Boulders' (90%) was recorded at high tidal level, following by 'Sands' (5%) and soft mud (5%). At mid tidal levels, Gravels and Boulders' was the main substratum type (70%), following by 'Sands' (15%) and 'Soft mud' (15%). At low tidal level, 'Soft mud' covered 90%, 'Gravels and Boulders' and 'Sands' covered the remaining 10% of the transect
  - In TC3, the higher percentage of 'Gravels and Boulders' was recorded at high tidal level (80%), following by 'Sands' and Soft mud covered remaining 20%. At mid tidal level, 'Gravels and Boulders' was the main substratum type (60%), following by 'Sands' (20%) and 'Soft mud' 20%). At low tidal level, 'Soft mud' covered 95% of the transect, and 'Sands' covered 5% of the transect
  - In ST, 'Gravels and Boulders' was the main substratum type (90%) at high tidal level, followed by 'Sands' (5%) and 'Soft mud' (5%). At mid tidal levels, 'Gravels and Boulders' was the main substratum type (70%), following by 'Sands' (20%) and 'Soft mud' (10%). At low tidal level, 'Soft mud' was the main substratum type (95%), 'Sands' covered 5% of the transect.



3.6.55 There was neither consistent vertical nor horizontal zonation pattern of substratum type in all sampling zones. Such heterogeneous variation should be caused by different hydrology (e.g. wave in different direction and intensity) received by the four sampling zones.

#### Soft shore communities

- 3.6.56 **Table 3.4 of Appendix O** lists the total abundance, density and number of taxon of every phylum in this survey. A total of 7,580 individuals were recorded. Mollusca was the most abundant phylum (total abundance 6,633 ind., density 221 ind. m-², relative abundance 87.5%). The second and third were Arthropoda 559 ind., 19 ind. m-², 7.4%) which followed by Sipuncula (172 ind., 6 ind. m-², 2.3%) and Annelida (102 ind., 3 ind. m-², 1.3%), respectively. The fifth was Cnidania with total abundance 60 ind., density 2 ind.m-² and relative abundance 0.8%. The sixth was Nemertea with total abundance 39 ind., density 1 ind.m-² and relative abundance 0.5%. Platyhelminthes was very low in abundances (density 1 ind. m-², relative abundance 0.2%). Moreover, the most diverse phylum was Mollusca (32 taxa) followed by Arthropoda (6 taxa). Annelida (3 taxa) and Sipuncula (2 taxa). There was 1 taxon for Nemertea, Cnidaria and Platyhelminthes.
- 3.6.57 The taxonomic resolution and complete list of recorded fauna are shown in Appendix OV and V respectively. As reported in June 2018, taxonomic revision of three potamidid snail species was conducted according to the latest identification key published by Agriculture, Fisheries and Conservation Department (details see AFCD, 2018), the species names of following gastropod species were revised:
  - · Cerithidea cingulata was revised as Pirenella asiatica
  - · Cerithidea djadjariensis was revised as Pirenella incisa
  - Cerithidea rhizophorarum was revised as Cerithidea moerchii

Moreover, taxonomic revision was conducted on another snail species while the specie name was revised:

- Batillaria bornii was revised as Clypeomorus bifasciata
- 3.6.58 In March 2021, an increased number of sea slugs and their eggs were observed in all sampling zones. It may due to the breeding season of sea slug and the increased of algae on the intertidal.
- 3.6.59 **Table 3.5 of Appendix O** shows the number of individuals, relative abundance and density of each phylum in every sampling zone. The total abundance (1,787 2,009 ind.) varied among the four sampling zones while the phyla distributions were similar. In general, Mollusca was the most dominant phylum (no. of individuals: 1,548 1,793 ind.; relative abundance 83.6% 89.2%; density 206 239 ind. m<sup>-2</sup>). Other phyla were much lower in number of individuals. Arthropoda (109 225 ind.; 5.4% 12.1%; 15 30 ind. m<sup>-2</sup>) was common phyla relatively. Other phyla were very low in abundance in all sampling zones.

### Dominant species in every sampling zone

- 3.6.60 **Table 3.6** lists the abundant species in every sampling zone. In the present survey, most of the listed abundant species were of low to moderate densities (42 95 ind. m<sup>-2</sup>). Few of the listed species were of high or very high density (>100 ind. m<sup>-2</sup>), which were regarded as dominant species. Other listed species of lower density (<42 ind. m<sup>-2</sup>) were regarded as common species.
- 3.6.61 In TC1, the substratum was mainly 'Gravels and Boulders' at high and mid tidal levels. At high tidal level, the rock oyster *Saccostrea cucullata* (mean density 109 ind. m<sup>-2</sup>; relative abundance 39%) was the dominant species found at high density and the gastropod *Monodonta labio* (65



ind. m<sup>-2</sup>; relative abundance 23%) was of low to moderate density. At mid tidal level, the rock oyster *Saccostrea cucullata* (80 ind. m<sup>-2</sup>, 33%) was at dominant species with low to moderate density. The gastropod *Monodonta labio* (51 ind. m<sup>-2</sup>, 21%) was at low to moderate densities, followed by *Batillaria zonalis* (36ind. M<sup>-2</sup>, 15%) at low to moderate densities. At low tidal level (main substratum type 'Soft mud'), the *Batillaria multiformis* (44 ind. m<sup>-2</sup>, 22%), the *Nodilittorina radiata* (39 ind. m<sup>-2</sup>, 20%) and *Barbatia virescens* (32 ind. m<sup>-2</sup>, 16%) were of lower density, regarded as common species.

- 3.6.62 In TC2, the substratum types were mainly 'Gravels and Boulders' at a high tidal level. The rock oyster *Saccostrea cucullata* (113 ind. m<sup>-2</sup>, 38%) was the dominant species found at high density. The gastropod *Monodonta labio* (60 ind. m<sup>-2</sup>, 20%) was dominant at low to moderate density and the *Batillaria multiformis* (38 ind. m<sup>-2</sup>, 13%) was at lower density. At mid tidal level (main substratum types 'Soft mud' and 'Gravels and Boulders'), rock oyster *Saccostrea cucullata* (79 ind. m<sup>-2</sup>, 34%), gastropods *Monodonta zonalis* (32 ind. m<sup>-2</sup>, 14%) and *Batillaria labio* (38 ind. m<sup>-2</sup>, 16%) were dominant at low density. Substratum types 'Soft Mud' were mainly distributed at low tidal level, the *Barbatia virescens* (54 ind. m<sup>-2</sup>, 26%) was dominant at low densities, the *Batillaria multiformis* (40 ind. m<sup>-2</sup>, 19%) were of lower densities, regarded as common species.
- 3.6.63 In TC3, the substratum type was mainly 'Gravels and Boulders' at high tidal level. The rock oyster *Saccostrea cucullata* (117 ind. m<sup>-2</sup>, 40%) was of dominant species at high density and the gastropod *Monodonta labio* (66 ind. m<sup>-2</sup>, 22%) was of low to moderate density. At mid tidal level (main substratum types 'Gravels and Boulders'), the rock oyster *Saccostrea cucullata* (86 ind. m<sup>-2</sup>, 35%) was of the dominant species at low to moderate density. The gastropod *Monodonta labio* (40 ind. m<sup>-2</sup>, 17%) was at low density level. At low tidal level, the major substratum type was 'Soft mud'. The *Barbatia virescens* (51 ind. m<sup>-2</sup>, 22%) at low to moderate density. The *Lunella granulate* (37 ind. m<sup>-2</sup>, 16%), *Batillaria multiformis* (35 ind. m<sup>-2</sup>, 15%) were dominant at low densities.
- 3.6.64 In ST, the major substratum type was 'Gravels and Boulders' at high tidal level. At high tidal level, the rock oyster *Saccostrea cucullata* (110 ind. m<sup>-2</sup>, 38%) was abundant at high density. The gastropods *Monodonta labio* (48 ind. m<sup>-2</sup>, 16%) were at low to moderate densities. At mid tidal level (main substratum types 'Gravels and Boulders'), the gastropod *Monodonta labio* (100 ind. m<sup>-2</sup>, 33%) was abundant at high density. The rock oyster *Saccostrea cucullata* (82 ind. m<sup>-2</sup>, 27%) was the dominant species at low to moderate densities. At low tidal level (major substratum: 'Soft mud'), the *Batillaria zonalis* (61 ind. m<sup>-2</sup>, 29%) was at low to moderate densities and *Lunella granulata* (39 ind. m<sup>-2</sup>, 18%) was at low density.
- 3.6.65 In general, there was no consistent zonation pattern of species distribution across all sampling zones and tidal levels. The species distribution was determined by the type of substratum primarily. In general, rock oyster *Saccostrea cucullata* (776 ind.), gastropods *Monodonta labio* (468 ind.) and *Batillaria multiformis* (188 ind.) were the most common species on gravel and boulders substratum. *Batillaria zonalis* (130 ind.) was the most common species on sands and soft mud substrata.
  - Biodiversity and abundance of soft shore communities
- 3.6.66 **Table 3.7 of Appendix O** shows the mean values of species number, density, and biodiversity index H' and species evenness J of soft shore communities at every tidal level and in every sampling zone. As mentioned above, the differences among sampling zones and tidal levels were determined by the major type of substratum primarily.
- 3.6.67 Among the sampling zones, the mean species number was varied from 15 18 spp. 0.25 m<sup>-2</sup> among the four sampling zones. The mean densities of ST (269 ind. m<sup>-2</sup>) and TC3 (257 ind. m<sup>-2</sup>)

- <sup>2</sup>) is higher than TC2 (247 ind. m<sup>-2</sup> TC1 (238 ind. m<sup>-2</sup>). The higher densities of ST and TC3 are due to the relatively high number of individuals in each quadrat. The mean H' for TC3 was 2.23, ST was 2.2, TC2 was 2.13 and TC1 was 2.07, followed by while the mean J of ST and TC3 was 0.8, slightly higher than TC1 and TC2 (0.77). This can be due to the relatively non-even taxa distribution.
- 3.6.68 In the present survey, no clear trend of mean species number, mean density, *H*' and *J* observed among the tidal level.
- 3.6.69 **Figures 3.14-3.17 of Appendix O** show the temporal changes of mean species number, mean density, *H'* and *J* at every tidal level and in every sampling zone along the sampling months. In general, all the biological parameters fluctuated seasonally throughout the monitoring period. Lower mean species number and density were recorded in dry season (December) but the mean *H'* and *J* fluctuated within a limited range.
- 3.6.70 From June to December 2017, there were steady decreasing trends of mean species number and density in TC2, TC3 and ST regardless of tidal levels. It might be an unfavorable change reflecting environmental stress. The heat stress and serial cyclone hit were believed to be the causes during the wet season of 2017. From March 2018 to September 2024 (present survey), generally increases of mean species number and density were observed in all sampling zones. It indicated the recovery of intertidal community.

#### Impact of the HKLR project

3.6.71 It was the 49<sup>th</sup> survey of the EM&A programme during the construction period. Based on the results, impacts of the HKLR project were not detected on intertidal soft shore community. Abnormal phenomena (e.g. rapid, consistent or non-seasonal decline of fauna densities and species number) were not recorded.

### 3.7 Solid and Liquid Waste Management Status

- 3.7.1 The Contractor registered with EPD as a Chemical Waste Producer on 12 July 2012 for the Contract. Sufficient numbers of receptacles were available for general refuse collection and sorting.
- 3.7.2 The summary of waste flow table is detailed in **Appendix K**.
- 3.7.3 The Contractor was reminded that chemical waste containers should be properly treated and stored temporarily in designated chemical waste storage area on site in accordance with the Code of Practice on the Packaging, Labelling and Storage of Chemical Wastes.

### 3.8 Environmental Licenses and Permits

3.8.1 The valid environmental licenses and permits during the reporting period are summarized in **Appendix L.** 

### 4 Environmental Complaint and Non-compliance

#### 4.1 Environmental Exceedances

4.1.1 The detailed air quality, noise, water quality and dolphin exceedances are provided in **Appendix M**. Also, the summaries of the environmental exceedances are presented as follows:

#### **Air Quality**

4.1.2 No Action Level and Limit level exceedances of 1-hr TSP and 24-hr TSP were recorded at AMS5 and AMS6 during the reporting period.

#### **Noise**

4.1.3 No Action/Limit Level exceedances for noise were recorded during daytime on normal weekdays of the reporting period.

### **Water Quality**

4.1.4 For marine water quality monitoring, no Action Level and Limit Level exceedances of dissolved oxygen level, turbidity level and suspended solid level were recorded.

#### **Dolphin**

- 4.1.5 There was a Limit Level exceedance of dolphin monitoring for the quarterly monitoring data (between September 2024 and November 2024). According to the contractor's information, toe loading removal works were undertaken for HKLR03 during the quarter of September 2024 and November 2024.
- 4.1.6 There is no evidence showing the current LL non-compliance directly related to the construction works of HKLR03 (where the amounts of working vessels for HKLR03 have been decreasing), although the generally increased amount of vessel traffic in NEL during the impact phase has been partly contributed by HKLR03 works since October 2012. It should also be noted that work area under HKLR03 (adjoining the Airport Island) situates in waters which has rarely been used by dolphins in the past, and the working vessels under HKLR03 have been travelling from source to destination in accordance with the Marine Travel Route to minimize impacts on Chinese White Dolphin (CWD). In addition, the contractor will implement proactive mitigation measures such as avoiding anchoring at Marine Department's designated anchorage site Sham Shui Kok Anchorage (near Brothers Island) as far as practicable.
- 4.1.7 All dolphin protective measures are fully and properly implemented in accordance with the EM&A Manual, EIA report and EP. According to the Regular Marine Travel Route Plan, the travelling speed of vessels must not exceed 5 knots when crossing the edge of the Brothers Marine Park. The Contractor will continue to provide training for skippers to ensure that their working vessels travel from source to destination to minimize impacts on Chinese White Dolphin and avoid anchoring at Marine Department's designated anchorage site Sham Shui Kok Anchorage (near Brothers Island) as far as practicable. Also, it is recommended to complete the marine works of the Contract as soon as possible so as to reduce the overall duration of impacts and allow the dolphins population to recover as early as possible.

## 4.2 Summary of Environmental Complaint, Notification of Summons and Successful Prosecution

4.2.1 There was no complaint received in relation to the environmental impacts during this reporting period. The details of cumulative statistics of Environmental Complaints are provided in **Appendix N**.

4.2.2 No notification of summons and prosecution was received during the reporting period. Statistics on notifications of summons and successful prosecutions are summarized in **Appendix M**.

#### 5 Comments. Recommendations and Conclusion

### 5.1 Comments

5.1.1 According to the environmental site inspections undertaken during the reporting period, no comments were issued.

#### 5.2 Recommendations

- 5.2.1 The impact monitoring programme ensured that any deterioration in environmental condition was readily detected and timely actions taken to rectify any non-compliance. Assessment and analysis of monitoring results collected demonstrated the environmental impacts of the contract. With implementation of the recommended environmental mitigation measures, the contract's environmental impacts were considered environmentally acceptable. The weekly environmental site inspections ensured that all the environmental mitigation measures recommended were effectively implemented.
- 5.2.2 The recommended environmental mitigation measures, as included in the EM&A programme, effectively minimize the potential environmental impacts from the contract. Also, the EM&A programme effectively monitored the environmental impacts from the construction activities and ensure the proper implementation of mitigation measures. No particular recommendation was advised for the improvement of the programme.

#### 5.3 Conclusions

5.3.1 The construction phase and EM&A programme of the Contract commenced on 17 October 2012. This is the forty-ninth Quarterly EM&A Report which summarizes the monitoring results and audit findings of the EM&A programme during the reporting period from 1 September 2024 to 30 November 2024.

#### Air Quality

5.3.2 No Action Level and Limit Level exceedances of 1-hr TSP and 24-hr TSP were recorded at AMS5 and AMS6 during the reporting period. The existing air quality monitoring location AMS6 - Dragonair / CNAC (Group) Building (HKIA) was handed over to Airport Authority Hong Kong on 31 March 2021. 1-hr and 24-hr TSP monitoring at AMS6 was temporarily suspended starting from 1 April 2021 and resumed on 7 August 2024.

#### **Noise**

5.3.3 No Action/Limit Level exceedances for noise were recorded during daytime on normal weekdays of the reporting period.

### **Water Quality**

5.3.4 For marine water quality monitoring, no Action Level and Limit Level exceedances of dissolved oxygen level, turbidity level and suspended solid level were recorded during the reporting month.
Dolphin

5.3.5 During the present quarter of dolphin monitoring, no adverse impact from the activities of this construction project on Chinese White Dolphins was noticeable from general observations.

- 5.3.6 Although dolphins rarely occurred in the area of HKLR03 construction in the past and during the baseline monitoring period, it is apparent that dolphin usage has been significantly reduced in NEL since 2012, and many individuals have shifted away from the important habitat around the Brothers Islands.
- 5.3.7 It is critical to continuously monitor the dolphin usage in North Lantau region to determine whether the dolphins are continuously affected by the construction activities in relation to the HZMB-related works, and whether suitable mitigation measure can be applied to revert the situation.

#### Mudflat - Sedimentation Rate

5.3.8 This measurement result was generally and relatively higher than the baseline measurement at S1, S2, S3 and S4. The mudflat level is continuously increased.

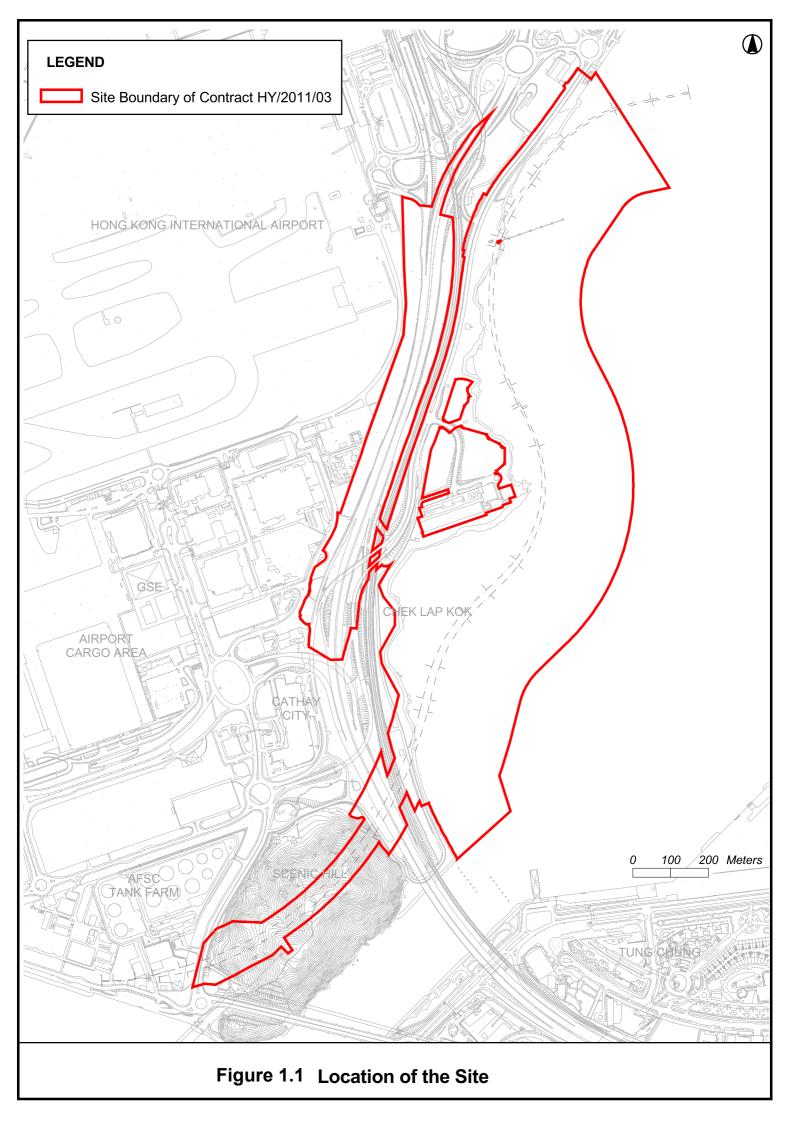
#### Mudflat - Ecology

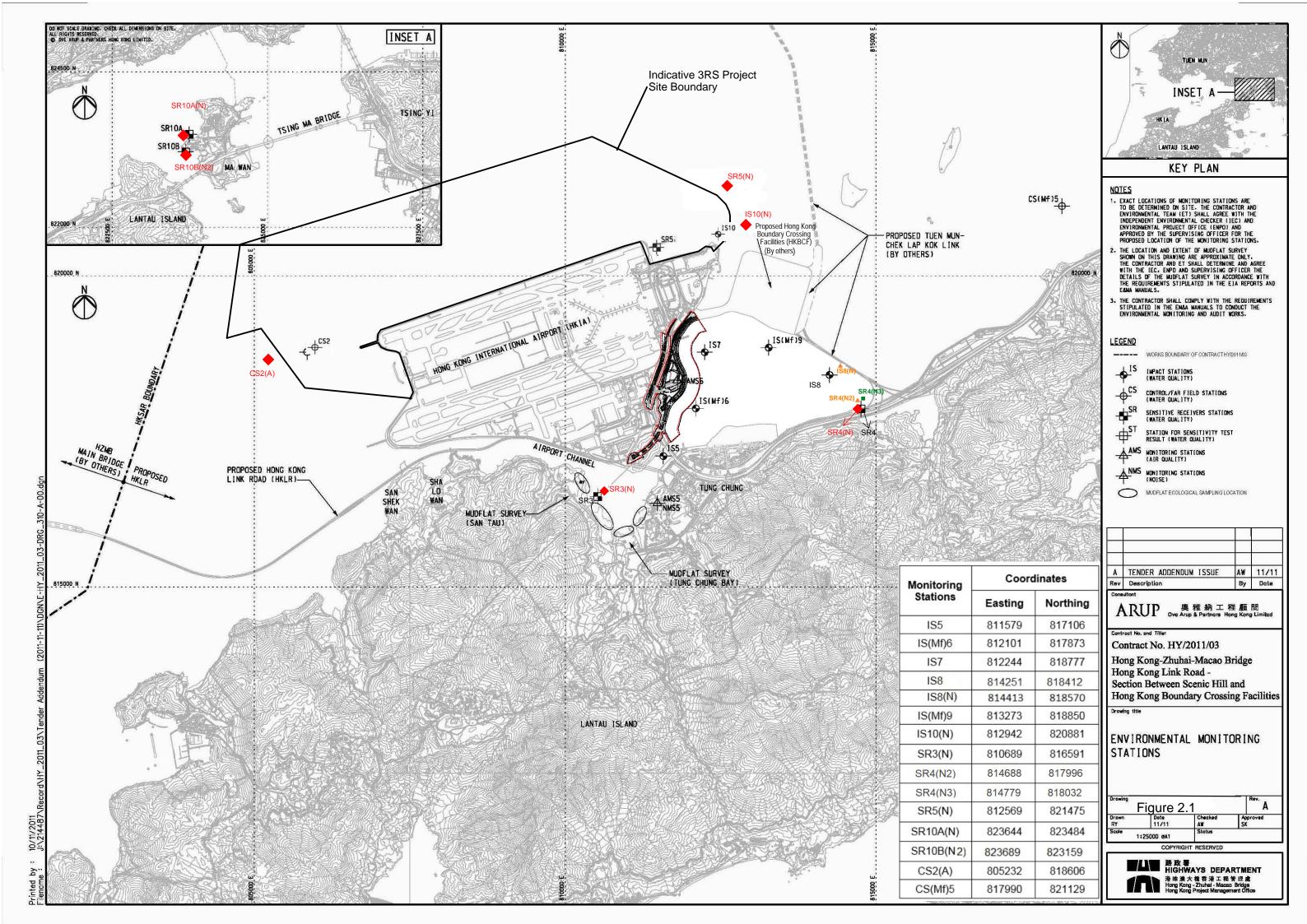
5.3.9 The September 2024 survey results indicate that impacts of the HKLR project were not detected on intertidal soft shore community. Based on the monitoring results, no detectable impact on horseshoe crab was revealed due to HKLR project. The population change was mainly determined by seasonal variation, no abnormal phenomenon of horseshoe crab individual, such as large number of dead individuals on the shore had been reported. Throughout the monitoring period, the disappearance of seagrass beds was believed to be the cause of cyclone hits rather than impact of HKLR project. The seagrass bed was recolonized since there had been a gradual increase in size and number from December 2018 to June 2019 after the hit of the super cyclone in September 2018. The seagrass bed area decreased from March 2021 to December 2021, which was in normal fluctuation. It is observed that the seagrass Halophila ovalis covered a larger area than before. Total seagrass bed area significantly increased from March 2022 to June 2022 and slightly reduced in September 2022. Seagrass in September and December 2023 have decreased compared to previous quarter and increased in March, June, and September 2024. Based on the results, impacts of the HKLR project were not detected on intertidal soft shore community. Abnormal phenomena (e.g. rapid, consistent or non-seasonal decline of fauna densities and species number) were not recorded.

### **Environmental Site Inspection and Audit**

- 5.3.10 Environmental site inspection was carried out on 5, 11, 19 and 27 September 2024; 2, 9, 16, 25 and 30 October 2024; 6, 13, 20 and 29 November 2024.
- 5.3.11 There was no complaint received in relation to the environmental impact during the reporting period.
- 5.3.12 No notification of summons and prosecution was received during the reporting period.

# **FIGURES**





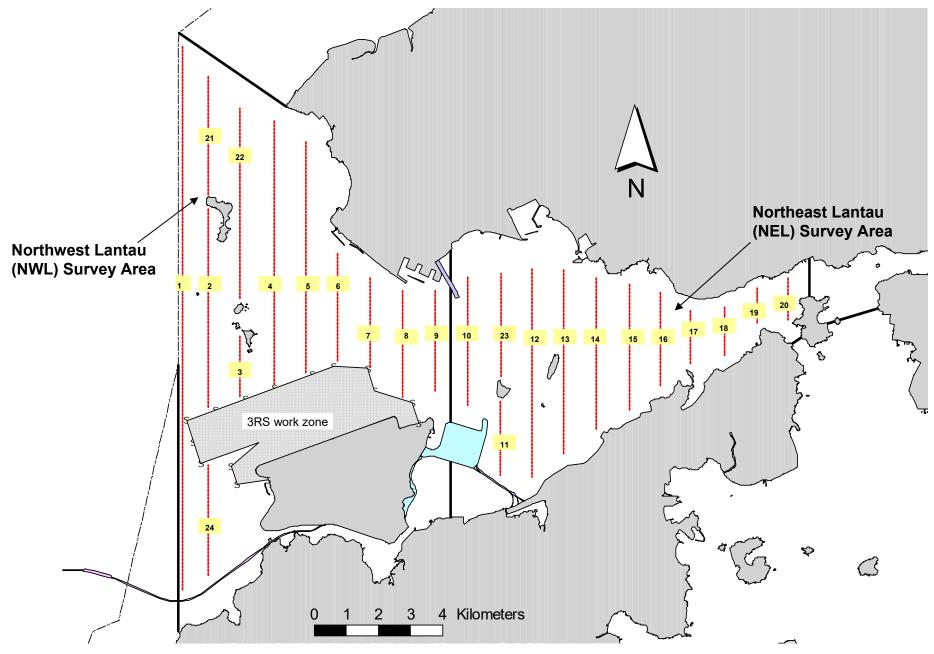


Figure 2.2. Transect Line Layout in Northwest and Northeast Lantau Survey Areas

# **APPENDIX A**

**Environmental Management Structure** 

# **Contact Information of Key Personnel**

Party	Position	Name	Telephone	Fax
Supervising Officer's Representative (Ove Arup & Partners Hong Kong Limited)	(Senior Resident Engineer, SRE)	Eddie Tsang	3968 4802	2109 1882
Environmental Project Office / Independent Environmental	Environmental Project Office Leader	Louis Kwan	9275 0975	3007 8448
Checker (ANewR Consulting Limited) <sup>1</sup>	Independent Environmental Checker	James Choi	6122 5213	3007 8448
Contractor	Project Manager	S. Y. Tse	3968 7002	2109 2588
(China State Construction Engineering (Hong Kong) Ltd.)	Environmental Officer	Federick Wong	3968 7117	2109 2588
Environmental Team (Meinhardt Infrastructure and Environment Limited)	Environmental Team Leader	Claudine Lee	2859 5409	2559 0738
24 hours complaint hotline			5699 5730	

Remark 1: ANewR Consulting Limited has been employed by HyD as the Independent Environmental Checker (IEC) and Environmental Project Office (ENPO) for the Project with effective from 1 October 2022.

# **APPENDIX B**

**Construction Programme** 



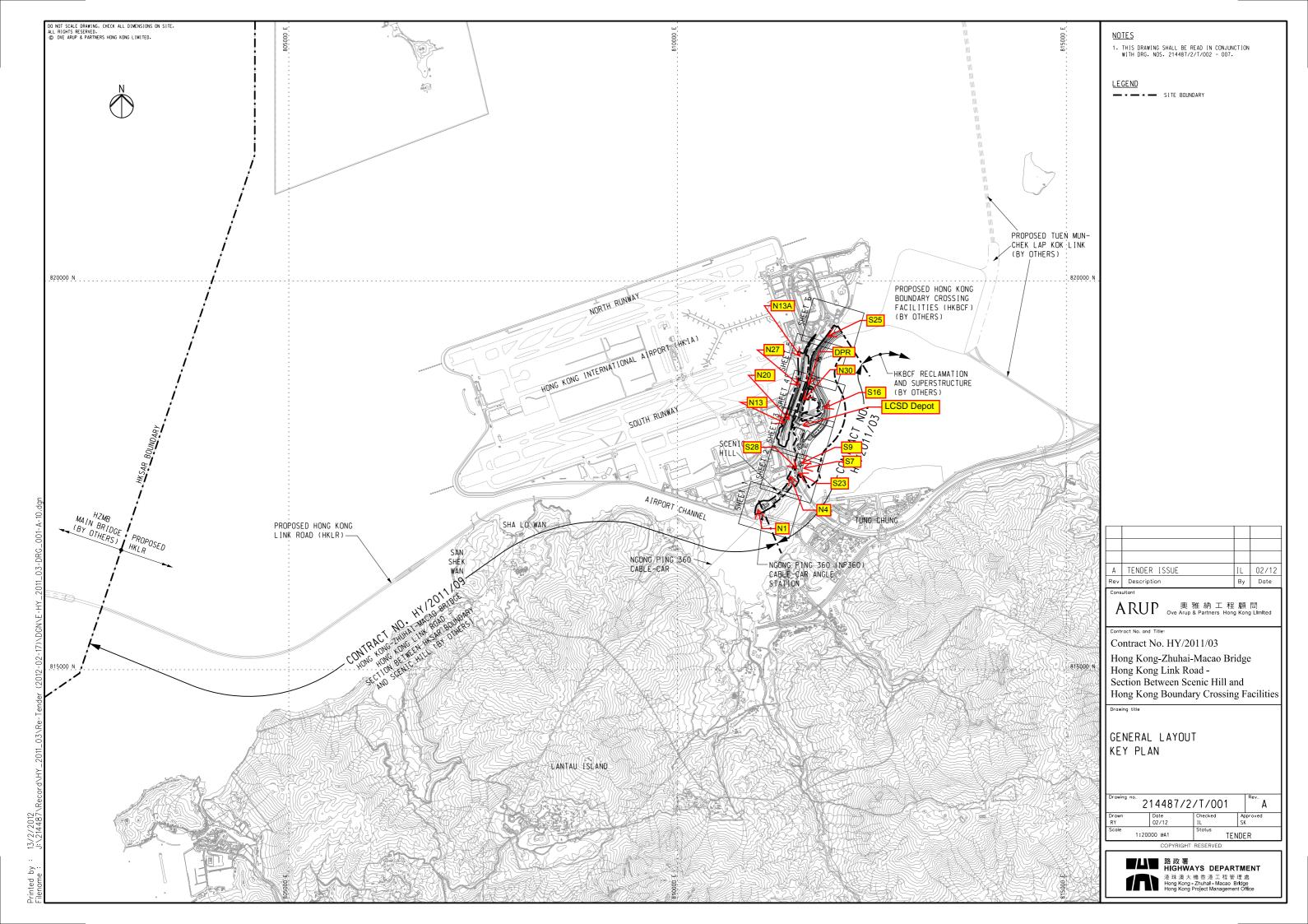
Hong Kong-Zhuhai-Macao Bridge Hong Kong Link Road - Section Between Scenic Hill and Hong Kong Boundary Crossing Facilities

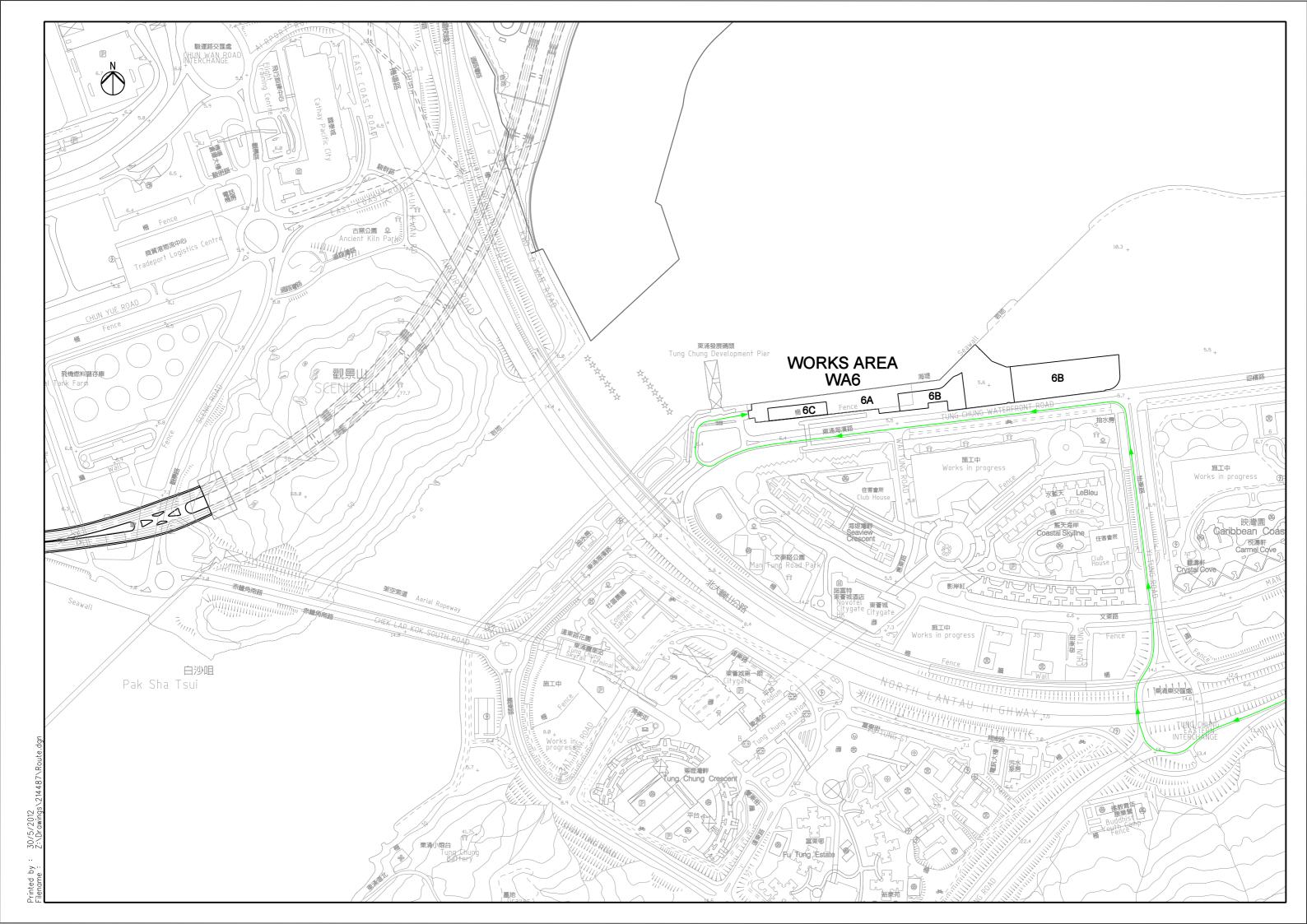
## Construction Programme Sep - Dec 2024

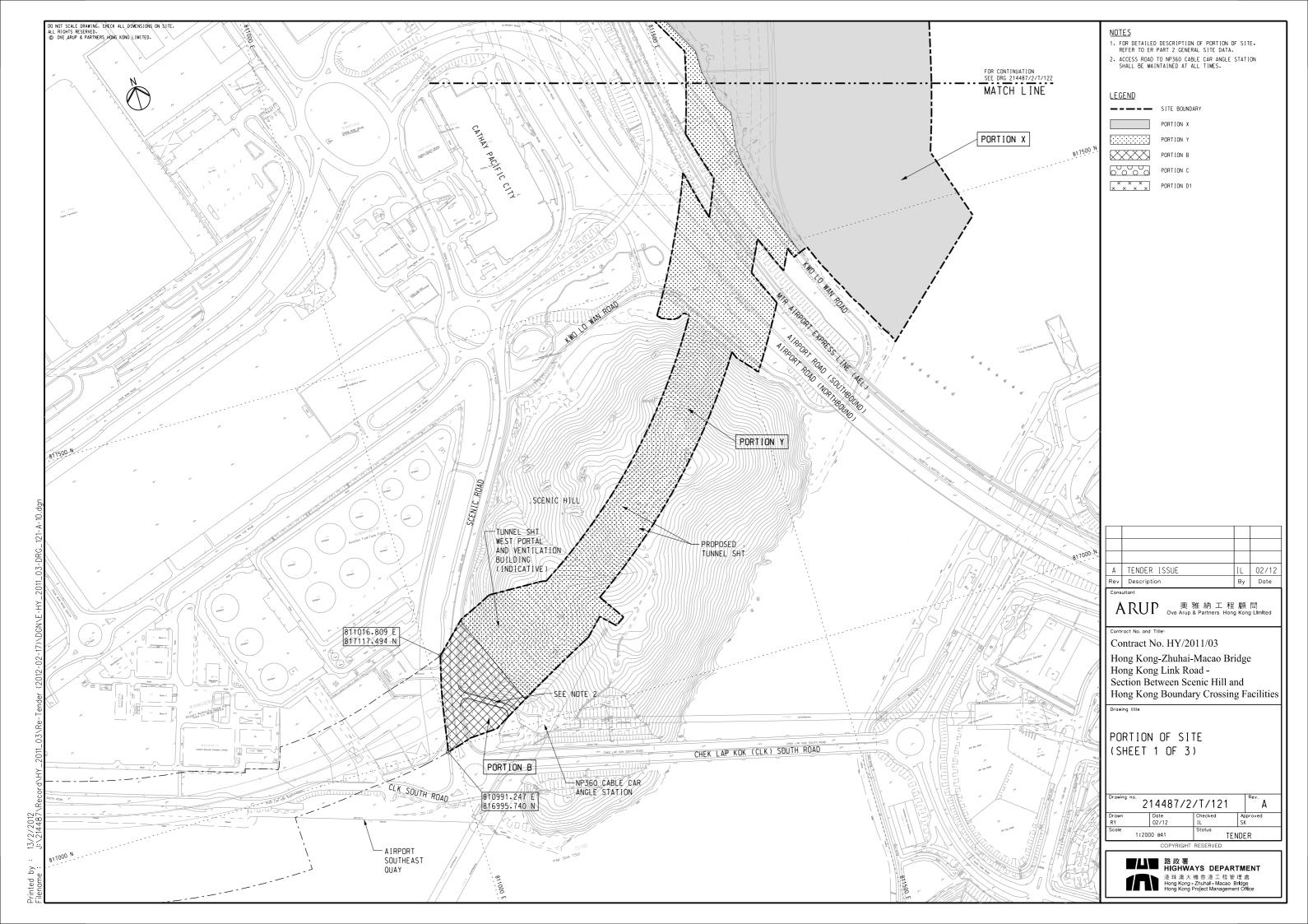
Description		Sep	2024			Oct	2024			Nov :	2024			Dec 2	2024	
Description	W1	W2	W3	W4	W1	W2	W3	W4	W1	W2	W3	W4	W1	W2	W3	W4
Removal of Temporary Toe Loading Platform																

# **APPENDIX C**

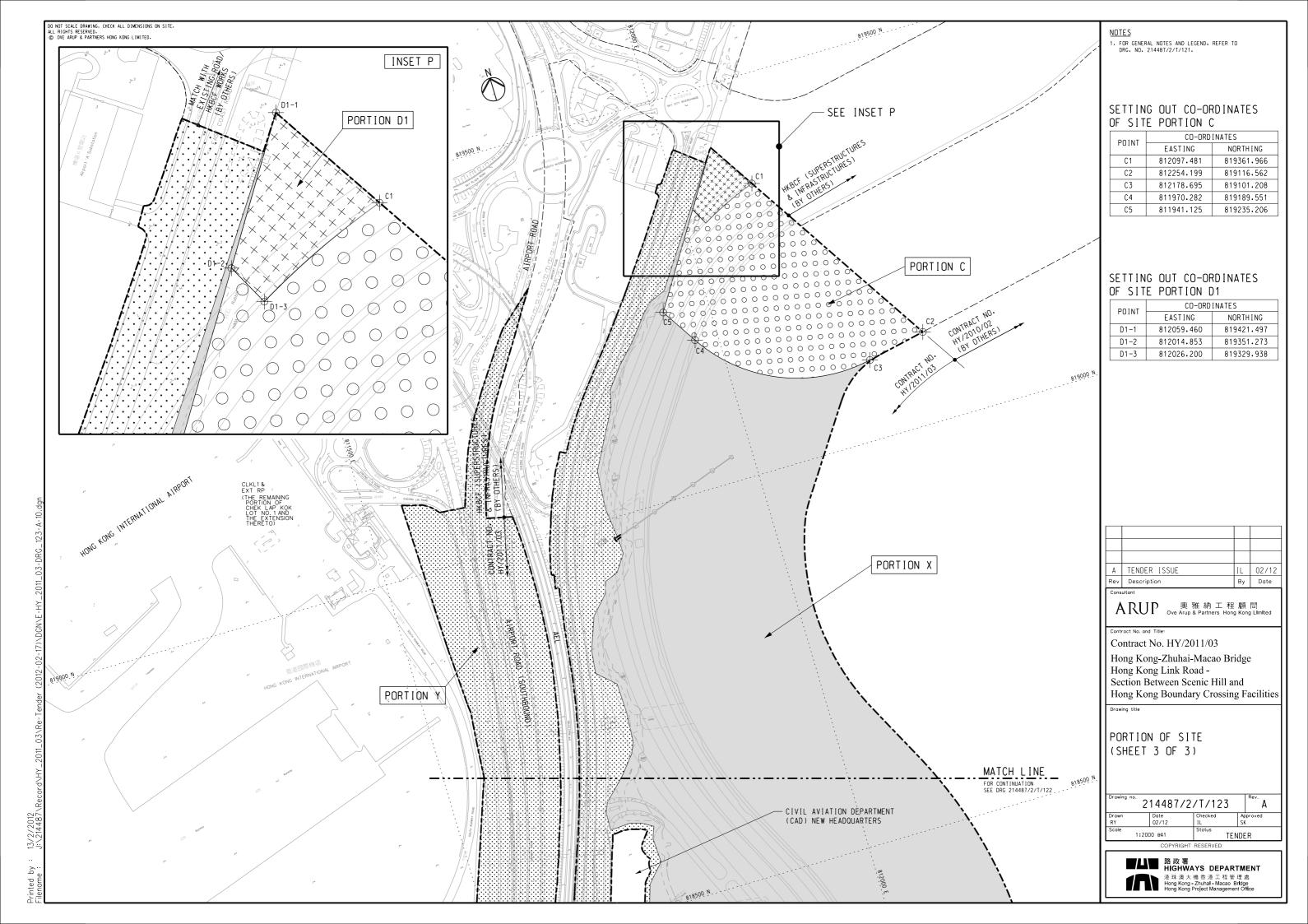
Location of Works Areas











# **APPENDIX D**

**Event and Action Plan** 

**Event and Action Plan for Air Quality** 

Event		Actio	on	
	ET	IEC	so	Contractor
Exceedance of Action Level for one sample	Identify source, investigate the causes of exceedance and propose remedial measures;     Inform IEC and SO;     Repeat measurement to confirm finding;     Increase monitoring frequency to daily.	Check monitoring data submitted by ET;     Check Contractor's working method.	Notify Contractor.	Rectify any unacceptable practice;     Amend working methods if appropriate.
Exceedance of Action Level for two or more consecutive samples	Identify source;     Inform IEC and SO;     Advise the SO on the effectiveness of the proposed remedial measures;     Repeat measurements to confirm findings;     Increase monitoring frequency to daily;     Discuss with IEC and Contractor on remedial actions required;     If exceedance continues, arrange meeting with IEC and SO;     If exceedance stops, cease additional monitoring.	1. Check monitoring data submitted by ET; 2. Check Contractor's working method; 3. Discuss with ET and Contractor on possible remedial measures; 4. Advise the ET on the effectiveness of the proposed remedial measures; 5. Supervise Implementation of remedial measures.	Confirm receipt of notification of failure in writing;     Notify Contractor;	Submit proposals for remedial to SO within 3 working days of notification;     Implement the agreed proposals;     Amend proposal if appropriate.

Event		Actio	on	
	ET	IEC	so	Contractor
Exceedance of Limit Level for one sample	Identify source, investigate the causes of exceedance and propose remedial measures;     Inform SO, Contractor and EPD;     Repeat measurement to confirm finding;     Increase monitoring frequency to daily;     Assess effectiveness of Contractor's remedial actions and keep IEC, EPD and SO informed of the results.	Check monitoring data submitted by ET;     Check Contractor's working method;     Discuss with ET and Contractor on possible remedial measures;     Advise the SO on the effectiveness of the proposed remedial measures;     Supervise implementation of remedial measures.	Confirm receipt of notification of failure in writing;     Notify Contractor;     Ensure remedial measures properly implemented.	1. Take immediate action to avoid further exceedance; 2. Submit proposals for remedial actions to IEC within 3 working days of notification; 3. Implement the agreed proposals; 4. Amend proposal if appropriate.
Exceedance of Limit Level for two or more consecutive samples	1. Notify IEC, SO, Contractor and EPD; 2. Identify source; 3. Repeat measurement to confirm findings; 4. Increase monitoring frequency to daily; 5. Carry out analysis of Contractor's working procedures to determine possible mitigation to be implemented; 6. Arrange meeting with IEC and SO to discuss the remedial actions to be taken; 7. Assess effectiveness of Contractor's remedial actions and keep IEC, EPD and SO informed of the results; 8. If exceedance stops, cease additional monitoring.	1. Discuss amongst SO, ET, and Contractor on the potential remedial actions; 2. Review Contractor's remedial actions whenever necessary to assure their effectiveness and advise the SO accordingly; 3. Supervise the implementation of remedial measures.	1. Confirm receipt of notification of failure in writing; 2. Notify Contractor; 3. In consultation with the IEC, agree with the Contractor on the remedial measures to be implemented; 4. Ensure remedial measures properly implemented; 5. If exceedance continues, consider what portion of the work is responsible and instruct the Contractor to stop that portion of work until the exceedance is abated.	1. Take immediate action to avoid further exceedance; 2. Submit proposals for remedial actions to IEC within 3 working days of notification; 3. Implement the agreed proposals; 4. Resubmit proposals if problem still not under control; 5. Stop the relevant portion of works as determined by the SO until the exceedance is abated.

## **Event and Action Plan for Noise**

Event		Actio	on	
	ET	IEC	so	Contractor
Exceedance of Action Level	1. Identify source, investigate the causes of exceedance and propose remedial measures;  2. Notify IEC and Contractor;  3. Report the results of investigation to the IEC, SO and Contractor;  4. Discuss with the Contractor and formulate remedial measures;  5. Increase monitoring frequency to check mitigation effectiveness.	1. Review the analysed results submitted by the ET;  2. Review the proposed remedial measures by the Contractor and advise the SO accordingly;  3. Supervise the implementation of remedial measures.	Confirm receipt of notification of failure in writing;     Notify Contractor;     Require Contractor to propose remedial measures for the analysed noise problem;     Ensure remedial measures are properly implemented	Submit noise mitigation proposals to IEC;     Implement noise mitigation proposals.
Exceedance of Limit Level	<ol> <li>Identify source;</li> <li>Inform IEC, SO, EPD and Contractor;</li> <li>Repeat measurements to confirm findings;</li> <li>Increase monitoring frequency;</li> <li>Carry out analysis of Contractor's working procedures to determine possible mitigation to be implemented;</li> <li>Inform IEC, SO and EPD the causes and actions taken for the exceedances;</li> <li>Assess effectiveness of Contractor's remedial actions and keep IEC, EPD and SO informed of the results;</li> <li>If exceedance stops, cease additional monitoring.</li> </ol>	1. Discuss amongst SO, ET, and Contractor on the potential remedial actions;  2. Review Contractors remedial actions whenever necessary to assure their effectiveness and advise the SO accordingly;  3. Supervise the implementation of remedial measures.	Confirm receipt of notification of failure in writing;     Notify Contractor;     Require Contractor to propose remedial measures for the analysed noise problem;     Ensure remedial measures properly implemented;     If exceedance continues, consider what portion of the work is responsible and instruct the Contractor to stop that portion of work until the exceedance is abated.	1. Take immediate action to avoid further exceedance; 2. Submit proposals for remedial actions to IEC within 3 working days of notification; 3. Implement the agreed proposals; 4. Resubmit proposals if problem still not under control; 5. Stop the relevant portion of works as determined by the SO until the exceedance is abated.

**Event and Action Plan for Water Quality** 

	Action Plan for Water C	Action		
Event	ET Leader	IEC	SO	Contractor
Action level being exceeded by one sampling day	<ol> <li>Repeat in situ measurement on next day of exceedance to confirm findings;</li> <li>Identify source(s) of impact;</li> <li>Inform IEC, contractor and SO;</li> <li>Check monitoring data, all plant, equipment and Contractor's working methods.</li> </ol>	Check monitoring data submitted by ET and Contractor's working methods.	Confirm receipt of notification of non-compliance in writing;     Notify Contractor.	confirm notification of
being exceeded by	<ol> <li>Repeat measurement on next day of exceedance to confirm findings;</li> <li>Identify source(s) of impact;</li> <li>Inform IEC, contractor, SO and EPD;</li> <li>Check monitoring data, all plant, equipment and Contractor's working methods;</li> <li>Ensure mitigation measures are implemented;</li> <li>Increase the monitoring frequency to daily until no exceedance of Action level.</li> </ol>	submitted by ET and Contractor's working method;	the proposed mitigation measures;  2. Ensure mitigation measures are properly implemented;	confirm notification of the non-compliance in writing;  2. Rectify unacceptable practice;  3. Check all plant and equipment and consider changes of working
Limit level being exceeded by one sampling day	<ol> <li>Repeat measurement on next day of exceedance to confirm findings;</li> <li>Identify source(s) of impact;</li> <li>Inform IEC, contractor, SO and EPD;</li> <li>Check monitoring data, all plant, equipment and Contractor's working methods;</li> <li>Discuss mitigation measures with IEC, SO and Contractor;</li> </ol>	submitted by ET and Contractor's working method;  2. Discuss with ET and Contractor on possible remedial actions;  3. Review the proposed	notification of failure in writing; 2. Discuss with IEC,	confirm notification of the non-compliance in writing;  2. Rectify unacceptable practice;  3. Check all plant and equipment and consider changes of working

Event		Action	1	
Event	ET Leader	IEC	so	Contractor
Limit level being exceeded by two or more consecutive sampling days	day of exceedance to confirm findings;	submitted by ET and Contractor's working method;  2. Discuss with ET and Contractor on possible remedial actions;  3. Review the Contractor's mitigation measures whenever necessary to assure their effectiveness and advise the SO	ET and Contractor on the proposed mitigation measures;  2. Request Contractor to critically review the working methods;  3. Make agreement on the mitigation measures to be implemented;  4. Ensure mitigation measures are	exceedance;  2. Submit proposal of mitigation measures to SO within 3 working days of notification and discuss with ET, IEC and SO;  3. Implement the agreed mitigation measures;  4. Resubmit proposals of mitigation measures if problem still not under control;  5. As directed by the Engineer, to slow down or to stop all or part of the construction activities until no exceedance of Limit

# **Event and Action Plan for Dolphin Monitoring**

Event	ET Leader	IEC	ER / SOR	Contractor
Action Level	<ol> <li>Repeat statistical data analysis to confirm findings;</li> <li>Review all available and relevant data, including raw data and statistical analysis results of other parameters covered in the EM&amp;A, to ascertain if differences are as a result of natural variation or previously observed seasonal differences;</li> <li>Identify source(s) of impact;</li> <li>Inform the IEC, ER/SOR and Contractor;</li> <li>Check monitoring data.</li> <li>Review to ensure all the dolphin protective measures are fully and properly implemented and advise on additional measures if necessary.</li> </ol>	Check monitoring data submitted by ET and Contractor;     Discuss monitoring results and findings with the ET and the Contractor.	Discuss monitoring with the IEC and any other measures proposed by the ET;     If ER/SOR is satisfied with the proposal of any other measures, ER/SOR to signify the agreement in writing on the measures to be implemented.	Inform the ER/SOR and confirm notification of the noncompliance in writing;     Discuss with the ET and the IEC and propose measures to the IEC and the ER/SOR;     Implement the agreed measures.
Limit Level	<ol> <li>Repeat statistical data analysis to confirm findings;</li> <li>Review all available and relevant data, including raw data and statistical analysis results of other parameters covered in the EM&amp;A, to ascertain if differences are as a result of natural variation or previously observed seasonal differences;</li> <li>Identify source(s) of impact;</li> <li>Inform the IEC, ER/SOR and Contractor of findings;</li> <li>Check monitoring data;</li> <li>Repeat review to ensure all the dolphin protective measures are fully and properly implemented and advise on additional measures if necessary;</li> </ol>	Check monitoring data submitted by ET and Contractor;     Discuss monitoring results and findings with the ET and the Contractor;     Attend the meeting to discuss with ET, ER/SOR and Contractor the necessity of additional dolphin monitoring and any other potential mitigation measures;     Review proposals for additional monitoring and any other mitigation measures submitted by ET and Contractor and advise ER/SOR of the results and findings accordingly;     Supervise / Audit the	1. Attend the meeting to discuss with ET, IEC and Contractor the necessity of additional dolphin monitoring and any other potential mitigation measures;  2. If ER/SOR is satisfied with the proposals for additional dolphin monitoring and/or any other mitigation measures submitted by ET and Contractor and verified by IEC, ER/SOR to signify the agreement in writing on such proposals and any other mitigation measures;  3. Supervise the implementation of additional monitoring	1. Inform the ER/SOR and confirm notification of the noncompliance in writing; 2. Attend the meeting to discuss with ET, IEC and ER/SOR the necessity of additional dolphin monitoring and any other potential mitigation measures; 3. Jointly submit with ET to IEC a proposal of additional dolphin monitoring and/or any other mitigation measures when necessary; 4. Implement the agreed additional dolphin monitoring and/or any other mitigation measures.

Event	ET Leader	IEC	ER / SOR	Contractor
	7. If ET proves that the source of impact is caused by any of the construction activity by the works contract, ET to arrange a meeting to discuss with IEC, ER/SOR and Contractor the necessity of additional dolphin monitoring and/or any other potential mitigation measures (e.g., consider to modify the perimeter silt curtain or consider to control/temporarily stop relevant construction activity etc.) and submit to IEC a proposal of additional dolphin monitoring and/or mitigation measures where necessary.	implementation of additional monitoring and/or any other mitigation measures and advise ER/SOR the results and findings accordingly.	and/or any other mitigation measures.	

# **Event and Action Plan for Mudflat Monitoring**

Event	ET Leader	IEC	so	Contractor
Density or the distribution pattern of horseshoe crab, seagrass or intertidal soft shore communities recorded in the impact or post-construction monitoring are significantly lower than or different from those recorded in the baseline monitoring.	Review historical data to ensure differences are as a result of natural variation or previously observed seasonal differences; Identify source(s) of impact; Inform the IEC, SO and Contractor; Check monitoring data; Discuss additional monitoring and any other measures, with the IEC and Contractor.	Discuss monitoring with the ET and the Contractor; Review proposals for additional monitoring and any other measures submitted by the Contractor and advise the SO accordingly.	Discuss with the IEC additional monitoring requirements and any other measures proposed by the ET; Make agreement on the measures to be implemented.	Inform the SO and in writing; Discuss with the ET and the IEC and propose measures to the IEC and the ER; Implement the agreed measures.

**Action Plan for Landscape Works** 

Event		ACTION	1		
	ET Leader IEC		so	Contractor	
Conflicts occur	Check     Contractor's     proposed     remedial     design     conforms to the     requirements of     EP and     prepare     checking     report(s)	<ul> <li>Check and endorse ET's report(s).</li> <li>Check and certify Contractor's proposed remedial design</li> </ul>	Supervise the Contractor to carry out the proposed remediation work	Propose remedial design and carry out the proposed work	

# **APPENDIX E**

EIA Ref.	EM&A Log Ref.	Recommended Mitigation Measures	Objectives of the Recommended Measures & Main Concerns to address	Who to implement the measures?	Location of the Measures	When to implement the measures?	Implementation Status
Air Quality	,					ı	II.
S5.5.6.1	A1	The contractor shall follow the procedures and requirements given in the Air Pollution Control (Construction Dust) Regulation	Good construction site practices to control the dust impact at the nearby sensitive receivers to within the relevant criteria.	Contractor	All construction sites	Construction stage	√
\$5.5.6.2	A2	<ul> <li>2) Proper watering of exposed spoil should be undertaken throughout the construction phase:</li> <li>Any excavated or stockpile of dusty material should be covered entirely by impervious sheeting or sprayed with water to maintain the entire surface wet and then removed or backfilled or reinstated where practicable within 24 hours of the excavation or unloading;</li> <li>Any dusty materials remaining after a stockpile is removed should be wetted with water and cleared from the surface of roads;</li> <li>A stockpile of dusty material should not be extended beyond the pedestrian barriers, fencing or traffic cones.</li> <li>The load of dusty materials on a vehicle leaving a construction site should be covered entirely by impervious sheeting to ensure that the dusty materials do not leak from the vehicle;</li> <li>Where practicable, vehicle washing facilities with high pressure water jet should be provided at every discernible or designated vehicle exit point. The area where vehicle washing takes place and the road section between the washing facilities and the exit point should be paved with concrete, bituminous materials or hardcores;</li> </ul>	Good construction site practices to control the dust impact at the nearby sensitive receivers to within the relevant criteria.	Contractor	All construction sites	Construction stage	
\$5.5.6.2	A2	When there are open excavation and reinstatement works, hoarding of not less than 2.4m high should be provided as far as practicable along the site boundary with provision for public crossing. Good site practice shall also be adopted by the Contractor to ensure the conditions of the hoardings are properly maintained throughout the construction period;  Any skip hoist for material transport should be totally enclosed by impervious sheeting;	Good construction site practices to control the dust impact at the nearby sensitive receivers to within the relevant criteria.	Contractor	All construction sites	Construction stage	√

EIA Ref.	EM&A Log Ref.	Recommended Mitigation Measures	Objectives of the Recommended Measures & Main Concerns to address	Who to implement the measures?	Location of the Measures	When to implement the measures?	Implementation Status
\$5.5.6.2	A2	<ul> <li>The portion of any road leading only to construction site that is within 30m of a vehicle entrance or exit should be kept clear of dusty materials;</li> <li>Surfaces where any pneumatic or power-driven drilling, cutting, polishing or other mechanical breaking operation takes place should be sprayed with water or a dust suppression chemical continuously;</li> <li>Any area that involves demolition activities should be sprayed with water or a dust suppression chemical immediately prior to, during and immediately after the activities so as to maintain the entire surface wet;</li> <li>Where a scaffolding is erected around the perimeter of a building under construction, effective dust screens, sheeting or netting should be provided to enclose the scaffolding from the ground floor level of the building, or a canopy should be provided from the first floor level up to the highest level of the scaffolding;</li> <li>Every stock of more than 20 bags of cement or dry pulverized fuel ash (PFA) should be covered entirely by impervious sheeting or placed in an area sheltered on the top and the 3 sides;</li> </ul>	Good construction site practices to control the dust impact at the nearby sensitive receivers to within the relevant criteria.	Contractor	All construction sites	Construction stage	<b>V</b>
\$5.5.6.2	A2	Cement or dry PFA delivered in bulk should be stored in a closed silo fitted with an audible high level alarm which is interlocked with the material filling line and no overfilling is allowed;  Loading, unloading, transfer, handling or storage of bulk cement or dry PFA should be carried out in a totally enclosed system or facility, and any vent or exhaust should be fitted with an effective fabric filter or equivalent air pollution control system; and  Exposed earth should be properly treated by compaction, turfing, hydroseeding, vegetation planting or sealing with latex, vinyl, bitumen, shotcrete or other suitable surface stabiliser within six months after the last construction activity on the construction site or part of the construction site where the exposed earth lies.	Good construction site practices to control the dust impact at the nearby sensitive receivers to within the relevant criteria.	Contractor	All construction sites	Construction stage	√

EIA Ref.	EM&A Log Ref.	Recommended Mitigation Measures	Objectives of the Recommended Measures & Main Concerns to address	Who to implement the measures?	Location of the measures	When to implement the measures?	Implementation Status
S5.5.6.3	A3	3) The Contractor should undertake proper watering on all exposed spoil (with at least 8 times per day) throughout the construction phase.	Control construction dust	Contractor	All construction sites	Construction stage	<b>V</b>
S5.5.6	A5	5) Implement regular dust monitoring under EM&A programme during the construction stage.	Monitor the 24 hr and 1hr TSP levels at the representative dust monitoring stations to ensure compliance with relevant criteria Throughout the construction period	Contractor	Selected representative dust monitoring station	Construction stage	√
S5.5.71	A6	<ul> <li>The following mitigation measures should be adopted to prevent fugitive dust emissions for concrete batching plant:</li> <li>Loading, unloading, handling, transfer or storage of any dusty materials should be carried out in totally enclosed system;</li> <li>All dust-laden air or waste gas generated by the process operations should be properly extracted and vented to fabric filtering system to meet the emission limits for TSP;</li> <li>Vents for all silos and cement/ pulverised fuel ash (PFA) weighing scale should be fitted with fabric filtering system;</li> <li>The materials which may generate airborne dusty emissions should be wetted by water spray system;</li> <li>All receiving hoppers should be enclosed on three sides up to 3m above unloading point;</li> <li>All conveyor transfer points should be totally enclosed;</li> <li>All access and route roads within the premises should be paved and wetted; and</li> <li>Vehicle cleaning facilities should be provided and used by all concrete trucks before leaving the premises to wash off any dust on the wheels and/or body.</li> </ul>	Monitor the 24 hr and 1hr TSP levels at the representative dust monitoring stations to ensure compliance with relevant criteria Throughout the construction period	Contractor	Selected representative dust monitoring station	Construction stage	√ ·

EIA Ref.	EM&A Log Ref.	Recommended Mitigation Measures	Objectives of the Recommended Measures & Main Concerns to address	Who to implement the measures?	Location of the Measures	When to implement the measures?	Implementation Status
\$5.5.2.7	A7	The following mitigation measures should be adopted to prevent fugitive dust emissions at barging point:  All road surface within the barging facilities will be paved;  Dust enclosures will be provided for the loading ramp;  Vehicles will be required to pass through designated wheels wash facilities; and  Continuous water spray at the loading points.	Control construction dust	Contractor	All construction sites	Construction stage	√
Noise							
\$6.4.10	N1	<ol> <li>Use of good site practices to limit noise emissions by considering the following:         <ul> <li>only well-maintained plant should be operated on-site and plant should be serviced regularly during the construction programme;</li> <li>machines and plant (such as trucks, cranes) that may be in intermittent use should be shut down between work periods or should be throttled down to a minimum;</li> <li>plant known to emit noise strongly in one direction, where possible, be orientated so that the noise is directed away from nearby NSRs;</li> <li>silencers or mufflers on construction equipment should be properly fitted and maintained during the construction works</li> <li>mobile plant should be sited as far away from NSRs as possible and practicable;</li> <li>material stockpiles, mobile container site officer and other structures should be effectively utilised, where practicable, to screen noise from on-site construction activities.</li> </ul> </li> </ol>	Control construction airborne noise by means of good site practices	Contractor	All construction sites	Construction stage	√

EIA Ref.	EM&A Log Ref.	Recommended Mitigation Measures	Objectives of the Recommended Measures & Main Concerns to address	Who to implement the measures?	Location of the measures	When to implement the measures?	Implementation Status
S6.4.11	N2	2) Install temporary hoarding located on the site boundaries between noisy construction activities and NSRs. The conditions of the hoardings shall be properly maintained throughout the construction period.	Reduce the construction noise levels at low-level zone of NSRs through partial screening.	Contractor	All construction sites	Construction stage	<b>V</b>
S6.4.12	N3	Install movable noise barriers (typically density @ 14kg/m²), acoustic mat or full enclosure close to noisy plants including air compressor, generators, saw.	Screen the noisy plant items to be used at all construction sites	Contractor	For plant items listed in Appendix 6D of the EIA report at all construction sites	Construction stage	٧
S6.4.13	N4	4) Select "Quiet plants" which comply with the BS 5228 Part 1 or TM standards.	Reduce the noise levels of plant items	Contractor	For plant items listed in Appendix 6D of the EIA report at all construction sites	Construction stage	√
S6.4.14	N5	5) Sequencing operation of construction plants where practicable.	Operate sequentially within the same work site to reduce the construction airborne noise	Contractor	All construction sites where practicable	Construction stage	V
	N6	Implement a noise monitoring under EM&A programme.	Monitor the construction noise levels at the selected representative locations	Contractor	Selected representative noise monitoring station	Construction stage	<b>V</b>
Waste Man (Construct							
\$8.3.8	WM1	Construction and Demolition Material The following mitigation measures should be implemented in handling the waste:  • Maintain temporary stockpiles and reuse excavated fill material for backfilling and reinstatement;  • Carry out on-site sorting;  • Make provisions in the Contract documents to allow and promote the use of recycled aggregates where appropriate;  • Adopt 'Selective Demolition' technique to demolish the existing structures and facilities with a view to recovering broken concrete effectively for recycling purpose, where possible;	Good site practice to minimize the waste generation and recycle the C&D materials as far as practicable so as to reduce the amount for final disposal	Contractor	All construction sites	Construction stage	<b>√</b>

EIA Ref.	EM&A Log Ref.	Recommended Mitigation Measures	Objectives of the Recommended Measures & Main Concerns to address	Who to implement the measures?	Location of the measures	When to implement the measures?	Implementation Status
		<ul> <li>Implement a trip-ticket system for each works contract to ensure that the disposal of C&amp;D materials are properly documented and verified; and</li> <li>Implement an enhanced Waste Management Plan similar to ETWBTC (Works) No. 19/2005. Environmental Management on Construction Sites. to encourage on-site sorting of C&amp;D materials and to minimize their generation during the course of construction.</li> <li>In addition, disposal of the C&amp;D materials onto any sensitive locations such as agricultural lands, etc. should be avoided. The Contractor shall propose the final disposal sites to the Project Proponent and get its approval before implementation.</li> </ul>					
\$8.3.9 - \$8.3.11	WM2	■ Standard formwork or pre-fabrication should be used as far as practicable in order to minimise the arising of C&D materials. The use of more durable formwork or plastic facing for the construction works should be considered. Use of wooden hoardings should not be used, as in other projects. Metal hoarding should be used to enhance the possibility of recycling. The purchasing of construction materials will be carefully planned in order to avoid over ordering and wastage.  ■ The Contractor should recycle as much of the C&D materials as possible on-site. Public fill and C&D waste should be segregated and stored in different containers or skips to enhance reuse or recycling of materials and their proper disposal. Where practicable, concrete and masonry can be crushed and used as fill. Steel reinforcement bar can be used by scrap steel mills. Different areas of the sites should be considered for such segregation and storage.	Good site practice to minimize the waste generation and recycle the C&D materials as far as practicable so as to reduce the amount for final disposal	Contractor	All construction sites	Construction stage	V

EIA Ref.	EM&A Log Ref.	Recommended Mitigation Measures	Objectives of the Recommended Measures & Main Concerns to address	Who to implement the measures?	Location of the measures	When to implement the measures?	Implementation Status
\$8.2.12- \$8.3.15	WM3	<ul> <li>Chemical Waste</li> <li>Chemical waste that is produced, as defined by Schedule 1 of the Waste Disposal (Chemical Waste) (General) Regulation, should be handled in accordance with the Code of Practice on the Packaging, Labelling and Storage of Chemical Wastes.</li> <li>Containers used for the storage of chemical wastes should be suitable for the substance they are holding, resistant to corrosion, maintained in a good condition, and securely closed; have a capacity of less than 450 liters unless the specification has been approved by the EPD; and display a label in English and Chinese in accordance with instructions prescribed in Schedule 2 of the regulation.</li> <li>The storage area for chemical wastes should be clearly labeled and used solely for the storage of chemical waste; enclosed on at least 3 sides; have an impermeable floor and bunding of sufficient capacity to accommodate 110% of the volume of the largest container or 20 % of the total volume of waste stored in that area, whichever is the greatest; have adequate ventilation; covered to prevent rainfall entering; and arranged so that incompatible materials are adequately separated.</li> <li>Disposal of chemical waste should be via a licensed waste collector; be to a facility licensed to receive chemical waste, such as the Chemical Waste Treatment Centre which also offers a chemical waste collection service and can supply the necessary storage containers; or be to a reuser of the waste, under approval from the EPD.</li> </ul>	Control the chemical waste and ensure proper storage, handling and disposal.	Contractor	All construction sites	Construction stage	

EIA Ref.	EM&A Log Ref.	Recommended Mitigation Measures	Objectives of the Recommended Measures & Main Concerns to address	Who to implement the measures?	Location of the measures	When to implement the measures?	Implementation Status
S8.3.16	WM4	Sewage     Adequate numbers of portable toilets should be provided for the workers. The portable toilets should be maintained in a state, which will not deter the workers from utilizing these portable toilets. Night soil should be collected by licensed collectors regularly.	Proper handling of sewage from worker to avoid odour, pest and litter impacts	Contractor	All construction sites	Construction stage	√
S8.3.17	WM5	General Refuse General refuse generated on-site should be stored in enclosed bins or compaction units separately from construction and chemical wastes.  A reputable waste collector should be employed by the Contractor to remove general refuse from the site, separately from construction and chemical wastes, on a daily basis to minimize odour, pest and litter impacts. Burning of refuse on construction sites is prohibited by law.  Aluminium cans are often recovered from the waste stream by individual collectors if they are segregated and made easily accessible. Separate labelled bins for their deposit should be provided if feasible.  Office wastes can be reduced through the recycling of paper if volumes are large enough to warrant collection. Participation in a local collection scheme should be considered by the Contractor. In addition, waste separation facilities for paper, aluminum cans, plastic bottles etc., should be provided.  Training should be provided to workers about the concepts of site cleanliness and appropriate waste management procedure, including reduction, reuse and recycling of wastes.	Minimize production of the general refuse and avoid odour, pest and litter impacts	Contractor	All construction sites	Construction stage	<b>V</b>

EIA Ref.	EM&A Log Ref.	Recommended Mitigation Measures	Objectives of the Recommended Measures & Main Concerns to address	Who to implement the measures?	Location of the measures	When to implement the measures?	Implementation Status
Water qualit (Construction Phase)			I				
\$9.11.1- \$9.11.1.2	W1	Mitigation during the marine works to reduce impacts to within acceptable levels have been recommended and will comprise a series of measures that restrict the method and sequencing of filling work, as well as protection measures. Details of the measures are provided below and summarised in the Environmental Mitigation Implementation Schedule in EM&A Manual.  Construction of seawalls to be advanced by at least 100-200m before the filling can commence. It should be noted that the protection by advanced seawall is a dynamic process depending on the progress of the construction activities. The part of the works where such measures can be undertaken for the majority of the time includes the following locations:  - TMCLKL northern reclamation; -TMCLKL southern reclamation (after formation of the nips); - Reclamation filling for Portion 1 of HKLR.	To control construction water quality	Contractor	During seawall filling	Construction stage	√ 
\$9.11.1- \$9.11.1.2	W1	Single layer silt curtains will be applied around all works;     Silt curtain shall be fully maintained throughout the works.	To control construction water quality	Contractor	During seawall filling	Construction stage	P

EIA Ref.	EM&A Log Ref.	Recommended Mitigation Measures	Objectives of the Recommended Measures & Main Concerns to address	Who to implement the measures?	Location of the measures	When to implement the measures?	Implementation Status
\$9.11.1- \$9.11.1.2	W1	Mechanical grabs shall be designed and maintained to avoid spillage and should seal tightly while being lifted;     barges shall have tight fitting seals to their bottom openings to prevent leakage of material;     any pipe leakages shall be repaired quickly. Plant should not be operated with leaking pipes;     loading of barges shall be controlled to prevent splashing of filling materials to the surrounding water.     barges shall not be filled to a level which will cause overflow of materials or pollution of water during loading or transportation;     adequate freeboard shall be maintained on barges to reduce the likelihood of decks being washed by wave action;     all vessels shall be sized such that adequate clearance is maintained between vessels and the sea bed at all states of the tide to ensure that undue turbidity is not generated by turbulence from vessel movement or propeller wash; and     the works shall not cause foam, oil, grease, litter or other objectionable matter to be present in the water within and adjacent to the works site.	To control construction water quality	Contractor	During seawall filling	Construction stage	1
\$9.11.1.3	W2	Land Works General construction activities on land should also be governed by standard good working practice. Specific measures to be written into the works contracts should include:  wastewater from temporary site facilities should be controlled to prevent direct discharge to surface or marine waters;	To control construction water quality	Contractor	During seawall filling	Construction stage	√ ·

EIA Ref.	EM&A Log Ref.	Recommended Mitigation Measures	Objectives of the Recommended Measures & Main Concerns to address	Who to implement the measures?	Location of the measures	When to implement the measures?	Implementation Status
S9.11.1.3	W2	<ul> <li>sewage effluent and discharges from on-site kitchen facilities shall be directed to Governmen sewer in accordance with the requirements of the WPCO or collected for disposal offsite. The use of soakaways shall be avoided;</li> <li>storm drainage shall be directed to storm drains via adequately designed sand/silt removal facilities such as sand traps, silt traps and sedimen basins. Channels, earth bunds or sand bag barriers should be provided on site to properly direct stormwater to such silt removal facilities. Catchpits and perimeter channels should be constructed in advance of site formation works and earthworks;</li> <li>silt removal facilities, channels and manholes shall be maintained and any deposited silt and grishall be removed regularly, including specifically at the onset of and after each rainstorm;</li> <li>temporary access roads should be surfaced with crushed stone or gravel;</li> <li>rainwater pumped out from trenches or foundation excavations should be discharged into storm drains via silt removal facilities;</li> <li>measures should be taken to prevent the washou of construction materials, soil, silt or debris into any drainage system;</li> <li>open stockpiles of construction materials (e.g. aggregates and sand) on site should be covered with tarpaulin or similar fabric during rainstorms;</li> <li>manholes (including any newly constructed ones should always be adequately covered and temporarily sealed so as to prevent silt construction materials or debris from getting into foul sewers;</li> <li>discharges of surface run-off into foul sewers must always be prevented in order not to unduly overload the foul sewerage system;</li> </ul>	water quality	Contractor	During seawall filling	Construction stage	

EIA Ref.	EM&A Log Ref.	Recommended Mitigation Measures	Objectives of the Recommended Measures & Main Concerns to address	Who to implement the measures?	Location of the measures	When to implement the measures?	Implementation Status
S9.11.1.3	W2	<ul> <li>all vehicles and plant should be cleaned before they leave the construction site to ensure that no earth, mud or debris is deposited by them on roads. A wheel washing bay should be provided at every site exit;</li> <li>wheel wash overflow shall be directed to silt removal facilities before being discharged to the storm drain;</li> <li>the section of construction road between the wheel washing bay and the public road should be surfaced with crushed stone or coarse gravel;</li> <li>wastewater generated from concreting, plastering, internal decoration, cleaning work and other similar activities, shall be screened to remove large objects;</li> <li>vehicle and plant servicing areas, vehicle wash bays and lubrication facilities shall be located under roofed areas. The drainage in these covered areas shall be connected to foul sewers via a petrol interceptor in accordance with the requirements of the WPCO or collected for off site disposal;</li> <li>the contractors shall prepare an oil / chemical cleanup plan and ensure that leakages or spillages are contained and cleaned up immediately;</li> <li>waste oil should be collected and stored for recycling or disposal, in accordance with the Waste Disposal Ordinance;</li> <li>all fuel tanks and chemical storage areas should be provided with locks and be sited on sealed areas. The storage areas should be surrounded by bunds with a capacity equal to 110% of the storage capacity of the largest tank; and</li> <li>surface run-off from bunded areas should pass through oil/ grease traps prior to discharge to the stormwater system.</li> </ul>	To control construction water quality	Contractor	During seawall filling	Construction stage	
S9.14	W3	Implement a water quality monitoring programme	Control water quality	Contractor	At identified monitoring location	During construction	<b>V</b>

EIA Ref.	EM&A Log Ref.	Recommended Mitigation Measures	Objectives of the Recommended Measures & Main Concerns to address	Who to implement the measures?	Location of the measures	When to implement the measures?	Implementation Status
Ecology (	Construction	n Phase)	I	1		-1	
S10.7	E1	Good site practices to avoid runoff entering woodland habitats in Scenic Hill;     Reinstate works areas in Scenic Hill;     Avoid stream modification in Scenic Hill.	Avoid potential disturbance on habitat of Romer.s Tree Frog in Scenic Hill	Designer; Contractor	Scenic Hill	During construction	√
S10.7	E2	<ul> <li>Install silt curtain during the construction;</li> <li>Construct seawall prior to reclamation filling where practicable;</li> <li>Good site practices;</li> <li>Site runoff control;</li> <li>Spill response plan.</li> </ul>	Minimise marine water quality impacts	Contractor	Seawall, reclamation area	During construction	Р
S10.7	E4	Watering to reduce dust generation; prevention of siltation of freshwater habitats; Site runoff should be desilted, to reduce the potential for suspended sediments, organics and other contaminants to enter streams and standing freshwater.	Prevent Sedimentation from Land-based works areas	Contractor	Land-based works areas	During construction	√
S10.7	E5	Good site practices, including strictly following the permitted works hours, using quieter machines where practicable, and avoiding excessive lightings during night time.	Prevent disturbance to terrestrial fauna and habitats	Contractor	Land-based works areas	During construction	<b>V</b>
S10.7	E6	<ul><li>Dolphin Exclusion Zone;</li><li>Dolphin watching plan.</li></ul>	Minimize temporary marine habitat loss impact to dolphins	Contractor	Marine works	During marine works	<b>V</b>
\$10.7	E7	Decouple compressors and other equipment on working vessels;     Avoidance of percussive piling;     Marine underwater noise monitoring;     Temporal suspension of drilling bored pile casing in rock during peak dolphin calving season in May and June;     Handling with care for the installation of sheet piling for reclamation site.	Minimize temporary marine habitat loss impact to dolphins	Contractor	Marine works	During marine works	√

EIA Ref.	EM&A Log Ref.	Recommended Mitigation Measures	Objectives of the Recommended Measures & Main Concerns to address	Who to implement the measures?	Location of the measures	When to implement the measures?	Implementation Status
S10.7	E8	<ul> <li>Control vessel speed;</li> <li>Skipper training;</li> <li>Predefined and regular routes for working vessels; avoid Brothers Islands.</li> </ul>	Minimise marine traffic disturbance on dolphins	Contractor	Marine traffic	During marine works	<b>V</b>
S10.10	E9	<ul> <li>Dolphin vessel monitoring;</li> <li>Mudflat ecological monitoring.</li> </ul>	Minimise marine traffic disturbance on dolphins	Contractor	North Lantau and West Lantau	Prior to construction, during construction, and 1 year after operation	√ See Note 1
Ecology (C	 Operation P						Coo Hoto I
\$10.7	E10	Preconstruction dive survey for corals	Minimise impacts on marine ecology	Contractor	The marine pier sites nearest to intertidal zone and along the shore of the HKLR reclamation site	Prior to marine construction works in these locations	<b>V</b>
Fisheries			1	1	1		l
S11.7	F2	<ul> <li>Reduce re-suspension of sediments</li> <li>Good site practices</li> <li>Spill response plan</li> </ul>	Minimise marine water quality impacts	Contractor	Seawall, reclamation area	During construction	<b>V</b>
S11.7	F3	Install silt-grease trap in the drainage system collecting surface runoff	Minimise impacts on marine water quality impacts	Designer	Reclamation area	During construction	√
S11.7	F4	<ul> <li>Maritime Oil Spill Response Plan (MOSRP);</li> <li>Contingency plan.</li> </ul>	Minimise impacts on marine water quality impacts	Management	HKLR	During operation stage	√

Note:
1) The mudflat ecological monitoring will be conducted quarterly during the construction period. The mudflat ecological monitoring was not conducted during the reporting month.

EIA Ref.	EM&A Log Ref.	Recommended Mitigation Measures	Objectives of the Recommended Measures & Main Concerns to address	Who to implement the measures?	Location of the measures	When to implement the measures?	Implementation Status
Landscape (Detailed De		е)				•	
S14.3.3.1	LV1	<ul> <li>General design measures include:</li> <li>Roadside planting and planting along the edge of the reclamation is proposed;</li> <li>Transplanting of mature trees in good health and amenity value where appropriate and reinstatement of areas disturbed during construction by compensatory hydro-seeding and planting;</li> <li>Protection measures for the trees to be retained during construction activities;</li> <li>Optimizing the sizes and spacing of the bridge columns;</li> <li>Fine-tuning the location of the bridge columns to avoid visually sensitive locations;</li> <li>Aesthetic design of the bridge form and its structural elements for HKLR, e.g. parapet, soffit, columns, lightings and so on;</li> <li>Considering the decorative urban design elements for HKLR, e.g. decorative road lightings;</li> <li>Maximizing new tree, shrub and other vegetation planting to compensate tree felled and vegetation removed;</li> <li>Providing planting area around peripheral of HKLR for tree planting screening effect.</li> <li>Providing salt-tolerant native trees along the planter strip at affected seawall and newly reclaimed coastline.</li> <li>For HKLR, providing aesthetic design on the viaduct, tunnel portals, at-grade roads and reclamation (e.g. subtle colour tone and slim form for viaduct to minimize the bulkiness of the structure and to blend the viaduct better with the background environment, featured form of tunnel portals, roadside planting along at-grade roads and landscape berm on &amp; planting along edge of reclamation area) to beautify the HKLR alignment (refer to Figure 14.4.3).</li> </ul>	Minimise visual & landscape impact	Detailed designer	HKLR	Design stage	N/A

EIA Ref.	EM&A Log Ref.	Recommended Mitigation Measures	Objectives of the Recommended Measures & Main Concerns to address	Who to implement the measures?	Location of the measures	When to implement the measures?	Implementation Status
Landscape	e & Visual (	Construction Phase)					
S14.3.3.3	LV2	Mitigate both Landscape and Visual Impacts G1. Grass-hydroseed bare soil surface and stock pile areas. G2. Add planting strip and automatic irrigation system if appropriate at some portions of bridge or footbridge to screen bridge and traffic. G3. For HKLR, providing aesthetic design on the viaduct, tunnel portals, at-grade roads and reclamation (e.g. subtle colour tone and slim form for viaduct, featured form of tunnel portals, roadside planting along at-grade roads and landscape berm on & planting along edge of reclamation area) to beautify the HKLR alignment. G4. Not Applicable. G5 Vegetation reinstatement and upgrading to disturbed areas. G6. Maximize new tree, shrub and other vegetation planting to compensate tree felled and vegetation removed. G7. Provide planting area around peripheral of and within HKLR for tree screening buffer effect. G8. Plant salt tolerant native tree and shrubs etc along the planter strip at affected seawall. G9. Reserve of loose natural granite rocks for re-use. Provide new coastline to adopt .natural-look by means of using armour rocks in the form of natural rock materials and planting strip area accommodating screen buffer to enhance .natural-look. of the new coastline (see Figure 14.4.2 for example).		Contractor	HKLR	Construction stage	
S14.3.3.3	LV3	Mitigate Visual Impacts V1.Minimize time for construction activities during construction period. V2.Provide screen hoarding at the portion of the project site / works areas / storage areas near VSRs who have close low-level views to the Project during HKLR construction.					

EIA Ref.	EM&A Log Ref.	Recommended Mitigation Measures	Objectives of the Recommended Measures & Main Concerns to address	Who to implement the measures?	Location of the measures	When to implement the measures?	Implementation Status
EM&A	•		1	-	1		
S15.5 - S15.6	EM2	1) An Environmental Team needs to be employed as per the EM&A Manual. 2) Prepare a systematic Environmental Management Plan to ensure effective implementation of the mitigation measures. 3) An environmental impact monitoring needs to be implementing by the Environmental Team to ensure all the requirements given in the EM&A Manual are fully complied with.	Perform environmental monitoring & auditing	Contractor	All construction sites	Construction stage	<b>V</b>

Legends:
√ Implemented
X Not Implemented
P Partially Implemented
N/A Not Applicable

# **APPENDIX F**

Site Audit Findings and Corrective Actions

Contract No. HY/2011/03 : Hong Kong-Zhuhai-Macao Bridge Hong Kong Link Road - Section between Scenic Hill and Hong Kong Boundary Crossing Facilities 49th Quarterly EM&A Report

### Appendix F - Site Audit Findings and Corrective Actions

Environmental site inspections were carried out on a weekly basis to monitor the implementation of proper environmental pollution control and mitigation measures for the Project. During the reporting period, site inspections were carried out on 5, 11, 19 and 27 September 2024; 2, 9, 16, 25 and 30 October 2024; 6, 13, 20 and 29 November 2024. A summary of observations found during the site inspections and the follow up actions taken by the Contractor are described below:

### **Summary of Environmental Site Inspections**

Date of Audit	Observations	Actions Taken by Contractor / Recommendation	Date of Observations Closed
5 September 2024	No particular environmental issue was recorded during the site inspection.	N.A.	N.A.
11 September 2024	No particular environmental issue was recorded during the site inspection.	N.A.	N.A.
19 September 2024	No particular environmental issue was recorded during the site inspection.	N.A.	N.A.
27 September 2024	No particular environmental issue was recorded during the site inspection.	N.A.	N.A.
2 October 2024	No particular environmental issue was recorded during the site inspection.	N.A.	N.A.
9 October 2024	No particular environmental issue was recorded during the site inspection.	N.A.	N.A.
16 October 2024	No particular environmental issue was recorded during the site inspection.	N.A.	N.A.

Contract No. HY/2011/03 : Hong Kong-Zhuhai-Macao Bridge Hong Kong Link Road - Section between Scenic Hill and Hong Kong Boundary Crossing Facilities 49th Quarterly EM&A Report

Date of Audit	Observations	Actions Taken by Contractor / Recommendation	Date of Observations Closed
25 October 2024	No particular environmental issue was recorded during the site inspection.	N.A.	N.A.
30 October 2024	No particular environmental issue was recorded during the site inspection.	N.A.	N.A.
6 November 2024	No particular environmental issue was recorded during the site inspection.	N.A.	N.A.
13 November 2024	No particular environmental issue was recorded during the site inspection.	N.A.	N.A.
20 November 2024	No particular environmental issue was recorded during the site inspection.	N.A.	N.A.
29 November 2024	No particular environmental issue was recorded during the site inspection.	N.A.	N.A.



# **APPENDIX G**

Air Quality Monitoring Data and Graphical Plots

### **Air Quality Monitoring Data**

Project	Works	Date (yyyy-mm-dd)	Station	Time	Parameter	Results	Unit
HKLR	HY/2011/03	2024-09-04	AMS5	8:44	1-hr TSP	47	μg/m³
HKLR	HY/2011/03	2024-09-04	AMS5	9:44	1-hr TSP	49	μg/m³
HKLR	HY/2011/03	2024-09-04	AMS5	10:44	1-hr TSP	49	μg/m³
HKLR	HY/2011/03	2024-09-10	AMS5	8:55	1-hr TSP	40	μg/m³
HKLR	HY/2011/03	2024-09-10	AMS5	9:55	1-hr TSP	30	μg/m³
HKLR	HY/2011/03	2024-09-10	AMS5	10:55	1-hr TSP	30	μg/m³
HKLR	HY/2011/03	2024-09-16	AMS5	9:00	1-hr TSP	43	μg/m³
HKLR	HY/2011/03	2024-09-16	AMS5	10:00	1-hr TSP	41	μg/m³
HKLR	HY/2011/03	2024-09-16	AMS5	11:00	1-hr TSP	41	μg/m³
HKLR	HY/2011/03	2024-09-20	AMS5	13:45	1-hr TSP	64	μg/m³
HKLR	HY/2011/03	2024-09-20	AMS5	14:45	1-hr TSP	49	μg/m³
HKLR	HY/2011/03	2024-09-20	AMS5	15:45	1-hr TSP	49	μg/m³
HKLR	HY/2011/03	2024-09-26	AMS5	8:56	1-hr TSP	67	μg/m³
HKLR	HY/2011/03	2024-09-26	AMS5	9:56	1-hr TSP	65	μg/m³
HKLR	HY/2011/03	2024-09-26	AMS5	10:56	1-hr TSP	65	μg/m³
HKLR	HY/2011/03	2024-09-04	AMS6	13:15	1-hr TSP	68	μg/m³
HKLR	HY/2011/03	2024-09-04	AMS6	14:15	1-hr TSP	79	μg/m³
HKLR	HY/2011/03	2024-09-04	AMS6	15:15	1-hr TSP	79	μg/m³
HKLR	HY/2011/03	2024-09-10	AMS6	8:10	1-hr TSP	57	μg/m³
HKLR	HY/2011/03	2024-09-10	AMS6	9:10	1-hr TSP	45	μg/m³
HKLR	HY/2011/03	2024-09-10	AMS6	10:10	1-hr TSP	45	μg/m³
HKLR	HY/2011/03	2024-09-16	AMS6	8:30	1-hr TSP	41	μg/m³
HKLR	HY/2011/03	2024-09-16	AMS6	9:30	1-hr TSP	39	μg/m³
HKLR	HY/2011/03	2024-09-16	AMS6	10:30	1-hr TSP	39	μg/m³
HKLR	HY/2011/03	2024-09-20	AMS6	13:00	1-hr TSP	93	μg/m³
HKLR	HY/2011/03	2024-09-20	AMS6	14:00	1-hr TSP	85	μg/m³
HKLR	HY/2011/03	2024-09-20	AMS6	15:00	1-hr TSP	85	μg/m³
HKLR	HY/2011/03	2024-09-26	AMS6	8:30	1-hr TSP	86	μg/m³
HKLR	HY/2011/03	2024-09-26	AMS6	9:30	1-hr TSP	71	μg/m³
HKLR	HY/2011/03	2024-09-26	AMS6	10:30	1-hr TSP	71	μg/m³
HKLR	HY/2011/03	2024-09-03	AMS5	8:00	24-hr TSP	50	μg/m³
HKLR	HY/2011/03	2024-09-09	AMS5	8:00	24-hr TSP	20	μg/m³
HKLR	HY/2011/03	2024-09-13	AMS5	8:00	24-hr TSP	28	μg/m³
HKLR	HY/2011/03	2024-09-19	AMS5	8:00	24-hr TSP	32	μg/m³
HKLR	HY/2011/03	2024-09-25	AMS5	8:00	24-hr TSP	18	μg/m³
HKLR	HY/2011/03	2024-09-19	AMS6	8:00	24-hr TSP	45	μg/m³
HKLR	HY/2011/03	2024-09-27	AMS6	8:00	24-hr TSP	48	μg/m³

### Remarks:

<sup>1)</sup> The existing air quality monitoring location AMS6 - Dragonair / CNAC (Group) Building (HKIA) was handed over to Airport Authority Hong Kong on 31 March 2021. 1-hr and 24-hr air quality monitoring at AMS6 was temporarily suspended starting from 1 April 2021 and restarted on 7 August

<sup>2) 24-</sup>hr TSP monitoring results at AMS6 on 3 September, 9 September and 13 September at AMS6 were voided due to unstable electricity supply on site.

<sup>3)</sup> The 24-hr TSP monitoring result on 25 September 2024 was voided due to equipment malfunction. A substitute 24-hr TSP monitoring was conducted on 27 September 2024.

### **Air Quality Monitoring Data**

Project	Works	Date (yyyy-mm-dd)	Station	Time	Parameter	Results	Unit
HKLR	HY/2011/03	2024-10-02	AMS5	08:55	1-hr TSP	70	μg/m³
HKLR	HY/2011/03	2024-10-02	AMS5	09:55	1-hr TSP	77	μg/m <sup>3</sup>
HKLR	HY/2011/03	2024-10-02	AMS5	10:55	1-hr TSP	77	μg/m <sup>3</sup>
HKLR	HY/2011/03	2024-10-08	AMS5	08:58	1-hr TSP	160	μg/m <sup>3</sup>
HKLR	HY/2011/03	2024-10-08	AMS5	09:58	1-hr TSP	160	μg/m <sup>3</sup>
HKLR	HY/2011/03	2024-10-08	AMS5	10:58	1-hr TSP	160	μg/m <sup>3</sup>
HKLR	HY/2011/03	2024-10-14	AMS5	08:55	1-hr TSP	70	μg/m <sup>3</sup>
HKLR	HY/2011/03	2024-10-14	AMS5	09:55	1-hr TSP	82	μg/m <sup>3</sup>
HKLR	HY/2011/03	2024-10-14	AMS5	10:55	1-hr TSP	82	μg/m³
HKLR	HY/2011/03	2024-10-17	AMS5	08:35	1-hr TSP	156	μg/m³
HKLR	HY/2011/03	2024-10-17	AMS5	09:35	1-hr TSP	146	μg/m <sup>3</sup>
HKLR	HY/2011/03	2024-10-17	AMS5	10:35	1-hr TSP	146	μg/m³
HKLR	HY/2011/03	2024-10-23	AMS5	08:55	1-hr TSP	81	μg/m <sup>3</sup>
HKLR	HY/2011/03	2024-10-23	AMS5	09:55	1-hr TSP	74	μg/m <sup>3</sup>
HKLR	HY/2011/03	2024-10-23	AMS5	10:55	1-hr TSP	74	μg/m <sup>3</sup>
HKLR	HY/2011/03	2024-10-29	AMS5	08:55	1-hr TSP	130	μg/m <sup>3</sup>
HKLR	HY/2011/03	2024-10-29	AMS5	09:55	1-hr TSP	125	μg/m <sup>3</sup>
HKLR	HY/2011/03	2024-10-29	AMS5	10:55	1-hr TSP	125	μg/m <sup>3</sup>
HKLR	HY/2011/03	2024-10-02	AMS6	08:15	1-hr TSP	49	μg/m <sup>3</sup>
HKLR	HY/2011/03	2024-10-02	AMS6	09:15	1-hr TSP	51	μg/m <sup>3</sup>
HKLR	HY/2011/03	2024-10-02	AMS6	10:15	1-hr TSP	51	μg/m³
HKLR	HY/2011/03	2024-10-08	AMS6	08:20	1-hr TSP	159	μg/m <sup>3</sup>
HKLR	HY/2011/03	2024-10-08	AMS6	09:20	1-hr TSP	151	μg/m <sup>3</sup>
HKLR	HY/2011/03	2024-10-08	AMS6	10:20	1-hr TSP	151	μg/m <sup>3</sup>
HKLR	HY/2011/03	2024-10-14	AMS6	08:20	1-hr TSP	65	μg/m³
HKLR	HY/2011/03	2024-10-14	AMS6	09:20	1-hr TSP	62	μg/m <sup>3</sup>
HKLR	HY/2011/03	2024-10-14	AMS6	10:20	1-hr TSP	62	μg/m³
HKLR	HY/2011/03	2024-10-17	AMS6	08:52	1-hr TSP	121	μg/m³
HKLR	HY/2011/03	2024-10-17	AMS6	09:52	1-hr TSP	131	μg/m <sup>3</sup>
HKLR	HY/2011/03	2024-10-17	AMS6	10:52	1-hr TSP	131	μg/m³
HKLR	HY/2011/03	2024-10-23	AMS6	08:30	1-hr TSP	44	μg/m³
HKLR	HY/2011/03	2024-10-23	AMS6	09:30	1-hr TSP	51	μg/m³
HKLR	HY/2011/03	2024-10-23	AMS6	10:30	1-hr TSP	51	μg/m³
HKLR	HY/2011/03	2024-10-29	AMS6	08:30	1-hr TSP	149	μg/m³
HKLR	HY/2011/03	2024-10-29	AMS6	09:30	1-hr TSP	163	μg/m³
HKLR	HY/2011/03	2024-10-29	AMS6	10:30	1-hr TSP	163	$\mu g/m^3$
HKLR	HY/2011/03	2024-10-02	AMS5	08:00	24-hr TSP	50	μg/m³
HKLR	HY/2011/03	2024-10-07	AMS5	08:00	24-hr TSP	51	μg/m³
HKLR	HY/2011/03	2024-10-10	AMS5	08:00	24-hr TSP	35	μg/m³
HKLR	HY/2011/03	2024-10-16	AMS5	08:00	24-hr TSP	31	μg/m³
HKLR	HY/2011/03	2024-10-23	AMS5	08:00	24-hr TSP	54	μg/m³
HKLR	HY/2011/03	2024-10-28	AMS5	08:00	24-hr TSP	34	$\mu g/m^3$
HKLR	HY/2011/03	2024-10-02	AMS6	08:00	24-hr TSP	73	μg/m³
HKLR	HY/2011/03	2024-10-07	AMS6	08:00	24-hr TSP	77	$\mu g/m^3$
HKLR	HY/2011/03	2024-10-14	AMS6	08:00	24-hr TSP	23	$\mu g/m^3$
HKLR	HY/2011/03	2024-10-16	AMS6	08:00	24-hr TSP	49	μg/m³
HKLR	HY/2011/03	2024-10-22	AMS6	08:00	24-hr TSP	49	μg/m³
Remarks:							

### Remarks:

<sup>1)</sup> The existing air quality monitoring location AMS6 - Dragonair / CNAC (Group) Building (HKIA) was handed over to Airport Authority Hong Kong on 31 March 2021. 1hr and 24 hr air quality monitoring at AMS6 was temporarily suspended starting from 1 April 2021.

<sup>2)</sup> Due to unstable electricity supply on site, the 24-hr TSP monitoring at AMS5 and AMS6 on 1 October have been resecheduled to 2 October 2024.

<sup>3)</sup> Due to equipment malfunction, the 24-hr TSP monitoring at AMS6 on 10 October 2024 has been rescheduled to 14 October 2024.

<sup>4)</sup> Due to equipment malfunction, the 24-hr TSP monitoring at AMS5 on 22 October 2023 has been rescheduled to 23 October 2024.

<sup>5)</sup> Due to equipment malfunction, the 24-hr TSP monitoring at AMS6 on 28 October 2024 has been voided.

<sup>6) 24-</sup>hr TSP at AMS6 after 29 October 2024 has been suspended until further notice due to equipment malfunction.

### **Air Quality Monitoring Data**

Project	Works	Date (yyyy-mm-dd)	Station	Time	Parameter	Results	Unit
HKLR	HY/2011/03	2024-11-04	AMS5	08:55	1-hr TSP	97	μg/m³
HKLR	HY/2011/03	2024-11-04	AMS5	09:55	1-hr TSP	106	μg/m³
HKLR	HY/2011/03	2024-11-04	AMS5	10:55	1-hr TSP	106	μg/m <sup>3</sup>
HKLR	HY/2011/03	2024-11-08	AMS5	13:55	1-hr TSP	71	μg/m³
HKLR	HY/2011/03	2024-11-08	AMS5	14:55	1-hr TSP	80	μg/m³
HKLR	HY/2011/03	2024-11-08	AMS5	15:55	1-hr TSP	80	μg/m³
HKLR	HY/2011/03	2024-11-14	AMS5	13:00	1-hr TSP	128	μg/m³
HKLR	HY/2011/03	2024-11-14	AMS5	14:00	1-hr TSP	128	μg/m³
HKLR	HY/2011/03	2024-11-14	AMS5	15:00	1-hr TSP	128	μg/m³
HKLR	HY/2011/03	2024-11-20	AMS5	08:50	1-hr TSP	114	μg/m³
HKLR	HY/2011/03	2024-11-20	AMS5	09:50	1-hr TSP	128	μg/m³
HKLR	HY/2011/03	2024-11-20	AMS5	10:50	1-hr TSP	128	μg/m³
HKLR	HY/2011/03	2024-11-26	AMS5	12:18	1-hr TSP	78	μg/m³
HKLR	HY/2011/03	2024-11-26	AMS5	13:18	1-hr TSP	92	μg/m³
HKLR	HY/2011/03	2024-11-26	AMS5	14:18	1-hr TSP	92	μg/m³
HKLR	HY/2011/03	2024-11-04	AMS6	08:20	1-hr TSP	117	μg/m³
HKLR	HY/2011/03	2024-11-04	AMS6	09:20	1-hr TSP	113	μg/m³
HKLR	HY/2011/03	2024-11-04	AMS6	10:20	1-hr TSP	113	μg/m³
HKLR	HY/2011/03	2024-11-08	AMS6	13:20	1-hr TSP	82	$\mu g/m^3$
HKLR	HY/2011/03	2024-11-08	AMS6	14:20	1-hr TSP	80	μg/m³
HKLR	HY/2011/03	2024-11-08	AMS6	15:20	1-hr TSP	80	$\mu g/m^3$
HKLR	HY/2011/03	2024-11-14	AMS6	13:50	1-hr TSP	131	$\mu g/m^3$
HKLR	HY/2011/03	2024-11-14	AMS6	14:50	1-hr TSP	135	μg/m³
HKLR	HY/2011/03	2024-11-14	AMS6	15:50	1-hr TSP	135	μg/m³
HKLR	HY/2011/03	2024-11-20	AMS6	08:15	1-hr TSP	101	$\mu g/m^3$
HKLR	HY/2011/03	2024-11-20	AMS6	09:15	1-hr TSP	105	μg/m³
HKLR	HY/2011/03	2024-11-20	AMS6	10:15	1-hr TSP	105	$\mu g/m^3$
HKLR	HY/2011/03	2024-11-26	AMS6	08:45	1-hr TSP	99	μg/m³
HKLR	HY/2011/03	2024-11-26	AMS6	09:45	1-hr TSP	95	μg/m³
HKLR	HY/2011/03	2024-11-26	AMS6	10:45	1-hr TSP	95	μg/m³
HKLR	HY/2011/03	2024-11-01	AMS5	08:00	24-hr TSP	50	μg/m³
HKLR	HY/2011/03	2024-11-07	AMS5	08:00	24-hr TSP	68	μg/m³
HKLR	HY/2011/03	2024-11-13	AMS5	08:00	24-hr TSP	35	μg/m³
HKLR	HY/2011/03	2024-11-19	AMS5	08:00	24-hr TSP	25	μg/m³
HKLR	HY/2011/03	2024-11-25	AMS5	08:00	24-hr TSP	33	$\mu g/m^3$
HKLR	HY/2011/03	2024-11-29	AMS5	08:00	24-hr TSP	29	$\mu g/m^3$
HKLR	HY/2011/03	2024-11-13	AMS6	08:00	24-hr TSP	9	μg/m³
HKLR	HY/2011/03	2024-11-19	AMS6	08:00	24-hr TSP	14	μg/m³
HKLR	HY/2011/03	2024-11-25	AMS6	08:00	24-hr TSP	12	$\mu g/m^3$
HKLR	HY/2011/03	2024-11-29	AMS6	08:00	24-hr TSP	58	μg/m³

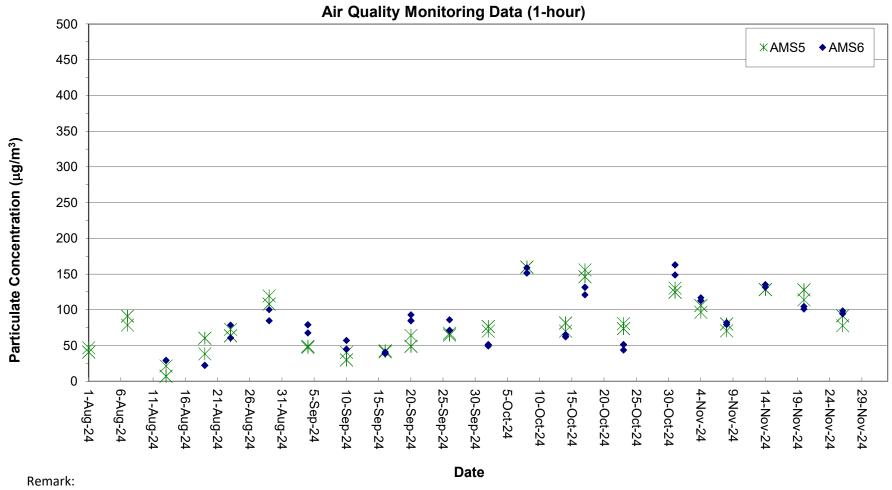
### Remarks:

<sup>1)</sup> The existing air quality monitoring location AMS6 - Dragonair / CNAC (Group) Building (HKIA) was handed over to Airport Authority Hong Kong on 31 March 2021. 1hr and 24 hr air quality monitoring at AMS6 was temporarily suspended starting from 1 April 2021.

<sup>2)</sup> Due to equipment malfunction, 24-hr TSP monitoring at AMS6 on 1 and 7 November 2024 has been cancelled.

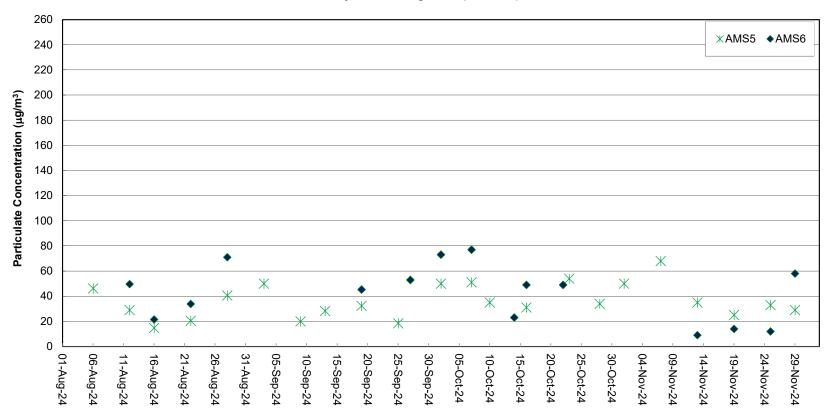
<sup>3) 24-</sup>TSP at AMS6 has been resumed on 13 November 2024.

### **Graphical Plot of 1-hour TSP at AMS5 and AMS6**



1) The existing air quality monitoring location AMS6 - Dragonair / CNAC (Group) Building (HKIA) was handed over to Airport Authority Hong Kong on 31 March 2021. 1-hr TSP monitoring at AMS6 was temporarily suspended from 1 April 2021 to 31 July 2024 and restarted from 7 August 2024.

### Air Quality Monitoring Data (24-hour)



#### Remarks:

#### Date

- 1) The existing air quality monitoring location AMS6 Dragonair / CNAC (Group) Building (HKIA) was handed over to Airport Authority Hong Kong on 31 March 2021. 24-hr TSP monitoring at AMS6 was temporarily suspended starting from 1 April 2021 to 31 July 2024 and restarted from 7 August 2024.
- 2) Due to unstable electricity supply on site, the 24-hr TSP monitoring results at AMS6 on 3 September, 9 September and 13 September at AMS6 were voided.
- 3) Due to equipment malfunction, the 24-hr TSP monitoring at AMS6 on 25 September 2024 has been rescheduled to 27 September 2024.
- 4) Due to unstable electricity supply, the 24-hr TSP monitoring at AMS5 and AMS6 on 1 October have been rescheduled to 2 October 2024.
- 5) Due to equipment malfunction, the 24-hr TSP monitoring at AMS6 on 10 October 2024 has been rescheduled to 14 October 2024.
- 6) Due to equipment malfunction, the 24-hr TSP monitoring at AMS5 on 22 October 2024 has been rescheduled to 23 October 2024.
- 7) Due to equipment malfunction, the 24-hr TSP monitoring at AMS6 on 28 October 2024 has been voided.
- 8) 24-hr TSP at AMS6 after 28 October 2024 has been suspended, and has been resumed on 7 November 2024.

# **APPENDIX H**

Noise Monitoring Data and Graphical Plots

### Noise Monitoring Data

Project	Works	Date (yyyy-mm-dd)	Station	Start Time	Wind Speed, m/s	1st se	t 5mins	2nd se	t 5mins	3rd set	5mins	4th set	t 5mins	5th set	t 5mins	6th se	t 5mins	Overall (	30mins)*	Unit
						Leq:	62.7	Leq:	64.3	Leq:	63.6	Leq:	62.4	Leq:	63.2	Leq:	65.5	Leq:	67	
HKLR	HY/2011/03	2024-09-04	NMS5	8:53	<5	L10:	61.7	L10:	64.6	L10:	66.5	L10:	68.5	L10:	67.5	L10:	67.8	L10:	70	dB(A)
						L90:	58.4	L90:	57.1	L90:	56.7	L90:	58.4	L90:	57.6	L90:	59.2	L90:	61	
						Leq:	56.1	Leq:	56.7	Leq:	57.9	Leq:	55.8	Leq:	55.2	Leq:	55.0	Leq:	59	
HKLR	HY/2011/03	2024-09-10	NMS5	8:45	<5	L10:	58.1	L10:	58.9	L10:	59.4	L10:	58.1	L10:	57.1	L10:	57.3	L10:	61	dB(A)
						L90:	51.9	L90:	53.2	L90:	53.6	L90:	53.2	L90:	52.9	L90:	52.0	L90:	56	
						Leq:	58.9	Leq:	60.7	Leq:	60.7	Leq:	58.3	Leq:	58.8	Leq:	60.3	Leq:	63	
HKLR	HY/2011/03	2024-09-16	NMS5	9:00	<5	L10:	61.6	L10:	63.1	L10:	63.4	L10:	60.2	L10:	61.1	L10:	62.8	L10:	65	dB(A)
						L90:	54.5	L90:	56.7	L90:	56.5	L90:	55.9	L90:	55.7	L90:	56.5	L90:	59	
						Leq:	51.2	Leq:	52.0	Leq:	53.7	Leq:	55.9	Leq:	52.9	Leq:	51.7	Leq:	56	
HKLR	HY/2011/03	2024-09-26	NMS5	8:50	<5	L10:	52.7	L10:	54.5	L10:	53.4	L10:	59.7	L10:	52.8	L10:	53.2	L10:	58	dB(A)
						L90:	48.8	L90:	49.2	L90:	49.1	L90:	49.6	L90:	49.3	L90:	49.1	L90:	52	

Remark:

<sup>(1)\*</sup> A free field correction of +3 dB(A) was applied to the measured noise level.

Project	Works	Date (yyyy-mm-dd)	Station	Start Time	Wind Speed, m/s	1st	1st set 5mins		set 5mins	3rd s	et 5mins	4th s	et 5mins	5th	et 5mins	6th	set 5mins	Over	rall (30mins)*	Unit
						Leq:	63.2	Leq:	62.4	Leq:	69.6	Leq:	59.2	Leq:	57.2	Leq:	67.2	Leq:	68	
HKLR	HY/2011/03	2024-10-02	NMS5	9:10	<5	L10:	65.7	L10:	65.5	L10:	62.1	L10:	61.0	L10:	59.7	L10:	65.1	L10:	67	dB(A)
						L90:	55.6	L90:	57.6	L90:	56.2	L90:	55.7	L90:	54.2	L90:	53.0	L90:	59	
						Leq:	56.0	Leq:	55.8	Leq:	56.2	Leq:	56.0	Leq:	55.7	Leq:	55.4	Leq:	59	
HKLR	HY/2011/03	2024-10-08	NMS5	8:55	<5	L10:	57.6	L10:	58.5	L10:	58.0	L10:	58.0	L10:	56.1	L10:	57.1	L10:	61	dB(A)
						L90:	52.5	L90:	52.4	L90:	52.3	L90:	53.2	L90:	51.9	L90:	52.2	L90:	55	
						Leq:	59.0	Leq:	59.8	Leq:	58.9	Leq:	59.3	Leq:	58.7	Leq:	58.9	Leq:	62	
HKLR	HKLR HY/2011/03	2024-10-14	NMS5	9:25	<5	L10:	60.6	L10:	61.9	L10:	60.3	L10:	60.6	L10:	60.7	L10:	60.5	L10:	64	dB(A)
						L90:	56.5	L90:	56.2	L90:	56.8	L90:	56.8	L90:	56.6	L90:	56.4	L90:	60	
						Leq:	55.6	Leq:	55.9	Leq:	54.4	Leq:	54.2	Leq:	52.7	Leq:	53.8	Leq:	58	
HKLR	HY/2011/03	2024-10-23	NMS5	9:40	<5	L10:	57.7	L10:	58.2	L10:	56.3	L10:	57.0	L10:	54.7	L10:	56.8	L10:	60	dB(A)
						L90:	53.1	L90:	53.1	L90:	51.6	L90:	50.2	L90:	49.7	L90:	49.3	L90:	54	
						Leq:	58.1	Leq:	58.0	Leq:	58.4	Leq:	57.5	Leq:	60.3	Leq:	60.3	Leq:	62	
HKLR	HY/2011/03	2024-10-29	NMS5	9:20	<5	L10:	60.9	L10:	61.3	L10:	61.5	L10:	60.8	L10:	64.2	L10:	62.8	L10:	65	dB(A)
						L90:	52.7	L90:	53.0	L90:	53.1	L90:	50.8	L90:	52.7	L90:	54.9	L90:	56	

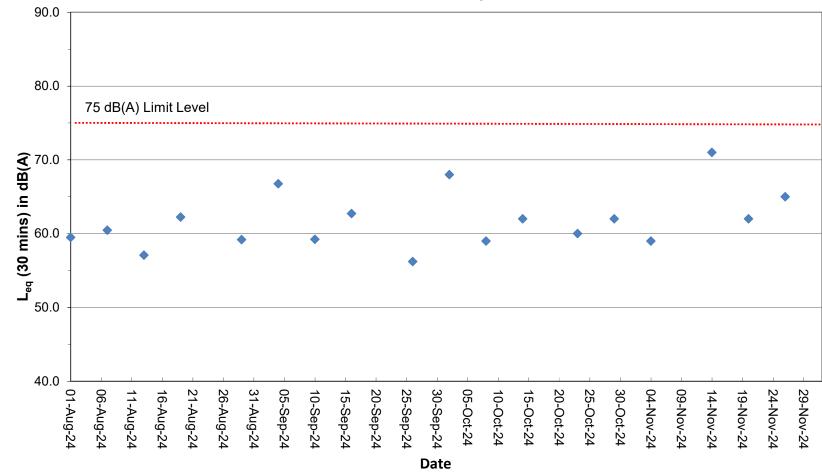
Remark: (1)\* A free field correction of +3 dB(A) was applied to the measured noise level.

Project	Works	Date (yyyy-mm-dd)	Station	Start Time	Wind Speed, m/s	1st	1st set 5mins		set 5mins	3rd s	et 5mins	4th s	et 5mins	5th	et 5mins	6th	set 5mins	Over	rall (30mins)*	Unit
						Leq:	56.6	Leq:	56.9	Leq:	56.1	Leq:	57.7	Leq:	55.6	Leq:	55.4	Leq:	59	
HKLR	HY/2011/03	2024-11-04	NMS5	15:30	<5	L10:	59.6	L10:	58.7	L10:	58.7	L10:	60.2	L10:	57.7	L10:	57.7	L10:	62	dB(A)
						L90:	52.9	L90:	52.7	L90:	52.8	L90:	54.3	L90:	52.7	L90:	52.2	L90:	56	
						Leq:	73.7	Leq:	55.2	Leq:	65.0	Leq:	67.3	Leq:	63.8	Leq:	66.5	Leq:	71	
HKLR	HY/2011/03	2024-11-14	NMS5	9:15	<5	L10:	71.6	L10:	57.1	L10:	66.3	L10:	71.5	L10:	66.1	L10:	69.6	L10:	72	dB(A)
						L90:	52.4	L90:	51.9	L90:	53.1	L90:	57.7	L90:	60.5	L90:	61.1	L90:	61	
						Leq:	59.0	Leq:	59.8	Leq:	58.9	Leq:	59.3	Leq:	58.7	Leq:	58.9	Leq:	62	
HKLR	HY/2011/03	2024-11-20	NMS5	9:10	<5	L10:	60.6	L10:	61.9	L10:	60.3	L10:	60.6	L10:	60.7	L10:	60.5	L10:	64	dB(A)
						L90:	56.5	L90:	56.2	L90:	56.8	L90:	56.8	L90:	56.6	L90:	56.4	L90:	60	
						Leq:	63.2	Leq:	59.9	Leq:	61.4	Leq:	62.1	Leq:	61.5	Leq:	61.9	Leq:	65	
HKLR	HKLR HY/2011/03	2024-11-26	NMS5	12:15	<5	L10:	66.5	L10:	62.4	L10:	64.1	L10:	65.0	L10:	63.4	L10:	64.5	L10:	68	dB(A)
						L90:	58.0	L90:	57.1	L90:	58.0	L90:	58.1	L90:	57.0	L90:	58.2	L90:	61	

Remark: (1)\* A free field correction of +3 dB(A) was applied to the measured noise level.

### **Graphical Plot of Noise Levels at NMS5**





### Remarks:

(1) A free field correction of +3 dB(A) was applied to the measured noise level.

# **APPENDIX** I

Water Quality Monitoring Data and Graphical Plots

Project	Works	Date (www-mm-dd)	Tide	Weather Condition	Station	Time	Depth, m	Level	Level Code	Replicate	Temperature, °C	На	Salinity, ppt	DO, %	DO, mg/L	Turbidity, NTU	SS, mg/L
HKLR	HY/2011/03	Date (yyyy-mm-dd) 2024-09-02	Mid-Ebb	Sunny	IS5	11:41:28	1.0	Surface	1	replicate 1	29.85	7.88	28.33	70.1	5.2	3.5	3.6
HKLR	HY/2011/03	2024-09-02	Mid-Ebb	Sunny	IS5	11:42:09	1.0	Surface	1	2	29.85	7.88	28.37	70.7	5.2	3.5	3.3
HKLR	HY/2011/03	2024-09-02	Mid-Ebb	Sunny	IS5	11:41:18	4.2	Middle	2	1	29.81	7.87	28.83	69.4	5.2	3.5	2.7
HKLR	HY/2011/03	2024-09-02	Mid-Fbb	Sunny	IS5	11:41:55	4.2	Middle	2	2	29.82	7.87	28.88	70.4	5.2	3.5	3.8
HKLR	HY/2011/03	2024-09-02	Mid-Ebb	Sunny	IS5	11:41:10	7.4	Bottom	3	1	29.58	7.87	28.85	69.3	5.1	3.6	3.4
HKLR	HY/2011/03	2024-09-02	Mid-Ebb	Sunny	IS5	11:41:42	7.4	Bottom	3	2	29.78	7.87	28.87	70.4	5.2	3.4	4.2
HKLR	HY/2011/03	2024-09-02	Mid-Ebb	Sunny	IS(Mf)6	11:52:04	1.0	Surface	1	1	29.78	7.88	28.44	70.0	5.2	3.6	4.0
HKLR	HY/2011/03	2024-09-02	Mid-Ebb	Sunny	IS(Mf)6	11:52:21	1.0	Surface	1	2	29.85	7.89	28.40	70.4	5.2	3.6	5.7
HKLR	HY/2011/03	2024-09-02	Mid-Ebb	Sunny	IS(Mf)6	11:51:51	2.0	Bottom	3	1	29.67	7.87	28.68	69.7	5.2	3.6	3.9
HKLR	HY/2011/03	2024-09-02	Mid-Ebb	Sunny	IS(Mf)6	11:52:15	2.0	Bottom	3	2	29.68	7.88	28.67	70.1	5.2	3.6	4.4
HKLR	HY/2011/03	2024-09-02	Mid-Ebb	Sunny	IS7	12:02:42	1.0	Surface	1	1	29.84	7.88	28.32	71.6	5.3	3.5	3.1
HKLR	HY/2011/03	2024-09-02	Mid-Ebb	Sunny	IS7	12:02:58	1.0	Surface	1	2	29.82	7.88	28.37	71.5	5.3	3.5	3.3
HKLR	HY/2011/03	2024-09-02	Mid-Ebb	Sunny	IS7	12:02:27	2.0	Bottom	3	1	29.82	7.87	28.44	71.4	5.3	3.5	4.1
HKLR	HY/2011/03	2024-09-02	Mid-Ebb	Sunny	IS7	12:02:50	2.0	Bottom	3	2	29.79	7.88	28.53	71.4	5.3	3.4	3.2
HKLR	HY/2011/03	2024-09-02	Mid-Ebb	Sunny	IS8(N)	12:33:12	1.0	Surface	1	1	29.82	7.88	28.32	71.0	5.3	3.4	3.2
HKLR	HY/2011/03	2024-09-02	Mid-Ebb	Sunny	IS8(N)	12:33:38	1.0	Surface	1	2	29.81	7.88	28.31	71.3	5.3	3.4	2.8
HKLR	HY/2011/03	2024-09-02	Mid-Ebb	Sunny	IS8(N)	12:32:54	2.8	Bottom	3	1	29.79	7.88	28.55	70.9	5.3	3.4	5.6
HKLR	HY/2011/03	2024-09-02	Mid-Ebb	Sunny	IS8(N)	12:33:24	2.8	Bottom	3	2	29.76	7.88	28.52	70.6	5.2	3.5	4.7
HKLR	HY/2011/03	2024-09-02	Mid-Ebb	Sunny	IS(Mf)9	12:11:37	1.0	Surface	1	1	29.84	7.88	28.36	71.6	5.3	3.3	4.7
HKLR	HY/2011/03	2024-09-02	Mid-Ebb	Sunny	IS(Mf)9	12:12:00	1.0	Surface	1	2	29.85	7.88	28.36	71.8	5.3	3.3	5.2
HKLR	HY/2011/03	2024-09-02	Mid-Ebb	Sunny	IS(Mf)9	12:11:23	2.4	Bottom	3	2	29.77	7.88	28.51	71.8	5.3	3.3	5.7
HKLR HKLR	HY/2011/03	2024-09-02	Mid-Ebb Mid-Fbb	Sunny	IS(Mf)9	12:11:43	2.4 1.0	Bottom	3 1	1	29.80 29.62	7.88 7.90	28.55 28.76	71.7 70.5	5.3 5.2	3.3 3.4	4.9 5.8
HKLR	HY/2011/03 HY/2011/03	2024-09-02	Mid-Ebb	Sunny	IS10(N) IS10(N)	12:24:15	1.0	Surface Surface	1	2	29.62	7.90	28.76	70.5	5.2	3.4	4.7
HKLR	HY/2011/03 HY/2011/03	2024-09-02	Mid-Ebb	Sunny	IS10(N)	12:25:01	4.8	Middle	2	1	29.82	7.89	28.77	70.0	5.2	3.4	4.7
HKLR	HY/2011/03 HY/2011/03	2024-09-02	Mid-Ebb	Sunny Sunny	IS10(N)	12:24:46	4.8	Middle	2	2	29.33	7.89	28.79	69.7	5.2	3.3	5.7
HKLR	HY/2011/03	2024-09-02	Mid-Ebb	Sunny	IS10(N)	12:23:51	8.6	Bottom	3	1	29.41	7.90	28.32	69.5	5.2	3.5	3.2
HKLR	HY/2011/03	2024-09-02	Mid-Fbb	Sunny	IS10(N)	12:24:38	8.6	Bottom	3	2	29.40	7.90	28.35	69.4	5.2	3.4	4.3
HKLR	HY/2011/03	2024-09-02	Mid-Ebb	Sunny	SR3(N)	11:31:42	1.0	Surface	1	1	29.86	7.88	28.23	72.1	5.3	3.3	5.3
HKLR	HY/2011/03	2024-09-02	Mid-Ebb	Sunny	SR3(N)	11:32:04	1.0	Surface	1	2	29.85	7.88	28.27	71.9	5.3	3.4	4.8
HKLR	HY/2011/03	2024-09-02	Mid-Ebb	Sunny	SR3(N)	11:31:29	2.2	Bottom	3	1	29.83	7.88	28.38	71.7	5.3	3.3	6.8
HKLR	HY/2011/03	2024-09-02	Mid-Ebb	Sunny	SR3(N)	11:31:49	2.2	Bottom	3	2	29.80	7.87	28.55	71.9	5.3	3.3	6.3
HKLR	HY/2011/03	2024-09-02	Mid-Ebb	Sunny	SR4(N3)	12:23:21	1.0	Surface	1	1	29.77	7.89	28.48	71.6	5.3	3.3	5.0
HKLR	HY/2011/03	2024-09-02	Mid-Ebb	Sunny	SR4(N3)	12:23:50	1.0	Surface	1	2	29.77	7.89	28.47	71.4	5.3	3.3	5.6
HKLR	HY/2011/03	2024-09-02	Mid-Ebb	Sunny	SR4(N3)	12:23:03	2.6	Bottom	3	1	29.63	7.88	28.74	71.4	5.3	3.2	4.7
HKLR	HY/2011/03	2024-09-02	Mid-Ebb	Sunny	SR4(N3)	12:23:31	2.6	Bottom	3	2	29.67	7.88	28.68	71.3	5.3	3.3	4.4
HKLR	HY/2011/03	2024-09-02	Mid-Ebb	Sunny	SR5(N)	12:12:56	1.0	Surface	1	1	29.59	7.88	28.37	70.6	5.2	3.5	2.8
HKLR	HY/2011/03	2024-09-02	Mid-Ebb	Sunny	SR5(N)	12:13:24	1.0	Surface	1	2	29.56	7.88	28.32	70.1	5.2	3.3	3.6
HKLR	HY/2011/03	2024-09-02	Mid-Ebb	Sunny	SR5(N)	12:12:48	4.7	Middle	2	1	29.30	7.87	28.81	70.2	5.2	3.3	5.1
HKLR	HY/2011/03	2024-09-02	Mid-Ebb	Sunny	SR5(N)	12:13:13	4.7	Middle	2	2	29.28	7.87	28.81	68.9	5.1	3.4	4.0
HKLR	HY/2011/03	2024-09-02	Mid-Ebb	Sunny	SR5(N)	12:12:35	8.4	Bottom	3	1	29.36	7.87	28.72	69.8	5.2	3.3	5.7
HKLR	HY/2011/03	2024-09-02	Mid-Ebb	Sunny	SR5(N)	12:13:05	8.4	Bottom	3	2	29.29	7.87	28.70	68.9	5.1	3.4	5.5
HKLR	HY/2011/03	2024-09-02	Mid-Ebb	Sunny	SR10A(N)	13:19:41	1.0	Surface	1	1	29.44	7.90	28.81	70.9	5.3	3.3	3.9
HKLR	HY/2011/03	2024-09-02	Mid-Ebb	Sunny	SR10A(N)	13:20:14	1.0	Surface	1	2	29.47	7.90	28.81	70.7	5.2	3.3	3.8
HKLR	HY/2011/03	2024-09-02	Mid-Ebb	Sunny	SR10A(N)	13:19:32	6.0	Middle	2	1	29.21	7.89	28.76	70.9	5.2	3.3	3.7
HKLR	HY/2011/03 HY/2011/03	2024-09-02 2024-09-02	Mid-Ebb Mid-Ebb	Sunny	SR10A(N) SR10A(N)	13:20:03 13:19:13	6.0 11.0	Middle Bottom	3	1	29.21 29.23	7.89 7.89	28.75 28.24	70.5 70.3	5.2	3.3	3.8 6.3
HKLR	HY/2011/03 HY/2011/03	2024-09-02	Mid-Ebb	Sunny	SR10A(N) SR10A(N)	13:19:13	11.0	Bottom	3	2	29.23 29.25	7.89	28.24	70.3	5.2 5.2	3.3	6.4
HKLR	HY/2011/03 HY/2011/03	2024-09-02	Mid-Ebb	Sunny Sunny	SR10A(N) SR10B(N2)	13:19:53	11.0	Surface	1	4	29.25	7.89	28.12	70.1	5.2	3.2	6.2
HKLR	HY/2011/03 HY/2011/03	2024-09-02	Mid-Ebb	Sunny	SR10B(N2) SR10B(N2)	13:30:07	1.0	Surface	1	2	29.56	7.89	28.22	70.2	5.2	3.2	5.9
HKLR	HY/2011/03	2024-09-02	Mid-Ebb	Sunny	SR10B(N2)	13:29:56	3.8	Middle	2	1	29.29	7.89	28.71	70.2	5.2	3.3	5.4
HKLR	HY/2011/03	2024-09-02	Mid-Ebb	Sunny	SR10B(N2)	13:30:25	3.8	Middle	2	2	29.29	7.89	28.73	69.9	5.2	3.3	4.8
HKLR	HY/2011/03	2024-09-02	Mid-Ebb	Sunny	SR10B(N2)	13:29:44	6.6	Bottom	3	1	29.37	7.89	28.71	70.0	5.2	3.3	5.8
HKLR	HY/2011/03	2024-09-02	Mid-Ebb	Sunny	SR10B(N2)	13:30:17	6.6	Bottom	3	2	29.38	7.89	28.77	69.7	5.2	3.3	5.0
HKLR	HY/2011/03	2024-09-02	Mid-Ebb	Sunny	CS2(A)	11:12:10	1.0	Surface	1	1	29.54	7.88	28.25	70.6	5.2	3.4	5.2
HKLR	HY/2011/03	2024-09-02	Mid-Ebb	Sunny	CS2(A)	11:12:37	1.0	Surface	1	2	29.49	7.88	28.26	70.6	5.2	3.4	5.7
HKLR	HY/2011/03	2024-09-02	Mid-Ebb	Sunny	CS2(A)	11:12:00	3.1	Middle	2	1	29.31	7.87	28.70	70.2	5.2	3.3	5.4
HKLR	HY/2011/03	2024-09-02	Mid-Ebb	Sunny	CS2(A)	11:12:27	3.1	Middle	2	2	29.29	7.87	28.76	70.3	5.2	3.3	5.4
HKLR	HY/2011/03	2024-09-02	Mid-Ebb	Sunny	CS2(A)	11:11:49	5.2	Bottom	3	1	29.33	7.88	28.67	70.2	5.2	3.3	4.5
HKLR	HY/2011/03	2024-09-02	Mid-Ebb	Sunny	CS2(A)	11:12:19	5.2	Bottom	3	2	29.32	7.88	28.68	70.0	5.2	3.3	5.3
HKLR	HY/2011/03	2024-09-02	Mid-Ebb	Sunny	CS(Mf)5	13:11:08	1	Surface	1	1	29.84	7.89	28.45	69.9	5.2	3.5	4.6
HKLR	HY/2011/03	2024-09-02	Mid-Ebb	Sunny	CS(Mf)5	13:11:49	1	Surface	1	2	29.77	7.88	28.32	70.1	5.2	3.5	4.5
HKLR	HY/2011/03	2024-09-02	Mid-Ebb	Sunny	CS(Mf)5	13:10:51	6	Middle	2	1	29.56	7.88	28.93	69.8	5.2	3.5	5.2
HKLR	HY/2011/03	2024-09-02	Mid-Ebb	Sunny	CS(Mf)5	13:11:35	6	Middle	2	2	29.55	7.88	28.92	69.5	5.2	3.4	4.4
HKLR	HY/2011/03	2024-09-02	Mid-Ebb	Sunny	CS(Mf)5	13:10:34	11.0	Bottom	3	1	29.59	7.88	28.91	69.5	5.2	3.6	5.2
HKLR	HY/2011/03	2024-09-02	Mid-Ebb	Sunny	CS(Mf)5	13:11:20	11.0	Bottom	3	2	29.57	7.88	28.86	69.1	5.2	3.6	4.4
HKLR	HY/2011/03	2024-09-02	Mid-Flood	Cloudy	IS5	06:18:46	1	Surface	1	1	29.78	7.87	28.22	71.9	5.3	3.2	4.2
HKLR	HY/2011/03	2024-09-02	Mid-Flood	Cloudy	IS5	06:19:29	1	Surface	1	2	29.86	7.88	28.36	70.3	5.2	3.2	3.4
HKLR	HY/2011/03	2024-09-02	Mid-Flood	Cloudy	IS5	06:18:28	4.3	Middle	2	1	29.58	7.87	28.81	71.4	5.3	3.2	3.6

Proiect	Works	Data (sasas mm dd)	Tide	Weather Condition	Station	Time	Depth, m	Level	Level Code	Replicate	Temperature, °C	На	Salinity, ppt	DO, %	DO, mg/L	Turbidity, NTU	SS, mg/L
HKLR	HY/2011/03	Date (yyyy-mm-dd) 2024-09-02	Mid-Flood	Cloudy	IS5	06:19:10	4.3	Middle	2	replicate 2	29.58	7.87	28.82	70.1	5.2	3.2	33, Hig/ E
HKLR	HY/2011/03	2024-09-02	Mid-Flood	Cloudy	IS5	06:13:10	7.6	Bottom	3	1	29.60	7.87	28.86	70.1	5.2	3.3	4.2
HKLR	HY/2011/03	2024-09-02	Mid-Flood	Cloudy	IS5	06:19:00	7.6	Bottom	3	2	29.59	7.87	28.86	69.3	5.1	3.2	4.1
HKLR	HY/2011/03	2024-09-02	Mid-Flood	Cloudy	IS(Mf)6	06:09:48	1.0	Surface	1	1	29.81	7.90	28.25	71.4	5.3	3.1	4.7
HKLR	HY/2011/03	2024-09-02	Mid-Flood	Cloudy	IS(Mf)6	06:10:11	1.0	Surface	1	2	29.83	7.90	28.36	71.3	5.3	3.1	5.7
HKLR	HY/2011/03	2024-09-02	Mid-Flood	Cloudy	IS(Mf)6	06:09:34	2.0	Bottom	3	1	29.81	7.89	28.57	71.3	5.3	3.3	4.7
HKLR	HY/2011/03	2024-09-02	Mid-Flood	Cloudy	IS(Mf)6	06:10:01	2.0	Bottom	3	2	29.76	7.89	28.61	71.1	5.3	3.2	5.0
HKLR	HY/2011/03	2024-09-02	Mid-Flood	Cloudy	IS7	05:58:58	1.0	Surface	1	1	29.85	7.87	28.27	71.1	5.3	3.2	5.8
HKLR	HY/2011/03	2024-09-02	Mid-Flood	Cloudy	IS7	05:59:21	1.0	Surface	1	2	29.58	7.87	28.26	70.9	5.3	3.2	4.7
HKLR	HY/2011/03	2024-09-02	Mid-Flood	Cloudy	IS7	05:58:37	2	Bottom	3	1	29.57	7.86	28.59	71.1	5.3	3.2	5.3
HKLR	HY/2011/03	2024-09-02	Mid-Flood	Cloudy	IS7	05:59:10	2	Bottom	3	2	29.58	7.86	28.54	70.8	5.2	3.2	5.8
HKLR	HY/2011/03	2024-09-02	Mid-Flood	Cloudy	IS8(N)	05:26:50	1	Surface	1	1	29.87	7.84	28.28	71.1	5.3	3.2	4.0
HKLR	HY/2011/03	2024-09-02	Mid-Flood	Cloudy	IS8(N)	05:27:08	1	Surface	1	2	29.86	7.84	28.23	71.1	5.3	3.2	3.5
HKLR	HY/2011/03	2024-09-02	Mid-Flood	Cloudy	IS8(N)	05:26:33	3.0	Bottom	3	1	29.74	7.83	28.57	70.7	5.3	3.2	4.0
HKLR	HY/2011/03	2024-09-02	Mid-Flood	Cloudy	IS8(N)	05:26:57	3.0	Bottom	3	2	29.79	7.83	28.58	71.0	5.3	3.3	3.4
HKLR	HY/2011/03	2024-09-02	Mid-Flood	Cloudy	IS(Mf)9	05:49:03	1.0	Surface	1	1	29.81	7.88	28.30	71.6	5.3	3.3	3.8
HKLR	HY/2011/03	2024-09-02	Mid-Flood	Cloudy	IS(Mf)9	05:49:23	1.0	Surface	1	2	29.56	7.88	28.27	71.4	5.3	3.3	3.1
HKLR	HY/2011/03	2024-09-02	Mid-Flood	Cloudy	IS(Mf)9	05:48:34	2.6	Bottom	3	1	29.73	7.87	28.58	71.5	5.3	3.3	3.4
HKLR	HY/2011/03	2024-09-02	Mid-Flood	Cloudy	IS(Mf)9	05:49:12	2.6	Bottom	3	2	29.72	7.88	28.53	71.2	5.3	3.4	3.5
HKLR	HY/2011/03	2024-09-02	Mid-Flood	Cloudy	IS10(N)	05:27:12	1.0	Surface	1	1	29.58	7.88	28.81	70.6	5.2	3.2	4.5
HKLR	HY/2011/03	2024-09-02	Mid-Flood	Cloudy	IS10(N)	05:27:48	1.0	Surface	1	2	29.45	7.88	28.81	70.6	5.2	3.2	5.2
HKLR HKLR	HY/2011/03	2024-09-02	Mid-Flood Mid-Flood	Cloudy	IS10(N)	05:27:02	4.9 4.9	Middle Middle	2	2	29.21 29.21	7.87 7.87	28.73 28.81	70.2 69.8	5.2 5.2	3.4 3.4	4.3
HKLR	HY/2011/03 HY/2011/03	2024-09-02	Mid-Flood	Cloudy Cloudy	IS10(N) IS10(N)	05:27:34	8.8	Bottom	3	1	29.21	7.87	28.81	70.1	5.2	3.4	4.1
HKLR	HY/2011/03 HY/2011/03	2024-09-02	Mid-Flood		IS10(N)	05:26:49	8.8	Bottom	3	2	29.25	7.87	28.28	69.7	5.2	3.4	4.6
HKLR	HY/2011/03 HY/2011/03	2024-09-02	Mid-Flood	Cloudy Cloudy	SR3(N)	06:29:30	1.0	Surface	1	1	29.57	7.88	28.30	74.0	5.5	3.4	3.2
HKLR	HY/2011/03	2024-09-02	Mid-Flood	Cloudy	SR3(N)	06:29:53	1.0	Surface	1	2	29.60	7.88	28.30	72.8	5.4	3.5	4.2
HKLR	HY/2011/03	2024-09-02	Mid-Flood	Cloudy	SR3(N)	06:29:03	2.2	Bottom	3	1	29.59	7.87	28.56	73.0	5.4	3.4	3.4
HKLR	HY/2011/03	2024-09-02	Mid-Flood	Cloudy	SR3(N)	06:29:43	2.2	Bottom	3	2	29.79	7.88	28.47	72.8	5.4	3.4	2.1
HKLR	HY/2011/03	2024-09-02	Mid-Flood	Cloudy	SR4(N3)	05:37:34	1.0	Surface	1	1	29.85	7.89	28.25	71.6	5.3	3.4	3.5
HKLR	HY/2011/03	2024-09-02	Mid-Flood	Cloudy	SR4(N3)	05:37:58	1.0	Surface	1	2	29.76	7.89	28.26	71.4	5.3	3.4	2.8
HKLR	HY/2011/03	2024-09-02	Mid-Flood	Cloudy	SR4(N3)	05:37:19	2.8	Bottom	3	1	29.79	7.88	28.45	71.5	5.3	3.4	3.0
HKLR	HY/2011/03	2024-09-02	Mid-Flood	Cloudy	SR4(N3)	05:37:44	2.8	Bottom	3	2	29.69	7.88	28.51	71.2	5.3	3.5	3.8
HKLR	HY/2011/03	2024-09-02	Mid-Flood	Cloudy	SR5(N)	05:38:33	1.0	Surface	1	1	29.46	7.89	28.80	71.0	5.3	3.5	2.7
HKLR	HY/2011/03	2024-09-02	Mid-Flood	Cloudy	SR5(N)	05:39:08	1.0	Surface	1	2	29.48	7.89	28.81	71.2	5.3	3.4	3.2
HKLR	HY/2011/03	2024-09-02	Mid-Flood	Cloudy	SR5(N)	05:38:22	4.6	Middle	2	1	29.23	7.89	28.72	70.7	5.2	3.6	2.8
HKLR	HY/2011/03	2024-09-02	Mid-Flood	Cloudy	SR5(N)	05:38:57	4.6	Middle	2	2	29.23	7.89	28.75	70.8	5.3	3.5	3.6
HKLR	HY/2011/03	2024-09-02	Mid-Flood	Cloudy	SR5(N)	05:38:12	8.2	Bottom	3	1	29.22	7.89	28.33	70.3	5.2	3.6	3.3
HKLR	HY/2011/03	2024-09-02	Mid-Flood	Cloudy	SR5(N)	05:38:47	8.2	Bottom	3	2	29.22	7.88	28.29	70.6	5.2	3.5	3.7
HKLR	HY/2011/03	2024-09-02	Mid-Flood	Cloudy	SR10A(N)	04:41:16	1.0	Surface	1	1	29.53	7.90	28.80	70.4	5.2	3.2	3.8
HKLR	HY/2011/03	2024-09-02	Mid-Flood	Cloudy	SR10A(N)	04:41:53	1.0	Surface	1	2	29.50	7.90	28.81	70.5	5.2	3.3	4.6
HKLR	HY/2011/03	2024-09-02	Mid-Flood	Cloudy	SR10A(N)	04:41:04	5.9	Middle	2	1	29.25	7.89	28.75	70.1	5.2	3.3	4.0
HKLR	HY/2011/03	2024-09-02	Mid-Flood	Cloudy	SR10A(N)	04:41:44	5.9	Middle	2	2	29.25	7.89	28.78	69.7	5.2	3.4	3.9
HKLR	HY/2011/03	2024-09-02	Mid-Flood	Cloudy	SR10A(N)	04:40:53	10.8	Bottom	3	1	29.31	7.90	28.38	69.7	5.2	3.3	4.0
HKLR	HY/2011/03	2024-09-02	Mid-Flood	Cloudy	SR10A(N)	04:41:28	10.8	Bottom	3	2	29.32	7.90	28.33	69.1	5.1	3.3	4.4
HKLR	HY/2011/03 HY/2011/03	2024-09-02 2024-09-02	Mid-Flood Mid-Flood	Cloudy	SR10B(N2) SR10B(N2)	04:32:01 04:32:41	1.0 1.0	Surface Surface	1	2	29.56 29.53	7.87 7.86	28.69 28.67	71.3 70.1	5.3 5.2	3.3	2.3 3.2
HKLR	HY/2011/03 HY/2011/03	2024-09-02	Mid-Flood	Cloudy	SR10B(N2) SR10B(N2)	04:32:41	3.8	Middle	2	1	29.53	7.86	28.67	70.1	5.2	3.2	2.3
HKLR	HY/2011/03 HY/2011/03	2024-09-02	Mid-Flood	Cloudy	SR10B(N2) SR10B(N2)	04:31:49	3.8	Middle	2	2	29.29	7.86	28.69	70.2	5.2	3.2	3.4
HKLR	HY/2011/03 HY/2011/03	2024-09-02	Mid-Flood	Cloudy	SR10B(N2)	04:32:31	6.6	Bottom	3	1	29.28	7.86	28.89	69.8	5.2	3.2	3.4
HKLR	HY/2011/03	2024-09-02	Mid-Flood	Cloudy	SR10B(N2)	04:31:28	6.6	Bottom	3	2	29.28	7.86	28.32	69.6	5.2	3.2	3.2
HKLR	HY/2011/03	2024-09-02	Mid-Flood	Cloudy	CS2(A)	06:41:44	1.0	Surface	1	1	29.56	7.88	28.79	70.1	5.2	3.2	3.2
HKLR	HY/2011/03	2024-09-02	Mid-Flood	Cloudy	CS2(A)	06:42:21	1.0	Surface	1	2	29.57	7.88	28.79	69.7	5.2	3.2	2.2
HKLR	HY/2011/03	2024-09-02	Mid-Flood	Cloudy	CS2(A)	06:41:35	3.1	Middle	2	1	29.30	7.87	28.72	70.0	5.2	3.2	3.0
HKLR	HY/2011/03	2024-09-02	Mid-Flood	Cloudy	CS2(A)	06:42:09	3.1	Middle	2	2	29.31	7.88	28.70	69.6	5.2	3.2	3.3
HKLR	HY/2011/03	2024-09-02	Mid-Flood	Cloudy	CS2(A)	06:41:20	5.2	Bottom	3	1	29.35	7.87	28.27	69.3	5.1	3.3	3.6
HKLR	HY/2011/03	2024-09-02	Mid-Flood	Cloudy	CS2(A)	06:42:02	5.2	Bottom	3	2	29.37	7.88	28.25	69.2	5.1	3.4	2.9
HKLR	HY/2011/03	2024-09-02	Mid-Flood	Cloudy	CS(Mf)5	04:50:28	1.0	Surface	1	1	29.85	7.88	28.22	73.7	5.5	3.5	4.2
HKLR	HY/2011/03	2024-09-02	Mid-Flood	Cloudy	CS(Mf)5	04:51:15	1.0	Surface	1	2	29.84	7.91	28.27	71.9	5.3	3.5	3.7
HKLR	HY/2011/03	2024-09-02	Mid-Flood	Cloudy	CS(Mf)5	04:50:12	6.0	Middle	2	1	29.84	7.86	28.92	71.8	5.3	3.6	4.1
HKLR	HY/2011/03	2024-09-02	Mid-Flood	Cloudy	CS(Mf)5	04:50:56	6.0	Middle	2	2	29.76	7.89	28.89	70.5	5.2	3.5	4.0
HKLR	HY/2011/03	2024-09-02	Mid-Flood	Cloudy	CS(Mf)5	04:49:25	11.0	Bottom	3	1	29.74	7.85	28.94	71.8	5.3	3.6	3.0
HKLR	HY/2011/03	2024-09-02	Mid-Flood	Cloudy	CS(Mf)5	04:50:45	11.0	Bottom	3	2	29.72	7.88	28.88	70.1	5.2	3.5	4.1
HKLR	HY/2011/03	2024-09-04	Mid-Ebb	Sunny	IS5	12:52:10	1.0	Surface	1	1	29.74	7.86	28.00	70.0	5.2	3.2	5.6
HKLR	HY/2011/03	2024-09-04	Mid-Ebb	Sunny	IS5	12:52:51	1.0	Surface	1	2	29.74	7.86	27.96	69.4	5.1	3.2	6.8
HKLR	HY/2011/03	2024-09-04	Mid-Ebb	Sunny	IS5	12:52:00	4.2	Middle	2	1	29.71	7.85	28.51	69.7	5.1	3.4	4.6
HKLR	HY/2011/03	2024-09-04	Mid-Ebb	Sunny	IS5	12:52:37	4.2	Middle	2	2	29.70	7.85	28.46	68.7	5.1	3.3	6.1
HKLR	HY/2011/03	2024-09-04	Mid-Ebb	Sunny	IS5	12:51:52	7.4	Bottom	3	1	29.67	7.85	28.50	69.7	5.1	3.4	5.3
HKLR	HY/2011/03	2024-09-04	Mid-Ebb	Sunny	IS5	12:52:22	7.4	Bottom	3	2	29.47	7.85	28.48	68.6	5.1	3.3	5.6

Project	Works	Data (vavav mm dd)	Tide	Weather Condition	Station	Time	Depth, m	Level	Level Code	Replicate	Temperature, °C	На	Salinity, ppt	DO, %	DO, mg/L	Turbidity, NTU	SS, mg/L
HKI R	HY/2011/03	Date (yyyy-mm-dd) 2024-09-04	Mid-Ebb	Sunny	IS(Mf)6	13:02:05	1.0	Surface		Keplicate 1	29.69	7.86	27.95	70.9	5.2	3.2	6.5
HKLR	HY/2011/03	2024-09-04	Mid-Ebb	Sunny	IS(Mf)6	13:02:23	1.0	Surface	1	2	29.67	7.86	28.00	70.8	5.2	3.2	6.4
HKLR	HY/2011/03	2024-09-04	Mid-Ebb	Sunny	IS(Mf)6	13:02:23	2.0	Bottom	3	1	29.67	7.85	28.07	70.7	5.2	3.2	4.6
HKLR	HY/2011/03	2024-09-04	Mid-Ebb	Sunny	IS(Mf)6	13:02:17	2.0	Bottom	3	2	29.64	7.86	28.16	70.7	5.2	3.2	5.6
HKLR	HY/2011/03 HY/2011/03	2024-09-04	Mid-Ebb	Sunny	IS7	13:12:44	1.0	Surface	1	1	29.69	7.86	27.99	70.7	5.2	3.4	5.8
HKLR	HY/2011/03 HY/2011/03	2024-09-04	Mid-Ebb	Sunny	IS7	13:12:44	1.0	Surface	1	2	29.09	7.86	27.99	70.9	5.3	3.3	5.0
HKLR		2024-09-04	Mid-Ebb		IS7		2.0			1	29.62	7.86	28.14			3.4	5.0
HKLR	HY/2011/03 HY/2011/03	2024-09-04	Mid-Ebb	Sunny Sunny	IS7	13:12:29 13:12:51	2.0	Bottom	3	2	29.65	7.86	28.18	71.1 71.0	5.3 5.3	3.2	5.3
HKLR									1	1							5.6
HKLR	HY/2011/03 HY/2011/03	2024-09-04 2024-09-04	Mid-Ebb Mid-Fbb	Sunny	IS8(N) IS8(N)	13:44:39 13:45:05	1.0	Surface Surface	1	2	29.63 29.70	7.86 7.87	28.07 28.03	69.3 69.7	5.1 5.1	3.1 3.2	5.6
HKLR	HY/2011/03 HY/2011/03	2024-09-04	Mid-Ebb		IS8(N)	13:45:05	2.9		3	1	29.70	7.85	28.03	69.7	5.1	3.1	5.1
HKLR				Sunny	IS8(N)	13:44:51	2.9	Bottom	3	2	29.53	7.86	28.30	69.4	5.1	3.2	4.2
HKLR	HY/2011/03 HY/2011/03	2024-09-04 2024-09-04	Mid-Ebb Mid-Ebb	Sunny Sunny	IS(Mf)9	13:22:24	1.0	Bottom Surface	1	1	29.62	7.86	28.11	70.9	5.2	3.1	5.8
HKLR	HY/2011/03 HY/2011/03	2024-09-04	Mid-Ebb	Sunny	IS(Mf)9	13:22:45	1.0	Surface	1	2	29.62	7.86	28.10	70.9	5.2	3.2	5.0
HKLR	HY/2011/03 HY/2011/03	2024-09-04	Mid-Ebb		IS(Mf)9	13:22:45	2.6	Bottom	3	1	29.62	7.85	28.37	70.7	5.2	3.1	6.5
HKLR	HY/2011/03 HY/2011/03	2024-09-04	Mid-Ebb	Sunny	IS(Mf)9	13:22:30			3	2	29.52	7.85	28.31	70.7		3.1	6.6
HKLR	HY/2011/03 HY/2011/03	2024-09-04	Mid-Ebb	Sunny Sunny	IS10(N)	13:19:05	2.6 1.0	Bottom Surface	1	1	29.40	7.83	28.69	72.6	5.2 5.4	3.5	6.0
HKLR	HY/2011/03 HY/2011/03	2024-09-04	Mid-Ebb	Sunny	IS10(N)	13:19:51	1.0	Surface	1	2	29.43	7.94	28.69	72.4	5.4	3.5	6.0
HKLR		2024-09-04	Mid-Ebb	Sunny	IS10(N)	13:19:51	4.9	Middle	2	1	29.43	7.94	28.64	72.4	5.4	3.4	5.7
HKLR	HY/2011/03	2024-09-04	Mid-Ebb	/	IS10(N)	13:18:53	4.9	Middle	2	2	29.17	7.93	28.63	72.6	5.4	3.4	6.0
HKLR	HY/2011/03	2024-09-04		Sunny	IS10(N)		8.8		3	1		7.93	28.12	72.0	5.4	3.4	5.7
HKLR	HY/2011/03 HY/2011/03	2024-09-04	Mid-Ebb Mid-Ebb	Sunny Sunny	IS10(N)	13:18:41 13:19:28	8.8	Bottom	3	2	29.19 29.21	7.93	28.00	71.8	5.4	3.6	5.1
HKLR		2024-09-04	Mid-Ebb	'		13:19:28	1.0		1	1	29.21	7.93	27.93	71.8	5.4	3.5	6.4
HKLR	HY/2011/03	2024-09-04	Mid-Ebb	Sunny	SR3(N) SR3(N)	12:41:44	1.0	Surface Surface	_	2	29.46	7.84	27.93	71.4	5.3	3.2	5.6
HKLR	HY/2011/03		Mid-Ebb Mid-Fbb	Sunny					1		29.49						
	HY/2011/03	2024-09-04		Sunny	SR3(N)	12:41:35	2.0	Bottom	3	1		7.83 7.84	28.19	71.0	5.2	3.2	6.3
HKLR HKLR	HY/2011/03 HY/2011/03	2024-09-04 2024-09-04	Mid-Ebb Mid-Ebb	Sunny	SR3(N) SR4(N3)	12:41:51 13:34:48	2.0 1.0	Bottom Surface	3	1	29.68 29.67	7.85	28.10 27.95	71.2 70.3	5.2	3.3	6.3 5.6
HKLR	HY/2011/03 HY/2011/03	2024-09-04	Mid-Ebb	Sunny Sunny	SR4(N3)	13:34:48	1.0	Surface	1	2	29.67	7.85	27.95	70.3	5.2 5.2	3.3	5.6
HKLR			Mid-Ebb	,	SR4(N3) SR4(N3)				1	1		7.85					
TITLETT	HY/2011/03	2024-09-04	THIS EDD	Sunny		13:34:30	2.8	Bottom	3		29.64		28.18	70.2	5.2	3.3	5.0
HKLR	HY/2011/03	2024-09-04	Mid-Ebb	Sunny	SR4(N3)	13:34:58	2.8	Bottom	3	2	29.61	7.85	28.15	69.9	5.2	3.2	5.3
HKLR	HY/2011/03	2024-09-04	Mid-Ebb	Sunny	SR5(N)	13:08:47	1.0	Surface	1	1	29.53	7.90	28.68	72.3	5.4	3.2	5.0
HKLR	HY/2011/03	2024-09-04	Mid-Ebb	Sunny	SR5(N)	13:09:15	1.0	Surface	1	2	29.54	7.90	28.69	72.3	5.4	3.2	4.5
HKLR	HY/2011/03	2024-09-04	Mid-Ebb	Sunny	SR5(N)	13:08:39	4.6	Middle	2	1	29.27	7.89	28.60	71.9	5.4	3.4	6.1
HKLR	HY/2011/03	2024-09-04	Mid-Ebb	Sunny	SR5(N)	13:09:04	4.6	Middle	2	2	29.28	7.90	28.63	72.0	5.4	3.3	4.1
HKLR	HY/2011/03	2024-09-04	Mid-Ebb	Sunny	SR5(N)	13:08:26	8.2	Bottom	3	1	29.32	7.89	28.21	71.9	5.4	3.4	5.2
HKLR HKLR	HY/2011/03	2024-09-04	Mid-Ebb Mid-Fbb	Sunny	SR5(N) SR10A(N)	13:08:56	8.2 1.0	Bottom	3	1	29.34	7.90	28.17 28.10	71.7 72.2	5.4	3.4 3.5	5.4 5.2
HKLR	HY/2011/03	2024-09-04 2024-09-04	Mid-Ebb	Sunny	0.112-0.1(1.1)	14:25:57 14:26:30	1.0	Surface Surface	1	2	29.51 29.52	7.93 7.94	28.10	71.9	5.4 5.4	3.5	4.9
	HY/2011/03			Sunny	SR10A(N)												
HKLR	HY/2011/03	2024-09-04	Mid-Ebb	Sunny	SR10A(N)	14:25:48	5.8	Middle	2	1	29.25	7.93	28.59	72.1	5.4	3.4	6.7
HKLR	HY/2011/03	2024-09-04	Mid-Ebb	Sunny	SR10A(N)	14:26:19	5.8	Middle	2	2	29.26	7.93	28.61	71.6	5.3	3.5	6.1
HKLR	HY/2011/03	2024-09-04	Mid-Ebb	Sunny	SR10A(N)	14:25:29	10.6	Bottom	3	1	29.33	7.93	28.59	71.7	5.4	3.5	7.3
HKLR	HY/2011/03	2024-09-04 2024-09-04	Mid-Ebb Mid-Ebb	Sunny	SR10A(N) SR10B(N2)	14:26:09 14:36:23	10.6 1.0	Bottom	3	2	29.34 29.58	7.93 7.94	28.65 28.64	71.4 72.2	5.3	3.5	6.0 5.0
	HY/2011/03			Sunny	, ,			Surface	1	1					5.4	3.5	
HKLR	HY/2011/03	2024-09-04	Mid-Ebb	Sunny	SR10B(N2)	14:37:04	1.0	Surface	1	2	29.58	7.94	28.65	71.7	5.4	3.5	5.7
HKLR HKLR	HY/2011/03	2024-09-04	Mid-Ebb Mid-Fbb	Sunny	SR10B(N2) SR10B(N2)	14:36:12	3.8	Middle Middle	2	2	29.33	7.93	28.68	71.9	5.4	3.6	6.2
	HY/2011/03	2024-09-04		Sunny	00_()	14:36:41	3.8				29.29	7.93	28.67	71.4	5.3	3.6	5.1
HKLR HKLR	HY/2011/03	2024-09-04	Mid-Ebb	Sunny	SR10B(N2)	14:36:00	6.6	Bottom	3	2	29.37	7.94	28.20 28.23	71.2	5.3	3.6	6.0 4.3
	HY/2011/03	2024-09-04	Mid-Ebb	Sunny	SR10B(N2)	14:36:33	6.6	Bottom		2	29.36	7.94		71.1	5.3	3.4	
HKLR	HY/2011/03	2024-09-04	Mid-Ebb	Sunny	CS2(A)	12:16:01	1.0	Surface	1	1	29.56	7.90	28.25	72.7	5.4	3.3	4.4
HKLR	HY/2011/03	2024-09-04	Mid-Ebb	Sunny	CS2(A)	12:16:28	1.0	Surface	1	2	29.53	7.90	28.20	72.9	5.4	3.3	5.6
HKLR	HY/2011/03 HY/2011/03	2024-09-04 2024-09-04	Mid-Ebb Mid-Ebb	Sunny	CS2(A) CS2(A)	12:15:51 12:16:18	3.1	Middle Middle	2	2	29.27 29.25	7.89 7.89	28.69 28.69	72.4 72.5	5.4 5.4	3.5 3.5	5.4 4.4
HKLR	HY/2011/03 HY/2011/03	2024-09-04	Mid-Ebb Mid-Ebb	Sunny	CS2(A)	12:16:18	3.1 5.2			1	29.25 29.33	7.89	28.69 28.60	72.5 72.0	5.4	3.5	4.4
				Sunny				Bottom	3				20.00				
HKLR HKLR	HY/2011/03	2024-09-04	Mid-Ebb Mid-Fbb	Sunny	CS2(A)	12:16:10 14:21:35	5.2	Bottom	3	1	29.26	7.89	28.58 27.95	72.3 69.4	5.4	3.6	5.7
HKLR	HY/2011/03	2024-09-04 2024-09-04	Mid-Ebb Mid-Ebb	Sunny	CS(Mf)5 CS(Mf)5	14:21:35	1	Surface Surface	1	2	29.62 29.69	7.85 7.86	27.95 28.08	69.4	5.1	3.2 3.3	6.5 5.4
HKLR	HY/2011/03 HY/2011/03	2024-09-04	Mid-Ebb		CS(Mf)5	14:22:16	5.9	Middle	2	1	29.69	7.85	28.08 28.55	68.8	5.1 5.1	3.3	5.4
HKLR		2024-09-04	Mid-Ebb	Sunny		14:21:16		Middle	2	2	29.40		28.55 28.56	69.1			
	HY/2011/03			Sunny	CS(Mf)5		5.9					7.85			5.1	3.3	5.6
HKLR	HY/2011/03	2024-09-04	Mid-Ebb	Sunny	CS(Mf)5	14:21:01	10.8	Bottom	3	2	29.42	7.85	28.49 28.54	68.4	5.1	3.4	7.7
HKLR	HY/2011/03 HY/2011/03	2024-09-04 2024-09-04	Mid-Ebb Mid-Flood	Sunny	CS(Mf)5	14:21:47 07:09:48	10.8	Bottom Surface	3	1	29.44 29.75	7.85 7.83	28.54 27.99	68.8 69.6	5.1 5.1	3.5 3.5	6.0 4.5
HKLR			Mid-Flood Mid-Flood	Cloudy					1			7.83					
THE	HY/2011/03	2024-09-04	11110 1 1000	Cloudy	IS5	07:10:34	1	Surface	1	2	29.67		27.85	71.2	5.3	3.4	4.6
HKLR	HY/2011/03	2024-09-04	Mid-Flood	Cloudy	IS5	07:09:30	4.2	Middle	2	1	29.47	7.83	28.45	69.4	5.1	3.4	5.0
HKLR	HY/2011/03	2024-09-04	Mid-Flood	Cloudy	IS5	07:10:12	4.2	Middle	2	2	29.47	7.83	28.44	70.7	5.2	3.4	5.0
HKLR	HY/2011/03	2024-09-04	Mid-Flood	Cloudy	IS5	07:09:25	7.4	Bottom	3	2	29.48 29.49	7.83	28.49 28.49	68.6	5.1	3.4	5.3 4.9
HKLR HKLR	HY/2011/03	2024-09-04	Mid-Flood	Cloudy	IS5	07:10:02	7.4	Bottom	3			7.83		69.4	5.1	3.5	
	HY/2011/03	2024-09-04	Mid-Flood	Cloudy	IS(Mf)6	06:59:26	1.0	Surface	1	2	29.71	7.81	27.91	70.4	5.2	3.4	4.3
HKLR	HY/2011/03	2024-09-04	Mid-Flood	Cloudy	IS(Mf)6	06:59:49	1.0	Surface	1		29.70	7.81	27.86	70.4	5.2	3.2	4.1
HKLR	HY/2011/03	2024-09-04	Mid-Flood	Cloudy	IS(Mf)6	06:59:12	2.0	Bottom	3	1	29.58	7.80	28.20	70.0	5.2	3.4	7.0

Proiect	Works	Data (sasas mm dd)	Tide	Weather Condition	Station	Time	Depth, m	Level	Level Code	Replicate	Temperature, °C	На	Colinity and	DO, %	DO, mg/L	Turbidity, NTU	22 ma/1
HKI R	HY/2011/03	Date (yyyy-mm-dd) 2024-09-04	Mid-Flood	Cloudy	IS(Mf)6	06:59:39	2.0	Bottom	Level_Code 3	Replicate 2	29.63	7.80	Salinity, ppt 28,21	70.3	5.2	3.3	SS, mg/L 5.0
HKLR	HY/2011/03 HY/2011/03	2024-09-04	Mid-Flood	Cloudy	IS(IVIT)6	06:59:39	1.0	Surface	1	1	29.63	7.80	27.88	70.3	5.2	3.3	5.4
HKLR		2024-09-04	Mid-Flood		IS7	06:50:56	1.0		1	2	29.70	7.88	27.88	70.7	5.2	3.1	4.9
HKLR	HY/2011/03		Mid-Flood	Cloudy		06:50:15	2	Surface	3	2			28.20				
HKLR	HY/2011/03 HY/2011/03	2024-09-04 2024-09-04	Mid-Flood	Cloudy	IS7	06:50:15	2	Bottom Bottom	3	2	29.70 29.65	7.87 7.87	28.24	70.6 70.4	5.2 5.2	3.2 3.1	5.2 5.2
HKLR		2024-09-04	Mid-Flood	Cloudy	IS8(N)	06:50:48					29.65	7.86	28.24	70.4	5.2	3.4	5.2
HKLR	HY/2011/03				( /	06:19:28	1	Surface	1	1							
	HY/2011/03	2024-09-04	Mid-Flood	Cloudy	IS8(N)	00.20	1	Surface	1	2	29.60	7.86	27.89	70.7	5.2	3.4	4.5
HKLR	HY/2011/03	2024-09-04	Mid-Flood	Cloudy	IS8(N)	06:19:11	2.8	Bottom	3	1	29.63	7.85	28.08	70.8	5.2	3.4	5.1
HKLR	HY/2011/03	2024-09-04	Mid-Flood	Cloudy	IS8(N)	06:19:35	2.8	Bottom	3	2	29.53	7.85	28.14	70.5	5.2	3.3	5.0
HKLR	HY/2011/03	2024-09-04	Mid-Flood	Cloudy	IS(Mf)9	06:40:41	1.0	Surface	1	2	29.69 29.42	7.85	27.90	70.4	5.2	3.2	4.6 5.7
THE	HY/2011/03	2024-09-04	Mid-Flood	Cloudy	IS(Mf)9	06:41:03	1.0	Surface	-			7.85	27.89	70.2	5.2	3.2	
HKLR	HY/2011/03	2024-09-04	Mid-Flood	Cloudy	IS(Mf)9	06:40:12	2.5	Bottom	3	2	29.41	7.84	28.22	70.4	5.2	3.3	5.2
HKLR	HY/2011/03	2024-09-04	Mid-Flood	Cloudy	IS(Mf)9	06:40:50	2.5	Bottom	3		29.42	7.84	28.17	70.1	5.2	3.3	4.0
HKLR HKLR	HY/2011/03	2024-09-04	Mid-Flood Mid-Flood	Cloudy	IS10(N)	06:31:41	1.0	Surface	1	1	29.38 29.40	7.90 7.89	28.57 28.55	73.0 71.8	5.4	3.3	4.4
HKLR	HY/2011/03	2024-09-04		Cloudy	IS10(N)	00.00.00	1.0	Surface	1	2			28.55 28.59	71.8	5.4	3.4	5.5
	HY/2011/03	2024-09-04	Mid-Flood	Cloudy	IS10(N)	06:31:31	4.9	Middle	2	1	29.15	7.89			5.4	3.3	6.6 4.2
HKLR HKLR	HY/2011/03	2024-09-04 2024-09-04	Mid-Flood	Cloudy	IS10(N)	06:32:03 06:31:18	4.9 8.8	Middle	2	2	29.15 29.14	7.89 7.89	28.57 28.21	71.7 71.5	5.4	3.2	7.4
	HY/2011/03		Mid-Flood	Cloudy	IS10(N)			Bottom	3	2					5.3	3.3	
HKLR	HY/2011/03	2024-09-04	Mid-Flood	Cloudy	IS10(N)	06:31:55	8.8	Bottom	3		29.14	7.89	28.20	71.3	5.3	3.3	6.1
HKLR	HY/2011/03	2024-09-04	Mid-Flood	Cloudy	SR3(N)	07:25:32	1.0	Surface	1	1	29.75	7.84	27.86	73.3	5.4	3.2	6.5
HKLR	HY/2011/03	2024-09-04	Mid-Flood	Cloudy	SR3(N)	07:25:55	1.0	Surface	1	2	29.74	7.84	27.90	72.1	5.3	3.1	6.9
HKLR	HY/2011/03	2024-09-04	Mid-Flood	Cloudy	SR3(N)	07:25:05	2.1	Bottom	3	1	29.72	7.84	28.01	72.3	5.3	3.2	5.2
HKLR	HY/2011/03	2024-09-04	Mid-Flood	Cloudy	SR3(N)	07:25:45	2.1	Bottom	3	2	29.69	7.83	28.18	72.1	5.3	3.2	5.0
HKLR	HY/2011/03	2024-09-04	Mid-Flood	Cloudy	SR4(N3)	06:29:12	1.0	Surface	1	1	29.65	7.86	27.93	70.9	5.2	3.2	5.5
HKLR	HY/2011/03	2024-09-04	Mid-Flood	Cloudy	SR4(N3)	06:29:35	1.0	Surface	1	2	29.40	7.86	27.90	70.7	5.2	3.2	4.9
HKLR	HY/2011/03	2024-09-04	Mid-Flood	Cloudy	SR4(N3)	06:28:57	2.7	Bottom	3	1	29.57	7.85	28.21	70.8	5.2	3.2	5.6
HKLR	HY/2011/03	2024-09-04	Mid-Flood	Cloudy	SR4(N3)	06:29:22	2.7	Bottom	3	2	29.56	7.86	28.16	70.5	5.2	3.1	6.0
HKLR	HY/2011/03	2024-09-04	Mid-Flood	Cloudy	SR5(N)	06:42:12	1.0	Surface	1	1	29.45	7.92	28.67	71.8	5.4	3.2	5.2
HKLR	HY/2011/03	2024-09-04	Mid-Flood	Cloudy	SR5(N)	06:42:47	1.0	Surface	1	2	29.48	7.92	28.67	71.4	5.3	3.3	5.4
HKLR	HY/2011/03	2024-09-04	Mid-Flood	Cloudy	SR5(N)	06:42:01	4.5	Middle	2	1	29.20	7.92	28.60	71.7	5.4	3.5	4.0
HKLR	HY/2011/03	2024-09-04	Mid-Flood	Cloudy	SR5(N)	06:42:36	4.5	Middle	2	2	29.21	7.92	28.58	71.3	5.3	3.5	5.4
HKLR	HY/2011/03	2024-09-04	Mid-Flood	Cloudy	SR5(N)	06:41:51	8.0	Bottom	3	1	29.20	7.92	28.15	71.0	5.3	3.5	5.6
HKLR	HY/2011/03	2024-09-04	Mid-Flood	Cloudy	SR5(N)	06:42:26	8.0	Bottom	3	2	29.24	7.91	28.13	70.9	5.3	3.6	5.5
HKLR	HY/2011/03	2024-09-04	Mid-Flood	Cloudy	SR10A(N)	05:49:35	1.0	Surface	1	1	29.50	7.91	28.69	72.3	5.4	3.4	4.5
HKLR	HY/2011/03	2024-09-04	Mid-Flood	Cloudy	SR10A(N)	05:50:12	1.0	Surface	1	2	29.37	7.91	28.69	72.3	5.4	3.4	5.0
HKLR	HY/2011/03	2024-09-04	Mid-Flood	Cloudy	SR10A(N)	05:49:23	5.9	Middle	2	1	29.13	7.90	28.61	71.9	5.4	3.4	5.2
HKLR	HY/2011/03	2024-09-04	Mid-Flood	Cloudy	SR10A(N)	05:50:03	5.9	Middle	2	2	29.13	7.90	28.69	71.5	5.3	3.4	4.1
HKLR	HY/2011/03	2024-09-04	Mid-Flood	Cloudy	SR10A(N)	05:49:12	10.8	Bottom	3	1	29.17	7.90	28.16	71.8	5.4	3.4	5.4
HKLR	HY/2011/03	2024-09-04	Mid-Flood	Cloudy	SR10A(N)	05:49:47	10.8	Bottom	3	2	29.17	7.90	28.17	71.4	5.3	3.5	4.4
HKLR	HY/2011/03	2024-09-04	Mid-Flood	Cloudy	SR10B(N2)	05:40:20	1.0	Surface	1	1	29.45	7.93	28.68	72.1	5.4	3.6	5.1
HKLR	HY/2011/03	2024-09-04	Mid-Flood	Cloudy	SR10B(N2)	05:41:00	1.0	Surface	1	2	29.42	7.93	28.69	72.2	5.4	3.4	4.9
HKLR	HY/2011/03	2024-09-04	Mid-Flood	Cloudy	SR10B(N2)	05:40:08	3.9	Middle	2	1	29.17	7.92	28.63	71.8	5.4	3.5	5.9
HKLR	HY/2011/03	2024-09-04	Mid-Flood	Cloudy	SR10B(N2)	05:40:50	3.9	Middle	2	2	29.17	7.92	28.66	71.4	5.3	3.5	4.9
HKLR	HY/2011/03	2024-09-04	Mid-Flood	Cloudy	SR10B(N2)	05:39:47	6.8	Bottom	3	1	29.23	7.93	28.26	71.4	5.3	3.5	5.5
HKLR	HY/2011/03	2024-09-04	Mid-Flood	Cloudy	SR10B(N2)	05:40:33	6.8	Bottom	3	2	29.24	7.93	28.21	70.8	5.3	3.4	4.5
HKLR	HY/2011/03	2024-09-04	Mid-Flood	Cloudy	CS2(A)	07:39:11	1.0	Surface	1	1	29.51	7.90	28.13	72.3	5.4	3.4	4.8
HKLR	HY/2011/03	2024-09-04	Mid-Flood	Cloudy	CS2(A)	07:39:48	1.0	Surface	1	2	29.46	7.90	28.14	71.8	5.4	3.4	5.0
HKLR	HY/2011/03	2024-09-04	Mid-Flood	Cloudy	CS2(A)	07:39:02	3.0	Middle	2	1	29.28	7.89	28.58	71.9	5.4	3.5	4.2
HKLR	HY/2011/03	2024-09-04	Mid-Flood	Cloudy	CS2(A)	07:39:36	3.0	Middle	2	2	29.26	7.89	28.64	70.6	5.3	3.5	4.3
HKLR	HY/2011/03	2024-09-04	Mid-Flood	Cloudy	CS2(A)	07:38:47	5.0	Bottom	3	1	29.30	7.90	28.55	71.5	5.3	3.4	4.5
HKLR	HY/2011/03	2024-09-04	Mid-Flood	Cloudy	CS2(A)	07:39:29	5.0	Bottom	3	2	29.29	7.90	28.56	70.6	5.3	3.6	5.1
HKLR	HY/2011/03	2024-09-04	Mid-Flood	Cloudy	CS(Mf)5	05:40:46	1.0	Surface	1	1	29.68	7.85	27.90	71.2	5.3	3.1	5.2
HKLR	HY/2011/03	2024-09-04	Mid-Flood	Cloudy	CS(Mf)5	05:41:33	1.0	Surface	1	2	29.69	7.88	27.85	73.0	5.4	3.2	3.9
HKLR	HY/2011/03	2024-09-04	Mid-Flood	Cloudy	CS(Mf)5	05:40:30	6.0	Middle	2	1	29.60	7.83	28.52	69.8	5.2	3.1	4.4
HKLR	HY/2011/03	2024-09-04	Mid-Flood	Cloudy	CS(Mf)5	05:41:16	6.0	Middle	2	2	29.68	7.86	28.55	71.1	5.3	3.1	5.4
HKLR	HY/2011/03	2024-09-04	Mid-Flood	Cloudy	CS(Mf)5	05:39:43	11.0	Bottom	3	1	29.56	7.82	28.51	69.4	5.1	3.1	5.8
HKLR	HY/2011/03	2024-09-04	Mid-Flood	Cloudy	CS(Mf)5	05:41:03	11.0	Bottom	3	2	29.58	7.85	28.57	71.1	5.3	3.2	4.4
HKLR	HY/2011/03	2024-09-09	Mid-Ebb	Sunny	IS5	15:05:14	1.0	Surface	1	1	29.60	7.91	28.45	76.1	5.7	3.3	2.3
HKLR	HY/2011/03	2024-09-09	Mid-Ebb	Sunny	IS5	15:05:55	1.0	Surface	1	2	29.60	7.91	28.49	76.7	5.8	3.3	2.7
HKLR	HY/2011/03	2024-09-09	Mid-Ebb	Sunny	IS5	15:05:04	4.1	Middle	2	1	29.56	7.90	28.95	75.4	5.7	3.4	3.3
HKLR	HY/2011/03	2024-09-09	Mid-Ebb	Sunny	IS5	15:05:41	4.1	Middle	2	2	29.57	7.90	29.00	76.4	5.7	3.5	3.5
HKLR	HY/2011/03	2024-09-09	Mid-Ebb	Sunny	IS5	15:04:56	7.2	Bottom	3	1	29.33	7.90	28.97	75.3	5.7	3.4	3.7
HKLR	HY/2011/03	2024-09-09	Mid-Ebb	Sunny	IS5	15:05:26	7.2	Bottom	3	2	29.53	7.90	28.99	76.4	5.7	3.5	4.0
HKLR	HY/2011/03	2024-09-09	Mid-Ebb	Sunny	IS(Mf)6	15:15:09	1.0	Surface	1	1	29.55	7.90	28.48	77.6	5.8	3.5	2.2
HKLR	HY/2011/03	2024-09-09	Mid-Ebb	Sunny	IS(Mf)6	15:15:27	1.0	Surface	1	2	29.56	7.90	28.48	77.8	5.9	3.4	2.5
HKLR	HY/2011/03	2024-09-09	Mid-Ebb	Sunny	IS(Mf)6	15:14:57	2.2	Bottom	3	1	29.48	7.90	28.63	77.8	5.9	3.5	2.7
HKLR	HY/2011/03	2024-09-09	Mid-Ebb	Sunny	IS(Mf)6	15:15:21	2.2	Bottom	3	2	29.51	7.90	28.67	77.7	5.9	3.3	2.8
HKLR	HY/2011/03	2024-09-09	Mid-Ebb	Sunny	IS7	15:23:56	1.0	Surface	1	1	29.48	7.90	28.60	77.6	5.8	3.2	4.2
HKLR	HY/2011/03	2024-09-09	Mid-Ebb	Sunny	IS7	15:24:12	1.0	Surface	1	2	29.48	7.90	28.59	77.4	5.8	3.3	4.0

Droject	Works	Data (sans mm dd)	Tide	Weather Condition	Station	Time	Depth, m	Level	Level Code	Replicate	Temperature, °C	На	Colinity and	DO, %	DO, mg/L	Turbidity, NTU	22 ma/1
Project HKLR		Date (yyyy-mm-dd) 2024-09-09	Mid-Ebb	Sunny	IS7	15:23:41	2.0	Bottom	Level_Code 3	Replicate 1	29.34	7.89	Salinity, ppt 28.86	77.4	5.8	3.2	SS, mg/L 3.5
HKLR	HY/2011/03 HY/2011/03	2024-09-09	Mid-Ebb	Sunny	IS7	15:24:03	2.0	Bottom	3	2	29.38	7.89	28.80	77.3	5.8	3.2	3.3
HKLR					IS8(N)		1.0		1	1		7.89	28.80	77.6	5.8	3.3	4.6
HKLR	HY/2011/03	2024-09-09	Mid-Ebb Mid-Fbb	Sunny		15:56:22 15:56:48		Surface	1	2	29.55		28.49				
HKLR	HY/2011/03 HY/2011/03	2024-09-09 2024-09-09	Mid-Ebb	Sunny Sunny	IS8(N) IS8(N)	15:56:48	1.0 3.0	Surface Bottom	3	1	29.53 29.53	7.90 7.89	28.49	77.5 77.4	5.8 5.8	3.3 3.3	4.5 3.8
HKLR		2024-09-09	Mid-Ebb		158(N)	15:56:05	3.0				29.53	7.89	28.56	77.4	5.8	3.3	4.2
HKLR	HY/2011/03		Mid-Ebb	Sunny	100(11)			Bottom	3	2		7.89	28.65	77.0			4.2
	HY/2011/03	2024-09-09		Sunny	IS(Mf)9	15:35:08	1.0	Surface	1	1	29.53		28.43		5.8	3.6	4.9
HKLR HKLR	HY/2011/03	2024-09-09	Mid-Ebb	Sunny	IS(Mf)9	15:35:29 15:34:54	1.0	Surface	3	1	29.52	7.89		77.3	5.8	3.5	4.4
HKLR	HY/2011/03 HY/2011/03	2024-09-09 2024-09-09	Mid-Ebb Mid-Fbb	Sunny	IS(Mf)9 IS(Mf)9	15:34:54	2.4	Bottom	3	2	29.50 29.47	7.89 7.89	28.67 28.64	76.9 76.6	5.8 5.8	3.6 3.5	3.8
HKLR	HY/2011/03 HY/2011/03	2024-09-09	Mid-Ebb	Sunny	IS10(N)	15:35:14	1.0	Surface	1	1	29.47	7.89	28.64	76.5	5.8	3.5	4.0
HKLR	HY/2011/03 HY/2011/03	2024-09-09	Mid-Ebb	Sunny	IS10(N)	15:59:59	1.0	Surface	1	2	29.47	7.99	27.95	76.2	5.9	3.2	3.6
HKLR	HY/2011/03	2024-09-09	Mid-Ebb	Sunny	IS10(N)	15:59:01	4.7	Middle	2	1	29.20	7.98	28.40	76.4	5.9	3.1	4.7
HKLR	HY/2011/03	2024-09-09	Mid-Ebb	Sunny	IS10(N)	15:59:44	4.7	Middle	2	2	29.21	7.98	28.42	75.9	5.8	3.1	4.4
HKLR	HY/2011/03	2024-09-09	Mid-Ebb	Sunny	IS10(N)	15:58:49	8.4	Bottom	3	1	29.28	7.98	28.40	76.0	5.9	3.1	5.4
HKLR	HY/2011/03	2024-09-09	Mid-Ebb	Sunny	IS10(N)	15:59:36	8.4	Bottom	3	2	29.29	7.98	28.46	75.7	5.8	3.3	5.0
HKLR	HY/2011/03	2024-09-09	Mid-Ebb	Sunny	SR3(N)	14:53:26	1.0	Surface	1	1	29.64	7.89	28.35	80.0	6.0	3.3	4.4
HKLR	HY/2011/03	2024-09-09	Mid-Ebb	Sunny	SR3(N)	14:53:49	1.0	Surface	1	2	29.63	7.89	28.39	78.8	5.9	3.2	4.2
HKLR	HY/2011/03	2024-09-09	Mid-Ebb	Sunny	SR3(N)	14:53:17	2.0	Bottom	3	1	29.61	7.89	28.50	79.0	5.9	3.3	5.1
HKLR	HY/2011/03	2024-09-09	Mid-Ebb	Sunny	SR3(N)	14:53:33	2.0	Bottom	3	2	29.58	7.88	28.67	78.8	5.9	3.3	4.8
HKLR	HY/2011/03	2024-09-09	Mid-Ebb	Sunny	SR4(N3)	15:48:32	1.0	Surface	1	1	29.49	7.90	28.56	76.0	5.7	3.4	4.5
HKLR	HY/2011/03	2024-09-09	Mid-Ebb	Sunny	SR4(N3)	15:49:01	1.0	Surface	1	2	29.56	7.91	28.52	76.4	5.7	3.5	4.0
HKLR	HY/2011/03	2024-09-09	Mid-Fbb	Sunny	SR4(N3)	15:48:14	2.6	Bottom	3	1	29.38	7.89	28.80	75.7	5.7	3.4	4.9
HKLR	HY/2011/03	2024-09-09	Mid-Fbb	Sunny	SR4(N3)	15:48:42	2.6	Bottom	3	2	29.39	7.90	28.79	76.1	5.7	3.5	4.7
HKLR	HY/2011/03	2024-09-09	Mid-Fbb	Sunny	SR5(N)	15:51:45	1.0	Surface	1	1	29.46	7.97	28.50	76.9	5.9	2.9	3.8
HKLR	HY/2011/03	2024-09-09	Mid-Ebb	Sunny	SR5(N)	15:52:13	1.0	Surface	1	2	29.41	7.97	28.50	76.7	5.9	2.9	4.0
HKLR	HY/2011/03	2024-09-09	Mid-Ebb	Sunny	SR5(N)	15:51:37	4.5	Middle	2	1	29.23	7.97	28.45	76.9	5.9	3.1	4.4
HKLR	HY/2011/03	2024-09-09	Mid-Fbb	Sunny	SR5(N)	15:52:02	4.5	Middle	2	2	29.21	7.97	28.44	76.5	5.9	3.0	4.2
HKLR	HY/2011/03	2024-09-09	Mid-Fhh	Sunny	SR5(N)	15:51:24	8.0	Bottom	3	1	29.25	7.97	27.93	76.3	5.9	3.1	4.8
HKLR	HY/2011/03	2024-09-09	Mid-Ebb	Sunny	SR5(N)	15:51:54	8.0	Bottom	3	2	29.24	7.96	27.81	76.1	5.9	3.1	4.5
HKLR	HY/2011/03	2024-09-09	Mid-Ebb	Sunny	SR10A(N)	16:46:25	1.0	Surface	1	1	29.53	7.99	28.45	76.5	5.9	3.2	3.4
HKLR	HY/2011/03	2024-09-09	Mid-Ebb	Sunny	SR10A(N)	16:46:58	1.0	Surface	1	2	29.53	7.99	28.46	76.0	5.9	3.2	3.6
HKLR	HY/2011/03	2024-09-09	Mid-Ebb	Sunny	SR10A(N)	16:46:16	5.9	Middle	2	1	29.28	7.98	28.49	76.2	5.9	3.1	4.0
HKLR	HY/2011/03	2024-09-09	Mid-Ebb	Sunny	SR10A(N)	16:46:47	5.9	Middle	2	2	29.24	7.98	28.48	75.7	5.8	3.2	4.5
HKLR	HY/2011/03	2024-09-09	Mid-Ebb	Sunny	SR10A(N)	16:45:57	10.8	Bottom	3	1	29.32	7.99	28.01	75.5	5.8	3.2	4.8
HKLR	HY/2011/03	2024-09-09	Mid-Ebb	Sunny	SR10A(N)	16:46:37	10.8	Bottom	3	2	29.31	7.99	28.04	75.4	5.8	3.2	4.5
HKLR	HY/2011/03	2024-09-09	Mid-Ebb	Sunny	SR10B(N2)	16:57:46	1.0	Surface	1	1	29.35	7.99	28.06	77.0	5.9	3.2	3.6
HKLR	HY/2011/03	2024-09-09	Mid-Ebb	Sunny	SR10B(N2)	16:58:27	1.0	Surface	1	2	29.38	7.99	28.01	77.2	5.9	3.2	3.9
HKLR	HY/2011/03	2024-09-09	Mid-Ebb	Sunny	SR10B(N2)	16:57:35	3.8	Middle	2	1	29.12	7.98	28.50	76.7	5.9	3.3	3.1
HKLR	HY/2011/03	2024-09-09	Mid-Ebb	Sunny	SR10B(N2)	16:58:04	3.8	Middle	2	2	29.12	7.98	28.50	76.8	5.9	3.3	2.9
HKLR	HY/2011/03	2024-09-09	Mid-Ebb	Sunny	SR10B(N2)	16:57:23	6.6	Bottom	3	1	29.14	7.98	28.41	76.3	5.9	3.3	2.6
HKLR	HY/2011/03	2024-09-09	Mid-Ebb	Sunny	SR10B(N2)	16:57:56	6.6	Bottom	3	2	29.16	7.98	28.39	76.6	5.9	3.1	2.4
HKLR	HY/2011/03	2024-09-09	Mid-Ebb	Sunny	CS2(A)	14:58:59	1.0	Surface	1	1	29.48	7.95	28.49	76.1	5.9	3.0	2.7
HKLR	HY/2011/03	2024-09-09	Mid-Ebb	Sunny	CS2(A)	14:59:26	1.0	Surface	1	2	29.49	7.95	28.50	75.7	5.8	3.0	2.5
HKLR	HY/2011/03	2024-09-09	Mid-Ebb	Sunny	CS2(A)	14:58:49	3.1	Middle	2	1	29.22	7.94	28.41	76.0	5.9	3.2	3.4
HKLR	HY/2011/03	2024-09-09	Mid-Ebb	Sunny	CS2(A)	14:59:16	3.1	Middle	2	2	29.23	7.95	28.44	75.6	5.8	3.2	3.1
HKLR	HY/2011/03	2024-09-09	Mid-Ebb	Sunny	CS2(A)	14:58:38	5.2	Bottom	3	1	29.27	7.94	28.02	75.3	5.8	3.2	3.5
HKLR	HY/2011/03	2024-09-09	Mid-Ebb	Sunny	CS2(A)	14:59:08	5.2	Bottom	3	2	29.29	7.95	27.98	75.2	5.8	3.3	3.9
HKLR	HY/2011/03	2024-09-09	Mid-Ebb	Sunny	CS(Mf)5	16:41:18	1.0	Surface	1	1	29.55	7.90	28.57	75.9	5.7	3.6	4.0
HKLR	HY/2011/03	2024-09-09	Mid-Ebb	Sunny	CS(Mf)5	16:41:59	1.0	Surface	1	2	29.48	7.89	28.44	76.1	5.7	3.5	3.8
HKLR	HY/2011/03	2024-09-09	Mid-Ebb	Sunny	CS(Mf)5	16:40:59	5.8	Middle	2	1	29.27	7.89	29.05	75.8	5.7	3.6	4.2
HKLR	HY/2011/03	2024-09-09	Mid-Ebb	Sunny	CS(Mf)5	16:41:45	5.8	Middle	2	2	29.26	7.89	29.04	75.5	5.7	3.7	3.9
HKLR	HY/2011/03	2024-09-09	Mid-Ebb	Sunny	CS(Mf)5	16:40:44	10.6	Bottom	3	1	29.30	7.89	29.03	75.5	5.7	3.8	4.6
HKLR	HY/2011/03	2024-09-09	Mid-Ebb	Sunny	CS(Mf)5	16:41:30	10.6	Bottom	3	2	29.28	7.89	28.98	75.1	5.7	3.7	4.5
HKLR	HY/2011/03	2024-09-09	Mid-Flood	Sunny	IS5	11:17:06	1.0	Surface	1	1	29.56	7.89	28.34	77.9	5.9	3.7	5.5
HKLR	HY/2011/03	2024-09-09	Mid-Flood	Sunny	IS5	11:17:52	1.0	Surface	1	2	29.64	7.88	28.48	76.3	5.7	3.8	5.2
HKLR	HY/2011/03	2024-09-09	Mid-Flood	Sunny	IS5	11:16:48	4.2	Middle	2	1	29.36	7.88	28.93	77.4	5.8	3.7	5.0
HKLR	HY/2011/03	2024-09-09	Mid-Flood	Sunny	IS5	11:17:30	4.2	Middle	2	2	29.36	7.88	28.94	76.1	5.7	3.7	5.0
HKLR	HY/2011/03	2024-09-09	Mid-Flood	Sunny	IS5	11:16:43	7.4	Bottom	3	1	29.38	7.88	28.98	76.1	5.7	3.8	4.4
HKLR	HY/2011/03	2024-09-09	Mid-Flood	Sunny	IS5	11:17:20	7.4	Bottom	3	2	29.37	7.88	28.98	75.3	5.7	3.7	4.6
HKLR	HY/2011/03	2024-09-09	Mid-Flood	Sunny	IS(Mf)6	11:06:44	1.0	Surface	1	1	29.56	7.93	28.37	77.1	5.8	3.6	3.5
HKLR	HY/2011/03	2024-09-09	Mid-Flood	Sunny	IS(Mf)6	11:07:07	1.0	Surface	1	2	29.47	7.93	28.38	76.9	5.8	3.6	3.3
HKLR	HY/2011/03	2024-09-09	Mid-Flood	Sunny	IS(Mf)6	11:06:30	2.0	Bottom	3	1	29.50	7.92	28.57	77.1	5.8	3.6	3.7
HKLR	HY/2011/03	2024-09-09	Mid-Flood	Sunny	IS(Mf)6	11:06:57	2.0	Bottom	3	2	29.40	7.92	28.63	76.8	5.8	3.5	4.0
HKLR	HY/2011/03	2024-09-09	Mid-Flood	Sunny	IS7	10:57:54	1.0	Surface	1	1	29.60	7.86	28.40	77.1	5.8	3.7	4.2
HKLR	HY/2011/03	2024-09-09	Mid-Flood	Sunny	IS7	10:58:15	1.0	Surface	1	2	29.59	7.86	28.35	77.1	5.8	3.5	4.5
HKLR	HY/2011/03	2024-09-09	Mid-Flood	Sunny	IS7	10:57:33	2.0	Bottom	3	1	29.47	7.85	28.69	76.7	5.8	3.7	4.6
HKLR	HY/2011/03	2024-09-09	Mid-Flood	Sunny	IS7	10:58:06	2.0	Bottom	3	2	29.52	7.85	28.70	77.0	5.8	3.6	5.0
HKLR	HY/2011/03	2024-09-09	Mid-Flood	Sunny	IS8(N)	10:24:55	1.0	Surface	1	1	29.52	7.93	28.42	76.5	5.8	3.4	4.4

Proiect	Works	Data (vavav mm dd)	Tide	Weather Condition	Station	Time	Depth, m	Level	Level Code	Replicate	Temperature, °C	На	Salinity, ppt	DO, %	DO, mg/L	Turbidity, NTU	SS, mg/L
HKLR	HY/2011/03	Date (yyyy-mm-dd) 2024-09-09	Mid-Flood	Sunny	IS8(N)	10:25:11	1.0	Surface	1	Replicate 2	29.27	7.93	28.39	77.8	5.9	3.4	4.9
HKLR	HY/2011/03	2024-09-09	Mid-Flood	Sunny	IS8(N)	10:24:38	3.0	Bottom	3	1	29.44	7.92	28.70	76.1	5.7	3.4	5.0
HKLR	HY/2011/03	2024-09-09	Mid-Flood	Sunny	IS8(N)	10:25:02	3.0	Bottom	3	2	29.43	7.93	28.65	77.9	5.9	3.3	5.4
HKLR	HY/2011/03	2024-09-09	Mid-Flood	Sunny	IS(Mf)9	10:47:59	1.0	Surface	1	1	29.57	7.95	28.37	77.4	5.8	3.4	5.2
HKLR	HY/2011/03	2024-09-09	Mid-Flood	Sunny	IS(Mf)9	10:48:21	1.0	Surface	1	2	29.59	7.95	28.48	77.3	5.8	3.4	4.8
HKLR	HY/2011/03	2024-09-09	Mid-Flood	Sunny	IS(Mf)9	10:47:30	2.6	Bottom	3	1	29.57	7.94	28.69	77.3	5.8	3.5	4.5
HKLR	HY/2011/03	2024-09-09	Mid-Flood	Sunny	IS(Mf)9	10:48:08	2.6	Bottom	3	2	29.52	7.94	28.73	77.1	5.8	3.4	4.8
HKLR	HY/2011/03	2024-09-09	Mid-Flood	Sunny	IS10(N)	10:46:29	1.0	Surface	1	1	29.37	7.98	27.94	76.4	5.9	3.1	3.9
HKLR	HY/2011/03	2024-09-09	Mid-Flood	Sunny	IS10(N)	10:47:05	1.0	Surface	1	2	29.40	7.98	27.95	76.5	5.9	3.2	3.6
HKLR	HY/2011/03	2024-09-09	Mid-Flood	Sunny	IS10(N)	10:46:19	4.8	Middle	2	1	29.12	7.97	28.39	76.1	5.9	3.1	4.0
HKLR	HY/2011/03	2024-09-09	Mid-Flood	Sunny	IS10(N)	10:46:51	4.8	Middle	2	2	29.13	7.97	28.45	75.7	5.8	3.0	4.3
HKLR	HY/2011/03	2024-09-09	Mid-Flood	Sunny	IS10(N)	10:46:06	8.6	Bottom	3	1	29.12	7.98	28.36	75.7	5.8	3.1	4.7
HKLR	HY/2011/03	2024-09-09	Mid-Flood	Sunny	IS10(N)	10:46:43	8.6	Bottom	3	2	29.16	7.98	28.37	75.1	5.8	3.1	4.9
HKLR	HY/2011/03	2024-09-09	Mid-Flood	Sunny	SR3(N)	11:28:14	1.0	Surface	1	1	29.32	7.89	28.42	78.1	5.9	3.3	4.6
HKLR	HY/2011/03	2024-09-09	Mid-Flood	Sunny	SR3(N)	11:28:37	1.0	Surface	1	2	29.35	7.89	28.42	77.9	5.8	3.3	5.0
HKLR	HY/2011/03	2024-09-09	Mid-Flood	Sunny	SR3(N)	11:27:47	2.0	Bottom	3	2	29.34 29.54	7.88 7.89	28.68	77.7	5.8 5.8	3.3 3.4	3.5
HKLR	HY/2011/03 HY/2011/03	2024-09-09 2024-09-09	Mid-Flood Mid-Flood	Sunny Sunny	SR3(N) SR4(N3)	11:28:27 10:34:39	2.0 1.0	Bottom Surface	3	1	29.54	7.89	28.59 28.39	77.9 79.7	6.0	3.4	3.5 3.6
HKLR	HY/2011/03 HY/2011/03	2024-09-09	Mid-Flood	Sunny	SR4(N3)	10:34:39	1.0	Surface	1	2	29.36	7.92	28.38	77.4	5.8	3.4	3.4
HKLR	HY/2011/03 HY/2011/03	2024-09-09	Mid-Flood	Sunny	SR4(N3)	10:33:02	2.8	Bottom	3	1	29.29	7.92	28.71	77.8	5.9	3.5	4.6
HKLR	HY/2011/03	2024-09-09	Mid-Flood	Sunny	SR4(N3)	10:34:49	2.8	Bottom	3	2	29.29	7.91	28.66	77.2	5.8	3.5	4.0
HKLR	HY/2011/03	2024-09-09	Mid-Flood	Sunny	SR5(N)	10:57:00	1.0	Surface	1	1	29.37	7.95	28.49	76.6	5.9	3.0	3.6
HKLR	HY/2011/03	2024-09-09	Mid-Flood	Sunny	SR5(N)	10:57:35	1.0	Surface	1	2	29.34	7.95	28.50	76.1	5.9	3.1	3.5
HKLR	HY/2011/03	2024-09-09	Mid-Flood	Sunny	SR5(N)	10:56:49	4.5	Middle	2	1	29.09	7.94	28.44	76.2	5.9	3.3	3.5
HKLR	HY/2011/03	2024-09-09	Mid-Flood	Sunny	SR5(N)	10:57:24	4.5	Middle	2	2	29.09	7.94	28.47	74.9	5.8	3.3	3.2
HKLR	HY/2011/03	2024-09-09	Mid-Flood	Sunny	SR5(N)	10:56:39	8.0	Bottom	3	1	29.15	7.95	28.07	75.8	5.8	3.3	3.2
HKLR	HY/2011/03	2024-09-09	Mid-Flood	Sunny	SR5(N)	10:57:14	8.0	Bottom	3	2	29.16	7.95	28.02	74.9	5.8	3.4	3.4
HKLR	HY/2011/03	2024-09-09	Mid-Flood	Sunny	SR10A(N)	09:48:23	1.0	Surface	1	1	29.30	7.95	28.38	77.3	5.9	3.2	4.2
HKLR	HY/2011/03	2024-09-09	Mid-Flood	Sunny	SR10A(N)	09:49:00	1.0	Surface	1	2	29.32	7.94	28.36	76.1	5.9	3.2	3.7
HKLR	HY/2011/03	2024-09-09	Mid-Flood	Sunny	SR10A(N)	09:48:11	5.8	Middle	2	1	29.07	7.94	28.40	76.2	5.9	3.2	4.4
HKLR	HY/2011/03	2024-09-09	Mid-Flood	Sunny	SR10A(N)	09:48:51	5.8	Middle	2	2	29.07	7.94	28.38	76.0	5.9	3.2	4.4
HKLR	HY/2011/03	2024-09-09	Mid-Flood	Sunny	SR10A(N)	09:48:00	10.6	Bottom	3	1	29.06	7.94	28.02	75.8	5.8	3.2	4.8
HKLR	HY/2011/03	2024-09-09	Mid-Flood	Sunny	SR10A(N)	09:48:35	10.6	Bottom	3	2	29.06	7.94	28.01	75.6	5.8	3.3	5.1
HKLR	HY/2011/03	2024-09-09	Mid-Flood	Sunny	SR10B(N2)	09:37:38	1.0	Surface	1	1	29.42	7.96	28.50	76.6	5.9	3.4	4.9
HKLR	HY/2011/03	2024-09-09	Mid-Flood	Sunny	SR10B(N2)	09:38:18	1.0	Surface	1	2	29.29	7.96	28.50	76.6	5.9	3.2	5.2
HKLR	HY/2011/03	2024-09-09	Mid-Flood	Sunny	SR10B(N2)	09:37:26	3.8	Middle	2	1	29.05	7.95	28.42	76.2	5.9	3.3	4.6
HKLR	HY/2011/03	2024-09-09	Mid-Flood	Sunny	SR10B(N2)	09:38:08	3.8	Middle	2	2	29.05	7.95	28.50	75.8	5.8	3.3	4.5
HKLR	HY/2011/03	2024-09-09	Mid-Flood	Sunny	SR10B(N2)	09:37:05	6.6	Bottom	3	1	29.09	7.95	27.97	76.1	5.9	3.3	4.3
HKLR	HY/2011/03	2024-09-09	Mid-Flood	Sunny	SR10B(N2)	09:37:51	6.6	Bottom	3	2	29.09	7.95	27.98	75.7	5.8	3.2	3.9
HKLR	HY/2011/03	2024-09-09	Mid-Flood	Sunny	CS2(A)	11:44:48	1.0	Surface	1	1	29.51	7.95	28.48	76.6	5.9	3.1	4.3
HKLR	HY/2011/03	2024-09-09	Mid-Flood	Sunny	CS2(A)	11:45:25	1.0	Surface	2	2	29.48	7.95	28.48	76.6	5.9	3.1	4.0
HKLR	HY/2011/03 HY/2011/03	2024-09-09 2024-09-09	Mid-Flood Mid-Flood	Sunny	CS2(A) CS2(A)	11:44:39 11:45:13	3.1 3.1	Middle Middle	2	2	29.22 29.20	7.94 7.94	28.41 28.39	76.2 76.3	5.9 5.9	3.2 3.2	3.6
HKLR	HY/2011/03 HY/2011/03	2024-09-09	Mid-Flood	Sunny Sunny	CS2(A)	11:44:24	5.2	Bottom	3	1	29.28	7.94	27.96	76.2	5.9	3.1	3.3
HKLR	HY/2011/03	2024-09-09	Mid-Flood	Sunny	CS2(A)	11:44:24	5.2	Bottom	3	2	29.21	7.94	27.94	76.0	5.9	3.3	3.6
HKLR	HY/2011/03	2024-09-09	Mid-Flood	Sunny	CS(Mf)5	09:43:53	1.0	Surface	1	1	29.56	7.92	28.34	77.2	5.8	3.3	4.6
HKLR	HY/2011/03	2024-09-09	Mid-Flood	Sunny	CS(Mf)5	09:44:40	1.0	Surface	1	2	29.55	7.95	28.39	77.6	5.8	3.4	4.2
HKLR	HY/2011/03	2024-09-09	Mid-Flood	Sunny	CS(Mf)5	09:43:37	6.0	Middle	2	1	29.55	7.90	29.04	77.6	5.8	3.3	5.2
HKLR	HY/2011/03	2024-09-09	Mid-Flood	Sunny	CS(Mf)5	09:44:23	6.0	Middle	2	2	29.47	7.93	29.01	77.5	5.8	3.3	4.9
HKLR	HY/2011/03	2024-09-09	Mid-Flood	Sunny	CS(Mf)5	09:42:50	11.0	Bottom	3	1	29.45	7.89	29.06	77.5	5.8	3.3	5.5
HKLR	HY/2011/03	2024-09-09	Mid-Flood	Sunny	CS(Mf)5	09:44:10	11.0	Bottom	3	2	29.43	7.92	29.00	77.4	5.8	3.4	5.2
HKLR	HY/2011/03	2024-09-11	Mid-Ebb	Fine	IS5	06:18:05	1.0	Surface	1	1	28.98	8.13	26.32	92.3	6.5	2.8	1.8
HKLR	HY/2011/03	2024-09-11	Mid-Ebb	Fine	IS5	06:17:14	1.0	Surface	1	2	29.00	8.14	26.26	95.1	6.7	2.8	1.8
HKLR	HY/2011/03	2024-09-11	Mid-Ebb	Fine	IS5	06:17:01	4.2	Middle	2	1	28.73	8.10	27.40	90.3	6.4	3.1	2.2
HKLR	HY/2011/03	2024-09-11	Mid-Ebb	Fine	IS5	06:17:53	4.2	Middle	2	2	28.71	8.09	27.42	90.6	6.4	3.1	2.1
HKLR	HY/2011/03	2024-09-11	Mid-Ebb	Fine	IS5	06:16:50	7.4	Bottom	3	1	28.72	8.10	27.63	90.0	6.3	3.5	2.8
HKLR	HY/2011/03	2024-09-11	Mid-Ebb	Fine	IS5	06:17:30	7.4	Bottom	3	2	28.63	8.10	27.66	89.7	6.3	3.4	2.7
HKLR	HY/2011/03	2024-09-11	Mid-Ebb	Fine	IS(Mf)6	06:07:23	1.0	Surface	1	1	29.03	8.14	26.31	94.2	6.6	2.6	2.1
HKLR	HY/2011/03	2024-09-11	Mid-Ebb	Fine	IS(Mf)6	06:07:47	1.0	Surface	1	2	29.05	8.14	26.30	93.8	6.6	2.7	2.4
HKLR	HY/2011/03	2024-09-11	Mid-Ebb	Fine	IS(Mf)6	06:07:10	2.2	Bottom	3	1	29.00	8.14	26.48	93.8	6.6	2.9	3.0
HKLR	HY/2011/03	2024-09-11	Mid-Ebb	Fine	IS(Mf)6	06:07:37	2.2	Bottom	3	2	29.02	8.14	26.46	93.5	6.6	3.0	2.7
HKLR	HY/2011/03	2024-09-11	Mid-Ebb	Fine	IS7	05:58:19	1.0	Surface	1	1	29.01	8.14	26.34	93.7	6.6	2.5	3.6
HKLR	HY/2011/03	2024-09-11	Mid-Ebb	Fine	IS7	05:58:37	1.0	Surface	1	2	29.04	8.13	26.32	93.8	6.6	2.4	3.3
HKLR	HY/2011/03	2024-09-11	Mid-Ebb	Fine	IS7	05:58:07	2.3	Bottom	3	2	28.99	8.14	26.42	93.9	6.6	2.8	2.5
HKLR HKLR	HY/2011/03	2024-09-11	Mid-Ebb	Fine	IS7 IS8(N)	05:58:28	2.3	Bottom	3	_	29.00 29.03	8.14	26.39	93.9 94.7	6.6	2.8	3.3
HKLR	HY/2011/03	2024-09-11	Mid-Ebb	Fine	( /	05:25:24	1.0	Surface	1	2		8.13 8.13	26.32	94.7	6.7 6.8	2.5	3.3
HKLR	HY/2011/03	2024-09-11	Mid-Ebb	Fine	IS8(N)	05:26:28	1.0	Surface	3	1	29.00 28.94		26.38		6.8	2.6	
	HY/2011/03	2024-09-11	Mid-Ebb	Fine	IS8(N)	05:25:14	3.0 3.0	Bottom	3	1	28.94	8.13 8.12	26.91	93.1	6.6	2.8	3.5
HKLR	HY/2011/03	2024-09-11	Mid-Ebb	Fine	IS8(N)	05:25:35	3.0	Bottom	3		28.95	8.12	26.91	94.4	6.6	2.8	3.8

Proiect	Works	Data (sasas mm dd)	Tide	Weather Condition	Station	Time	Depth, m	Level	Level Code	Replicate	Temperature, °C	На	Colinity ant	DO, %	DO, mg/L	Turbidity, NTU	22 ma/1
HKI R	HY/2011/03	Date (yyyy-mm-dd) 2024-09-11	Mid-Ebb	Fine	IS(Mf)9	05:48:30	Depth, m 1.0	Surface	Level_Code	Replicate 1	29.05	8.14	Salinity, ppt 26.34	93.9	6.6	2.6	SS, mg/L 3.0
HKLR	HY/2011/03 HY/2011/03	2024-09-11	Mid-Ebb	Fine	IS(Mf)9	05:48:48	1.0	Surface	1	2	29.06	8.14	26.34	94.7	6.7	2.5	3.3
HKLR			Mid-Ebb	Fine			2.6		3	1	29.06	8.14	26.49	93.4		3.0	2.5
HKLR	HY/2011/03	2024-09-11	Mid-Ebb	Fine	IS(Mf)9	05:48:19 05:48:37		Bottom	3	2			26.50		6.6		
HKLR	HY/2011/03 HY/2011/03	2024-09-11 2024-09-11	Mid-Ebb	Fine	IS(Mf)9 IS10(N)	06:14:04	2.6 1.0	Bottom Surface	-		29.04 28.74	8.13 8.14	26.23	93.2 95.1	6.5 6.6	3.1 2.6	2.3
HKLR		2024-09-11	Mid-Ebb	Fine		06:14:04	1.0		1	1	28.74	8.14	26.25			2.6	2.2
HKLR	HY/2011/03		Mid-Ebb Mid-Fbb		IS10(N)			Surface	1	2				95.2	6.6		
	HY/2011/03	2024-09-11		Fine	IS10(N)	06:13:10	5.3	Middle	2	1	28.57	8.12	27.24	91.9	6.4	3.1	2.8
HKLR HKLR	HY/2011/03	2024-09-11	Mid-Ebb	Fine Fine	IS10(N)	06:13:49	5.3 9.6	Middle	3	1	28.57 28.59	8.12	27.23	91.2	6.3	3.2	2.6
HKLR	HY/2011/03	2024-09-11 2024-09-11	Mid-Ebb Mid-Fbb	Fine	IS10(N)	06:13:39 06:12:58	9.6	Bottom	3	2	28.59	8.12 8.14	27.26 27.28	91.5 91.5	6.4	3.6 3.5	3.2
HKLR	HY/2011/03		Mid-Ebb	Fine	IS10(N)			Bottom	1	1	28.58	8.14	26.23	93.1		3.5	2.6
HKLR	HY/2011/03	2024-09-11		Fine	SR3(N)	06:29:30	1.0	Surface	1	2	29.02		26.23	94.1	6.6	3.0	
HKLR	HY/2011/03 HY/2011/03	2024-09-11 2024-09-11	Mid-Ebb Mid-Ebb	Fine	SR3(N) SR3(N)	06:29:46 06:29:20	1.0 2.3	Surface Bottom	3	2	29.04	8.13 8.12	26.19	92.6	6.7 6.5	3.0	2.3 1.6
HKLR	HY/2011/03 HY/2011/03	2024-09-11	Mid-Ebb	Fine	SR3(N)	06:29:20	2.3	Bottom	3	2	29.02	8.12	26.44	92.6	6.5	3.3	1.6
HKLR	HY/2011/03 HY/2011/03	2024-09-11	Mid-Ebb	Fine	SR4(N3)	05:34:58	1.0	Surface			29.02	8.12	26.49	93.9	6.6	2.5	2.3
HKLR			Mid-Ebb			05:34:58			1	1							
	HY/2011/03	2024-09-11		Fine	SR4(N3)	00.00.20	1.0	Surface	1	2	29.03	8.12	26.51	93.6	6.6	2.6 2.9	2.6
HKLR HKLR	HY/2011/03 HY/2011/03	2024-09-11 2024-09-11	Mid-Ebb Mid-Ebb	Fine Fine	SR4(N3) SR4(N3)	05:35:08 05:34:47	2.9	Bottom Bottom	3	2	28.97 28.94	8.11 8.12	26.79 26.84	92.9 93.7	6.5 6.6	2.9	2.4
HKLR		2024-09-11	Mid-Ebb	Fine	SR4(N3) SR5(N)	05:34:47	1.0	Surface	1	1	28.94	8.12	26.84	93.7	6.5	2.7	2.7
HKLR	HY/2011/03		Mid-Ebb	Fine	,				1	2			26.24			2.7	3.0
	HY/2011/03	2024-09-11			SR5(N)	06:22:36	1.0	Surface	2		28.73	8.15		92.7	6.5	3.0	
HKLR	HY/2011/03 HY/2011/03	2024-09-11 2024-09-11	Mid-Ebb Mid-Ebb	Fine Fine	SR5(N) SR5(N)	06:23:03 06:22:23	4.7 4.7	Middle Middle	2	2	28.61 28.60	8.14 8.13	27.08 27.15	90.8	6.3		2.3
HKLR	HY/2011/03 HY/2011/03		Mid-Ebb	Fine	SR5(N)	06:22:23	8.4		3	1	28.58	8.13	27.33	90.8	6.3 6.3	3.1 3.4	1.6
HKLR	HY/2011/03 HY/2011/03	2024-09-11	Mid-Ebb	Fine	SR5(N)	06:22:13	8.4	Bottom		2	28.59	8.13	27.33	91.0		3.4	1.7
HKLR	,,		Mid-Ebb Mid-Fbb	Fine				Bottom	3						6.3		
	HY/2011/03	2024-09-11			SR10A(N)	05:17:04	1.0	Surface	1	1	28.91	8.14	26.63	92.6	6.4	2.3	2.8
HKLR HKLR	HY/2011/03 HY/2011/03	2024-09-11 2024-09-11	Mid-Ebb Mid-Ebb	Fine Fine	SR10A(N) SR10A(N)	05:16:22 05:16:06	1.0 6.4	Surface Middle	2	1	28.91 28.69	8.13 8.11	26.63 27.76	92.1 89.7	6.4	2.3	3.0 2.4
HKLR	HY/2011/03 HY/2011/03	2024-09-11	Mid-Ebb	Fine	SR10A(N)	05:16:06	6.4	Middle	2	2	28.69	8.11	27.75	89.7	6.2	2.5 2.6	2.4
HKLR			Mid-Ebb	Fine	0112011(11)					1							
THEN	HY/2011/03	2024-09-11	14110 200	Tille	SR10A(N)	05:16:38	11.7	Bottom	3		28.71	8.12	27.84	90.0	6.2	2.9	2.4
HKLR	HY/2011/03	2024-09-11	Mid-Ebb	Fine	SR10A(N)	05:15:57	11.7	Bottom	3	1	28.69	8.11	27.87	90.0	6.2	2.9	2.1
HKLR	HY/2011/03 HY/2011/03	2024-09-11	Mid-Ebb Mid-Ebb	Fine Fine	SR10B(N2) SR10B(N2)	05:06:37 05:05:55	1.0	Surface Surface	1	2	28.91 28.93	8.12 8.10	26.65 26.63	97.4 98.4	6.7 6.8	2.3	2.8 3.0
HKLR	HY/2011/03 HY/2011/03	2024-09-11 2024-09-11	Mid-Ebb	Fine	SR10B(N2) SR10B(N2)	05:05:55	3.8	Middle	2		28.93	8.10	27.37	98.4	6.4	2.3	2.8
										1							
HKLR	HY/2011/03	2024-09-11	Mid-Ebb	Fine	SR10B(N2)	05:05:38	3.8	Middle	2	2	28.75	8.09	27.42	93.2	6.5	2.5	2.4
HKLR	HY/2011/03	2024-09-11	Mid-Ebb	Fine	SR10B(N2)	05:06:09	6.5	Bottom	3	1	28.76	8.10	27.63	91.3	6.3	2.8	2.2
HKLR HKLR	HY/2011/03 HY/2011/03	2024-09-11 2024-09-11	Mid-Ebb Mid-Fbb	Fine Fine	SR10B(N2) CS2(A)	05:05:26 07:14:33	6.5 1.0	Bottom Surface	3	1	28.67 28.68	8.09 8.15	27.73 26.25	91.5 93.3	6.3	2.8	3.2
HKLR	HY/2011/03 HY/2011/03	2024-09-11	Mid-Ebb	Fine	CS2(A)	07:14:33	1.0	Surface	1	2	28.69	8.15	26.30	93.3	6.5	2.8	2.8
										1	28.59		26.99				
HKLR	HY/2011/03	2024-09-11	Mid-Ebb	Fine	CS2(A)	07:14:21	3.3	Middle	2	2		8.14		91.5	6.4	3.0	2.1
HKLR	HY/2011/03 HY/2011/03	2024-09-11 2024-09-11	Mid-Ebb Mid-Ebb	Fine Fine	CS2(A)	07:13:38 07:14:06	3.3	Middle Bottom	3	1	28.60	8.15 8.14	27.01 27.26	91.3 91.6	6.4	3.1	2.3
HKLR	HY/2011/03 HY/2011/03	2024-09-11	Mid-Ebb	Fine	CS2(A) CS2(A)	07:14:06	5.5 5.5	Bottom	3	2	28.57 28.54	8.14	27.26	91.6	6.4	3.5 3.3	1.6 1.4
HKLR	HY/2011/03 HY/2011/03	2024-09-11	Mid-Ebb	Fine	CS2(A) CS(Mf)5	04:44:54	1.0	Surface		1	28.54	8.13	26.73	93.4	6.6	2.3	2.6
HKLR				Fine		04:44:34			1	2	29.02			93.4			2.3
HKLR	HY/2011/03 HY/2011/03	2024-09-11 2024-09-11	Mid-Ebb Mid-Ebb	Fine	CS(Mf)5 CS(Mf)5	04:45:39	1.0	Surface Middle	2	1	29.02	8.14 8.11	26.70	93.8	6.6 6.4	2.3	2.3
HKLR	, . ,		Mid-Ebb	Fine	CS(Mf)5	04:44:41	6.2	Middle	2	2	28.67		27.83	90.7		2.6	
HKLR	HY/2011/03 HY/2011/03	2024-09-11 2024-09-11	Mid-Ebb	Fine	CS(Mf)5	04:45:23	6.2 11.4	Bottom	3	1	28.63	8.12 8.11	27.91 28.10	90.7	6.4 6.4	2.6 3.0	2.6 3.3
HKLR	HY/2011/03 HY/2011/03	2024-09-11	Mid-Ebb	Fine	CS(Mf)5	04:44:30	11.4	Bottom	3	2	28.64	8.11	28.10	90.5	6.3	3.0	3.3
					. ,				1	1						2.8	2.3
HKLR	HY/2011/03 HY/2011/03	2024-09-11 2024-09-11	Mid-Flood Mid-Flood	Fine Fine	IS5 IS5	18:16:07 18:15:32	1.0	Surface Surface	1	2	29.14 29.10	8.14 8.13	26.39 26.38	94.7 94.8	6.7 6.7	2.8	2.3
HKLR	HY/2011/03 HY/2011/03	2024-09-11	Mid-Flood	Fine	IS5	18:15:32	4.3	Middle	2	1	29.10	8.13	26.38	94.8	6.6	3.1	2.1
HKLR	HY/2011/03 HY/2011/03	2024-09-11	Mid-Flood Mid-Flood	Fine	IS5	18:15:20	4.3	Middle	2	2	28.92	8.13	27.12	94.4	6.6	3.1	2.6
HKLR	HY/2011/03 HY/2011/03	2024-09-11	Mid-Flood	Fine	IS5	18:15:54	7.5	Bottom	3	1	28.94	8.13	27.16	94.0	6.6	3.3	3.7
HKLR	HY/2011/03 HY/2011/03	2024-09-11	Mid-Flood	Fine	IS5	18:15:11	7.5	Bottom	3	2	28.92	8.12	27.35	93.8	6.6	3.3	3.7
HKLR	HY/2011/03 HY/2011/03	2024-09-11	Mid-Flood	Fine	IS(Mf)6	18:15:45	1.0	Surface	1	1	28.92	8.12	26.31	93.8	6.8	2.6	2.5
HKLR	HY/2011/03 HY/2011/03	2024-09-11	Mid-Flood	Fine	IS(Mf)6	18:25:08	1.0	Surface	1	2	29.11	8.15	26.32	98.2	6.9	2.6	2.5
HKLR	HY/2011/03 HY/2011/03	2024-09-11	Mid-Flood	Fine	IS(Mf)6	18:25:27	2.2	Bottom	3	1	29.13	8.14	26.32	98.2	6.7	3.0	3.3
HKLR	HY/2011/03 HY/2011/03	2024-09-11	Mid-Flood	Fine	IS(Mf)6	18:24:58	2.2		3	2	29.05	8.15	26.45	95.6	6.7	2.9	3.3
HKLR	HY/2011/03 HY/2011/03	2024-09-11	Mid-Flood	Fine	IS(IVIT)6	18:25:19	1.0	Bottom Surface	1	1	29.13	8.15	26.37	96.8	6.8	2.4	2.1
HKLR	HY/2011/03 HY/2011/03	2024-09-11	Mid-Flood	Fine	IS7	18:34:40	1.0	Surface	1	2	29.13	8.15	26.38	96.8	6.8	2.4	2.1
HKLR	HY/2011/03 HY/2011/03	2024-09-11	Mid-Flood	Fine	IS7	18:34:22	2.3	Bottom	3	1	29.11	8.14	26.38	96.4	6.8	2.8	3.7
HKLR	HY/2011/03 HY/2011/03	2024-09-11	Mid-Flood	Fine	IS7	18:34:14	2.3	Bottom	3	2	29.06	8.15	26.49	96.1	6.8	2.8	3.7
HKLR			Mid-Flood	Fine	IS8(N)	18:34:30								96.1		2.7	2.7
HKLR	HY/2011/03 HY/2011/03	2024-09-11 2024-09-11	Mid-Flood	Fine	158(N)	19:09:54	1.0	Surface Surface	1	2	29.10 29.11	8.13 8.13	26.35 26.33	95.2	6.7 6.7	2.8	2.7
HKLR	HY/2011/03 HY/2011/03	2024-09-11	Mid-Flood	Fine	IS8(N)	19:10:11	3.0	Bottom	3	1	29.11	8.13	26.33	95.2	6.7	3.1	2.7
HKLR		2024-09-11	Mid-Flood Mid-Flood	Fine	IS8(N)	19:10:02	3.0	Bottom	3	2	29.08 29.04	8.13	26.44	94.7	6.7	3.1	3.2
HKLR	HY/2011/03			Fine	IS(Mf)9	19:09:45	1.0		1	1	29.04	8.13	26.49	95.3		3.1 2.5	2.5
HKLR	HY/2011/03 HY/2011/03	2024-09-11 2024-09-11	Mid-Flood Mid-Flood	Fine	IS(Mf)9	18:45:56 18:45:56	1.0	Surface Surface	1	2	29.13 29.11	8.14	26.39	95.3 95.3	6.7 6.7	2.5	2.5
									1								
HKLR	HY/2011/03	2024-09-11	Mid-Flood	Fine	IS(Mf)9	18:45:48	2.6	Bottom	3	1	29.05	8.13	26.50	95.2	6.7	2.7	2.4

Project	Works	Data (sasar mm dd)	Tide	Weather Condition	Station	Time	Depth, m	Level	Level Code	Replicate	Temperature, °C	На	Salinity, ppt	DO, %	DO, mg/L	Turbidity, NTU	SS, mg/L
HKIR	HY/2011/03	Date (yyyy-mm-dd) 2024-09-11	Mid-Flood	Fine	IS(Mf)9	18:46:05	2.6	Bottom	3	Replicate 2	29.10	8.14	26,50	95.4	6.7	2.7	2.2
HKLR	HY/2011/03	2024-09-11	Mid-Flood	Fine	IS10(N)	18:59:17	1.0	Surface	1	1	28.80	8.15	25.95	93.0	6.5	3.0	2.5
HKLR	HY/2011/03	2024-09-11	Mid-Flood	Fine	IS10(N)	18:59:58	1.0	Surface	1	2	28.82	8.15	25.93	93.7	6.5	2.9	2.2
HKLR	HY/2011/03	2024-09-11	Mid-Flood	Fine	IS10(N)	18:59:05	5.3	Middle	2	1	28.64	8.13	26.96	91.3	6.3	3.3	2.8
HKLR	HY/2011/03	2024-09-11	Mid-Flood	Fine	IS10(N)	18:59:42	5.3	Middle	2	2	28.64	8.14	26.97	91.6	6.4	3.2	2.8
HKLR	HY/2011/03	2024-09-11	Mid-Flood	Fine	IS10(N)	18:59:33	9.6	Bottom	3	1	28.67	8.13	27.06	91.5	6.3	3.3	3.2
HKLR	HY/2011/03	2024-09-11	Mid-Flood	Fine	IS10(N)	18:58:53	9.6	Bottom	3	2	28.64	8.13	27.07	91.3	6.3	3.3	3.5
HKLR	HY/2011/03	2024-09-11	Mid-Flood	Fine	SR3(N)	18:04:35	1.0	Surface	1	1	29.16	8.13	26.31	96.9	6.8	2.7	3.3
HKLR	HY/2011/03	2024-09-11	Mid-Flood	Fine	SR3(N)	18:04:55	1.0	Surface	1	2	29.17	8.13	26.33	98.7	7.0	2.8	2.8
HKLR	HY/2011/03	2024-09-11	Mid-Flood	Fine	SR3(N)	18:04:24	2.3	Bottom	3	1	29.11	8.14	26.56	96.1	6.8	3.0	2.6
HKLR	HY/2011/03	2024-09-11	Mid-Flood	Fine	SR3(N)	18:04:43	2.3	Bottom	3	2	29.16	8.14	26.50	96.6	6.8	3.0	2.3
HKLR	HY/2011/03	2024-09-11	Mid-Flood	Fine	SR4(N3)	19:00:52	1.0	Surface	1	1	29.10	8.13	26.35	93.2	6.5	2.8	2.4
HKLR	HY/2011/03	2024-09-11	Mid-Flood	Fine	SR4(N3)	19:01:14	1.0	Surface	1	2	29.09	8.13	26.36	94.0	6.6	2.8	2.2
HKLR	HY/2011/03	2024-09-11	Mid-Flood	Fine	SR4(N3)	19:00:43	2.8	Bottom	3	1	29.02	8.11	26.47	92.1	6.5	3.0	1.6
HKLR	HY/2011/03	2024-09-11	Mid-Flood	Fine	SR4(N3)	19:01:04	2.8	Bottom	3	2	29.08	8.12	26.46	93.1	6.6	3.0	1.8
HKLR	HY/2011/03	2024-09-11	Mid-Flood	Fine	SR5(N)	18:50:48	1.0	Surface	1	1	28.85	8.14	25.90	94.1	6.6	2.8	1.9
HKLR	HY/2011/03	2024-09-11	Mid-Flood	Fine	SR5(N)	18:50:13	1.0	Surface	1	2	28.78	8.14	25.90	93.6	6.5	2.8	1.7
HKLR	HY/2011/03	2024-09-11	Mid-Flood	Fine	SR5(N)	18:50:01	4.7	Middle	2	1	28.66	8.13	26.86	91.7	6.4	3.3	2.4
HKLR	HY/2011/03	2024-09-11	Mid-Flood	Fine	SR5(N)	18:50:37	4.7	Middle	2	2	28.68	8.13	26.83	92.0	6.4	3.3	2.2
HKLR	HY/2011/03	2024-09-11	Mid-Flood	Fine	SR5(N)	18:50:26	8.4	Bottom	3	1	28.65	8.12	27.18	91.9	6.4	3.7	2.8
HKLR	HY/2011/03	2024-09-11	Mid-Flood	Fine	SR5(N)	18:49:49	8.4	Bottom	3	2	28.64	8.13	27.19	92.0	6.4	3.6	3.1
HKLR HKLR	HY/2011/03 HY/2011/03	2024-09-11 2024-09-11	Mid-Flood Mid-Flood	Fine Fine	SR10A(N) SR10A(N)	19:52:48 19:52:05	1.0	Surface Surface	1	2	28.85 28.83	8.14 8.15	26.82 26.83	96.0 95.2	6.6 6.6	2.5 2.4	3.0 2.6
HKLR	HY/2011/03 HY/2011/03	2024-09-11	Mid-Flood	Fine	SR10A(N)	19:52:05	6.4	Middle	2	1	28.83	8.15	26.83	95.2	6.4	2.4	2.5
HKLR	HY/2011/03 HY/2011/03	2024-09-11	Mid-Flood	Fine	SR10A(N)	19:51:49	6.4	Middle	2	2	28.67	8.15	27.53	92.0	6.3	2.8	2.5
HKLR	HY/2011/03 HY/2011/03	2024-09-11	Mid-Flood	Fine	SR10A(N)	19:52:37	11.7	Bottom	3	1	28.67	8.16	27.63	92.2	6.4	2.9	2.1
HKLR	HY/2011/03	2024-09-11	Mid-Flood	Fine	SR10A(N)	19:52:21	11.7	Bottom	3	2	28.68	8.14	27.59	91.7	6.3	2.9	2.3
HKLR	HY/2011/03	2024-09-11	Mid-Flood	Fine	SR10B(N2)	20:02:22	1.0	Surface	1	1	28.86	8.15	26.83	93.5	6.5	2.3	4.2
HKLR	HY/2011/03	2024-09-11	Mid-Flood	Fine	SR10B(N2)	20:01:44	1.0	Surface	1	2	28.84	8.15	26.79	93.6	6.5	2.3	3.8
HKLR	HY/2011/03	2024-09-11	Mid-Flood	Fine	SR10B(N2)	20:02:10	3.8	Middle	2	1	28.72	8.15	27.29	91.7	6.3	2.5	3.4
HKLR	HY/2011/03	2024-09-11	Mid-Flood	Fine	SR10B(N2)	20:01:32	3.8	Middle	2	2	28.73	8.15	27.29	91.8	6.3	2.5	3.6
HKLR	HY/2011/03	2024-09-11	Mid-Flood	Fine	SR10B(N2)	20:01:22	6.5	Bottom	3	1	28.74	8.15	27.39	92.1	6.4	2.7	3.2
HKLR	HY/2011/03	2024-09-11	Mid-Flood	Fine	SR10B(N2)	20:01:56	6.5	Bottom	3	2	28.72	8.14	27.41	91.7	6.3	2.7	2.9
HKLR	HY/2011/03	2024-09-11	Mid-Flood	Fine	CS2(A)	18:01:26	1.0	Surface	1	1	28.76	8.14	25.93	95.7	6.7	2.8	3.6
HKLR	HY/2011/03	2024-09-11	Mid-Flood	Fine	CS2(A)	18:00:54	1.0	Surface	1	2	28.73	8.15	25.93	96.4	6.7	2.9	3.5
HKLR	HY/2011/03	2024-09-11	Mid-Flood	Fine	CS2(A)	18:01:16	3.3	Middle	2	1	28.63	8.13	26.79	93.5	6.5	3.1	3.0
HKLR	HY/2011/03	2024-09-11	Mid-Flood	Fine	CS2(A)	18:00:44	3.3	Middle	2	2	28.62	8.14	26.78	93.6	6.5	3.3	2.7
HKLR	HY/2011/03	2024-09-11	Mid-Flood	Fine	CS2(A)	18:00:34	5.6	Bottom	3	1	28.60	8.14	27.11	93.2	6.5	3.4	2.3
HKLR	HY/2011/03	2024-09-11	Mid-Flood	Fine	CS2(A)	18:01:06	5.6	Bottom	3	2	28.64	8.13	27.08	93.1	6.5	3.4	2.1
HKLR	HY/2011/03	2024-09-11	Mid-Flood	Fine	CS(Mf)5	19:49:38	1.0	Surface	1	1	29.12	8.14	26.89	91.7	6.4	2.4	1.7
HKLR	HY/2011/03	2024-09-11	Mid-Flood	Fine	CS(Mf)5	19:50:18	1.0	Surface	1	2	29.12	8.14	26.93	92.2	6.4	2.3	1.9
HKLR	HY/2011/03	2024-09-11	Mid-Flood	Fine	CS(Mf)5	19:49:22	6.3	Middle	2	1	28.56	8.10	28.24	88.9	6.2	2.7	2.1
HKLR	HY/2011/03	2024-09-11	Mid-Flood	Fine	CS(Mf)5	19:50:03	6.3	Middle	2	2	28.56	8.10	28.28	89.3	6.2	2.6	2.4
HKLR	HY/2011/03	2024-09-11	Mid-Flood	Fine	CS(Mf)5	19:49:11	11.6	Bottom	3	1	28.53	8.10	28.47	88.0	6.1	2.9	2.5
HKLR	HY/2011/03	2024-09-11	Mid-Flood	Fine	CS(Mf)5	19:49:52	11.6	Bottom	3	2	28.55	8.11	27.98	88.1	6.1	2.9	2.9
HKLR HKLR	HY/2011/03	2024-09-13 2024-09-13	Mid-Ebb Mid-Ebb	Fine Fine	IS5	09:08:41 09:07:53	1.0	Surface Surface	1	2	28.92 28.94	8.11 8.12	26.60 26.54	89.9 92.1	6.3 6.5	2.5 2.4	3.9 3.5
HKLR	HY/2011/03 HY/2011/03	2024-09-13	Mid-Ebb	Fine	IS5 IS5	09:07:53	4.2	Middle	2	1	28.94	8.12	27.50	92.1 88.3	6.2	2.4	4.6
HKLR	HY/2011/03 HY/2011/03	2024-09-13	Mid-Ebb	Fine	IS5	09:07:39	4.2	Middle	2	2	28.69	8.08	27.52	88.3 88.1	6.2	2.8	4.6
HKLR	HY/2011/03 HY/2011/03	2024-09-13	Mid-Ebb	Fine	IS5	09:08:28	7.4	Bottom	3	1	28.63	8.07	27.52	87.4	6.1	3.0	4.3
HKLR	HY/2011/03 HY/2011/03	2024-09-13	Mid-Ebb	Fine	IS5	09:07:30	7.4	Bottom	3	2	28.69	8.08	27.68	87.8	6.2	3.1	4.9
HKLR	HY/2011/03	2024-09-13	Mid-Ebb	Fine	IS(Mf)6	08:56:45	1.0	Surface	1	1	28.96	8.12	26.58	91.9	6.4	2.3	4.3
HKLR	HY/2011/03	2024-09-13	Mid-Ebb	Fine	IS(Mf)6	08:57:06	1.0	Surface	1	2	28.97	8.12	26.57	91.6	6.4	2.3	4.5
HKLR	HY/2011/03	2024-09-13	Mid-Ebb	Fine	IS(Mf)6	08:56:57	2.2	Bottom	3	1	28.94	8.12	26.73	91.4	6.4	2.6	5.3
HKLR	HY/2011/03	2024-09-13	Mid-Ebb	Fine	IS(Mf)6	08:56:33	2.2	Bottom	3	2	28.92	8.11	26.75	91.4	6.4	2.6	5.5
HKLR	HY/2011/03	2024-09-13	Mid-Ebb	Fine	IS7	08:48:06	1.0	Surface	1	1	28.97	8.11	26.58	91.6	6.4	2.2	4.7
HKLR	HY/2011/03	2024-09-13	Mid-Ebb	Fine	IS7	08:47:49	1.0	Surface	1	2	28.94	8.12	26.61	91.5	6.4	2.3	5.1
HKLR	HY/2011/03	2024-09-13	Mid-Ebb	Fine	IS7	08:47:57	2.3	Bottom	3	1	28.93	8.12	26.67	91.5	6.4	2.5	5.9
HKLR	HY/2011/03	2024-09-13	Mid-Ebb	Fine	IS7	08:47:36	2.3	Bottom	3	2	28.91	8.12	26.68	91.8	6.4	2.6	5.5
HKLR	HY/2011/03	2024-09-13	Mid-Ebb	Fine	IS8(N)	08:16:53	1.0	Surface	1	1	28.94	8.11	26.63	92.6	6.5	2.2	4.0
HKLR	HY/2011/03	2024-09-13	Mid-Ebb	Fine	IS8(N)	08:16:06	1.0	Surface	1	2	28.97	8.11	26.58	91.9	6.5	2.2	3.7
HKLR	HY/2011/03	2024-09-13	Mid-Ebb	Fine	IS8(N)	08:16:16	3.0	Bottom	3	1	28.88	8.10	27.15	91.7	6.4	2.5	4.2
HKLR	HY/2011/03	2024-09-13	Mid-Ebb	Fine	IS8(N)	08:15:55	3.0	Bottom	3	2	28.87	8.11	27.15	90.7	6.4	2.5	4.6
HKLR	HY/2011/03	2024-09-13	Mid-Ebb	Fine	IS(Mf)9	08:38:52	1.0	Surface	1	1	28.98	8.12	26.61	91.8	6.4	2.2	3.2
HKLR	HY/2011/03	2024-09-13	Mid-Ebb	Fine	IS(Mf)9	08:39:09	1.0	Surface	1	2	28.99	8.12	26.60	92.3	6.5	2.2	3.3
HKLR	HY/2011/03	2024-09-13	Mid-Ebb	Fine	IS(Mf)9	08:38:59	2.6	Bottom	3	1	28.95	8.11	26.76	91.3	6.4	2.6	4.1
HKLR	HY/2011/03	2024-09-13	Mid-Ebb	Fine	IS(Mf)9	08:38:41	2.6	Bottom	3	2	28.91	8.12	26.75	91.3	6.4	2.5	3.8
HKLR	HY/2011/03	2024-09-13	Mid-Ebb	Fine	IS10(N)	08:35:19	1.0	Surface	1	1	28.64	8.12	26.59	92.6	6.5	2.4	3.6
HKLR	HY/2011/03	2024-09-13	Mid-Ebb	Fine	IS10(N)	08:34:39	1.0	Surface	1	2	28.61	8.12	26.60	92.5	6.4	2.4	3.8

Project	Works	Date (yyyy-mm-dd)	Tide	Weather Condition	Station	Time	Depth, m	Level	Level_Code	Replicate	Temperature, °C	pН	Salinity, ppt	DO, %	DO, mg/L	Turbidity, NTU	SS, mg/L
HKLR	HY/2011/03	2024-09-13	Mid-Ebb	Fine	IS10(N)	08:35:05	5.3	Middle	2	1	28.50	8.11	27.48	89.6	6.2	2.8	3.4
HKLR	HY/2011/03	2024-09-13	Mid-Ebb	Fine	IS10(N)	08:34:25	5.3	Middle	2	2	28.50	8.10	27.48	90.0	6.3	2.8	3.2
HKLR	HY/2011/03	2024-09-13	Mid-Ebb	Fine	IS10(N)	08:34:55	9.6	Bottom	3	1	28.52	8.10	27.52	89.5	6.2	3.3	2.7
HKLR	HY/2011/03	2024-09-13	Mid-Ebb	Fine	IS10(N)	08:34:14	9.6	Bottom	3	2	28.50	8.11	27.53	89.5	6.2	3.2	2.9
HKLR	HY/2011/03	2024-09-13	Mid-Ebb	Fine	SR3(N)	09:20:46	1.0	Surface	1	1	28.95	8.11	26.52	90.9	6.4	2.5	3.4
HKLR	HY/2011/03	2024-09-13	Mid-Ebb	Fine	SR3(N)	09:21:03	1.0	Surface	1	2	28.96	8.11	26.48	91.6	6.5	2.4	3.3
HKLR	HY/2011/03 HY/2011/03	2024-09-13 2024-09-13	Mid-Ebb Mid-Ebb	Fine Fine	SR3(N) SR3(N)	09:20:54	2.3	Bottom Bottom	3	2	28.94 28.89	8.10 8.10	26.75 26.71	90.5 90.6	6.4 6.4	2.7	2.6 3.0
HKLR	HY/2011/03 HY/2011/03	2024-09-13	Mid-Ebb	Fine	SR4(N3)	09:20:36	1.0	Surface		1	28.94	8.10	26.74	91.7	6.5	2.7	2.9
HKLR	HY/2011/03 HY/2011/03	2024-09-13	Mid-Ebb	Fine	SR4(N3) SR4(N3)	08:25:17	1.0	Surface	1	2	28.94	8.10	26.74	91.7	6.5	2.2	3.2
HKLR	HY/2011/03	2024-09-13	Mid-Ebb	Fine	SR4(N3)	08:25:25	2.8	Bottom	3	1	28.90	8.09	27.03	91.0	6.4	2.4	4.4
HKLR	HY/2011/03	2024-09-13	Mid-Fbb	Fine	SR4(N3)	08:25:04	2.8	Bottom	3	2	28.87	8.10	27.09	91.4	6.4	2.3	4.0
HKLR	HY/2011/03	2024-09-13	Mid-Ebb	Fine	SR5(N)	08:44:59	1.0	Surface	1	1	28.63	8.13	26.62	90.6	6.3	2.4	3.4
HKLR	HY/2011/03	2024-09-13	Mid-Ebb	Fine	SR5(N)	08:44:17	1.0	Surface	1	2	28.64	8.13	26.62	90.5	6.3	2.4	3.5
HKLR	HY/2011/03	2024-09-13	Mid-Ebb	Fine	SR5(N)	08:44:45	4.6	Middle	2	1	28.53	8.12	27.37	89.1	6.2	2.8	3.6
HKLR	HY/2011/03	2024-09-13	Mid-Ebb	Fine	SR5(N)	08:44:04	4.6	Middle	2	2	28.52	8.11	27.41	89.1	6.2	2.8	3.8
HKLR	HY/2011/03	2024-09-13	Mid-Ebb	Fine	SR5(N)	08:44:35	8.2	Bottom	3	1	28.51	8.11	27.54	89.4	6.2	3.3	4.0
HKLR	HY/2011/03	2024-09-13	Mid-Ebb	Fine	SR5(N)	08:43:53	8.2	Bottom	3	2	28.51	8.11	27.56	89.3	6.2	3.1	4.3
HKLR	HY/2011/03	2024-09-13	Mid-Ebb	Fine	SR10A(N)	07:38:43	1.0	Surface	1	1	28.77	8.12	26.90	90.4	6.3	2.0	4.4
HKLR	HY/2011/03	2024-09-13	Mid-Ebb	Fine	SR10A(N)	07:38:01	1.0	Surface	1	2	28.77	8.11	26.91	90.2	6.3	2.1	4.2
HKLR	HY/2011/03	2024-09-13	Mid-Ebb	Fine	SR10A(N)	07:37:46	6.5	Middle	2	1	28.58	8.09	27.83	88.3	6.1	2.1	3.6
HKLR	HY/2011/03	2024-09-13	Mid-Ebb	Fine	SR10A(N)	07:38:27	6.5	Middle	2	2	28.58	8.09	27.81	88.0	6.1	2.1	4.0
HKLR	HY/2011/03	2024-09-13	Mid-Ebb	Fine	SR10A(N)	07:38:17	11.9	Bottom	3	1	28.60	8.09	27.93	88.4	6.1	2.5	3.4
HKLR	HY/2011/03	2024-09-13	Mid-Ebb	Fine	SR10A(N)	07:37:36	11.9	Bottom	3	2	28.58	8.09	27.94	88.4	6.1	2.5	3.6
HKLR	HY/2011/03	2024-09-13	Mid-Ebb	Fine	SR10B(N2)	07:29:22	1.0	Surface	1	1	28.77	8.10	26.91	94.9	6.6	1.9	3.6
HKLR	HY/2011/03	2024-09-13	Mid-Ebb	Fine	SR10B(N2)	07:28:40	1.0	Surface	1	2	28.78	8.08	26.88	95.5	6.6	2.0	3.5
HKLR HKLR	HY/2011/03	2024-09-13	Mid-Ebb Mid-Fbb	Fine	SR10B(N2)	07:28:24	3.7	Middle	2	1	28.63	8.07	27.61	91.5	6.4	2.0	3.3
	HY/2011/03	2024-09-13		Fine	SR10B(N2)		3.7	Middle	2	2	28.65	8.09	27.56	90.3	6.3	2.1	3.2
HKLR HKLR	HY/2011/03	2024-09-13 2024-09-13	Mid-Ebb Mid-Ebb	Fine Fine	SR10B(N2) SR10B(N2)	07:28:54 07:28:12	6.4	Bottom	3	2	28.63 28.60	8.08 8.07	27.79	89.7 89.9	6.2	2.5 2.4	2.8 3.0
HKLR	HY/2011/03 HY/2011/03	2024-09-13	Mid-Ebb	Fine	CS2(A)	07:28:12	6.4 1.0	Bottom Surface	1	1	28.57	8.07	27.85 26.61	91.6	6.2 6.4	2.4	4.0
HKLR	HY/2011/03 HY/2011/03	2024-09-13	Mid-Ebb	Fine	CS2(A)	09:42:04	1.0	Surface	1	2	28.57	8.13	26.61	91.6	6.4	2.7	4.0
HKLR	HY/2011/03 HY/2011/03	2024-09-13	Mid-Ebb	Fine	CS2(A)	09:41:51	3.3	Middle	2	1	28.48	8.12	27.31	90.3	6.3	2.9	3.8
HKLR	HY/2011/03	2024-09-13	Mid-Ebb	Fine	CS2(A)	09:41:11	3.3	Middle	2	2	28.49	8.13	27.31	90.2	6.3	3.0	3.5
HKLR	HY/2011/03	2024-09-13	Mid-Fbb	Fine	CS2(A)	09:41:00	5.5	Bottom	3	1	28.45	8.13	27.51	90.2	6.3	3.2	3.3
HKLR	HY/2011/03	2024-09-13	Mid-Ebb	Fine	CS2(A)	09:41:39	5.5	Bottom	3	2	28.47	8.12	27.51	90.3	6.3	3.4	3.0
HKLR	HY/2011/03	2024-09-13	Mid-Ebb	Fine	CS(Mf)5	07:35:54	1.0	Surface	1	1	28.93	8.09	26.85	91.7	6.4	1.9	2.8
HKLR	HY/2011/03	2024-09-13	Mid-Ebb	Fine	CS(Mf)5	07:35:07	1.0	Surface	1	2	28.89	8.08	26.89	91.3	6.4	1.9	3.1
HKLR	HY/2011/03	2024-09-13	Mid-Ebb	Fine	CS(Mf)5	07:35:36	6.2	Middle	2	1	28.60	8.07	27.90	89.0	6.2	2.2	2.9
HKLR	HY/2011/03	2024-09-13	Mid-Ebb	Fine	CS(Mf)5	07:34:54	6.2	Middle	2	2	28.62	8.06	27.83	89.8	6.3	2.2	3.1
HKLR	HY/2011/03	2024-09-13	Mid-Ebb	Fine	CS(Mf)5	07:34:42	11.4	Bottom	3	1	28.60	8.06	28.05	88.2	6.2	2.6	3.0
HKLR	HY/2011/03	2024-09-13	Mid-Ebb	Fine	CS(Mf)5	07:35:25	11.4	Bottom	3	2	28.56	8.06	28.06	88.1	6.2	2.6	3.3
HKLR	HY/2011/03	2024-09-13	Mid-Flood	Fine	IS5	20:13:51	1.0	Surface	1	1	29.05	8.12	26.68	92.0	6.5	2.5	4.0
HKLR	HY/2011/03	2024-09-13	Mid-Flood	Fine	IS5	20:13:14	1.0	Surface	1	2	29.02	8.11	26.69	92.3	6.5	2.5	3.8
HKLR	HY/2011/03	2024-09-13	Mid-Flood	Fine	IS5	20:13:03	4.3	Middle	2	1	28.83	8.10	27.31	91.5	6.4	2.9	3.5
HKLR	HY/2011/03	2024-09-13	Mid-Flood	Fine	IS5	20:13:38	4.3	Middle	2	2	28.85	8.10	27.34	91.2	6.4	2.8	3.3
HKLR	HY/2011/03	2024-09-13	Mid-Flood	Fine	IS5	20:12:53	7.5	Bottom	3	1	28.82	8.10	27.54	91.1	6.4	3.0	2.7
HKLR	HY/2011/03	2024-09-13	Mid-Flood	Fine	IS5	20:13:28	7.5	Bottom	3	2	28.83	8.09	27.52	90.8	6.4	3.0	3.0
HKLR	HY/2011/03	2024-09-13	Mid-Flood	Fine	IS(Mf)6	20:23:07	1.0	Surface	1	2	29.03	8.12	26.59	95.1	6.7	2.4	3.6
HKLR	HY/2011/03 HY/2011/03	2024-09-13 2024-09-13	Mid-Flood Mid-Flood	Fine Fine	IS(Mf)6 IS(Mf)6	20:22:48	1.0 2.2	Surface	3	1	29.02 29.00	8.13 8.12	26.58 26.73	94.3 93.3	6.6 6.6	2.4	3.5 4.0
HKLR	HY/2011/03 HY/2011/03	2024-09-13	Mid-Flood Mid-Flood	Fine	IS(Mf)6	20:22:58	2.2	Bottom Bottom	3	2	29.00	8.12	26.73	93.3	6.5	2.6	4.0
HKLR	HY/2011/03 HY/2011/03	2024-09-13	Mid-Flood	Fine	IS(IVIT)6	20:22:38	1.0	Surface	1	1	29.03	8.14	26.73	94.4	6.6	2.7	4.3
HKLR	HY/2011/03	2024-09-13	Mid-Flood	Fine	IS7	20:32:41	1.0	Surface	1	2	29.02	8.12	26.66	94.4	6.6	2.4	4.7
HKLR	HY/2011/03	2024-09-13	Mid-Flood	Fine	IS7	20:32:31	2.3	Bottom	3	1	28.99	8.12	26.73	93.8	6.6	2.5	4.4
HKLR	HY/2011/03	2024-09-13	Mid-Flood	Fine	IS7	20:32:31	2.3	Bottom	3	2	28.96	8.13	26.76	94.1	6.6	2.5	3.6
HKLR	HY/2011/03	2024-09-13	Mid-Flood	Fine	IS8(N)	21:07:26	1.0	Surface	1	1	29.03	8.11	26.67	92.1	6.5	2.5	3.2
HKLR	HY/2011/03	2024-09-13	Mid-Flood	Fine	IS8(N)	21:07:44	1.0	Surface	1	2	29.04	8.11	26.66	92.4	6.5	2.4	3.5
HKLR	HY/2011/03	2024-09-13	Mid-Flood	Fine	IS8(N)	21:07:34	3.0	Bottom	3	1	29.00	8.11	26.78	92.0	6.5	2.8	3.9
HKLR	HY/2011/03	2024-09-13	Mid-Flood	Fine	IS8(N)	21:07:16	3.0	Bottom	3	2	28.96	8.11	26.83	91.7	6.4	2.8	3.8
HKLR	HY/2011/03	2024-09-13	Mid-Flood	Fine	IS(Mf)9	20:43:42	1.0	Surface	1	1	29.04	8.12	26.70	92.9	6.5	2.2	2.9
HKLR	HY/2011/03	2024-09-13	Mid-Flood	Fine	IS(Mf)9	20:43:22	1.0	Surface	1	2	29.03	8.12	26.70	92.9	6.5	2.3	3.0
HKLR	HY/2011/03	2024-09-13	Mid-Flood	Fine	IS(Mf)9	20:43:31	2.6	Bottom	3	1	29.00	8.12	26.83	92.8	6.5	2.4	4.0
HKLR	HY/2011/03	2024-09-13	Mid-Flood	Fine	IS(Mf)9	20:43:13	2.6	Bottom	3	2	28.96	8.12	26.82	92.6	6.5	2.5	4.4
HKLR	HY/2011/03	2024-09-13	Mid-Flood	Fine	IS10(N)	20:57:21	1.0	Surface	1	1	28.75	8.12	26.23	90.6	6.3	2.7	2.9
HKLR	HY/2011/03	2024-09-13	Mid-Flood	Fine	IS10(N)	20:58:02	1.0	Surface	1	2	28.78	8.12	26.20	91.2	6.4	2.6	3.2
HKLR	HY/2011/03	2024-09-13	Mid-Flood	Fine	IS10(N)	20:57:09	5.3	Middle	2	1	28.58	8.10	27.23	89.4	6.2	3.0	3.4
HKLR	HY/2011/03	2024-09-13	Mid-Flood	Fine	IS10(N)	20:57:47	5.3	Middle	2	2	28.59	8.10	27.24	89.6	6.2	3.0	3.7
HKLR	HY/2011/03	2024-09-13	Mid-Flood	Fine	IS10(N)	20:57:37	9.6	Bottom	3	1	28.62	8.10	27.34	89.5	6.2	3.1	3.9

Project	Works	Date (www.mm-dd)	Tide	Weather Condition	Station	Time	Depth, m	Level	Level Code	Replicate	Temperature, °C	На	Salinity, ppt	DO, %	DO, mg/L	Turbidity, NTU	SS, mg/L
HKLR	HY/2011/03	Date (yyyy-mm-dd) 2024-09-13	Mid-Flood	Fine	IS10(N)	20:56:58	9.6	Bottom	iever_code	2	28.58	8.10	27.32	89.5	6.2	3.1	4.1
HKLR	HY/2011/03	2024-09-13	Mid-Flood	Fine	SR3(N)	20:02:54	1.0	Surface	1	1	29.06	8.11	26.62	95.7	6.7	2.5	3.5
HKLR	HY/2011/03	2024-09-13	Mid-Flood	Fine	SR3(N)	20:02:35	1.0	Surface	1	2	29.06	8.11	26.57	94.0	6.6	2.4	3.4
HKLR	HY/2011/03	2024-09-13	Mid-Flood	Fine	SR3(N)	20:02:43	2.3	Bottom	3	1	29.05	8.11	26.78	93.7	6.6	2.6	4.2
HKLR	HY/2011/03	2024-09-13	Mid-Flood	Fine	SR3(N)	20:02:43	2.3	Bottom	3	2	29.01	8.11	26.83	93.1	6.6	2.7	4.0
HKLR	HY/2011/03	2024-09-13	Mid-Flood	Fine	SR4(N3)	20:58:11	1.0	Surface	1	1	29.00	8.11	26.67	91.5	6.4	2.3	4.2
HKLR	HY/2011/03	2024-09-13	Mid-Flood	Fine	SR4(N3)	20:57:52	1.0	Surface	1	2	29.01	8.11	26.66	91.0	6.4	2.4	4.6
HKLR	HY/2011/03	2024-09-13	Mid-Flood	Fine	SR4(N3)	20:58:02	2.8	Bottom	3	1	28.98	8.10	26.78	90.8	6.4	2.6	3.3
HKLR	HY/2011/03	2024-09-13	Mid-Flood	Fine	SR4(N3)	20:57:42	2.8	Bottom	3	2	28.95	8.09	26.79	90.2	6.3	2.5	3.1
HKLR	HY/2011/03 HY/2011/03	2024-09-13	Mid-Flood	Fine	SR5(N)	20:37:42	1.0	Surface	1	1	28.79	8.11	26.18	91.9	6.4	2.5	3.1
HKLR	HY/2011/03	2024-09-13	Mid-Flood	Fine	SR5(N)	20:49:11	1.0	Surface	1	2	28.74	8.12	26.17	91.4	6.4	2.5	3.4
HKLR	HY/2011/03	2024-09-13	Mid-Flood	Fine	SR5(N)	20:49:00	4.7	Middle	2	1	28.61	8.10	27.11	90.0	6.3	2.9	4.2
HKLR	HY/2011/03	2024-09-13	Mid-Flood	Fine	SR5(N)	20:49:00	4.7	Middle	2	2	28.60	8.11	27.11	89.8	6.2	2.9	3.8
HKLR	HY/2011/03	2024-09-13	Mid-Flood	Fine	SR5(N)	20:48:11	8.3	Bottom	3	1	28.58	8.10	27.49	90.0	6.2	3.3	5.3
HKLR	HY/2011/03	2024-09-13	Mid-Flood	Fine	SR5(N)	20:48:49	8.3	Bottom	3	2	28.60	8.09	27.47	90.1	6.2	3.4	5.0
HKLR	HY/2011/03	2024-09-13	Mid-Flood	Fine	SR10A(N)	21:49:31	1.0	Surface	1	1	28.75	8.13	27.29	92.6	6.4	2.0	3.9
HKLR	HY/2011/03	2024-09-13	Mid-Flood	Fine	SR10A(N)	21:50:16	1.0	Surface	1	2	28.75	8.12	27.30	93.1	6.4	2.1	4.4
HKLR	HY/2011/03	2024-09-13	Mid-Flood	Fine	SR10A(N)	21:49:15	6.4	Middle	2	1	28.56	8.12	28.03	90.2	6.2	2.4	3.4
HKLR	HY/2011/03	2024-09-13	Mid-Flood	Fine	SR10A(N)	21:49:58	6.4	Middle	2	2	28.58	8.11	27.98	89.2	6.2	2.4	3.6
HKLR	HY/2011/03	2024-09-13	Mid-Flood	Fine	SR10A(N)	21:49:04	11.8	Bottom	3	1	28.57	8.13	28.08	90.1	6.2	2.5	3.0
HKLR	HY/2011/03	2024-09-13	Mid-Flood	Fine	SR10A(N)	21:49:47	11.8	Bottom	3	2	28.59	8.12	28.02	89.6	6.2	2.5	3.3
HKLR	HY/2011/03	2024-09-13	Mid-Flood	Fine	SR10B(N2)	22:01:27	1.0	Surface	1	1	28.76	8.12	27.34	90.8	6.3	1.9	4.1
HKLR	HY/2011/03	2024-09-13	Mid-Flood	Fine	SR10B(N2)	22:00:32	1.0	Surface	1	2	28.74	8.12	27.34	91.0	6.3	1.9	3.7
HKLR	HY/2011/03	2024-09-13	Mid-Flood	Fine	SR10B(N2)	22:00:59	3.7	Middle	2	1	28.63	8.12	27.72	89.4	6.2	2.2	3.1
HKLR	HY/2011/03 HY/2011/03	2024-09-13	Mid-Flood	Fine	SR10B(N2)	22:00:39	3.7	Middle	2	2	28.64	8.12	27.72	89.4	6.2	2.2	3.5
HKLR	HY/2011/03 HY/2011/03	2024-09-13	Mid-Flood	Fine	SR10B(N2)	22:00:10	6.4	Bottom	3	1	28.63	8.12	27.86	89.6	6.2	2.4	2.5
HKLR	HY/2011/03 HY/2011/03	2024-09-13	Mid-Flood	Fine	SR10B(N2)	22:00:10	6.4	Bottom	3	2	28.64	8.11	27.86	89.4	6.2	2.4	2.4
HKLR	HY/2011/03 HY/2011/03	2024-09-13	Mid-Flood	Fine	CS2(A)	20:00:31	1.0	Surface	1	1	28.68	8.12	26.24	94.2	6.6	2.5	3.2
HKLR	HY/2011/03 HY/2011/03	2024-09-13	Mid-Flood	Fine	CS2(A)	19:59:59	1.0	Surface	1	2	28.66	8.13	26.25	94.2	6.6	2.6	2.9
HKLR	HY/2011/03 HY/2011/03	2024-09-13	Mid-Flood	Fine	CS2(A)	20:00:20	3.3	Middle	2	1	28.55	8.13	27.10	91.9	6.4	2.6	3.8
HKLR	HY/2011/03 HY/2011/03	2024-09-13	Mid-Flood	Fine	CS2(A)	19:59:48	3.3	Middle	2	2	28.54	8.11	27.10	92.2	6.4	3.1	3.8
HKLR	HY/2011/03 HY/2011/03	2024-09-13	Mid-Flood	Fine	CS2(A)	19:59:38	5.6	Bottom	3	1	28.52	8.11	27.37	91.7	6.4	3.3	4.1
HKLR	HY/2011/03 HY/2011/03	2024-09-13	Mid-Flood	Fine	CS2(A)	20:00:12	5.6	Bottom	3	2	28.52	8.11	27.35	91.7	6.4	3.3	4.1
HKLR	HY/2011/03 HY/2011/03	2024-09-13	Mid-Flood	Fine	CSZ(A) CS(Mf)5	21:49:09	1.0	Surface		2	29.02	8.10	27.12	89.7	6.3	2.0	3.7
HKLR		2024-09-13	Mid-Flood			21:49:09			1	2			27.12	89.7			3.7
HKLR	HY/2011/03 HY/2011/03	2024-09-13	Mid-Flood	Fine Fine	CS(Mf)5 CS(Mf)5	21:48:27	1.0 6.3	Surface Middle	2		29.02 28.56	8.12 8.08	27.08	87.0	6.2	2.1	3.9
HKLR	HY/2011/03 HY/2011/03	2024-09-13	Mid-Flood	Fine	CS(Mf)5	21:48:11	6.3	Middle	2	2	28.56	8.10	28.14	87.3		2.4	3.5
HKLR	HY/2011/03 HY/2011/03	2024-09-13	Mid-Flood	Fine	CS(Mf)5	21:48:53	11.6			1	28.54	8.10	28.17	86.1	6.1	2.6	3.5
								Bottom	3			_					
HKLR HKLR	HY/2011/03	2024-09-13	Mid-Flood Mid-Fbb	Fine Fine	CS(Mf)5	21:48:42 12:16:41	11.6	Bottom	3 1	1	28.55	8.11	27.81	86.3 91.1	6.0	2.6	3.2
HKLR	HY/2011/03 HY/2011/03	2024-09-16 2024-09-16	Mid-Ebb	Fine	IS5 IS5	12:16:41	1.0	Surface Surface	1	2	28.72 28.73	8.11 8.12	27.36 27.34	92.2	6.3 6.4	2.6	10.3 10.5
HKLR	HY/2011/03 HY/2011/03	2024-09-16	Mid-Ebb	Fine	IS5	12:15:02	4.3	Middle	2	1	28.73	8.08	27.34	92.2 89.5	6.2	3.1	5.4
HKLR	HY/2011/03 HY/2011/03	2024-09-16		Fine		12:15:49	4.3	Middle	2	2	28.56	8.08	27.88	89.5	6.2		7.9
			Mid-Ebb		IS5 IS5		7.5		3						6.2	3.1 3.0	
HKLR HKLR	HY/2011/03	2024-09-16	Mid-Ebb Mid-Fbb	Fine		12:16:14		Bottom	3	2	28.53	8.08	27.97	89.2			6.4
HKLR	HY/2011/03 HY/2011/03	2024-09-16 2024-09-16	Mid-Ebb	Fine Fine	IS5 IS(Mf)6	12:15:41	7.5 1.0	Bottom Surface			28.55 28.75	8.08 8.12	27.98 27.35	89.3 92.6	6.2	3.1 2.4	5.7 6.3
HKLR	HY/2011/03 HY/2011/03	2024-09-16	Mid-Ebb	Fine	IS(Mf)6	12:05:48	1.0	Surface	1	2	28.75	8.12	27.35	92.6	6.4	2.4	6.4
HKLR	HY/2011/03 HY/2011/03	2024-09-16	Mid-Ebb	Fine	IS(Mf)6	12:05:58	2.3		1		28.73	8.12	27.43	92.6	6.4	2.4	7.3
HKLR	HY/2011/03 HY/2011/03	2024-09-16	Mid-Ebb	Fine	IS(Mf)6	12:05:39	2.3	Bottom	3	2	28.71	8.11	27.43	92.4	6.4	2.6	6.8
HKLR HKLR		2024-09-16	Mid-Ebb Mid-Fbb	Fine		12:05:39	1.0		1	1	28.71	8.10	27.45			2.6	6.0
HKLR	HY/2011/03 HY/2011/03	2024-09-16	Mid-Ebb	Fine	IS7	11:56:49	1.0	Surface Surface	1	2	28.75	8.11	27.35	92.6 92.4	6.4	2.3	6.5
HKLR	HY/2011/03 HY/2011/03	2024-09-16	Mid-Ebb	Fine	IS7	11:56:33	2.4	Bottom	3	1	28.74	8.11	27.37	92.4	6.4	2.3	7.8
HKLR	HY/2011/03 HY/2011/03	2024-09-16	Mid-Ebb	Fine	IS7	11:56:22	2.4		3	2	28.71	8.11	27.41	92.4	6.4	2.5	7.8
								Bottom									
HKLR HKLR	HY/2011/03	2024-09-16	Mid-Ebb Mid-Fbb	Fine	IS8(N)	11:23:38	1.0	Surface	1	1	28.75	8.10 8.11	27.35	92.5 93.0	6.4	2.6	7.6
	HY/2011/03	2024-09-16		Fine	IS8(N)		1.0	Surface		2	28.74		27.37		6.5	2.6	7.0
HKLR HKLR	HY/2011/03 HY/2011/03	2024-09-16 2024-09-16	Mid-Ebb Mid-Ebb	Fine Fine	IS8(N)	11:23:46 11:23:28	3.1	Bottom	3	1	28.69 28.68	8.09	27.65 27.65	92.3 91.7	6.4	3.0	8.7 8.3
HKLR		2024-09-16	Mid-Ebb Mid-Ebb		IS8(N) IS(Mf)9	11:23:28	3.1	Surface	3 1	2	28.68	8.10 8.11	27.65 27.36	91.7	6.4	3.1 2.1	8.3 6.8
	HY/2011/03			Fine	_ ` '		1.0			1		_			6.4		
HKLR	HY/2011/03	2024-09-16	Mid-Ebb	Fine	IS(Mf)9	11:47:51	1.0	Surface	1	2	28.76	8.11	27.37	92.3	6.4	2.1	6.3
HKLR	HY/2011/03	2024-09-16	Mid-Ebb	Fine	IS(Mf)9	11:47:41	2.6	Bottom	3	1	28.70	8.11	27.46	92.0	6.4	2.5	5.6
HKLR	HY/2011/03	2024-09-16	Mid-Ebb	Fine	IS(Mf)9	11:47:57	2.6	Bottom	3	2 1	28.73	8.10	27.45	92.0	6.4	2.6	5.1
HKLR	HY/2011/03	2024-09-16	Mid-Ebb	Fine	IS10(N)	11:41:52	1.0	Surface	1	2	28.49	8.14	27.15	94.0	6.6	2.5	7.2
HKLR	HY/2011/03	2024-09-16	Mid-Ebb	Fine	IS10(N)	11:42:30	1.0	Surface	1		28.51	8.14	27.15	94.6	6.6	2.5	7.6
HKLR	HY/2011/03	2024-09-16	Mid-Ebb	Fine	IS10(N)	11:41:40	5.5	Middle	2	1	28.41	8.12	27.66	91.6	6.4	3.1	6.2
HKLR	HY/2011/03	2024-09-16	Mid-Ebb	Fine	IS10(N)	11:42:19	5.5	Middle	2	2	28.41	8.12	27.66	91.8	6.4	3.1	6.5
HKLR	HY/2011/03	2024-09-16	Mid-Ebb	Fine	IS10(N)	11:42:09	9.9	Bottom	3	1	28.43	8.12	27.68	91.4	6.4	3.4	6.1
HKLR	HY/2011/03	2024-09-16	Mid-Ebb	Fine	IS10(N)	11:41:28	9.9	Bottom	3	2	28.42	8.13	27.69	91.5	6.4	3.2	6.3
HKLR	HY/2011/03 HY/2011/03	2024-09-16 2024-09-16	Mid-Ebb	Fine	SR3(N)	12:27:43	1.0	Surface	1	1	28.74	8.10	27.33	91.9	6.4	2.6	4.3
HKLR			Mid-Ebb	Fine	SR3(N)	12:28:29	1.0	Surface	1	2	28.75	8.11	27.31	92.4	6.4	2.4	4.8

Project	Works	Date (yyyy-mm-dd)	Tide	Weather Condition	Station	Time	Depth, m	Level	Level_Code	Replicate	Temperature, °C	pН	Salinity, ppt	DO, %	DO, mg/L	Turbidity, NTU	SS, mg/L
HKLR	HY/2011/03	2024-09-16	Mid-Ebb	Fine	SR3(N)	12:27:51	2.4	Bottom	Level_Code 3	Kepiicate 1	28.73	8.10	27.45	91.8	6.4	2.7	6.2
HKLR	HY/2011/03	2024-09-16	Mid-Ebb	Fine	SR3(N)	12:27:33	2.4	Bottom	3	2	28.70	8.09	27.43	91.6	6.4	2.8	5.8
HKLR	HY/2011/03	2024-09-16	Mid-Ebb	Fine	SR4(N3)	11:33:42	1.0	Surface	1	1	28.75	8.10	27.43	92.1	6.4	2.3	5.1
HKLR	HY/2011/03	2024-09-16	Mid-Ebb	Fine	SR4(N3)	11:33:24	1.0	Surface	1	2	28.73	8.10	27.42	92.3	6.4	2.4	5.3
HKLR	HY/2011/03	2024-09-16	Mid-Ebb	Fine	SR4(N3)	11:33:33	2.9	Bottom	3	1	28.70	8.09	27.60	91.8	6.4	2.7	6.2
HKLR	HY/2011/03	2024-09-16	Mid-Ebb	Fine	SR4(N3)	11:33:14	2.9	Bottom	3	2	28.68	8.09	27.63	92.0	6.4	2.7	6.3
HKLR	HY/2011/03 HY/2011/03	2024-09-16 2024-09-16	Mid-Ebb Mid-Ebb	Fine Fine	SR5(N) SR5(N)	11:50:40 11:51:26	1.0 1.0	Surface Surface	1	2	28.51 28.50	8.14 8.14	27.15 27.16	92.0 92.4	6.4 6.5	2.5	7.0 7.2
HKLR	HY/2011/03 HY/2011/03	2024-09-16	Mid-Ebb	Fine	SR5(N)	11:50:27	4.6	Middle	2	1	28.43	8.12	27.16	90.9	6.3	2.9	6.4
HKLR	HY/2011/03	2024-09-16	Mid-Ebb	Fine	SR5(N)	11:51:12	4.6	Middle	2	2	28.43	8.13	27.59	91.5	6.4	2.9	6.8
HKLR	HY/2011/03	2024-09-16	Mid-Ebb	Fine	SR5(N)	11:50:55	8.1	Bottom	3	1	28.42	8.12	27.69	91.0	6.4	3.3	6.3
HKLR	HY/2011/03	2024-09-16	Mid-Ebb	Fine	SR5(N)	11:50:14	8.1	Bottom	3	2	28.42	8.13	27.70	91.1	6.4	3.3	6.4
HKLR	HY/2011/03	2024-09-16	Mid-Ebb	Fine	SR10A(N)	10:50:06	1.0	Surface	1	1	28.66	8.14	27.51	90.9	6.3	2.1	7.7
HKLR	HY/2011/03	2024-09-16	Mid-Ebb	Fine	SR10A(N)	10:49:28	1.0	Surface	1	2	28.67	8.13	27.51	90.8	6.3	2.3	7.9
HKLR	HY/2011/03 HY/2011/03	2024-09-16 2024-09-16	Mid-Ebb Mid-Ebb	Fine Fine	SR10A(N) SR10A(N)	10:49:15 10:49:51	6.7 6.7	Middle Middle	2	2	28.54 28.53	8.10 8.10	28.04 28.03	89.5 89.2	6.2	2.3	7.8 7.4
HKLR	HY/2011/03	2024-09-16	Mid-Ebb	Fine	SR10A(N)	10:49:42	12.4	Bottom	3	1	28.55	8.11	28.10	89.4	6.2	2.7	7.6
HKLR	HY/2011/03	2024-09-16	Mid-Ebb	Fine	SR10A(N)	10:49:06	12.4	Bottom	3	2	28.54	8.11	28.10	89.5	6.2	2.7	7.3
HKLR	HY/2011/03	2024-09-16	Mid-Ebb	Fine	SR10B(N2)	10:39:28	1.0	Surface	1	1	28.66	8.12	27.51	96.3	6.7	2.3	8.4
HKLR	HY/2011/03	2024-09-16	Mid-Ebb	Fine	SR10B(N2)	10:38:50	1.0	Surface	1	2	28.67	8.10	27.50	95.8	6.7	2.5	8.8
HKLR	HY/2011/03	2024-09-16	Mid-Ebb	Fine	SR10B(N2)	10:38:39	3.7	Middle	2	1	28.57	8.09	27.90	92.7	6.5	2.5	8.1
HKLR	HY/2011/03 HY/2011/03	2024-09-16 2024-09-16	Mid-Ebb Mid-Ebb	Fine Fine	SR10B(N2) SR10B(N2)	10:39:15 10:38:28	3.7 6.4	Middle Bottom	2	2	28.58 28.52	8.10 8.08	27.87 28.04	91.2 90.8	6.3	2.4 3.0	7.7 7.5
HKLR	HY/2011/03 HY/2011/03	2024-09-16	Mid-Ebb	Fine	SR10B(N2) SR10B(N2)	10:38:28	6.4		3	2	28.52	8.08	28.04	90.8	6.3	3.1	7.5
HKLR	HY/2011/03 HY/2011/03	2024-09-16	Mid-Ebb	Fine	CS2(A)	12:45:44	1.0	Bottom Surface	3	1	28.46	8.15	27.14	94.7	6.6	3.2	8.0
HKLR	HY/2011/03	2024-09-16	Mid-Ebb	Fine	CS2(A)	12:45:08	1.0	Surface	1	2	28.46	8.15	27.19	95.2	6.7	3.1	7.5
HKLR	HY/2011/03	2024-09-16	Mid-Ebb	Fine	CS2(A)	12:44:56	3.4	Middle	2	1	28.40	8.15	27.59	93.3	6.5	3.4	8.4
HKLR	HY/2011/03	2024-09-16	Mid-Ebb	Fine	CS2(A)	12:45:32	3.4	Middle	2	2	28.39	8.14	27.59	93.0	6.5	3.5	7.8
HKLR	HY/2011/03	2024-09-16	Mid-Ebb	Fine	CS2(A)	12:44:45	5.8	Bottom	3	1	28.37	8.15	27.73	92.6	6.5	4.0	7.3
HKLR	HY/2011/03	2024-09-16	Mid-Ebb	Fine	CS2(A)	12:45:22	5.8	Bottom	3	2	28.39	8.14	27.72	92.7	6.5	4.2	11.8
HKLR HKLR	HY/2011/03 HY/2011/03	2024-09-16 2024-09-16	Mid-Ebb Mid-Fbb	Fine Fine	CS(Mf)5 CS(Mf)5	10:45:52	1.0 1.0	Surface Surface	1	2	28.74 28.72	8.09	27.48 27.50	92.2 92.6	6.4 6.4	2.0	5.0 5.1
HKLR	HY/2011/03	2024-09-16	Mid-Ebb	Fine	CS(Mf)5	10:45:36	6.3	Middle	2	1	28.51	8.07	28.09	89.8	6.2	2.2	5.7
HKLR	HY/2011/03	2024-09-16	Mid-Ebb	Fine	CS(Mf)5	10:44:55	6.3	Middle	2	2	28.52	8.06	28.06	90.7	6.3	2.3	5.4
HKLR	HY/2011/03	2024-09-16	Mid-Ebb	Fine	CS(Mf)5	10:44:44	11.5	Bottom	3	1	28.52	8.06	28.15	89.5	6.2	3.0	6.0
HKLR	HY/2011/03	2024-09-16	Mid-Ebb	Fine	CS(Mf)5	10:45:25	11.5	Bottom	3	2	28.50	8.07	28.17	89.3	6.2	3.1	5.8
HKLR	HY/2011/03	2024-09-16	Mid-Flood	Fine	IS5	18:42:51	1.0	Surface	1	1	28.54	8.11	26.76	93.0	6.6	2.6	5.3
HKLR HKLR	HY/2011/03	2024-09-16	Mid-Flood	Fine Fine	IS5	18:42:14	1.0	Surface Middle	2	2	28.51	8.10	26.78 26.97	93.3 92.7	6.6	2.6	5.7
HKLR	HY/2011/03 HY/2011/03	2024-09-16 2024-09-16	Mid-Flood Mid-Flood	Fine	IS5 IS5	18:42:04 18:42:37	4.3 4.3	Middle	2	2	28.39 28.40	8.09 8.09	26.97	92.7	6.6 6.5	3.1 3.0	6.4 6.6
HKLR	HY/2011/03	2024-09-16	Mid-Flood	Fine	IS5	18:41:55	7.6	Bottom	3	1	28.37	8.09	27.21	92.4	6.5	3.2	7.0
HKLR	HY/2011/03	2024-09-16	Mid-Flood	Fine	IS5	18:42:29	7.6	Bottom	3	2	28.38	8.08	27.22	92.1	6.5	3.2	6.7
HKLR	HY/2011/03	2024-09-16	Mid-Flood	Fine	IS(Mf)6	18:51:33	1.0	Surface	1	1	28.56	8.12	26.59	96.0	6.8	3.9	6.1
HKLR	HY/2011/03	2024-09-16	Mid-Flood	Fine	IS(Mf)6	18:51:51	1.0	Surface	1	2	28.52	8.11	26.83	97.0	6.9	3.8	6.4
HKLR	HY/2011/03	2024-09-16	Mid-Flood	Fine	IS(Mf)6	18:51:21	2.2	Bottom	3	1	28.48	8.14	26.81	94.2	6.7	4.3	5.6
HKLR HKLR	HY/2011/03 HY/2011/03	2024-09-16 2024-09-16	Mid-Flood Mid-Flood	Fine Fine	IS(Mf)6	18:51:41 19:01:35	2.2 1.0	Bottom Surface	3	1	28.51 28.52	8.12 8.12	26.90 26.78	95.0 97.0	6.7	4.2 2.6	5.2 5.4
HKLR	HY/2011/03 HY/2011/03	2024-09-16	Mid-Flood	Fine	IS7	19:01:33	1.0	Surface	1	2	28.51	8.12	26.85	95.4	6.7	2.8	5.0
HKLR	HY/2011/03	2024-09-16	Mid-Flood	Fine	IS7	19:01:09	2.3	Bottom	3	1	28.46	8.14	26.85	94.8	6.7	2.9	6.8
HKLR	HY/2011/03	2024-09-16	Mid-Flood	Fine	IS7	19:01:28	2.3	Bottom	3	2	28.49	8.12	26.89	94.8	6.7	2.7	4.8
HKLR	HY/2011/03	2024-09-16	Mid-Flood	Fine	IS8(N)	19:35:18	1.0	Surface	1	1	28.43	8.12	26.62	94.2	6.8	2.9	4.9
HKLR	HY/2011/03	2024-09-16	Mid-Flood	Fine	IS8(N)	19:35:37	1.0	Surface	1	2	28.42	8.12	26.62	94.7	6.8	2.8	5.2
HKLR	HY/2011/03	2024-09-16	Mid-Flood Mid-Flood	Fine	IS8(N)	19:35:28	2.9 2.9	Bottom	3	2	28.38	8.11	26.68	94.1	6.7	3.2	5.6
HKLR HKLR	HY/2011/03 HY/2011/03	2024-09-16 2024-09-16	Mid-Flood Mid-Flood	Fine Fine	IS8(N) IS(Mf)9	19:35:08 19:12:01	1.0	Bottom Surface	3	1	28.33 28.48	8.11 8.12	26.72 26.85	93.7 95.6	6.7 6.8	3.2 2.8	6.1 7.2
HKLR	HY/2011/03 HY/2011/03	2024-09-16	Mid-Flood	Fine	IS(Mf)9	19:12:01	1.0	Surface	1	2	28.47	8.12	26.86	94.7	6.7	2.7	6.8
HKLR	HY/2011/03	2024-09-16	Mid-Flood	Fine	IS(Mf)9	19:11:51	2.7	Bottom	3	1	28.46	8.12	26.87	94.1	6.6	3.0	5.0
HKLR	HY/2011/03	2024-09-16	Mid-Flood	Fine	IS(Mf)9	19:11:34	2.7	Bottom	3	2	28.42	8.13	26.93	93.6	6.6	3.0	5.6
HKLR	HY/2011/03	2024-09-16	Mid-Flood	Fine	IS10(N)	19:20:02	1.0	Surface	1	1	28.63	8.13	26.92	92.7	6.5	2.4	8.6
HKLR	HY/2011/03	2024-09-16	Mid-Flood	Fine	IS10(N)	19:19:23	1.0	Surface	1	2	28.62	8.13	26.94	92.3	6.4	2.5	9.0
HKLR	HY/2011/03 HY/2011/03	2024-09-16 2024-09-16	Mid-Flood Mid-Flood	Fine Fine	IS10(N)	19:19:10 19:19:47	5.4 5.4	Middle Middle	2	2	28.49 28.49	8.12 8.11	27.52 27.53	91.4 91.4	6.4	2.8	8.6 8.8
HKLR	HY/2011/03 HY/2011/03	2024-09-16	Mid-Flood Mid-Flood	Fine	IS10(N) IS10(N)	19:19:47	9.8	Bottom	3	1	28.49	8.11	27.53	91.4	6.4	3.0	8.8
HKLR	HY/2011/03 HY/2011/03	2024-09-16	Mid-Flood	Fine	IS10(N)	19:19:38	9.8	Bottom	3	2	28.51	8.11	27.59	91.4	6.4	2.9	8.3
HKLR	HY/2011/03	2024-09-16	Mid-Flood	Fine	SR3(N)	18:30:51	1.0	Surface	1	1	28.53	8.10	26.70	95.3	6.7	3.0	5.8
HKLR	HY/2011/03	2024-09-16	Mid-Flood	Fine	SR3(N)	18:31:09	1.0	Surface	1	2	28.54	8.11	26.74	96.7	6.8	3.2	5.2
HKLR	HY/2011/03	2024-09-16	Mid-Flood	Fine	SR3(N)	18:30:42	2.4	Bottom	3	1	28.50	8.11	26.84	94.4	6.6	3.3	6.4
HKLR	HY/2011/03	2024-09-16	Mid-Flood	Fine	SR3(N)	18:30:58	2.4	Bottom	3	2	28.53	8.11	26.68	94.9	6.7	3.1	6.5
HKLR	HY/2011/03	2024-09-16	Mid-Flood	Fine	SR4(N3)	19:26:19	1.0	Surface	1	1	28.40	8.12	26.63	96.5	6.9	2.6	6.1

Proiect	Works	Data (sasas mm dd)	Tide	Weather Condition	Station	Time	Depth, m	Level	Level Code	Replicate	Temperature, °C	На	Calinity and	DO, %	DO, mg/L	Turbidity, NTU	22 ma/1
HKI R	HY/2011/03	Date (yyyy-mm-dd) 2024-09-16	Mid-Flood	Fine	SR4(N3)	19:26:02	Depth, m 1.0	Surface	Level_Code	Replicate 2	28.49	8.12	Salinity, ppt 26.78	93.7	6.6	2.8	SS, mg/L 6.8
HKLR	HY/2011/03 HY/2011/03	2024-09-16	Mid-Flood	Fine	SR4(N3)	19:26:11	2.9	Bottom	3	1	28.37	8.12	26.69	94.8	6.8	2.9	5.3
HKLR			Mid-Flood	Fine	SR4(N3) SR4(N3)		2.9		3	2	28.37		26.87	94.8		2.9	5.6
HKLR	HY/2011/03	2024-09-16	Mid-Flood	Fine		19:25:53		Bottom	1	2		8.11			6.5		
HKLR	HY/2011/03 HY/2011/03	2024-09-16 2024-09-16	Mid-Flood	Fine	SR5(N) SR5(N)	19:11:41 19:11:02	1.0	Surface Surface	1	2	28.63 28.60	8.13 8.13	26.92 26.93	94.8 93.6	6.6 6.5	2.6 2.7	7.5 7.2
HKLR			Mid-Flood	Fine		19:11:02	4.6	Middle			28.50	8.13	26.93			2.7	6.6
HKLR	HY/2011/03	2024-09-16	Mid-Flood Mid-Flood		SR5(N)				2	1			27.45	92.1	6.4	2.9	
	HY/2011/03	2024-09-16		Fine	SR5(N)	19:11:30	4.6	Middle	2	2	28.51	8.11		91.9	6.4		7.0
HKLR HKLR	HY/2011/03	2024-09-16	Mid-Flood	Fine Fine	SR5(N)	19:11:19	8.2	Bottom	3	2	28.50	8.11	27.65	91.9	6.4	3.3	10.4
HKLR	HY/2011/03	2024-09-16 2024-09-16	Mid-Flood Mid-Flood	Fine Fine	SR5(N) SR10A(N)	19:10:38 20:11:55	8.2 1.0	Bottom Surface			28.50 28.68	8.12 8.13	27.66 27.85	91.8 93.6	6.4	3.3	6.1 8.4
HKLR	HY/2011/03 HY/2011/03	2024-09-16	Mid-Flood	Fine	SRIUA(N) SRIOA(N)	20:11:55	1.0		1	2	28.69	8.13	27.85	94.3	6.5 6.5	2.2	6.2
HKLR				Fine				Surface	2	1			27.85	94.3 89.9			
HKLR	HY/2011/03 HY/2011/03	2024-09-16 2024-09-16	Mid-Flood Mid-Flood	Fine	SR10A(N) SR10A(N)	20:11:38	6.7	Middle Middle	2	2	28.57 28.56	8.12 8.12	28.29	91.1	6.2	2.5 2.5	7.1 6.8
HKLR	HY/2011/03 HY/2011/03	2024-09-16	Mid-Flood	Fine	SR10A(N)	20:10:46	12.3	Bottom	3		28.57	8.13	28.32	90.4	6.3	2.5	7.6
HKLR	HY/2011/03 HY/2011/03	2024-09-16	Mid-Flood	Fine	SR10A(N)	20:10:35	12.3	Bottom	3	2	28.57	8.13	28.32	90.4	6.3	2.7	7.4
HKLR	HY/2011/03 HY/2011/03	2024-09-16	Mid-Flood	Fine	SR10B(N2)	20:22:13	1.0	Surface	1	1	28.69		27.89	91.0		2.1	7.4
HKLR	HY/2011/03 HY/2011/03	2024-09-16	Mid-Flood	Fine	SR10B(N2)	20:21:24	1.0	Surface	1	2	28.68	8.13 8.13	27.87	91.0	6.3 6.3	2.2	7.0
HKLR	HY/2011/03 HY/2011/03	2024-09-16	Mid-Flood	Fine	SR10B(N2)	20:21:51	3.7	Middle	2	1	28.60	8.12	28.11	89.9	6.2	2.5	6.1
HKLR	HY/2011/03 HY/2011/03	2024-09-16	Mid-Flood	Fine	SR10B(N2)	20:21:31	3.7	Middle	2	2	28.61	8.13	28.12	90.0	6.2	2.5	6.4
HKLR		2024-09-16	Mid-Flood	Fine	SR10B(N2) SR10B(N2)	20:21:14	6.4	Bottom	3	1	28.61	8.13	28.12	90.0	6.2	2.5	5.1
HKLR	HY/2011/03 HY/2011/03	2024-09-16	Mid-Flood	Fine	SR10B(N2)	20:21:37	6.4	Bottom	3	2	28.61	8.12	28.19	89.9	6.2	2.6	5.5
HKLR	HY/2011/03 HY/2011/03	2024-09-16	Mid-Flood	Fine	CS2(A)	18:17:05	1.0	Surface	1	1	28.55	8.12	27.03	96.9	6.8	3.0	7.4
HKLR	HY/2011/03 HY/2011/03	2024-09-16	Mid-Flood	Fine	CS2(A)	18:16:39	1.0	Surface	1	2	28.54	8.13	27.03	97.8	6.8	3.2	7.9
HKLR	HY/2011/03	2024-09-16	Mid-Flood	Fine	CS2(A)	18:16:56	3.4	Middle	2	1	28.45	8.11	27.60	94.5	6.6	3.5	7.4
HKLR	,,	2024-09-16	Mid-Flood	Fine	CS2(A)	18:16:56	3.4	Middle	2	2	28.45	8.11	27.59	95.4	6.7		7.4
HKLR	HY/2011/03 HY/2011/03	2024-09-16	Mid-Flood	Fine	CS2(A)	18:16:20	5.8	Bottom	3	1	28.44	8.11	27.77	94.5	6.6	3.5 4.2	6.4
HKLR	HY/2011/03 HY/2011/03	2024-09-16	Mid-Flood	Fine	CS2(A)	18:16:50	5.8	Bottom	3	2	28.46	8.10	27.73	94.3	6.6	4.1	6.8
HKLR	HY/2011/03 HY/2011/03	2024-09-16	Mid-Flood	Fine	CS(Mf)5	20:18:28	1.0	Surface	1	1	28.43	8.13	26.89	93.3	6.7	2.2	6.0
HKLR	HY/2011/03	2024-09-16	Mid-Flood	Fine	CS(Mf)5	20:19:06	1.0	Surface	1	2	28.43	8.12	26.91	92.9	6.6	2.1	6.4
HKLR	HY/2011/03 HY/2011/03	2024-09-16	Mid-Flood	Fine	CS(Mf)5	20:19:06	6.3	Middle	2	1	28.09	8.09	27.68	89.7	6.4	3.0	5.4
HKLR	HY/2011/03 HY/2011/03	2024-09-16	Mid-Flood	Fine	CS(Mf)5	20:18:16	6.3	Middle	2	2	28.08	8.09	27.67	90.3	6.5	3.1	5.7
HKLR	HY/2011/03	2024-09-16	Mid-Flood	Fine	CS(Mf)5	20:18:43	11.6	Bottom	3	1	28.09	8.10	27.45	89.1	6.4	3.6	5.3
HKLR	HY/2011/03	2024-09-16	Mid-Flood	Fine	CS(Mf)5	20:16:25	11.6	Bottom	3	2	28.07	8.10	27.75	88.5	6.3	3.4	5.5
HKLR	HY/2011/03	2024-09-18	Mid-Ebb	Sunny	IS5	11:58:21	1.0	Surface	1	1	28.60	7.93	26.82	83.5	6.0	3.2	4.7
HKLR	HY/2011/03	2024-09-18	Mid-Ebb	Sunny	IS5	11:59:06	1.0	Surface	1	2	28.68	7.93	26.86	82.9	6.0	3.2	4.4
HKLR	HY/2011/03	2024-09-18	Mid-Ebb	Sunny	IS5	11:58:11	4.3	Middle	2	1	28.75	7.92	27.32	83.2	6.0	3.1	5.6
HKLR	HY/2011/03	2024-09-18	Mid-Fbb	Sunny	IS5	11:58:46	4.3	Middle	2	2	28.63	7.95	27.37	82.2	5.9	3.1	5.2
HKLR	HY/2011/03	2024-09-18	Mid-Ebb	Sunny	IS5	11:57:54	7.6	Bottom	3	1	28.72	7.93	27.34	83.2	6.0	3.2	3.2
HKLR	HY/2011/03	2024-09-18	Mid-Ebb	Sunny	IS5	11:58:35	7.6	Bottom	3	2	28.67	7.94	27.36	82.1	5.9	3.1	5.0
HKLR	HY/2011/03	2024-09-18	Mid-Ebb	Sunny	IS(Mf)6	12:06:57	1.0	Surface	1	1	28.65	7.94	26.77	83.8	6.0	3.1	4.0
HKLR	HY/2011/03	2024-09-18	Mid-Ebb	Sunny	IS(Mf)6	12:07:20	1.0	Surface	1	2	28.64	7.94	26.76	84.1	6.0	3.2	4.5
HKLR	HY/2011/03	2024-09-18	Mid-Ebb	Sunny	IS(Mf)6	12:06:40	2.2	Bottom	3	1	28.62	7.94	27.00	83.7	6.0	3.1	3.1
HKLR	HY/2011/03	2024-09-18	Mid-Ebb	Sunny	IS(Mf)6	12:07:09	2.2	Bottom	3	2	28.59	7.94	26.97	83.4	6.0	3.2	3.7
HKLR	HY/2011/03	2024-09-18	Mid-Ebb	Sunny	IS7	12:17:36	1.0	Surface	1	1	28.73	7.95	26.89	82.8	6.0	3.3	4.0
HKLR	HY/2011/03	2024-09-18	Mid-Ebb	Sunny	IS7	12:17:51	1.0	Surface	1	2	28.70	7.96	26.85	83.2	6.0	3.4	4.6
HKLR	HY/2011/03	2024-09-18	Mid-Fbb	Sunny	IS7	12:17:20	2.0	Bottom	3	1	28.50	7.94	27.13	82.5	5.9	3.3	5.1
HKLR	HY/2011/03	2024-09-18	Mid-Ebb	Sunny	IS7	12:17:44	2.0	Bottom	3	2	28.77	7.95	27.12	82.9	6.0	3.3	4.9
HKLR	HY/2011/03	2024-09-18	Mid-Ebb	Sunny	IS8(N)	12:48:52	1.0	Surface	1	1	28.60	7.95	26.93	84.4	6.1	3.3	4.5
HKLR	HY/2011/03	2024-09-18	Mid-Ebb	Sunny	IS8(N)	12:49:16	1.0	Surface	1	2	28.60	7.95	26.92	84.2	6.0	3.4	4.0
HKLR	HY/2011/03	2024-09-18	Mid-Ebb	Sunny	IS8(N)	12:48:35	3.0	Bottom	3	1	28.46	7.94	27.19	84.2	6.0	3.3	5.1
HKLR	HY/2011/03	2024-09-18	Mid-Ebb	Sunny	IS8(N)	12:49:04	3.0	Bottom	3	2	28.50	7.94	27.13	84.1	6.0	3.3	5.5
HKLR	HY/2011/03	2024-09-18	Mid-Ebb	Sunny	IS(Mf)9	12:25:41	1.0	Surface	1	1	28.69	7.95	26.77	84.3	6.1	3.4	4.9
HKLR	HY/2011/03	2024-09-18	Mid-Ebb	Sunny	IS(Mf)9	12:26:19	1.0	Surface	1	2	28.67	7.95	26.82	84.2	6.1	3.3	5.5
HKLR	HY/2011/03	2024-09-18	Mid-Ebb	Sunny	IS(Mf)9	12:25:31	2.6	Bottom	3	1	28.67	7.94	26.89	84.1	6.1	3.4	3.5
HKLR	HY/2011/03	2024-09-18	Mid-Ebb	Sunny	IS(Mf)9	12:25:49	2.6	Bottom	3	2	28.64	7.95	26.98	84.1	6.1	3.3	3.9
HKLR	HY/2011/03	2024-09-18	Mid-Ebb	Fine	IS10(N)	12:44:38	1.0	Surface	1	1	28.83	8.11	26.99	91.8	6.3	2.8	4.8
HKLR	HY/2011/03	2024-09-18	Mid-Ebb	Fine	IS10(N)	12:43:58	1.0	Surface	1	2	28.81	8.11	27.01	91.2	6.3	2.8	5.2
HKLR	HY/2011/03	2024-09-18	Mid-Ebb	Fine	IS10(N)	12:43:45	5.4	Middle	2	1	28.68	8.09	27.66	90.5	6.2	3.1	4.2
HKLR	HY/2011/03	2024-09-18	Mid-Ebb	Fine	IS10(N)	12:44:23	5.4	Middle	2	2	28.69	8.09	27.67	90.4	6.2	3.0	4.7
HKLR	HY/2011/03	2024-09-18	Mid-Ebb	Fine	IS10(N)	12:43:35	9.7	Bottom	3	1	28.70	8.10	27.71	90.6	6.2	3.3	3.9
HKLR	HY/2011/03	2024-09-18	Mid-Ebb	Fine	IS10(N)	12:44:13	9.7	Bottom	3	2	28.71	8.09	27.71	90.3	6.2	3.3	4.2
HKLR	HY/2011/03	2024-09-18	Mid-Ebb	Sunny	SR3(N)	11:46:23	1.0	Surface	1	1	28.79	7.94	26.79	86.8	6.2	3.4	3.8
HKLR	HY/2011/03	2024-09-18	Mid-Ebb	Sunny	SR3(N)	11:46:46	1.0	Surface	1	2	28.78	7.94	26.79	85.6	6.1	3.4	4.3
HKLR	HY/2011/03	2024-09-18	Mid-Ebb	Sunny	SR3(N)	11:46:07	2.0	Bottom	3	1	28.76	7.93	27.05	85.8	6.2	3.4	3.6
HKLR	HY/2011/03	2024-09-18	Mid-Ebb	Sunny	SR3(N)	11:46:30	2.0	Bottom	3	2	28.73	7.94	26.96	85.6	6.1	3.3	3.1
HKLR	HY/2011/03	2024-09-18	Mid-Ebb	Sunny	SR4(N3)	12:40:29	1.0	Surface	1	1	28.63	7.95	26.81	82.5	6.0	3.2	5.0
HKLR	HY/2011/03	2024-09-18	Mid-Ebb	Sunny	SR4(N3)	12:41:00	1.0	Surface	1	2	28.70	7.95	26.81	81.8	5.9	3.1	4.6
HKLR	HY/2011/03	2024-09-18	Mid-Ebb	Sunny	SR4(N3)	12:40:08	2.8	Bottom	3	1	28.52	7.95	26.96	82.2	5.9	3.1	5.4
HKLR	HY/2011/03	2024-09-18	Mid-Ebb	Sunny	SR4(N3)	12:40:39	2.8	Bottom	3	2	28.53	7.95	27.00	82.6	6.0	3.2	3.4

Project	Works	Date (yyyy-mm-dd)	Tide	Weather Condition	Station	Time	Depth, m	Level	Level_Code	Replicate	Temperature, °C	pН	Salinity, ppt	DO, %	DO, mg/L	Turbidity, NTU	SS, mg/L
HKLR	HY/2011/03	2024-09-18	Mid-Ebb	Fine	SR5(N)	12:35:22	1.0	Surface	1	1	28.82	8.11	26.98	92.7	6.4	2.8	3.5
HKLR	HY/2011/03	2024-09-18	Mid-Ebb	Fine	SR5(N)	12:34:41	1.0	Surface	1	2	28.79	8.11	27.00	91.9	6.3	2.8	3.1
HKLR	HY/2011/03	2024-09-18	Mid-Ebb	Fine	SR5(N)	12:35:10	4.8	Middle	2	1	28.70	8.09	27.59	90.7	6.2	3.0	4.0
HKLR	HY/2011/03	2024-09-18	Mid-Ebb	Fine	SR5(N)	12:34:28	4.8	Middle	2	2	28.69	8.10	27.58	90.8	6.2	3.0	3.7
HKLR	HY/2011/03	2024-09-18	Mid-Ebb	Fine	SR5(N)	12:34:59	8.5	Bottom	3	1	28.70	8.09	27.74	90.9	6.2	3.4	4.3
HKLR	HY/2011/03	2024-09-18	Mid-Ebb	Fine	SR5(N)	12:34:16	8.5	Bottom	3	2	28.69	8.09	27.75	91.0	6.2	3.4	4.9
HKLR HKLR	HY/2011/03 HY/2011/03	2024-09-18 2024-09-18	Mid-Ebb Mid-Ebb	Fine Fine	SR10A(N) SR10A(N)	13:38:49	1.0	Surface Surface	1	2	28.80 28.81	8.11 8.12	27.90 27.90	92.1 92.0	6.3	2.4	4.4
HKLR	HY/2011/03 HY/2011/03	2024-09-18	Mid-Ebb	Fine	SR10A(N)	13:38:04	6.8	Middle	2	1	28.70	8.12	28.32	92.0 88.8	6.1	2.6	3.5
HKLR	HY/2011/03	2024-09-18	Mid-Ebb	Fine	SR10A(N)	13:37:44	6.8	Middle	2	2	28.69	8.10	28.36	89.6	6.1	2.6	3.8
HKLR	HY/2011/03	2024-09-18	Mid-Ebb	Fine	SR10A(N)	13:37:44	12.5	Bottom	3	1	28.70	8.11	28.38	89.3	6.1	2.8	3.6
HKLR	HY/2011/03	2024-09-18	Mid-Fbb	Fine	SR10A(N)	13:38:21	12.5	Bottom	3	2	28.71	8.10	28.32	89.2	6.1	2.8	3.2
HKLR	HY/2011/03	2024-09-18	Mid-Ebb	Fine	SR10B(N2)	13:48:29	1.0	Surface	1	1	28.81	8.11	27.92	90.0	6.1	2.4	4.6
HKLR	HY/2011/03	2024-09-18	Mid-Ebb	Fine	SR10B(N2)	13:49:12	1.0	Surface	1	2	28.81	8.11	27.96	90.1	6.2	2.3	4.3
HKLR	HY/2011/03	2024-09-18	Mid-Ebb	Fine	SR10B(N2)	13:48:18	3.7	Middle	2	1	28.74	8.11	28.19	89.1	6.1	2.7	5.0
HKLR	HY/2011/03	2024-09-18	Mid-Ebb	Fine	SR10B(N2)	13:48:56	3.7	Middle	2	2	28.73	8.10	28.16	89.1	6.1	2.7	5.5
HKLR	HY/2011/03	2024-09-18	Mid-Ebb	Fine	SR10B(N2)	13:48:07	6.4	Bottom	3	1	28.74	8.11	28.25	89.2	6.1	2.9	5.9
HKLR	HY/2011/03	2024-09-18	Mid-Ebb	Fine	SR10B(N2)	13:48:43	6.4	Bottom	3	2	28.74	8.10	28.23	89.2	6.1	2.8	5.5
HKLR	HY/2011/03	2024-09-18	Mid-Ebb	Fine	CS2(A)	11:41:52	1.0	Surface	1	1	28.75	8.11	27.07	95.5	6.6	3.0	3.3
HKLR	HY/2011/03	2024-09-18	Mid-Ebb	Fine	CS2(A)	11:42:30	1.0	Surface	1	2	28.77	8.11	27.04	94.6	6.5	2.9	3.0
HKLR	HY/2011/03	2024-09-18	Mid-Ebb	Fine	CS2(A)	11:41:40	3.4	Middle	2	1	28.67	8.10	27.60	93.3	6.4	3.3	3.5
HKLR	HY/2011/03	2024-09-18	Mid-Ebb	Fine	CS2(A)	11:42:16	3.4	Middle	2	2	28.67	8.10	27.62	92.6	6.4	3.3	3.8
HKLR	HY/2011/03	2024-09-18	Mid-Ebb	Fine	CS2(A)	11:41:30	5.8	Bottom	3	1	28.66	8.10	27.79	92.8	6.4	3.8	3.9
HKLR	HY/2011/03	2024-09-18	Mid-Ebb	Fine	CS2(A)	11:42:07	5.8	Bottom	3	2	28.68	8.09	27.76	92.6	6.4	3.7	4.2
HKLR	HY/2011/03	2024-09-18	Mid-Ebb	Sunny	CS(Mf)5	13:31:10	1.0	Surface	1	1	28.69	7.95	26.90	84.5	6.1	3.3	3.8
HKLR	HY/2011/03	2024-09-18	Mid-Ebb	Sunny	CS(Mf)5	13:31:52	1.0	Surface	1	1	28.62	7.96	26.77	84.5	6.1	3.3	4.2
HKLR HKLR	HY/2011/03 HY/2011/03	2024-09-18 2024-09-18	Mid-Ebb Mid-Fbb	Sunny	CS(Mf)5 CS(Mf)5	13:30:53 13:31:38	5.8 5.8	Middle Middle	2	2	28.41 28.40	7.95 7.95	27.38 27.37	84.4 82.8	6.1 6.0	3.2 3.3	4.6 4.9
				Sunny													
HKLR HKLR	HY/2011/03 HY/2011/03	2024-09-18 2024-09-18	Mid-Ebb Mid-Ebb	Sunny Sunny	CS(Mf)5 CS(Mf)5	13:30:34 13:31:20	10.6 10.6	Bottom Bottom	3	2	28.44 28.42	7.95 7.95	27.36 27.31	84.3 82.2	6.1 5.9	3.2 3.3	5.2 5.6
HKLR	HY/2011/03	2024-09-18	Mid-Flood	Cloudy	IS5	07:00:38	1.0	Surface	1	1	28.79	7.93	26.85	84.7	6.1	3.2	4.8
HKLR	HY/2011/03	2024-09-18	Mid-Flood	Cloudy	IS5	07:00:38	1.0	Surface	1	2	28.71	7.94	26.75	83.1	6.0	3.2	5.3
HKLR	HY/2011/03	2024-09-18	Mid-Flood	Cloudy	IS5	07:00:18	4.2	Middle	2	1	28.51	7.93	27.30	84.2	6.0	3.3	5.7
HKLR	HY/2011/03	2024-09-18	Mid-Flood	Cloudy	IS5	07:01:02	4.2	Middle	2	2	28.51	7.93	27.31	82.9	6.0	3.3	6.1
HKLR	HY/2011/03	2024-09-18	Mid-Flood	Cloudy	IS5	07:00:00	7.4	Bottom	3	1	28.52	7.93	27.35	82.9	6.0	3.3	6.6
HKLR	HY/2011/03	2024-09-18	Mid-Flood	Cloudy	IS5	07:00:50	7.4	Bottom	3	2	28.53	7.93	27.35	82.1	5.9	3.3	6.3
HKLR	HY/2011/03	2024-09-18	Mid-Flood	Cloudy	IS(Mf)6	06:49:47	1.0	Surface	1	1	28.38	7.98	26.73	83.9	6.0	3.1	4.6
HKLR	HY/2011/03	2024-09-18	Mid-Flood	Cloudy	IS(Mf)6	06:50:10	1.0	Surface	1	2	28.37	7.98	26.72	83.7	6.0	3.2	4.0
HKLR	HY/2011/03	2024-09-18	Mid-Flood	Cloudy	IS(Mf)6	06:49:34	2.2	Bottom	3	1	28.36	7.97	27.05	83.8	6.0	3.1	8.1
HKLR	HY/2011/03	2024-09-18	Mid-Flood	Cloudy	IS(Mf)6	06:50:00	2.2	Bottom	3	2	28.37	7.97	27.00	83.5	6.0	3.2	5.4
HKLR	HY/2011/03	2024-09-18	Mid-Flood	Cloudy	IS7	06:41:17	1.0	Surface	1	1	28.64	8.00	26.74	84.4	6.1	3.2	6.0
HKLR	HY/2011/03	2024-09-18	Mid-Flood	Cloudy	IS7	06:41:44	1.0	Surface	1	2	28.39	8.00	26.71	84.2	6.1	3.3	6.5
HKLR	HY/2011/03	2024-09-18	Mid-Flood	Cloudy	IS7	06:40:53	2.0	Bottom	3	1	28.56	7.99	26.94	84.3	6.1	3.2	5.4
HKLR	HY/2011/03	2024-09-18	Mid-Flood	Cloudy	IS7	06:41:27	2.0	Bottom	3	2	28.55	8.00	27.00	84.0	6.0	3.2	5.8
HKLR	HY/2011/03	2024-09-18	Mid-Flood	Cloudy	IS8(N)	06:09:46	1.0	Surface	1	1	28.65	8.01	26.71	83.7	6.0	3.5	4.5
HKLR	HY/2011/03	2024-09-18	Mid-Flood	Cloudy	IS8(N)	06:10:12	1.0	Surface	1	2	28.67	8.01	26.82	83.6	6.0	3.5	4.7
HKLR	HY/2011/03	2024-09-18	Mid-Flood	Cloudy	IS8(N)	06:09:30	3.2	Bottom	3	1	28.65	8.00	27.03	83.6	6.0	3.5	10.1
HKLR	HY/2011/03	2024-09-18	Mid-Flood	Cloudy	IS8(N)	06:09:56	3.2	Bottom	3 1	1	28.60	8.00	27.07	83.4	6.0	3.5	5.0
HKLR HKLR	HY/2011/03 HY/2011/03	2024-09-18 2024-09-18	Mid-Flood Mid-Flood	Cloudy	IS(Mf)9 IS(Mf)9	06:31:21 06:31:44	1.0 1.0	Surface Surface	1	2	28.67 28.58	8.00	26.79 26.76	83.9 83.7	6.0	3.2 3.3	4.3 4.8
HKLR	HY/2011/03 HY/2011/03	2024-09-18	Mid-Flood	Cloudy	IS(Mf)9	06:31:44	2.6	Bottom	3	1	28.61	7.99	27.07	83.7	6.0	3.3	5.0
HKLR	HY/2011/03 HY/2011/03	2024-09-18	Mid-Flood	Cloudy	IS(Mf)9	06:30:37	2.6	Bottom	3	2	28.51	7.99	27.02	83.6	6.0	3.3	5.6
HKLR	HY/2011/03	2024-09-18	Mid-Flood	Fine	IS10(N)	06:00:23	1.0	Surface	1	1	28.71	8.12	27.02	91.9	6.3	2.6	4.4
HKLR	HY/2011/03	2024-09-18	Mid-Flood	Fine	IS10(N)	06:01:01	1.0	Surface	1	2	28.72	8.12	27.29	92.1	6.3	2.6	4.5
HKLR	HY/2011/03	2024-09-18	Mid-Flood	Fine	IS10(N)	06:00:49	5.4	Middle	2	1	28.64	8.10	27.71	90.1	6.2	3.0	4.8
HKLR	HY/2011/03	2024-09-18	Mid-Flood	Fine	IS10(N)	06:00:09	5.4	Middle	2	2	28.64	8.10	27.71	90.2	6.2	3.0	5.2
HKLR	HY/2011/03	2024-09-18	Mid-Flood	Fine	IS10(N)	06:00:38	9.7	Bottom	3	1	28.65	8.10	27.73	90.4	6.2	3.3	5.5
HKLR	HY/2011/03	2024-09-18	Mid-Flood	Fine	IS10(N)	05:59:54	9.7	Bottom	3	2	28.65	8.10	27.73	90.5	6.2	3.2	5.8
HKLR	HY/2011/03	2024-09-18	Mid-Flood	Cloudy	SR3(N)	07:09:20	1.0	Surface	1	1	28.47	7.94	26.72	84.9	6.1	3.3	4.2
HKLR	HY/2011/03	2024-09-18	Mid-Flood	Cloudy	SR3(N)	07:09:52	1.0	Surface	1	2	28.57	7.94	26.76	84.7	6.1	3.3	3.7
HKLR	HY/2011/03	2024-09-18	Mid-Flood	Cloudy	SR3(N)	07:08:49	2.2	Bottom	3	1	28.49	7.94	26.87	84.5	6.1	3.3	4.9
HKLR	HY/2011/03	2024-09-18	Mid-Flood	Cloudy	SR3(N)	07:09:33	2.2	Bottom	3	2	28.55	7.95	27.04	84.7	6.1	3.4	4.6
HKLR	HY/2011/03	2024-09-18	Mid-Flood	Cloudy	SR4(N3)	06:18:26	1.0	Surface	1	1	28.68	7.93	26.77	83.4	6.0	3.1	4.6
HKLR	HY/2011/03	2024-09-18	Mid-Flood	Cloudy	SR4(N3)	06:18:53	1.0	Surface	1	2	28.67	7.93	26.72	83.4	6.0	3.2	4.2
HKLR	HY/2011/03	2024-09-18	Mid-Flood	Cloudy	SR4(N3)	06:18:11	3.0	Bottom	3	1	28.55	7.92	27.06	83.0	6.0	3.1	4.7
HKLR	HY/2011/03	2024-09-18	Mid-Flood	Cloudy	SR4(N3)	06:18:36	3.0	Bottom	3	2	28.60	7.92	27.07	83.3	6.0	3.1	5.1
HKLR	HY/2011/03	2024-09-18	Mid-Flood	Fine	SR5(N)	06:10:07	1.0	Surface	1	1	28.72	8.12	27.29	90.9	6.2	2.6	3.6
HKLR	HY/2011/03	2024-09-18	Mid-Flood	Fine	SR5(N)	06:10:51	1.0	Surface	1	2	28.71	8.12	27.29	91.2	6.3	2.6	3.1
HKLR	HY/2011/03	2024-09-18	Mid-Flood	Fine	SR5(N)	06:09:53	4.8	Middle	2	1	28.65	8.10	27.64	89.9	6.2	2.9	4.2

Project	Works	Data (vavav mm dd)	Tide	Weather Condition	Station	Time	Depth, m	Level	Level Code	Replicate	Temperature, °C	На	Salinity, ppt	DO, %	DO, mg/L	Turbidity, NTU	SS, mg/L
HKLR	HY/2011/03	Date (yyyy-mm-dd) 2024-09-18	Mid-Flood	Fine	SR5(N)	06:10:37	4.8	Middle	2	replicate 2	28.66	8.10	27.63	90.1	6.2	2.8	3.9
HKLR	HY/2011/03	2024-09-18	Mid-Flood	Fine	SR5(N)	06:10:24	8.5	Bottom	3	1	28.65	8.10	27.72	90.0	6.2	3.4	5.9
HKLR	HY/2011/03	2024-09-18	Mid-Flood	Fine	SR5(N)	06:09:41	8.5	Bottom	3	2	28.64	8.10	27.74	90.1	6.2	3.2	5.6
HKLR	HY/2011/03	2024-09-18	Mid-Flood	Fine	SR10A(N)	05:08:44	1.0	Surface	1	1	28.80	8.11	27.49	90.0	6.2	2.2	3.3
HKLR	HY/2011/03	2024-09-18	Mid-Flood	Fine	SR10A(N)	05:08:04	1.0	Surface	1	2	28.81	8.11	27.48	89.9	6.2	2.3	3.8
HKLR	HY/2011/03	2024-09-18	Mid-Flood	Fine	SR10A(N)	05:07:51	6.8	Middle	2	1	28.70	8.08	27.92	88.9	6.1	2.4	4.7
HKLR	HY/2011/03	2024-09-18	Mid-Flood	Fine	SR10A(N)	05:08:28	6.8	Middle	2	2	28.70	8.08	27.94	88.5	6.1	2.4	4.9
HKLR	HY/2011/03	2024-09-18	Mid-Flood	Fine	SR10A(N)	05:07:40	12.5	Bottom	3	1	28.70	8.09	27.97	89.0	6.1	2.9	5.5
HKLR	HY/2011/03	2024-09-18	Mid-Flood	Fine	SR10A(N)	05:08:19	12.5	Bottom	3	2	28.72	8.09	27.97	88.8	6.1	2.9	6.0
HKLR	HY/2011/03	2024-09-18	Mid-Flood	Fine	SR10B(N2)	04:58:26	1.0	Surface	1	1	28.81	8.10	27.47	95.3	6.5	2.2	4.5
HKLR	HY/2011/03	2024-09-18	Mid-Flood	Fine	SR10B(N2)	04:57:46	1.0	Surface	1	2	28.81	8.09	27.45	94.4	6.5	2.4	7.3
HKLR	HY/2011/03	2024-09-18	Mid-Flood	Fine	SR10B(N2)	04:57:33	3.8	Middle	2	1	28.73	8.08	27.78	92.0	6.3	2.5	2.7
HKLR	HY/2011/03	2024-09-18	Mid-Flood	Fine	SR10B(N2)	04:58:13	3.8	Middle	2	2	28.74	8.09	27.77	90.6	6.2	2.4	4.2
HKLR	HY/2011/03	2024-09-18	Mid-Flood	Fine	SR10B(N2)	04:58:00	6.5	Bottom	3	1	28.73	8.07	27.88	90.1	6.2	2.9	4.3
HKLR	HY/2011/03	2024-09-18	Mid-Flood	Fine	SR10B(N2)	04:57:20	6.5	Bottom	3	2	28.67	8.07	27.90	90.0	6.2	2.8	5.7
HKLR	HY/2011/03	2024-09-18	Mid-Flood	Fine	CS2(A)	07:02:15	1.0	Surface	1	1	28.69	8.13	27.29	92.5	6.4	3.1	3.6
HKLR	HY/2011/03	2024-09-18	Mid-Flood	Fine	CS2(A)	07:01:37	1.0	Surface	1	2	28.69	8.13	27.31	92.7	6.4	3.0	3.2
HKLR	HY/2011/03	2024-09-18	Mid-Flood	Fine	CS2(A)	07:01:24	3.4	Middle	2	1	28.65	8.12	27.59	91.4	6.3	3.3	3.8
HKLR	HY/2011/03	2024-09-18	Mid-Flood	Fine	CS2(A)	07:02:02	3.4	Middle	2	2	28.63	8.11	27.61	91.3	6.3	3.3	4.2
HKLR	HY/2011/03	2024-09-18	Mid-Flood	Fine	CS2(A)	07:01:12	5.8	Bottom	3	1	28.62	8.12	27.71	91.1	6.3	3.7	4.9
HKLR	HY/2011/03	2024-09-18	Mid-Flood	Fine	CS2(A)	07:01:51	5.8	Bottom	3	2	28.64	8.11	27.71	91.2	6.3	3.8	5.4
HKLR HKLR	HY/2011/03 HY/2011/03	2024-09-18 2024-09-18	Mid-Flood Mid-Flood	Fine Fine	CS(Mf)5 CS(Mf)5	05:25:53	1.0	Surface Surface	1	2	28.64 28.63	7.98 8.01	26.68 26.73	86.0 84.2	6.2	3.4 3.4	4.4 4.6
HKLR	HY/2011/03 HY/2011/03	2024-09-18	Mid-Flood	Fine	CS(Mf)5	05:26:45	6.0	Middle	2	1	28.63	7.96	26.73	84.1	6.1	3.4	3.2
HKLR	HY/2011/03 HY/2011/03	2024-09-18	Mid-Flood	Fine	CS(Mf)5	05:25:37	6.0	Middle	2	2	28.55	7.96	27.35	82.8	6.0	3.4	3.4
HKLR	HY/2011/03 HY/2011/03	2024-09-18	Mid-Flood	Fine	CS(Mf)5	05:25:13	11.0	Bottom	3	1	28.53	7.95	27.40	84.1	6.1	3.5	5.6
HKLR	HY/2011/03	2024-09-18	Mid-Flood	Fine	CS(Mf)5	05:26:10	11.0	Bottom	3	2	28.51	7.98	27.34	82.4	5.9	3.4	5.9
HKLR	HY/2011/03	2024-09-20	Mid-Fbb	Sunny	IS5	13:11:21	1.0	Surface	1	1	28.74	7.95	27.01	79.3	5.9	3.3	4.6
HKLR	HY/2011/03	2024-09-20	Mid-Ebb	Sunny	IS5	13:12:06	1.0	Surface	1	2	28.82	7.95	26.97	79.9	5.9	3.3	4.3
HKLR	HY/2011/03	2024-09-20	Mid-Ebb	Sunny	IS5	13:11:11	4.2	Middle	2	1	28.89	7.97	27.52	78.6	5.8	3.2	4.9
HKLR	HY/2011/03	2024-09-20	Mid-Ebb	Sunny	IS5	13:11:44	4.2	Middle	2	2	28.77	7.94	27.47	79.6	5.9	3.2	5.4
HKLR	HY/2011/03	2024-09-20	Mid-Ebb	Sunny	IS5	13:10:52	7.4	Bottom	3	1	28.86	7.96	27.51	78.5	5.8	3.2	6.7
HKLR	HY/2011/03	2024-09-20	Mid-Ebb	Sunny	IS5	13:11:35	7.4	Bottom	3	2	28.81	7.95	27.49	79.6	5.9	3.3	6.3
HKLR	HY/2011/03	2024-09-20	Mid-Ebb	Sunny	IS(Mf)6	13:19:57	1.0	Surface	1	1	28.74	7.97	27.12	80.8	6.0	3.4	4.8
HKLR	HY/2011/03	2024-09-20	Mid-Ebb	Sunny	IS(Mf)6	13:20:26	1.0	Surface	1	2	28.74	7.97	27.11	80.6	6.0	3.5	4.7
HKLR	HY/2011/03	2024-09-20	Mid-Ebb	Sunny	IS(Mf)6	13:19:40	2.1	Bottom	3	1	28.60	7.96	27.38	80.6	6.0	3.4	5.2
HKLR	HY/2011/03	2024-09-20	Mid-Ebb	Sunny	IS(Mf)6	13:20:08	2.1	Bottom	3	2	28.64	7.96	27.32	80.5	6.0	3.4	5.2
HKLR	HY/2011/03	2024-09-20	Mid-Ebb	Sunny	IS7	13:29:36	1.0	Surface	1	1	28.79	7.96	26.96	80.2	5.9	3.2	4.0
HKLR	HY/2011/03	2024-09-20	Mid-Ebb	Sunny	IS7	13:29:55	1.0	Surface	1	2	28.78	7.96	26.95	80.5	6.0	3.3	4.3
HKLR	HY/2011/03	2024-09-20	Mid-Ebb	Sunny	IS7	13:29:20	2.0	Bottom	3	1	28.76	7.96	27.19	80.1	5.9	3.2	5.2
HKLR	HY/2011/03	2024-09-20	Mid-Ebb	Sunny	IS7	13:29:43	2.0	Bottom	3	2	28.73	7.96	27.16	79.8	5.9	3.3	4.6
HKLR	HY/2011/03	2024-09-20	Mid-Ebb	Sunny	IS8(N)	14:01:34	1.0	Surface	1	1	28.75	7.96	27.00	79.0	5.9	3.3	6.7
HKLR	HY/2011/03	2024-09-20	Mid-Ebb	Sunny	IS8(N)	14:01:57	1.0	Surface	1	2	28.82	7.96	27.00	78.3	5.8	3.2	6.8
HKLR	HY/2011/03	2024-09-20	Mid-Ebb	Sunny	IS8(N)	14:01:16	2.9	Bottom	3	1	28.64	7.96	27.15	78.7	5.9	3.2	5.7
HKLR	HY/2011/03	2024-09-20	Mid-Ebb	Sunny	IS8(N)	14:01:46	2.9	Bottom	3	2	28.65	7.96	27.19	79.1	5.9	3.3	5.7
HKLR	HY/2011/03 HY/2011/03	2024-09-20 2024-09-20	Mid-Ebb Mid-Ebb	Sunny	IS(Mf)9 IS(Mf)9	13:37:35 13:38:09	1.0	Surface Surface	1	2	28.85 28.82	7.97 7.98	27.08 27.04	79.2 79.6	5.9 5.9	3.4 3.5	8.3 7.8
HKLR	HY/2011/03 HY/2011/03	2024-09-20	Mid-Ebb	Sunny	IS(Mf)9	13:38:09	2.5	Bottom	3	1	28.62	7.98	27.04	78.9	5.9	3.5	7.8 6.6
HKLR	HY/2011/03 HY/2011/03	2024-09-20	Mid-Ebb	Sunny Sunny	IS(Mf)9	13:37:26	2.5	Bottom	3	2	28.89	7.96	27.32	78.9	5.9	3.4	6.1
HKLR	HY/2011/03 HY/2011/03	2024-09-20	Mid-Ebb	Sunny	IS10(N)	13:57:44	1.0	Surface	1	1	28.89	7.97	27.31	79.3	6.0	3.4	4.3
HKLR	HY/2011/03 HY/2011/03	2024-09-20	Mid-Ebb	Sunny	IS10(N)	13:51:48	1.0	Surface	1	2	29.29	7.97	28.65	78.4	6.0	3.2	4.3
HKLR	HY/2011/03	2024-09-20	Mid-Ebb	Sunny	IS10(N)	13:51:36	4.8	Middle	2	1	29.00	7.97	28.68	78.6	6.0	3.4	5.1
HKLR	HY/2011/03	2024-09-20	Mid-Ebb	Sunny	IS10(N)	13:52:19	4.8	Middle	2	2	28.98	7.97	28.67	78.1	6.0	3.3	5.0
HKLR	HY/2011/03	2024-09-20	Mid-Ebb	Sunny	IS10(N)	13:51:24	8.6	Bottom	3	1	29.06	7.97	28.20	77.9	5.9	3.4	5.8
HKLR	HY/2011/03	2024-09-20	Mid-Ebb	Sunny	IS10(N)	13:52:11	8.6	Bottom	3	2	28.99	7.97	28.23	77.8	5.9	3.3	5.4
HKLR	HY/2011/03	2024-09-20	Mid-Ebb	Sunny	SR3(N)	12:58:07	1.0	Surface	1	1	28.61	7.96	26.87	81.3	6.0	3.4	6.9
HKLR	HY/2011/03	2024-09-20	Mid-Ebb	Sunny	SR3(N)	12:58:31	1.0	Surface	1	2	28.64	7.96	26.91	81.1	6.0	3.4	6.2
HKLR	HY/2011/03	2024-09-20	Mid-Ebb	Sunny	SR3(N)	12:57:53	2.0	Bottom	3	1	28.63	7.96	27.02	80.9	6.0	3.4	8.4
HKLR	HY/2011/03	2024-09-20	Mid-Ebb	Sunny	SR3(N)	12:58:16	2.0	Bottom	3	2	28.83	7.97	27.19	81.1	6.0	3.5	8.9
HKLR	HY/2011/03	2024-09-20	Mid-Ebb	Sunny	SR4(N3)	13:51:45	1.0	Surface	1	1	28.81	7.97	26.96	80.8	6.0	3.5	7.5
HKLR	HY/2011/03	2024-09-20	Mid-Ebb	Sunny	SR4(N3)	13:52:16	1.0	Surface	1	2	28.79	7.97	27.01	80.7	6.0	3.4	8.0
HKLR	HY/2011/03	2024-09-20	Mid-Ebb	Sunny	SR4(N3)	13:51:22	2.8	Bottom	3	1	28.79	7.96	27.08	80.6	6.0	3.5	9.3
HKLR	HY/2011/03	2024-09-20	Mid-Ebb	Sunny	SR4(N3)	13:51:55	2.8	Bottom	3	2	28.76	7.97	27.17	80.6	6.0	3.4	8.7
HKLR	HY/2011/03	2024-09-20	Mid-Ebb	Sunny	SR5(N)	13:41:49	1.0	Surface	1	1	29.24	7.95	28.10	78.9	6.0	3.3	4.6
HKLR	HY/2011/03	2024-09-20	Mid-Ebb	Sunny	SR5(N)	13:42:17	1.0	Surface	1	2	29.25	7.95	28.14	78.6	6.0	3.3	4.2
HKLR	HY/2011/03	2024-09-20	Mid-Ebb	Sunny	SR5(N)	13:41:41	4.6	Middle	2	1	28.98	7.95	28.59	78.8	6.0	3.3	4.8
HKLR	HY/2011/03	2024-09-20	Mid-Ebb	Sunny	SR5(N)	13:42:06	4.6	Middle	2	2	28.99	7.95	28.61	78.3	6.0	3.2	5.2
HKLR	HY/2011/03	2024-09-20	Mid-Ebb	Sunny	SR5(N)	13:41:28	8.2	Bottom	3	1	29.06	7.95	28.59	78.4	6.0	3.3	6.2
HKLR	HY/2011/03	2024-09-20	Mid-Ebb	Sunny	SR5(N)	13:41:58	8.2	Bottom	3	2	29.07	7.94	28.65	78.1	6.0	3.2	6.7

Project	Works	Date (yyyy-mm-dd)	Tide	Weather Condition	Station	Time	Depth, m	Level	Level Code	Replicate	Temperature, °C	На	Salinity, ppt	DO, %	DO, mg/L	Turbidity, NTU	SS. mg/L
HKLR	HY/2011/03	2024-09-20	Mid-Ebb	Sunny	SR10A(N)	14:49:34	1.0	Surface	1	replicate 1	29.11	7.98	28.25	79.4	6.0	3.3	5.4
HKLR	HY/2011/03	2024-09-20	Mid-Fbb	Sunny	SR10A(N)	14:50:07	1.0	Surface	1	2	29.14	7.98	28.20	79.6	6.1	3.3	5.9
HKLR	HY/2011/03	2024-09-20	Mid-Ebb	Sunny	SR10A(N)	14:49:25	5.8	Middle	2	1	28.88	7.97	28.69	79.1	6.0	3.3	5.0
HKLR	HY/2011/03	2024-09-20	Mid-Ebb	Sunny	SR10A(N)	14:49:56	5.8	Middle	2	2	28.88	7.97	28.69	79.2	6.0	3.3	5.2
HKLR	HY/2011/03	2024-09-20	Mid-Ebb	Sunny	SR10A(N)	14:49:06	10.6	Bottom	3	1	28.90	7.97	28.60	78.7	6.0	3.3	4.9
HKLR	HY/2011/03	2024-09-20	Mid-Ebb	Sunny	SR10A(N)	14:49:46	10.6	Bottom	3	2	28.92	7.97	28.58	79.0	6.0	3.4	4.9
HKLR	HY/2011/03	2024-09-20	Mid-Ebb	Sunny	SR10B(N2)	15:00:45	1.0	Surface	1	1	29.29	7.98	28.69	78.5	6.0	3.2	4.5
HKLR	HY/2011/03	2024-09-20	Mid-Ebb	Sunny	SR10B(N2)	15:01:26	1.0	Surface	1	2	29.29	7.98	28.69	78.1	5.9	3.3	5.0
HKLR	HY/2011/03	2024-09-20	Mid-Ebb	Sunny	SR10B(N2)	15:00:34	3.7	Middle	2	1	29.04	7.97	28.64	78.4	6.0	3.4	5.9
HKLR	HY/2011/03	2024-09-20	Mid-Ebb	Sunny	SR10B(N2)	15:01:03	3.7	Middle	2	2	29.00	7.97	28.63	78.0	5.9	3.4	6.4
HKLR	HY/2011/03	2024-09-20	Mid-Ebb	Sunny	SR10B(N2)	15:00:22	6.4	Bottom	3	1	29.08	7.98	28.12	77.7	5.9	3.4	7.0
HKLR	HY/2011/03	2024-09-20	Mid-Ebb	Sunny	SR10B(N2)	15:00:55	6.4	Bottom	3	2	29.07	7.98	28.00	77.6	5.9	3.5	6.6
HKLR	HY/2011/03	2024-09-20	Mid-Ebb	Sunny	CS2(A)	12:46:13	1.0	Surface	1	1	29.24	7.93	28.68	79.3	6.0	3.3	4.4
HKLR	HY/2011/03	2024-09-20	Mid-Ebb	Sunny	CS2(A)	12:46:40	1.0	Surface	1	2	29.19	7.93	28.69	79.1	6.0	3.3	3.9
HKLR	HY/2011/03	2024-09-20	Mid-Ebb	Sunny	CS2(A)	12:46:03	3.1	Middle	2	1	29.01	7.92	28.63	79.3	6.0	3.3	4.6
HKLR	HY/2011/03	2024-09-20	Mid-Ebb	Sunny	CS2(A)	12:46:30	3.1	Middle	2	2	28.99	7.93	28.66	78.9	6.0	3.3	5.0
HKLR	HY/2011/03	2024-09-20	Mid-Ebb	Sunny	CS2(A)	12:45:52	5.2	Bottom	3	1	29.03	7.92	28.26	78.7	6.0	3.3	6.2
HKLR	HY/2011/03	2024-09-20	Mid-Ebb	Sunny	CS2(A)	12:46:22	5.2	Bottom	3	2	29.02	7.93	28.21	78.5	6.0	3.4	5.8
HKLR HKLR	HY/2011/03	2024-09-20	Mid-Ebb	Sunny	CS(Mf)5	14:46:30	1.0	Surface	1	2	28.74	7.96	26.96	81.0	6.0	3.4	8.4 7.9
HKLR	HY/2011/03 HY/2011/03	2024-09-20 2024-09-20	Mid-Ebb Mid-Ebb	Sunny	CS(Mf)5 CS(Mf)5	14:47:23	1.0 5.9	Surface Middle	2	1	28.81 28.52	7.97 7.96	27.09 27.56	81.0 79.3	6.0 5.9	3.4 3.4	7.9
HKLR	HY/2011/03 HY/2011/03	2024-09-20	Mid-Ebb	Sunny Sunny	CS(Mf)5	14:46:15	5.9	Middle	2	2	28.52	7.96	27.56	80.9	6.0	3.4	7.5
HKLR	HY/2011/03 HY/2011/03	2024-09-20	Mid-Ebb	Sunny	CS(Mf)5	14:45:50	10.8	Bottom	3	1	28.54	7.96	27.50	78.7	5.9	3.4	7.2
HKLR	HY/2011/03	2024-09-20	Mid-Ebb	Sunny	CS(Mf)5	14:45:42	10.8	Bottom	3	2	28.56	7.96	27.55	80.8	6.0	3.3	7.0
HKLR	HY/2011/03	2024-09-20	Mid-Flood	Fine	IS5	08:49:29	1.0	Surface	1	1	28.93	7.95	26.90	79.5	5.9	3.4	6.2
HKLR	HY/2011/03	2024-09-20	Mid-Flood	Fine	IS5	08:50:12	1.0	Surface	1	2	28.85	7.94	27.00	81.1	6.0	3.4	5.9
HKLR	HY/2011/03	2024-09-20	Mid-Flood	Fine	IS5	08:49:12	4.3	Middle	2	1	28.65	7.94	27.46	79.3	5.9	3.5	5.6
HKLR	HY/2011/03	2024-09-20	Mid-Flood	Fine	IS5	08:49:53	4.3	Middle	2	2	28.65	7.94	27.45	80.6	6.0	3.5	6.0
HKLR	HY/2011/03	2024-09-20	Mid-Flood	Fine	IS5	08:48:57	7.6	Bottom	3	1	28.66	7.94	27.50	78.5	5.8	3.5	4.8
HKLR	HY/2011/03	2024-09-20	Mid-Flood	Fine	IS5	08:49:41	7.6	Bottom	3	2	28.67	7.94	27.50	79.3	5.9	3.5	4.4
HKLR	HY/2011/03	2024-09-20	Mid-Flood	Fine	IS(Mf)6	08:40:23	1.0	Surface	1	1	28.78	8.01	26.89	80.8	6.0	3.4	6.0
HKLR	HY/2011/03	2024-09-20	Mid-Flood	Fine	IS(Mf)6	08:40:46	1.0	Surface	1	2	28.53	8.01	26.86	80.6	6.0	3.5	5.9
HKLR	HY/2011/03	2024-09-20	Mid-Flood	Fine	IS(Mf)6	08:40:10	2.1	Bottom	3	1	28.70	8.00	27.09	80.7	6.0	3.4	6.5
HKLR	HY/2011/03	2024-09-20	Mid-Flood	Fine	IS(Mf)6	08:40:36	2.1	Bottom	3	2	28.69	8.01	27.15	80.4	6.0	3.4	6.2
HKLR	HY/2011/03	2024-09-20	Mid-Flood	Fine	IS7	08:29:23	1.0	Surface	1	1	28.85	8.01	26.94	80.3	6.0	3.4	5.8
HKLR	HY/2011/03	2024-09-20	Mid-Flood	Fine	IS7	08:29:46	1.0	Surface	1	2	28.76	8.01	26.91	80.1	5.9	3.5	6.1
HKLR	HY/2011/03	2024-09-20	Mid-Flood	Fine	IS7	08:28:59	2.0	Bottom	3	1	28.79	8.00	27.22	80.3	5.9	3.4	6.3
HKLR	HY/2011/03	2024-09-20	Mid-Flood	Fine	IS7	08:29:30	2.0	Bottom	3	2	28.69	8.00	27.17	80.0	5.9	3.5	6.8
HKLR	HY/2011/03	2024-09-20	Mid-Flood	Fine	IS8(N)	07:56:48	1.0	Surface	1	1	28.82	8.00	26.91	80.8	6.0	3.6	6.3
HKLR	HY/2011/03	2024-09-20	Mid-Flood	Fine	IS8(N)	07:57:10	1.0	Surface	1	2	28.55	8.00	26.90	80.6	6.0	3.6	6.7
HKLR HKLR	HY/2011/03 HY/2011/03	2024-09-20 2024-09-20	Mid-Flood Mid-Flood	Fine Fine	IS8(N) IS8(N)	07:56:35 07:56:55	3.1 3.1	Bottom	3	2	28.54 28.55	7.99 7.99	27.23 27.18	80.7 80.4	6.0	3.6 3.6	5.9 5.5
HKLR	HY/2011/03 HY/2011/03	2024-09-20	Mid-Flood	Fine	IS(Mf)9	07:56:55	1.0	Bottom Surface	1	1	28.86	7.99	26.92	80.3	6.0	3.5	7.7
HKLR	HY/2011/03 HY/2011/03	2024-09-20	Mid-Flood	Fine	IS(Mf)9	08:19:43	1.0	Surface	1	2	28.85	7.94	26.92	80.3	6.0	3.3	8.1
HKLR	HY/2011/03 HY/2011/03	2024-09-20	Mid-Flood	Fine	IS(Mf)9	08:19:43	2.5	Bottom	3	1	28.73	7.94	27.21	79.9	5.9	3.3	7.3
HKLR	HY/2011/03	2024-09-20	Mid-Flood	Fine	IS(Mf)9	08:19:26	2.5	Bottom	3	2	28.78	7.93	27.22	80.2	6.0	3.2	6.9
HKLR	HY/2011/03	2024-09-20	Mid-Flood	Sunny	IS10(N)	08:13:57	1.0	Surface	1	1	29.10	7.93	28.69	79.0	6.0	3.4	6.2
HKLR	HY/2011/03	2024-09-20	Mid-Flood	Sunny	IS10(N)	08:14:33	1.0	Surface	1	2	29.07	7.93	28.69	78.5	6.0	3.4	5.9
HKLR	HY/2011/03	2024-09-20	Mid-Flood	Sunny	IS10(N)	08:13:47	4.7	Middle	2	1	28.82	7.92	28.61	78.6	6.0	3.5	6.7
HKLR	HY/2011/03	2024-09-20	Mid-Flood	Sunny	IS10(N)	08:14:19	4.7	Middle	2	2	28.82	7.92	28.69	77.3	5.9	3.5	7.1
HKLR	HY/2011/03	2024-09-20	Mid-Flood	Sunny	IS10(N)	08:13:34	8.4	Bottom	3	1	28.88	7.93	28.16	78.2	6.0	3.5	7.3
HKLR	HY/2011/03	2024-09-20	Mid-Flood	Sunny	IS10(N)	08:14:11	8.4	Bottom	3	2	28.89	7.93	28.17	77.3	5.9	3.6	6.9
HKLR	HY/2011/03	2024-09-20	Mid-Flood	Fine	SR3(N)	09:00:48	1.0	Surface	1	1	28.93	7.95	26.94	83.2	6.1	3.6	4.8
HKLR	HY/2011/03	2024-09-20	Mid-Flood	Fine	SR3(N)	09:01:19	1.0	Surface	1	2	28.92	7.95	26.94	82.0	6.1	3.6	4.4
HKLR	HY/2011/03	2024-09-20	Mid-Flood	Fine	SR3(N)	09:00:20	2.1	Bottom	3	1	28.90	7.94	27.20	82.2	6.1	3.6	6.4
HKLR	HY/2011/03	2024-09-20	Mid-Flood	Fine	SR3(N)	09:01:04	2.1	Bottom	3	2	28.87	7.95	27.11	82.0	6.1	3.5	6.9
HKLR	HY/2011/03	2024-09-20	Mid-Flood	Fine	SR4(N3)	08:06:08	1.0	Surface	1	1	28.83	8.03	26.89	80.6	6.0	3.2	6.7
HKLR	HY/2011/03	2024-09-20	Mid-Flood	Fine	SR4(N3)	08:06:32	1.0	Surface	1	2	28.85	8.03	27.00	80.5	6.0	3.3	7.0
HKLR	HY/2011/03	2024-09-20	Mid-Flood	Fine	SR4(N3)	08:05:50	2.9	Bottom	3	1	28.83	8.02	27.21	80.5	6.0	3.2	7.7
HKLR	HY/2011/03	2024-09-20	Mid-Flood	Fine	SR4(N3)	08:06:18	2.9	Bottom	3	2	28.78	8.02	27.25	80.3	6.0	3.3	7.1
HKLR	HY/2011/03	2024-09-20	Mid-Flood	Sunny	SR5(N)	08:23:21	1.0	Surface	1	1	29.03	7.93	28.67	79.0	6.0	3.5	5.6
HKLR	HY/2011/03	2024-09-20	Mid-Flood	Sunny	SR5(N)	08:23:56	1.0	Surface	1	2	29.05	7.93	28.67	79.0	6.0	3.4	5.7
HKLR	HY/2011/03	2024-09-20	Mid-Flood	Sunny	SR5(N)	08:23:10	4.6	Middle	2	1	28.80	7.92	28.60	78.6	6.0	3.5	6.3
HKLR	HY/2011/03	2024-09-20	Mid-Flood	Sunny	SR5(N)	08:23:45	4.6	Middle	2	2	28.80	7.92	28.58	78.7	6.0	3.5	6.0
HKLR	HY/2011/03	2024-09-20	Mid-Flood	Sunny	SR5(N)	08:23:00	8.2	Bottom	3	1	28.79	7.92	28.15	78.6	6.0	3.5	6.8
HKLR	HY/2011/03	2024-09-20	Mid-Flood	Sunny	SR5(N)	08:23:35	8.2	Bottom	3	2	28.79	7.92	28.13	78.4	6.0	3.4	6.6
HKLR HKLR	HY/2011/03	2024-09-20	Mid-Flood Mid-Flood	Sunny	SR10A(N) SR10A(N)	07:21:55 07:22:32	1.0	Surface	1	1	29.10	7.93 7.93	28.13	78.8 78.9	6.0	3.4	6.6
	HY/2011/03	2024-09-20		Sunny	,		1.0	Surface	2	2	29.13	7.93	28.14		6.0	3.4	7.0
HKLR	HY/2011/03	2024-09-20	Mid-Flood	Sunny	SR10A(N)	07:21:43	5.9	Middle		1	28.85	7.92	28.58	78.5	6.0	3.5	6.3

Project	Works	Date (yyyy-mm-dd)	Tide	Weather Condition	Station	Time	Depth, m	Level	Level_Code	Replicate	Temperature, °C	рН	Salinity, ppt	DO, %	DO, mg/L	Turbidity, NTU	SS, mg/L
HKLR	HY/2011/03	2024-09-20	Mid-Flood	Sunny	SR10A(N)	07:22:23	5.9	Middle	2	2	28.86	7.92	28.64	78.1	6.0	3.4	6.0
HKLR	HY/2011/03	2024-09-20	Mid-Flood	Sunny	SR10A(N)	07:21:32	10.8	Bottom	3	1	28.85	7.92	28.55	78.1	6.0	3.4	5.2
HKLR	HY/2011/03	2024-09-20	Mid-Flood	Sunny	SR10A(N)	07:22:07	10.8	Bottom	3	2	28.89	7.92	28.56	77.5	5.9	3.4	5.6
HKLR	HY/2011/03	2024-09-20	Mid-Flood	Sunny	SR10B(N2)	07:13:10	1.0	Surface	1	1	29.02	7.92	28.57	79.0	6.0	3.4	5.6
HKLR HKLR	HY/2011/03 HY/2011/03	2024-09-20 2024-09-20	Mid-Flood Mid-Flood	Sunny	SR10B(N2) SR10B(N2)	07:13:50 07:12:58	1.0 3.8	Surface Middle	2	1	29.15 28.78	7.91 7.91	28.55 28.59	79.0 78.2	6.0	3.5 3.5	5.3 5.2
HKLR	HY/2011/03	2024-09-20	Mid-Flood	Sunny Sunny	SR10B(N2)	07:13:40	3.8	Middle	2	2	28.78	7.91	28.57	78.6	6.0	3.6	4.8
HKLR	HY/2011/03	2024-09-20	Mid-Flood	Sunny	SR10B(N2)	07:12:37	6.6	Bottom	3	1	28.82	7.91	28.21	78.1	6.0	3.5	4.4
HKLR	HY/2011/03	2024-09-20	Mid-Flood	Sunny	SR10B(N2)	07:13:23	6.6	Bottom	3	2	28.82	7.91	28.20	78.5	6.0	3.5	4.0
HKLR	HY/2011/03	2024-09-20	Mid-Flood	Sunny	CS2(A)	09:11:06	1.0	Surface	1	1	29.26	7.95	28.68	79.7	6.1	3.2	4.7
HKLR	HY/2011/03	2024-09-20	Mid-Flood	Sunny	CS2(A)	09:11:43	1.0	Surface	1	2	29.27	7.95	28.69	78.5	6.0	3.2	4.3
HKLR HKLR	HY/2011/03 HY/2011/03	2024-09-20 2024-09-20	Mid-Flood Mid-Flood	Sunny	CS2(A) CS2(A)	09:10:57 09:11:31	3.2 3.2	Middle Middle	2	2	29.00 29.01	7.94 7.94	28.60 28.63	78.6 78.4	6.0	3.3 3.4	4.0 4.2
HKLR	HY/2011/03 HY/2011/03	2024-09-20	Mid-Flood	Sunny Sunny	CS2(A)	09:11:31	5.4	Bottom	3	1	29.05	7.94	28.21	78.4	6.0	3.4	3.6
HKLR	HY/2011/03	2024-09-20	Mid-Flood	Sunny	CS2(A)	09:11:24	5.4	Bottom	3	2	29.07	7.95	28.17	78.0	6.0	3.3	3.8
HKLR	HY/2011/03	2024-09-20	Mid-Flood	Fine	CS(Mf)5	07:16:55	1.0	Surface	1	1	28.81	8.03	26.91	81.1	6.0	3.5	5.2
HKLR	HY/2011/03	2024-09-20	Mid-Flood	Fine	CS(Mf)5	07:17:43	1.0	Surface	1	2	28.82	8.00	26.86	82.9	6.1	3.5	4.9
HKLR	HY/2011/03	2024-09-20	Mid-Flood	Fine	CS(Mf)5	07:16:38	5.9	Middle	2	1	28.73	8.01	27.53	79.7	5.9	3.5	5.7
HKLR	HY/2011/03	2024-09-20	Mid-Flood	Fine	CS(Mf)5	07:17:20	5.9	Middle	2	2	28.81	7.98	27.56	81.0	6.0	3.5	6.1
HKLR HKLR	HY/2011/03 HY/2011/03	2024-09-20 2024-09-20	Mid-Flood Mid-Flood	Fine Fine	CS(Mf)5 CS(Mf)5	07:16:16 07:17:12	10.8 10.8	Bottom Bottom	3	2	28.69 28.71	8.00 7.97	27.52 27.58	79.3 81.0	5.9 6.0	3.5 3.6	7.0 6.7
HKLR	HY/2011/03 HY/2011/03	2024-09-20	Mid-Ebb	Fine	IS5	04:54:41	1.0	Surface	1	1	28.61	8.05	27.71	92.4	6.7	2.5	4.0
HKLR	HY/2011/03	2024-09-23	Mid-Ebb	Fine	IS5	04:54:03	1.0	Surface	1	2	28.63	8.06	27.70	93.4	6.8	2.5	3.2
HKLR	HY/2011/03	2024-09-23	Mid-Ebb	Fine	IS5	04:53:51	4.3	Middle	2	1	28.47	8.02	28.07	91.0	6.6	2.8	3.1
HKLR	HY/2011/03	2024-09-23	Mid-Ebb	Fine	IS5	04:54:30	4.3	Middle	2	2	28.47	8.02	28.07	91.3	6.6	2.8	4.4
HKLR	HY/2011/03	2024-09-23	Mid-Ebb	Fine	IS5	04:54:15	7.6	Bottom	3	1	28.43	8.01	28.13	90.8	6.6	2.7	5.9
HKLR HKLR	HY/2011/03 HY/2011/03	2024-09-23 2024-09-23	Mid-Ebb Mid-Ebb	Fine Fine	IS5 IS(Mf)6	04:53:42 04:43:38	7.6 1.0	Bottom Surface	3 1	1	28.47 28.65	8.02 8.07	28.13 27.70	90.4 94.0	6.5 6.8	2.8	5.5 2.6
HKLR	HY/2011/03 HY/2011/03	2024-09-23	Mid-Ebb	Fine	IS(Mf)6	04:43:38	1.0	Surface	1	2	28.65	8.07	27.70	94.6	6.8	2.3	3.4
HKLR	HY/2011/03	2024-09-23	Mid-Ebb	Fine	IS(Mf)6	04:43:30	2.3	Bottom	3	1	28.62	8.05	27.78	93.9	6.8	2.6	3.3
HKLR	HY/2011/03	2024-09-23	Mid-Ebb	Fine	IS(Mf)6	04:43:48	2.3	Bottom	3	2	28.63	8.06	27.76	93.8	6.8	2.5	4.7
HKLR	HY/2011/03	2024-09-23	Mid-Ebb	Fine	IS7	04:34:11	1.0	Surface	1	1	28.65	8.05	27.70	94.3	6.8	2.1	5.8
HKLR	HY/2011/03	2024-09-23	Mid-Ebb	Fine	IS7	04:33:56	1.0	Surface	1	2	28.65	8.06	27.72	94.0	6.8	2.2	5.2
HKLR	HY/2011/03	2024-09-23	Mid-Ebb	Fine	IS7	04:34:03	2.3	Bottom	3	1	28.63	8.04	27.75	94.0	6.8	2.4	4.0
HKLR HKLR	HY/2011/03 HY/2011/03	2024-09-23 2024-09-23	Mid-Ebb Mid-Ebb	Fine Fine	IS7 IS8(N)	04:33:47 03:59:30	2.3 1.0	Bottom Surface	3 1	1	28.63 28.66	8.04 8.02	27.76 27.70	93.8 93.8	6.8 6.8	2.5	4.3 3.6
HKLR	HY/2011/03	2024-09-23	Mid-Ebb	Fine	IS8(N)	04:00:31	1.0	Surface	1	2	28.63	8.03	27.71	94.6	6.8	2.5	3.1
HKLR	HY/2011/03	2024-09-23	Mid-Ebb	Fine	IS8(N)	03:59:38	3.1	Bottom	3	1	28.60	8.01	27.90	93.5	6.8	2.7	4.9
HKLR	HY/2011/03	2024-09-23	Mid-Ebb	Fine	IS8(N)	03:59:20	3.1	Bottom	3	2	28.59	8.02	27.90	93.3	6.7	2.8	3.8
HKLR	HY/2011/03	2024-09-23	Mid-Ebb	Fine	IS(Mf)9	04:23:27	1.0	Surface	1	1	28.67	8.05	27.71	94.0	6.8	2.1	3.0
HKLR HKLR	HY/2011/03	2024-09-23 2024-09-23	Mid-Ebb Mid-Fbb	Fine	IS(Mf)9	04:23:41	1.0	Surface	1	1	28.67 28.64	8.05 8.04	27.70	94.3	6.8	2.1	3.8
HKLR	HY/2011/03 HY/2011/03	2024-09-23	Mid-Ebb	Fine Fine	IS(Mf)9 IS(Mf)9	04:23:33	2.6 2.6	Bottom Bottom	3	2	28.64	8.04	27.79 27.79	93.6 93.5	6.8	2.6	3.4 2.9
HKLR	HY/2011/03	2024-09-23	Mid-Fbb	Fine	IS10(N)	04:13:23	1.0	Surface	1	1	28.87	8.05	27.35	91.6	6.6	2.6	3.1
HKLR	HY/2011/03	2024-09-23	Mid-Ebb	Fine	IS10(N)	04:14:02	1.0	Surface	1	2	28.87	8.05	27.37	91.7	6.6	2.6	4.3
HKLR	HY/2011/03	2024-09-23	Mid-Ebb	Fine	IS10(N)	04:13:48	5.6	Middle	2	1	28.86	8.03	27.79	90.3	6.5	3.0	5.8
HKLR	HY/2011/03	2024-09-23	Mid-Ebb	Fine	IS10(N)	04:13:09	5.6	Middle	2	2	28.86	8.03	27.80	90.6	6.5	2.9	5.4
HKLR HKLR	HY/2011/03	2024-09-23	Mid-Ebb	Fine	IS10(N)	04:12:55	10.2	Bottom	3	1	28.88	8.07	27.81	91.1	6.5	3.3	4.8
HKLR	HY/2011/03 HY/2011/03	2024-09-23 2024-09-23	Mid-Ebb Mid-Ebb	Fine Fine	IS10(N) SR3(N)	04:13:36 05:05:08	10.2 1.0	Bottom Surface	3 1	2	28.87 28.64	8.03 8.06	27.79 27.69	90.9 93.5	6.5 6.8	3.3 2.3	4.8 3.5
HKLR	HY/2011/03 HY/2011/03	2024-09-23	Mid-Ebb	Fine	SR3(N)	05:05:08	1.0	Surface	1	2	28.63	8.05	27.70	93.5	6.7	2.3	4.8
HKLR	HY/2011/03	2024-09-23	Mid-Ebb	Fine	SR3(N)	05:04:29	2.2	Bottom	3	1	28.59	8.04	27.78	91.9	6.6	2.9	4.8
HKLR	HY/2011/03	2024-09-23	Mid-Ebb	Fine	SR3(N)	05:04:46	2.2	Bottom	3	2	28.62	8.05	27.78	92.5	6.7	2.8	4.1
HKLR	HY/2011/03	2024-09-23	Mid-Ebb	Fine	SR4(N3)	04:09:02	1.0	Surface	1	1	28.63	8.03	27.73	94.0	6.8	2.1	4.2
HKLR	HY/2011/03	2024-09-23	Mid-Ebb	Fine	SR4(N3)	04:09:21	1.0	Surface	1	2	28.66	8.03	27.73	93.8	6.8	2.0	3.9
HKLR HKLR	HY/2011/03 HY/2011/03	2024-09-23 2024-09-23	Mid-Ebb Mid-Ebb	Fine Fine	SR4(N3) SR4(N3)	04:09:11 04:08:52	2.8	Bottom	3	2	28.60 28.58	8.01 8.02	27.88 27.91	93.5 93.7	6.8	2.4	5.9 6.2
HKLR	HY/2011/03	2024-09-23	Mid-Ebb	Fine	SR5(N)	04:08:32	1.0	Surface	1	1	28.87	8.04	27.38	90.8	6.5	2.6	3.6
HKLR	HY/2011/03	2024-09-23	Mid-Ebb	Fine	SR5(N)	04:23:30	1.0	Surface	1	2	28.88	8.04	27.38	90.9	6.5	2.6	2.6
HKLR	HY/2011/03	2024-09-23	Mid-Ebb	Fine	SR5(N)	04:23:17	4.8	Middle	2	1	28.88	8.02	27.75	90.3	6.5	2.8	5.6
HKLR	HY/2011/03	2024-09-23	Mid-Ebb	Fine	SR5(N)	04:24:00	4.8	Middle	2	2	28.88	8.02	27.75	90.0	6.4	2.7	4.2
HKLR	HY/2011/03	2024-09-23	Mid-Ebb	Fine	SR5(N)	04:23:48	8.5	Bottom	3	1	28.89	8.02	27.82	90.3	6.5	3.4	4.6
HKLR HKLR	HY/2011/03 HY/2011/03	2024-09-23 2024-09-23	Mid-Ebb Mid-Ebb	Fine Fine	SR5(N) SR10A(N)	04:23:05 03:24:55	8.5 1.0	Bottom	3 1	1	28.87 28.91	8.02 8.04	27.82 27.72	90.8 89.7	6.5 6.4	3.3 1.9	4.4 3.1
HKLR	HY/2011/03 HY/2011/03	2024-09-23	Mid-Ebb	Fine	SR10A(N) SR10A(N)	03:24:55	1.0	Surface Surface	1	2	28.91	8.04	27.79	89.7 89.9	6.4	2.0	3.1
HKLR	HY/2011/03	2024-09-23	Mid-Ebb	Fine	SR10A(N)	03:23:55	6.7	Middle	2	1	28.87	8.02	28.16	89.1	6.4	2.2	4.1
HKLR	HY/2011/03	2024-09-23	Mid-Ebb	Fine	SR10A(N)	03:24:39	6.7	Middle	2	2	28.86	8.02	28.17	88.6	6.3	2.1	4.2
HKLR	HY/2011/03	2024-09-23	Mid-Ebb	Fine	SR10A(N)	03:23:45	12.4	Bottom	3	1	28.87	8.03	28.20	89.5	6.4	2.6	6.6
HKLR	HY/2011/03	2024-09-23	Mid-Ebb	Fine	SR10A(N)	03:24:30	12.4	Bottom	3	2	28.88	8.02	28.23	88.9	6.3	2.6	5.3

Project	Works	Date (www-mm-dd)	Tide	Weather Condition	Station	Time	Depth, m	Level	Level Code	Replicate	Temperature, °C	На	Salinity, ppt	DO, %	DO, mg/L	Turbidity, NTU	SS. mg/L
HKLR	HY/2011/03	Date (yyyy-mm-dd) 2024-09-23	Mid-Ebb	Fine	SR10B(N2)	03:14:51	1.0	Surface	1	replicate 1	28.92	8.04	27.78	94.7	6.8	2.0	4.6
HKLR	HY/2011/03	2024-09-23	Mid-Fbb	Fine	SR10B(N2)	03:14:13	1.0	Surface	1	2	28.92	8.03	27.75	94.8	6.8	2.1	3.8
HKLR	HY/2011/03	2024-09-23	Mid-Ebb	Fine	SR10B(N2)	03:14:40	3.7	Middle	2	1	28.89	8.03	27.98	90.5	6.5	2.3	3.3
HKLR	HY/2011/03	2024-09-23	Mid-Ebb	Fine	SR10B(N2)	03:13:59	3.7	Middle	2	2	28.88	8.02	28.05	92.2	6.6	2.3	3.4
HKLR	HY/2011/03	2024-09-23	Mid-Ebb	Fine	SR10B(N2)	03:13:46	6.4	Bottom	3	1	28.85	8.01	28.20	90.5	6.5	2.4	4.6
HKLR	HY/2011/03	2024-09-23	Mid-Ebb	Fine	SR10B(N2)	03:14:27	6.4	Bottom	3	2	28.89	8.01	28.19	90.3	6.4	2.6	3.4
HKLR	HY/2011/03	2024-09-23	Mid-Ebb	Fine	CS2(A)	05:18:44	1.0	Surface	1	1	28.81	8.07	27.40	92.7	6.7	3.1	3.8
HKLR	HY/2011/03	2024-09-23	Mid-Ebb	Fine	CS2(A)	05:18:08	1.0	Surface	1	2	28.82	8.07	27.40	92.2	6.6	3.3	5.1
HKLR	HY/2011/03	2024-09-23	Mid-Ebb	Fine	CS2(A)	05:18:32	3.5	Middle	2	1	28.79	8.06	27.72	91.5	6.6	3.3	4.4
HKLR	HY/2011/03	2024-09-23	Mid-Ebb	Fine	CS2(A)	05:17:56	3.5	Middle	2	2	28.80	8.07	27.71	90.6	6.5	3.2	4.5
HKLR	HY/2011/03	2024-09-23	Mid-Ebb	Fine	CS2(A)	05:18:21	5.9	Bottom	3	1	28.81	8.05	27.88	89.6	6.4	3.5	6.0
HKLR	HY/2011/03	2024-09-23	Mid-Ebb	Fine	CS2(A)	05:17:45	5.9	Bottom	3	2	28.81	8.07	27.88	89.4	6.4	3.4	4.7
HKLR	HY/2011/03	2024-09-23	Mid-Ebb	Fine	CS(Mf)5	03:21:25	1	Surface	1	1	28.62	8.02	27.77	94.2	6.8	2.3	4.0
HKLR	HY/2011/03	2024-09-23	Mid-Ebb	Fine	CS(Mf)5	03:20:41	1	Surface	1	2	28.61	8.01	27.78	94.4	6.8	2.4	3.5
HKLR	HY/2011/03	2024-09-23	Mid-Ebb	Fine	CS(Mf)5	03:21:08	6.4	Middle	2	1	28.43	8.00	28.18	92.4	6.7	2.5	3.6
HKLR	HY/2011/03	2024-09-23	Mid-Ebb	Fine	CS(Mf)5	03:20:28	6.4	Middle	2	2	28.45	7.99	28.16	93.1	6.7	2.6	4.2
HKLR	HY/2011/03	2024-09-23	Mid-Ebb	Fine	CS(Mf)5	03:20:18	11.7	Bottom	3	1	28.46	7.99	28.19	92.4	6.7	3.0	5.2
HKLR	HY/2011/03	2024-09-23	Mid-Ebb	Fine	CS(Mf)5	03:20:57	11.7	Bottom	3	2	28.43	8.00	28.22	92.0	6.7	3.0	6.8
HKLR HKLR	HY/2011/03	2024-09-23	Mid-Flood	Fine	IS5	10:15:10	1	Surface	1	2	28.58	8.04	27.43	95.4	7.0	2.8	2.7
HKLR	HY/2011/03 HY/2011/03	2024-09-23 2024-09-23	Mid-Flood Mid-Flood	Fine Fine	IS5 IS5	10:14:35 10:14:24	1 4.3	Surface Middle	2	1	28.55 28.46	8.03 8.02	27.44 27.62	95.2 94.8	7.0 7.0	2.8 3.1	4.1 3.1
HKLR	HY/2011/03 HY/2011/03	2024-09-23	Mid-Flood	Fine	IS5	10:14:24	4.3	Middle	2	2	28.46	8.02	27.62	94.8	7.0	3.1	3.1
HKLR	HY/2011/03 HY/2011/03	2024-09-23	Mid-Flood	Fine	IS5	10:14:15	7.6	Bottom	3	1	28.44	8.01	27.74	94.8	7.0	3.1	5.6
HKLR	HY/2011/03	2024-09-23	Mid-Flood	Fine	IS5	10:14:13	7.6	Bottom	3	2	28.45	8.01	27.74	94.7	7.0	3.2	4.2
HKLR	HY/2011/03	2024-09-23	Mid-Flood	Fine	IS(Mf)6	10:24:28	1.0	Surface	1	1	28.62	8.04	27.32	97.5	7.1	3.6	5.1
HKLR	HY/2011/03	2024-09-23	Mid-Flood	Fine	IS(Mf)6	10:24:47	1.0	Surface	1	2	28.60	8.03	27.44	98.3	7.2	3.6	3.8
HKLR	HY/2011/03	2024-09-23	Mid-Flood	Fine	IS(Mf)6	10:24:18	2.2	Bottom	3	1	28.57	8.05	27.45	95.7	7.0	4.2	3.4
HKLR	HY/2011/03	2024-09-23	Mid-Flood	Fine	IS(Mf)6	10:24:37	2.2	Bottom	3	2	28.59	8.04	27.49	96.7	7.1	4.2	3.2
HKLR	HY/2011/03	2024-09-23	Mid-Flood	Fine	IS7	10:35:04	1.0	Surface	1	1	28.61	8.05	27.43	98.7	7.2	2.4	6.0
HKLR	HY/2011/03	2024-09-23	Mid-Flood	Fine	IS7	10:34:49	1.0	Surface	1	2	28.60	8.05	27.47	97.7	7.2	2.6	4.8
HKLR	HY/2011/03	2024-09-23	Mid-Flood	Fine	IS7	10:34:37	2.4	Bottom	3	1	28.56	8.06	27.49	97.1	7.1	2.8	2.6
HKLR	HY/2011/03	2024-09-23	Mid-Flood	Fine	IS7	10:34:56	2.4	Bottom	3	2	28.59	8.05	27.51	97.3	7.1	2.6	3.6
HKLR	HY/2011/03	2024-09-23	Mid-Flood	Fine	IS8(N)	11:07:59	1	Surface	1	1	28.58	8.02	27.32	95.6	7.1	2.8	4.8
HKLR	HY/2011/03	2024-09-23	Mid-Flood	Fine	IS8(N)	11:08:19	1	Surface	1	2	28.59	8.02	27.32	96.1	7.1	2.7	3.7
HKLR	HY/2011/03	2024-09-23	Mid-Flood	Fine	IS8(N)	11:08:09	2.9	Bottom	3	1	28.55	8.01	27.37	95.5	7.0	3.1	2.4
HKLR	HY/2011/03	2024-09-23	Mid-Flood	Fine	IS8(N)	11:07:49	2.9	Bottom	3	2	28.52	8.01	27.41	95.2	7.0	3.2	2.6
HKLR	HY/2011/03	2024-09-23	Mid-Flood	Fine	IS(Mf)9	10:46:05	1.0	Surface	1	1	28.58	8.04	27.46	97.7	7.2	2.9	4.0
HKLR	HY/2011/03	2024-09-23	Mid-Flood	Fine	IS(Mf)9	10:45:47	1.0	Surface	1	2	28.58	8.04	27.47	97.1	7.1	2.9	3.1
HKLR	HY/2011/03	2024-09-23	Mid-Flood	Fine	IS(Mf)9	10:45:55	2.6	Bottom	3	1	28.57	8.04	27.50	96.8	7.1	3.0	3.1
HKLR	HY/2011/03	2024-09-23	Mid-Flood	Fine	IS(Mf)9	10:45:40	2.6	Bottom	3	2	28.54	8.04	27.53	96.5	7.1	3.1	2.7
HKLR	HY/2011/03	2024-09-23	Mid-Flood	Fine	IS10(N)	11:14:30	1.0	Surface	1	1	29.16	8.04	26.81	93.4	6.7	2.7	3.6
HKLR	HY/2011/03	2024-09-23	Mid-Flood	Fine	IS10(N)	11:13:51	1.0	Surface	1	2	29.15	8.04	26.82	93.0	6.7	2.6	3.8
HKLR	HY/2011/03	2024-09-23	Mid-Flood	Fine	IS10(N)	11:13:38	5.4	Middle	2	1	28.88	8.04	27.44	92.0	6.6	3.0	3.9
HKLR	HY/2011/03	2024-09-23	Mid-Flood	Fine	IS10(N)	11:14:16	5.4	Middle	2	2	28.88	8.03	27.50	92.0	6.6	2.9	3.4
HKLR	HY/2011/03	2024-09-23	Mid-Flood	Fine	IS10(N)	11:13:28	9.8	Bottom	3	1	28.90	8.04	27.63	92.3	6.6	3.1	2.9
HKLR	HY/2011/03	2024-09-23	Mid-Flood	Fine	IS10(N)	11:14:06	9.8	Bottom	3	2	28.92	8.03	27.63	92.1	6.6	3.1	2.3
HKLR	HY/2011/03	2024-09-23	Mid-Flood	Fine	SR3(N)	10:03:06	1.0	Surface	1	1	28.57	8.02	27.40	96.0	7.0	3.1	2.1
HKLR	HY/2011/03	2024-09-23	Mid-Flood	Fine	SR3(N)	10:03:24	1.0	Surface	1	2	28.57	8.03	27.43	97.2	7.1	3.2	2.3
HKLR	HY/2011/03	2024-09-23	Mid-Flood	Fine	SR3(N)	10:03:12	2.2	Bottom	3	1	28.56	8.03	27.41	95.8	7.0	3.1	3.9
HKLR	HY/2011/03	2024-09-23	Mid-Flood	Fine	SR3(N)	10:02:58	2.2	Bottom	3	2	28.55	8.02	27.48	95.0	6.9	3.3	3.1
HKLR HKLR	HY/2011/03	2024-09-23	Mid-Flood Mid-Flood	Fine Fine	SR4(N3)	10:59:42 10:59:27	1.0	Surface Surface	1	2	28.56 28.60	8.02 8.02	27.34	96.5 95.0	7.1	2.3	2.7 3.9
HKLR	HY/2011/03	2024-09-23	Mid-Flood Mid-Flood	Fine Fine	SR4(N3) SR4(N3)		1.0		3	1			27.40		7.0		4.8
	HY/2011/03	2024-09-23				10:59:35	2.9	Bottom		2	28.54	8.02	27.39	95.3	7.0	2.6	
HKLR HKLR	HY/2011/03	2024-09-23	Mid-Flood Mid-Flood	Fine	SR4(N3)	10:59:14	2.9	Bottom Surface	3 1	1	28.55	8.01 8.05	27.47	93.7 93.3	6.9	2.6	3.7 2.8
HKLR	HY/2011/03 HY/2011/03	2024-09-23 2024-09-23	Mid-Flood Mid-Flood	Fine Fine	SR5(N) SR5(N)	11:04:40	1.0	Surface	1	2	29.11 29.01	8.05	26.83 26.91	93.3	6.7 6.6	3.0	3.5
HKLR	HY/2011/03 HY/2011/03	2024-09-23	Mid-Flood Mid-Flood	Fine	SR5(N) SR5(N)	11:03:58	4.7	Middle	2	1	29.01	8.05	26.91	92.3	6.6	3.0	3.5
HKLR	HY/2011/03 HY/2011/03	2024-09-23	Mid-Flood	Fine	SR5(N)	11:04:29	4.7	Middle	2	2	28.89	8.04	27.37	91.0	6.5	3.1	3.3
HKLR	HY/2011/03	2024-09-23	Mid-Flood	Fine	SR5(N)	11:04:17	8.4	Bottom	3	1	28.91	8.03	27.73	91.7	6.6	3.2	7.0
HKLR	HY/2011/03 HY/2011/03	2024-09-23	Mid-Flood	Fine	SR5(N)	11:04:17	8.4	Bottom	3	2	28.91	8.04	27.72	90.8	6.5	3.4	5.9
HKLR	HY/2011/03 HY/2011/03	2024-09-23	Mid-Flood	Fine	SR10A(N)	12:05:51	1.0	Surface	1	1	28.95	8.04	28.12	91.2	6.5	2.0	5.7
HKLR	HY/2011/03	2024-09-23	Mid-Flood	Fine	SR10A(N)	12:05:04	1.0	Surface	1	2	28.96	8.05	28.12	91.1	6.5	1.9	5.2
HKLR	HY/2011/03	2024-09-23	Mid-Flood	Fine	SR10A(N)	12:05:31	6.7	Middle	2	1	28.88	8.03	28.52	88.9	6.3	2.3	5.0
HKLR	HY/2011/03	2024-09-23	Mid-Flood	Fine	SR10A(N)	12:04:45	6.7	Middle	2	2	28.87	8.05	28.54	89.4	6.4	2.3	4.8
HKLR	HY/2011/03	2024-09-23	Mid-Flood	Fine	SR10A(N)	12:04:34	12.4	Bottom	3	1	28.88	8.06	28.56	89.3	6.3	2.6	6.1
HKLR	HY/2011/03	2024-09-23	Mid-Flood	Fine	SR10A(N)	12:05:22	12.4	Bottom	3	2	28.88	8.03	28.53	89.3	6.3	2.6	4.7
HKLR	HY/2011/03	2024-09-23	Mid-Flood	Fine	SR10B(N2)	12:15:25	1.0	Surface	1	1	28.96	8.04	28.14	90.0	6.4	2.0	4.8
HKLR	HY/2011/03	2024-09-23	Mid-Flood	Fine	SR10B(N2)	12:16:02	1.0	Surface	1	2	28.96	8.04	28.17	90.1	6.4	2.1	3.7
HKLR	HY/2011/03	2024-09-23	Mid-Flood	Fine	SR10B(N2)	12:15:49	3.7	Middle	2	1	28.91	8.03	28.35	89.4	6.4	2.5	3.1
	, 1																

Project	Works	Date (www-mm-dd)	Tide	Weather Condition	Station	Time	Depth, m	Level	Level Code	Replicate	Temperature, °C	На	Salinity, ppt	DO, %	DO, mg/L	Turbidity, NTU	SS, mg/L
HKLR	HY/2011/03	Date (yyyy-mm-dd) 2024-09-23	Mid-Flood	Fine	SR10B(N2)	12:15:14	3.7	Middle	2	2	28.92	8.03	28.36	89.3	6.4	2.5	4.0
HKLR	HY/2011/03	2024-09-23	Mid-Flood	Fine	SR10B(N2)	12:15:03	6.3	Bottom	3	1	28.91	8.03	28.45	89.5	6.4	2.7	3.0
HKLR	HY/2011/03	2024-09-23	Mid-Flood	Fine	SR10B(N2)	12:15:38	6.3	Bottom	3	2	28.92	8.03	28.41	89.6	6.4	2.7	3.8
HKLR	HY/2011/03	2024-09-23	Mid-Flood	Fine	CS2(A)	10:13:28	1.0	Surface	1	1	28.99	8.05	27.07	95.2	6.8	2.7	4.0
HKLR	HY/2011/03 HY/2011/03	2024-09-23	Mid-Flood	Fine	CS2(A)	10:13:28	1.0	Surface	1	2	28.91	8.05	27.07	95.0	6.8	2.8	2.8
HKLR	HY/2011/03 HY/2011/03	2024-09-23	Mid-Flood	Fine	CS2(A)	10:12:48	3.4	Middle	2	1	28.82	8.04	27.67	92.9	6.7	3.0	3.6
HKLR	HY/2011/03 HY/2011/03	2024-09-23	Mid-Flood	Fine	CS2(A)	10:12:38	3.4	Middle	2	2	28.81	8.05	27.66	93.4	6.7	3.0	3.5
HKLR	HY/2011/03 HY/2011/03	2024-09-23	Mid-Flood	Fine	CS2(A)	10:13:13	5.8		3	1	28.82	8.04	28.01	90.9	6.5	3.1	3.4
HKLR	HY/2011/03 HY/2011/03	2024-09-23	Mid-Flood	Fine	CS2(A)	10:12:28	5.8	Bottom	3	2	28.82	8.04	27.99	91.7	6.6	3.2	2.4
HKLR	HY/2011/03 HY/2011/03	2024-09-23	Mid-Flood	Fine	CS2(A) CS(Mf)5	11:50:32	1.0	Surface	1	1	28.59	8.04	27.99	92.3	6.8	2.0	3.2
HKLR	HY/2011/03 HY/2011/03	2024-09-23	Mid-Flood	Fine	CS(Mf)5	11:49:55	1.0	Surface	1	2	28.59	8.04	27.60	92.3	6.8	2.1	2.3
HKLR	HY/2011/03 HY/2011/03	2024-09-23	Mid-Flood	Fine	CS(Mf)5	11:50:18	6.4	Middle	2	1	28.28	7.99	28.21	90.3	6.6	2.7	4.9
HKLR	HY/2011/03 HY/2011/03	2024-09-23	Mid-Flood	Fine	CS(Mf)5	11:49:43	6.4	Middle	2	2	28.28	7.99	28.21	90.5	6.7	2.7	3.8
HKLR	HY/2011/03 HY/2011/03	2024-09-23	Mid-Flood	Fine	CS(Mf)5	11:50:10	11.8	Bottom	3		28.29	8.00	27.94	90.0	6.6	2.7	5.0
HKLR	HY/2011/03 HY/2011/03	2024-09-23	Mid-Flood	Fine	CS(Mf)5	11:48:43	11.8	Bottom	3	2	28.28	7.99	28.23	90.1	6.6	2.8	4.6
HKLR	HY/2011/03 HY/2011/03	2024-09-25	Mid-Flood	Fine	IS5	06:47:56	1.0	Surface	1	1	28.69	8.11	27.52	92.6	6.5	2.8	1.4
HKLR	HY/2011/03 HY/2011/03	2024-09-25	Mid-Ebb	Fine	IS5	06:47:13	1.0	Surface		2	28.71	8.12	27.51	93.4	6.5	2.7	2.1
HKLR	HY/2011/03 HY/2011/03	2024-09-25	Mid-Ebb	Fine	IS5	06:47:13	4.3	Middle	2	1	28.43	8.06	28.01	90.0	6.3	3.2	2.0
HKLR	HY/2011/03 HY/2011/03	2024-09-25	Mid-Ebb	Fine	IS5	06:47:43	4.3	Middle	2	2	28.43	8.06	28.00	90.3	6.3	3.2	2.0
HKLR							7.5		3	1	28.43	8.05		88.9		3.4	
HKLR	HY/2011/03 HY/2011/03	2024-09-25 2024-09-25	Mid-Ebb Mid-Ebb	Fine Fine	IS5 IS5	06:47:26 06:46:50	7.5	Bottom	3	2	28.43	8.05	28.09 28.08	88.8	6.3	3.4	1.7 3.0
HKLR	HY/2011/03 HY/2011/03	2024-09-25	Mid-Ebb	Fine	IS(Mf)6	06:46:50	1.0		1	1	28.43	8.06	28.08	96.4	6.7	2.5	3.5
HKLR								Surface	1	2							
	HY/2011/03	2024-09-25	Mid-Ebb	Fine	IS(Mf)6	06:37:28	1.0	Surface			28.74	8.12	27.52	95.9	6.7	2.5	2.2
HKLR	HY/2011/03	2024-09-25	Mid-Ebb	Fine	IS(Mf)6	06:37:16	2.3	Bottom	3	1	28.68	8.10	27.64	95.6	6.7	2.9	2.0
HKLR	HY/2011/03	2024-09-25	Mid-Ebb	Fine	IS(Mf)6	06:37:37	2.3	Bottom	3	2	28.70	8.11	27.61	95.7	6.7	2.9	1.4
HKLR	HY/2011/03	2024-09-25	Mid-Ebb	Fine	IS7	06:29:15	1.0	Surface	1	1	28.76	8.11	27.51	95.7	6.7	2.4	2.4
HKLR	HY/2011/03	2024-09-25	Mid-Ebb	Fine	IS7	06:28:58	1.0	Surface	1	2	28.74	8.12	27.53	95.2	6.7	2.5	2.1
HKLR	HY/2011/03	2024-09-25	Mid-Ebb	Fine	IS7	06:29:06	2.3	Bottom	3	1	28.70	8.10	27.59	95.1	6.7	3.0	2.3
HKLR	HY/2011/03	2024-09-25	Mid-Ebb	Fine	IS7	06:28:49	2.3	Bottom	3	2	28.68	8.09	27.62	94.6	6.6	3.0	1.8
HKLR	HY/2011/03	2024-09-25	Mid-Ebb	Fine	IS8(N)	05:55:05	1.0	Surface	1	1	28.74	8.09	27.49	94.8	6.6	2.7	3.3
HKLR	HY/2011/03	2024-09-25	Mid-Ebb	Fine	IS8(N)	05:55:50	1.0	Surface	1	2	28.71	8.10	27.49	95.6	6.7	2.7	4.0
HKLR	HY/2011/03	2024-09-25	Mid-Ebb	Fine	IS8(N)	05:55:13	3.0	Bottom	3	1	28.64	8.07	27.74	94.2	6.6	3.1	1.7
HKLR	HY/2011/03	2024-09-25	Mid-Ebb	Fine	IS8(N)	05:54:54	3.0	Bottom	3	2	28.63	8.08	27.75	93.7	6.6	3.2	2.3
HKLR	HY/2011/03	2024-09-25	Mid-Ebb	Fine	IS(Mf)9	06:18:58	1.0	Surface	1	1	28.77	8.11	27.50	95.5	6.7	2.3	1.4
HKLR	HY/2011/03	2024-09-25	Mid-Ebb	Fine	IS(Mf)9	06:18:42	1.0	Surface	1	2	28.76	8.11	27.51	94.9	6.6	2.4	1.5
HKLR	HY/2011/03	2024-09-25	Mid-Ebb	Fine	IS(Mf)9	06:18:49	2.6	Bottom	3	1	28.71	8.09	27.65	94.5	6.6	3.1	1.2
HKLR	HY/2011/03	2024-09-25	Mid-Ebb	Fine	IS(Mf)9	06:18:32	2.6	Bottom	3	2	28.65	8.09	27.65	93.8	6.6	3.0	1.7
HKLR	HY/2011/03	2024-09-25	Mid-Ebb	Fine	IS10(N)	05:56:44	1.0	Surface	1	1	28.87	8.08	27.06	90.8	6.4	2.2	3.0
HKLR	HY/2011/03	2024-09-25	Mid-Ebb	Fine	IS10(N)	05:57:23	1.0	Surface	1	2	28.90	8.09	27.06	91.2	6.4	2.2	2.2
HKLR	HY/2011/03	2024-09-25	Mid-Ebb	Fine	IS10(N)	05:57:08	5.5	Middle	2	1	28.77	8.07	27.65	89.4	6.3	2.8	1.9
HKLR	HY/2011/03	2024-09-25	Mid-Ebb	Fine	IS10(N)	05:56:29	5.5	Middle	2	2	28.78	8.06	27.63	89.3	6.3	2.8	2.3
HKLR	HY/2011/03	2024-09-25	Mid-Ebb	Fine	IS10(N)	05:56:58	9.9	Bottom	3	1	28.79	8.07	27.66	89.7	6.3	3.2	2.4
HKLR	HY/2011/03	2024-09-25	Mid-Ebb	Fine	IS10(N)	05:56:17	9.9	Bottom	3	2	28.78	8.08	27.69	89.4	6.3	3.3	2.3
HKLR	HY/2011/03	2024-09-25	Mid-Ebb	Fine	SR3(N)	06:58:50	1.0	Surface	1	1	28.73	8.12	27.51	94.9	6.6	2.6	2.0
HKLR	HY/2011/03	2024-09-25	Mid-Ebb	Fine	SR3(N)	06:58:28	1.0	Surface	1	2	28.72	8.11	27.52	93.8	6.6	2.8	2.5
HKLR	HY/2011/03	2024-09-25	Mid-Ebb	Fine	SR3(N)	06:58:35	2.2	Bottom	3	1	28.70	8.11	27.61	93.8	6.6	3.1	1.9
HKLR	HY/2011/03	2024-09-25	Mid-Ebb	Fine	SR3(N)	06:58:18	2.2	Bottom	3	2	28.65	8.10	27.63	92.5	6.5	3.2	1.6
HKLR	HY/2011/03	2024-09-25	Mid-Ebb	Fine	SR4(N3)	06:04:18	1.0	Surface	1	1	28.71	8.10	27.51	94.7	6.6	2.2	2.8
HKLR	HY/2011/03	2024-09-25	Mid-Ebb	Fine	SR4(N3)	06:04:38	1.0	Surface	1	2	28.75	8.10	27.51	94.2	6.6	2.2	1.8
HKLR	HY/2011/03	2024-09-25	Mid-Ebb	Fine	SR4(N3)	06:04:27	2.8	Bottom	3	1	28.64	8.07	27.74	93.7	6.6	2.8	1.7
HKLR	HY/2011/03	2024-09-25	Mid-Ebb	Fine	SR4(N3)	06:04:07	2.8	Bottom	3	2	28.61	8.07	27.78	94.0	6.6	2.7	1.6
HKLR	HY/2011/03	2024-09-25	Mid-Ebb	Fine	SR5(N)	06:07:09	1.0	Surface	1	1	28.87	8.08	27.10	90.1	6.3	2.4	1.5
HKLR	HY/2011/03	2024-09-25	Mid-Ebb	Fine	SR5(N)	06:06:25	1.0	Surface	1	2	28.89	8.08	27.10	90.2	6.4	2.4	2.0
HKLR	HY/2011/03	2024-09-25	Mid-Ebb	Fine	SR5(N)	06:06:12	4.7	Middle	2	1	28.80	8.06	27.59	89.4	6.3	2.6	1.7
HKLR	HY/2011/03	2024-09-25	Mid-Ebb	Fine	SR5(N)	06:06:54	4.7	Middle	2	2	28.79	8.06	27.59	89.1	6.3	2.6	1.7
HKLR	HY/2011/03	2024-09-25	Mid-Ebb	Fine	SR5(N)	06:06:43	8.3	Bottom	3	1	28.79	8.06	27.68	89.3	6.3	3.2	1.6
HKLR	HY/2011/03	2024-09-25	Mid-Ebb	Fine	SR5(N)	06:06:00	8.3	Bottom	3	2	28.78	8.06	27.69	89.7	6.3	3.2	1.8
HKLR	HY/2011/03	2024-09-25	Mid-Ebb	Fine	SR10A(N)	05:07:36	1.0	Surface	1	1	28.94	8.07	27.39	89.2	6.3	2.0	1.5
HKLR	HY/2011/03	2024-09-25	Mid-Ebb	Fine	SR10A(N)	05:06:53	1.0	Surface	1	2	28.95	8.07	27.39	89.4	6.3	2.0	2.4
HKLR	HY/2011/03	2024-09-25	Mid-Ebb	Fine	SR10A(N)	05:06:36	6.7	Middle	2	1	28.79	8.05	27.94	88.3	6.2	2.2	2.3
HKLR	HY/2011/03	2024-09-25	Mid-Ebb	Fine	SR10A(N)	05:07:19	6.7	Middle	2	2	28.78	8.06	27.96	87.8	6.2	2.2	1.6
HKLR	HY/2011/03	2024-09-25	Mid-Ebb	Fine	SR10A(N)	05:06:25	12.3	Bottom	3	1	28.79	8.06	27.98	88.5	6.2	2.9	1.8
HKLR	HY/2011/03	2024-09-25	Mid-Ebb	Fine	SR10A(N)	05:07:10	12.3	Bottom	3	2	28.81	8.06	28.00	88.3	6.2	2.8	2.2
HKLR	HY/2011/03	2024-09-25	Mid-Ebb	Fine	SR10B(N2)	04:57:27	1.0	Surface	1	1	28.95	8.08	27.38	93.2	6.5	2.0	2.5
HKLR	HY/2011/03	2024-09-25	Mid-Ebb	Fine	SR10B(N2)	04:56:48	1.0	Surface	1	2	28.96	8.07	27.37	93.3	6.6	2.1	1.8
HKLR	HY/2011/03	2024-09-25	Mid-Ebb	Fine	SR10B(N2)	04:57:15	3.7	Middle	2	1	28.83	8.06	27.76	89.6	6.3	2.4	2.0
HKLR	HY/2011/03	2024-09-25	Mid-Ebb	Fine	SR10B(N2)	04:56:33	3.7	Middle	2	2	28.81	8.05	27.82	90.9	6.4	2.4	1.8
HKLR	HY/2011/03	2024-09-25	Mid-Ebb	Fine	SR10B(N2)	04:56:20	6.4	Bottom	3	1	28.77	8.04	28.00	89.5	6.3	2.7	2.2
HKLR	HY/2011/03	2024-09-25	Mid-Ebb	Fine	SR10B(N2)	04:57:03	6.4	Bottom	3	2	28.81	8.05	27.97	89.2	6.2	3.0	3.0
			• • • • • • • • • • • • • • • • • • • •	-													-

Proiect	Works	Data (sasas mm dd)	Tide	Weather Condition	Station	Time	Depth, m	Level	Level Code	Replicate	Temperature, °C	На	Colinity and	DO, %	DO, mg/L	Turbidity, NTU	22 ma/1
HKI R	HY/2011/03	Date (yyyy-mm-dd) 2024-09-25	Mid-Ebb	Fine	CS2(A)	07:01:32	Depth, m 1.0	Surface	Level_Code	Replicate 1	28.81	8.10	Salinity, ppt 27.13	91.4	6.5	2.8	SS, mg/L 1.9
HKLR	HY/2011/03 HY/2011/03	2024-09-25	Mid-Ebb	Fine	CS2(A)	07:00:56	1.0	Surface	1	2	28.81	8.10	27.13	91.4	6.4	2.8	2.2
HKLR			Mid-Ebb	Fine	CS2(A)	07:00:56	3.4		2	1		8.10	27.14	90.5	6.4	3.0	2.2
HKLR	HY/2011/03	2024-09-25	Mid-Fbb	Fine		07:00:43		Middle Middle	2	2	28.75			90.5			
HKLR	HY/2011/03 HY/2011/03	2024-09-25 2024-09-25	Mid-Ebb	Fine	CS2(A) CS2(A)	07:00:43	3.4 5.7	Bottom	3	1	28.75 28.73	8.10 8.08	27.51 27.71	89.3	6.4 6.3	3.0 3.5	2.7
HKLR			Mid-Ebb	Fine		07:01:09	5.7				28.73	8.08	27.71	89.3		3.3	2.5
HKLR	HY/2011/03	2024-09-25			CS2(A)		1.0	Bottom	3	2		8.09			6.3		2.5
	HY/2011/03	2024-09-25	Mid-Ebb	Fine	CS(Mf)5	05:14:54		Surface	1	1	28.70		27.57	93.2	6.5	2.5	
HKLR HKLR	HY/2011/03	2024-09-25	Mid-Ebb	Fine Fine	CS(Mf)5	05:15:38	1.0	Surface	2	1	28.71	8.09	27.55	93.8	6.6	2.4	1.8
HKLR	HY/2011/03 HY/2011/03	2024-09-25 2024-09-25	Mid-Ebb Mid-Fbb	Fine	CS(Mf)5 CS(Mf)5	05:15:22 05:14:40	6.3	Middle Middle	2	2	28.40 28.42	8.05 8.04	28.11 28.11	90.9	6.4	2.8	3.0 2.7
HKLR	HY/2011/03 HY/2011/03	2024-09-25	Mid-Ebb	Fine	CS(Mf)5	05:14:40	6.3 11.6		3	1	28.44	8.04	28.11	90.0	6.4 6.3	3.3	2.1
HKLR				Fine				Bottom	3	2			28.06				
HKLR	HY/2011/03 HY/2011/03	2024-09-25 2024-09-25	Mid-Ebb Mid-Flood	Fine	CS(Mf)5 IS5	05:15:09 18:38:37	11.6 1.0	Bottom Surface	1	2	28.43 28.77	8.05 8.11	27.38	89.5 96.8	6.3 7.1	3.3	2.1
HKLR	HY/2011/03 HY/2011/03	2024-09-25	Mid-Flood	Fine	IS5	18:37:58	1.0	Surface		2	28.77	8.11	27.38	96.8	7.1	3.0	2.9
HKLR	HY/2011/03 HY/2011/03	2024-09-25	Mid-Flood	Fine	IS5	18:37:58	4.3	Middle	2	1	28.57	8.10	27.38	95.8	7.1	3.4	2.3
HKLR	HY/2011/03 HY/2011/03	2024-09-25	Mid-Flood	Fine	IS5	18:37:46	4.3	Middle	2	2	28.55	8.07	27.74	95.4	7.0	3.4	2.9
HKLR	HY/2011/03 HY/2011/03	2024-09-25	Mid-Flood	Fine	IS5	18:37:37	7.5	Bottom	3	1	28.53	8.06	27.74	95.4	7.0	3.5	1.4
HKLR	HY/2011/03 HY/2011/03	2024-09-25	Mid-Flood	Fine	IS5	18:38:13	7.5	Bottom	3	2	28.55	8.06	27.83	95.7	7.0	3.5	2.2
HKLR	HY/2011/03 HY/2011/03	2024-09-25	Mid-Flood	Fine	IS(Mf)6	18:47:24	1.0	Surface	1	1	28.77	8.10	27.38	99.4	7.0	3.1	2.0
HKLR	HY/2011/03 HY/2011/03	2024-09-25	Mid-Flood	Fine	IS(Mf)6	18:47:24	1.0	Surface	1	2	28.77	8.10	27.30	99.4	7.3	3.1	2.0
HKLR	HY/2011/03 HY/2011/03	2024-09-25	Mid-Flood	Fine	IS(Mf)6	18:47:14	2.2	Bottom	3	1	28.75	8.11	27.45	97.6	7.2	3.8	2.3
HKLR	HY/2011/03 HY/2011/03	2024-09-25	Mid-Flood	Fine	IS(Mf)6	18:46:55	2.2	Bottom	3	2	28.71	8.12	27.42	96.0	7.1	3.8	2.9
HKLR	HY/2011/03	2024-09-25	Mid-Flood	Fine	IS7	18:57:33	1.0	Surface	1	1	28.78	8.12	27.42	99.7	7.0	2.4	2.5
HKLR	HY/2011/03	2024-09-25	Mid-Flood	Fine	IS7	18:57:16	1.0	Surface	1	2	28.77	8.12	27.42	98.6	7.3	2.4	3.4
HKLR	_ , . ,	2024-09-25	Mid-Flood	Fine	IS7	18:57:16	2.3	Bottom	3	1	28.77	8.12	27.42	98.6	7.2	3.0	2.5
HKLR	HY/2011/03 HY/2011/03	2024-09-25	Mid-Flood	Fine	IS7	18:57:23	2.3	Bottom	3	2	28.75	8.12	27.48	97.1	7.1	2.9	3.4
HKLR	HY/2011/03 HY/2011/03	2024-09-25	Mid-Flood	Fine	IS8(N)	19:29:26	1.0	Surface	1	1	28.75	8.09	27.32	96.5	7.2	2.8	2.8
HKLR	HY/2011/03 HY/2011/03	2024-09-25	Mid-Flood	Fine	138(N)	19:29:44	1.0	Surface	1	2	28.76	8.10	27.32	97.5	7.1	2.7	2.6
HKLR	HY/2011/03	2024-09-25	Mid-Flood	Fine	IS8(N)	19:29:35	2.9	Bottom	3	1	28.72	8.08	27.40	96.6	7.1	3.2	1.9
HKLR	HY/2011/03 HY/2011/03	2024-09-25	Mid-Flood	Fine	IS8(N)	19:29:15	2.9	Bottom	3	2	28.68	8.08	27.44	95.7	7.1	3.3	2.4
HKLR	HY/2011/03 HY/2011/03	2024-09-25	Mid-Flood	Fine	IS(Mf)9	19:07:31	1.0	Surface	1	1	28.76	8.11	27.44	98.4	7.0	2.7	2.5
HKLR	HY/2011/03	2024-09-25	Mid-Flood	Fine	IS(Mf)9	19:07:11	1.0	Surface	1	2	28.75	8.11	27.42	97.4	7.1	2.8	3.1
HKLR	HY/2011/03	2024-09-25	Mid-Flood	Fine	IS(Mf)9	19:07:11	2.6	Bottom	3	1	28.73	8.11	27.49	97.4	7.1	3.1	2.8
HKLR	HY/2011/03	2024-09-25	Mid-Flood	Fine	IS(Mf)9	19:07:03	2.6	Bottom	3	2	28.70	8.11	27.51	96.7	7.1	3.0	2.1
HKLR	HY/2011/03	2024-09-25	Mid-Flood	Fine	IS10(N)	19:23:37	1.0	Surface	1	1	29.09	8.08	26.63	91.7	6.5	2.5	3.7
HKLR	HY/2011/03	2024-09-25	Mid-Flood	Fine	IS10(N)	19:22:59	1.0	Surface	1	2	29.06	8.08	26.64	91.0	6.4	2.6	4.1
HKLR	HY/2011/03	2024-09-25	Mid-Flood	Fine	IS10(N)	19:23:24	5.4	Middle	2	1	28.81	8.06	27.37	90.4	6.4	2.8	3.3
HKLR	HY/2011/03	2024-09-25	Mid-Flood	Fine	IS10(N)	19:22:47	5.4	Middle	2	2	28.80	8.07	27.36	90.1	6.4	2.9	2.4
HKLR	HY/2011/03	2024-09-25	Mid-Flood	Fine	IS10(N)	19:22:37	9.7	Bottom	3	1	28.81	8.07	27.48	90.2	6.4	3.2	1.4
HKLR	HY/2011/03	2024-09-25	Mid-Flood	Fine	IS10(N)	19:23:14	9.7	Bottom	3	2	28.85	8.06	27.46	90.2	6.4	3.2	2.4
HKLR	HY/2011/03	2024-09-25	Mid-Flood	Fine	SR3(N)	18:26:26	1.0	Surface	1	1	28.76	8.10	27.35	97.7	7.2	3.2	2.2
HKLR	HY/2011/03	2024-09-25	Mid-Flood	Fine	SR3(N)	18:26:44	1.0	Surface	1	2	28.77	8.10	27.37	98.8	7.2	3.2	2.8
HKLR	HY/2011/03	2024-09-25	Mid-Flood	Fine	SR3(N)	18:26:34	2.2	Bottom	3	1	28.74	8.10	27.38	97.2	7.1	3.2	3.7
HKLR	HY/2011/03	2024-09-25	Mid-Flood	Fine	SR3(N)	18:26:18	2.2	Bottom	3	2	28.70	8.09	27.45	95.4	6.8	3.5	4.3
HKLR	HY/2011/03	2024-09-25	Mid-Flood	Fine	SR4(N3)	19:21:05	1.0	Surface	1	1	28.74	8.10	27.34	97.8	7.2	2.5	2.0
HKLR	HY/2011/03	2024-09-25	Mid-Flood	Fine	SR4(N3)	19:20:50	1.0	Surface	1	2	28.76	8.09	27.37	96.7	7.1	2.7	2.7
HKLR	HY/2011/03	2024-09-25	Mid-Flood	Fine	SR4(N3)	19:20:57	2.9	Bottom	3	1	28.72	8.09	27.41	96.6	7.1	3.0	2.4
HKLR	HY/2011/03	2024-09-25	Mid-Flood	Fine	SR4(N3)	19:20:38	2.9	Bottom	3	2	28.47	8.08	27.47	94.7	6.9	2.9	1.3
HKLR	HY/2011/03	2024-09-25	Mid-Flood	Fine	SR5(N)	19:14:02	1.0	Surface	1	1	29.05	8.09	26.66	92.0	6.5	2.8	1.8
HKLR	HY/2011/03	2024-09-25	Mid-Flood	Fine	SR5(N)	19:13:21	1.0	Surface	1	2	28.99	8.09	26.72	91.3	6.4	2.8	1.4
HKLR	HY/2011/03	2024-09-25	Mid-Flood	Fine	SR5(N)	19:13:50	4.7	Middle	2	1	28.83	8.07	27.26	90.2	6.4	2.9	1.9
HKLR	HY/2011/03	2024-09-25	Mid-Flood	Fine	SR5(N)	19:13:08	4.7	Middle	2	2	28.83	8.08	27.26	89.8	6.3	2.9	1.6
HKLR	HY/2011/03	2024-09-25	Mid-Flood	Fine	SR5(N)	19:12:56	8.4	Bottom	3	1	28.82	8.07	27.53	89.6	6.3	3.4	1.8
HKLR	HY/2011/03	2024-09-25	Mid-Flood	Fine	SR5(N)	19:13:38	8.4	Bottom	3	2	28.83	8.06	27.54	90.4	6.4	3.4	2.4
HKLR	HY/2011/03	2024-09-25	Mid-Flood	Fine	SR10A(N)	20:13:24	1.0	Surface	1	1	28.94	8.08	27.73	90.4	6.3	2.1	2.4
HKLR	HY/2011/03	2024-09-25	Mid-Flood	Fine	SR10A(N)	20:12:37	1.0	Surface	1	2	28.95	8.09	27.72	90.5	6.3	2.1	1.9
HKLR	HY/2011/03	2024-09-25	Mid-Flood	Fine	SR10A(N)	20:12:19	6.6	Middle	2	1	28.79	8.08	28.19	88.9	6.2	2.5	1.6
HKLR	HY/2011/03	2024-09-25	Mid-Flood	Fine	SR10A(N)	20:13:05	6.6	Middle	2	2	28.79	8.07	28.21	88.3	6.2	2.5	2.5
HKLR	HY/2011/03	2024-09-25	Mid-Flood	Fine	SR10A(N)	20:12:09	12.2	Bottom	3	1	28.80	8.09	28.22	89.0	6.2	2.9	3.5
HKLR	HY/2011/03	2024-09-25	Mid-Flood	Fine	SR10A(N)	20:12:55	12.2	Bottom	3	2	28.81	8.07	28.18	88.7	6.2	2.8	3.3
HKLR	HY/2011/03	2024-09-25	Mid-Flood	Fine	SR10B(N2)	20:20:58	1.0	Surface	1	1	28.95	8.08	27.77	89.4	6.3	2.1	2.5
HKLR	HY/2011/03	2024-09-25	Mid-Flood	Fine	SR10B(N2)	20:21:36	1.0	Surface	1	2	28.95	8.08	27.79	89.4	6.3	2.1	3.0
HKLR	HY/2011/03	2024-09-25	Mid-Flood	Fine	SR10B(N2)	20:21:22	3.7	Middle	2	1	28.54	8.07	28.01	88.6	6.2	2.4	2.4
HKLR	HY/2011/03	2024-09-25	Mid-Flood	Fine	SR10B(N2)	20:20:47	3.7	Middle	2	2	28.86	8.07	28.01	88.7	6.2	2.4	2.3
HKLR	HY/2011/03	2024-09-25	Mid-Flood	Fine	SR10B(N2)	20:20:36	6.3	Bottom	3	1	28.83	8.07	28.13	88.7	6.2	2.8	2.8
HKLR	HY/2011/03	2024-09-25	Mid-Flood	Fine	SR10B(N2)	20:21:11	6.3	Bottom	3	2	28.85	8.07	28.07	88.7	6.2	2.7	3.8
HKLR	HY/2011/03	2024-09-25	Mid-Flood	Fine	CS2(A)	18:21:14	1.0	Surface	1	1	28.93	8.09	26.87	93.7	6.6	2.3	2.5
HKLR	HY/2011/03	2024-09-25	Mid-Flood	Fine	CS2(A)	18:20:38	1.0	Surface	1	2	28.88	8.09	26.95	93.5	6.6	2.4	3.4
HKLR	HY/2011/03	2024-09-25	Mid-Flood	Fine	CS2(A)	18:20:26	3.4	Middle	2	1	28.75	8.08	27.42	91.3	6.4	2.9	3.0

Project	Works	Date (vovv-mm-dd)	Tide	Weather Condition	Station	Time	Depth, m	Level	Level Code	Replicate	Temperature, °C	На	Salinity, ppt	DO, %	DO, mg/L	Turbidity, NTU	SS, mg/L
HKLR	HY/2011/03	Date (yyyy-mm-dd) 2024-09-25	Mid-Flood	Fine	CS2(A)	18:21:02	3.4	Middle	2 2	Replicate 2	28.77	8.08	27.42	91.7	6.5	2.7	2.7
HKLR	HY/2011/03	2024-09-25	Mid-Flood	Fine	CS2(A)	18:20:16	5.7	Bottom	3	1	28.74	8.08	27.68	90.2	6.4	3.2	3.3
HKLR	HY/2011/03	2024-09-25	Mid-Flood	Fine	CS2(A)	18:20:52	5.7	Bottom	3	2	28.77	8.08	27.65	91.0	6.4	3.2	4.0
HKLR	HY/2011/03	2024-09-25	Mid-Flood	Fine	CS(Mf)5	20:12:21	1.0	Surface	1	1	28.74	8.10	27.49	92.5	6.8	2.1	3.2
HKLR	HY/2011/03	2024-09-25	Mid-Flood	Fine	CS(Mf)5	20:12:59	1.0	Surface	1	2	28.74	8.11	27.49	93.2	6.8	2.0	2.9
HKLR	HY/2011/03	2024-09-25	Mid-Flood	Fine	CS(Mf)5	20:12:45	6.3	Middle	2	1	28.30	8.04	28.18	90.3	6.6	2.5	3.3
HKLR	HY/2011/03	2024-09-25	Mid-Flood	Fine	CS(Mf)5	20:12:07	6.3	Middle	2	2	28.29	8.03	28.19	90.5	6.7	2.6	2.1
HKLR	HY/2011/03	2024-09-25	Mid-Flood	Fine	CS(Mf)5	20:12:36	11.6	Bottom	3	1	28.31	8.05	27.74	89.3	6.6	3.0	2.2
HKLR	HY/2011/03	2024-09-25	Mid-Flood	Fine	CS(Mf)5	20:11:32	11.6	Bottom	3	2	28.29	8.04	28.19	89.1	6.5	2.9	2.3
HKLR	HY/2011/03	2024-09-27	Mid-Ebb	Sunny	IS5	09:46:40	1.0	Surface	1	1	28.97	8.13	27.01	90.5	6.3	2.6	1.2
HKLR	HY/2011/03	2024-09-27	Mid-Ebb	Sunny	IS5	09:45:58	1.0	Surface	1	2	28.96	8.14	27.00	91.5	6.3	2.5	1.9
HKLR	HY/2011/03	2024-09-27	Mid-Ebb	Sunny	IS5	09:45:45	4.2	Middle	2	1	28.68	8.09	27.79	88.3	6.1	2.9	2.4
HKLR	HY/2011/03	2024-09-27	Mid-Ebb	Sunny	IS5	09:46:26	4.2	Middle	2	2	28.67	8.08	27.79	88.4	6.1	2.9	2.0
HKLR	HY/2011/03	2024-09-27	Mid-Ebb	Sunny	IS5	09:46:11	7.3	Bottom	3	1	28.65	8.08	28.00	87.5	6.0	3.1	2.1
HKLR	HY/2011/03	2024-09-27	Mid-Ebb	Sunny	IS5	09:45:35	7.3	Bottom	3	2	28.66	8.09	28.01	87.3	6.0	3.2	3.2
HKLR	HY/2011/03	2024-09-27	Mid-Ebb	Cloudy	IS(Mf)6	09:35:44	1.0	Surface	1	1	29.01	8.13	26.99	93.7	6.5	2.3	2.4
HKLR	HY/2011/03	2024-09-27	Mid-Ebb	Cloudy	IS(Mf)6	09:35:54	1.0	Surface	1	2	29.02	8.14	27.01	94.1	6.5	2.3	2.0
HKLR	HY/2011/03	2024-09-27	Mid-Ebb	Cloudy	IS(Mf)6	09:35:48	2.2	Bottom	3	1	28.98	8.13	27.15	93.6	6.4	2.7	2.4
HKLR	HY/2011/03	2024-09-27	Mid-Ebb	Cloudy	IS(Mf)6	09:35:34	2.2	Bottom	3	2	28.95	8.12	27.21	93.5	6.4	2.7	2.0
HKLR	HY/2011/03	2024-09-27	Mid-Ebb	Cloudy	IS7	09:27:03	1.0	Surface	1	1	29.00	8.13	26.97	93.3	6.4	2.2	3.2
HKLR	HY/2011/03	2024-09-27	Mid-Ebb	Cloudy	IS7	09:26:45	1.0	Surface	1	2	28.97	8.13	27.01	92.9	6.4	2.3	2.2
HKLR HKLR	HY/2011/03	2024-09-27	Mid-Ebb Mid-Fbb	Cloudy	IS7 IS7	09:26:52	2.2	Bottom	3	2	28.95 28.93	8.12 8.11	27.13 27.15	92.7 93.0	6.4 6.4	2.6 2.6	2.2 1.4
HKLR	HY/2011/03 HY/2011/03	2024-09-27	Mid-Ebb	Cloudy Cloudy	IS8(N)	09:26:36	1.0	Bottom Surface	1	1	28.93	8.11	26.92	93.0	6.4	2.5	2.0
HKLR	HY/2011/03 HY/2011/03	2024-09-27	Mid-Ebb		IS8(N)	08:53:45	1.0	Surface	1	2	28.97	8.12	26.92	92.0	6.4	2.5	1.7
HKLR	HY/2011/03 HY/2011/03	2024-09-27	Mid-Ebb	Cloudy Cloudy	IS8(N)	08:53:54	3.0	Bottom	3	1	28.91	8.10	27.28	91.3	6.3	2.8	1.4
HKLR	HY/2011/03	2024-09-27	Mid-Ebb	Cloudy	IS8(N)	08:53:32	3.0	Bottom	3	2	28.89	8.11	27.35	91.2	6.3	2.9	3.1
HKLR	HY/2011/03	2024-09-27	Mid-Fbb	Cloudy	IS(Mf)9	09:17:08	1.0	Surface	1	1	29.04	8.13	26.92	93.5	6.5	2.0	1.8
HKLR	HY/2011/03	2024-09-27	Mid-Ebb	Cloudy	IS(Mf)9	09:16:52	1.0	Surface	1	2	29.03	8.13	26.92	93.1	6.4	2.1	2.5
HKLR	HY/2011/03	2024-09-27	Mid-Ebb	Cloudy	IS(Mf)9	09:16:59	2.5	Bottom	3	1	28.99	8.12	27.08	92.7	6.4	2.6	2.2
HKLR	HY/2011/03	2024-09-27	Mid-Ebb	Cloudy	IS(Mf)9	09:16:43	2.5	Bottom	3	2	28.96	8.12	27.09	92.3	6.4	2.6	3.2
HKLR	HY/2011/03	2024-09-27	Mid-Ebb	Sunny	IS10(N)	09:21:21	1.0	Surface	1	1	28.95	8.12	26.80	89.0	6.2	2.4	1.8
HKLR	HY/2011/03	2024-09-27	Mid-Ebb	Sunny	IS10(N)	09:20:40	1.0	Surface	1	2	28.93	8.11	26.80	88.8	6.2	2.4	2.0
HKLR	HY/2011/03	2024-09-27	Mid-Ebb	Sunny	IS10(N)	09:21:07	5.3	Middle	2	1	28.77	8.09	27.49	87.2	6.1	2.9	1.5
HKLR	HY/2011/03	2024-09-27	Mid-Ebb	Sunny	IS10(N)	09:20:26	5.3	Middle	2	2	28.78	8.09	27.45	87.1	6.1	2.9	1.9
HKLR	HY/2011/03	2024-09-27	Mid-Ebb	Sunny	IS10(N)	09:20:56	9.5	Bottom	3	1	28.78	8.09	27.57	87.2	6.1	3.3	2.6
HKLR	HY/2011/03	2024-09-27	Mid-Ebb	Sunny	IS10(N)	09:20:14	9.5	Bottom	3	2	28.77	8.10	27.58	87.0	6.1	3.3	2.3
HKLR	HY/2011/03	2024-09-27	Mid-Ebb	Cloudy	SR3(N)	09:58:20	1.0	Surface	1	1	29.02	8.13	27.03	92.6	6.4	2.7	3.8
HKLR	HY/2011/03	2024-09-27	Mid-Ebb	Cloudy	SR3(N)	09:58:40	1.0	Surface	1	2	29.03	8.14	27.02	93.4	6.4	2.6	1.9
HKLR	HY/2011/03	2024-09-27	Mid-Ebb	Cloudy	SR3(N)	09:58:28	2.2	Bottom	3	1	29.00	8.13	27.14	92.5	6.4	3.0	1.8
HKLR	HY/2011/03	2024-09-27	Mid-Ebb	Cloudy	SR3(N)	09:58:10	2.2	Bottom	3	2	28.95	8.12	27.19	91.6	6.3	3.1	2.5
HKLR	HY/2011/03	2024-09-27	Mid-Ebb	Cloudy	SR4(N3)	09:03:24	1.0	Surface	1	1	28.98	8.11	26.90	91.4	6.3	2.1	1.8
HKLR	HY/2011/03	2024-09-27	Mid-Ebb	Cloudy	SR4(N3)	09:03:05	1.0	Surface	1	2	28.95	8.11	26.88	91.8	6.4	2.1	3.2
HKLR	HY/2011/03	2024-09-27	Mid-Ebb	Fine	SR4(N3)	09:03:14	2.8	Bottom	3	1	28.90	8.08	27.23	90.7	6.3	2.5	2.0
HKLR	HY/2011/03	2024-09-27	Mid-Ebb	Fine	SR4(N3)	09:02:54	2.8	Bottom	3	2	28.88	8.09	27.26	91.5	6.3	2.4	3.1
HKLR HKLR	HY/2011/03 HY/2011/03	2024-09-27 2024-09-27	Mid-Ebb Mid-Ebb	Sunny	SR5(N) SR5(N)	09:31:09 09:30:25	1.0	Surface Surface	1	2	28.91 28.93	8.11 8.11	26.85 26.84	88.1 88.0	6.2	2.4	2.0
HKLR	HY/2011/03 HY/2011/03	2024-09-27	Mid-Ebb	Sunny	SR5(N)	09:30:25	4.6	Middle	2	1	28.93	8.11	26.84	86.6	6.2	2.4	2.1
HKLR	HY/2011/03 HY/2011/03	2024-09-27	Mid-Ebb	Sunny	SR5(N)	09:30:55	4.6	Middle	2	2	28.81	8.09	27.40	87.0	6.1	2.7	1.4
HKLR	HY/2011/03 HY/2011/03	2024-09-27	Mid-Ebb	Sunny	SR5(N)	09:30:13	8.1	Bottom	3	1	28.81	8.09	27.40	87.1	6.1	3.2	1.5
HKLR	HY/2011/03	2024-09-27	Mid-Ebb	Sunny	SR5(N)	09:30:43	8.1	Bottom	3	2	28.77	8.08	27.60	86.8	6.0	3.3	1.8
HKLR	HY/2011/03	2024-09-27	Mid-Ebb	Sunny	SR10A(N)	08:20:04	1.0	Surface	1	1	28.98	8.11	27.02	87.4	6.1	1.9	1.3
HKLR	HY/2011/03	2024-09-27	Mid-Ebb	Sunny	SR10A(N)	08:19:22	1.0	Surface	1	2	28.99	8.11	27.00	87.6	6.1	2.0	2.1
HKLR	HY/2011/03	2024-09-27	Mid-Ebb	Sunny	SR10A(N)	08:19:05	6.5	Middle	2	1	28.77	8.08	27.73	86.3	6.0	2.2	3.0
HKLR	HY/2011/03	2024-09-27	Mid-Ebb	Sunny	SR10A(N)	08:19:48	6.5	Middle	2	2	28.76	8.08	27.76	85.7	6.0	2.1	2.2
HKLR	HY/2011/03	2024-09-27	Mid-Ebb	Sunny	SR10A(N)	08:18:54	12.0	Bottom	3	1	28.78	8.08	27.84	86.3	6.0	2.9	2.8
HKLR	HY/2011/03	2024-09-27	Mid-Ebb	Sunny	SR10A(N)	08:19:37	12.0	Bottom	3	2	28.82	8.08	27.87	86.3	6.0	2.8	3.6
HKLR	HY/2011/03	2024-09-27	Mid-Ebb	Sunny	SR10B(N2)	08:09:35	1.0	Surface	1	1	29.00	8.11	26.99	91.9	6.4	1.9	1.8
HKLR	HY/2011/03	2024-09-27	Mid-Ebb	Sunny	SR10B(N2)	08:08:56	1.0	Surface	1	2	28.98	8.10	27.00	91.6	6.4	2.0	2.3
HKLR	HY/2011/03	2024-09-27	Mid-Ebb	Sunny	SR10B(N2)	08:08:40	3.6	Middle	2	1	28.84	8.08	27.46	89.3	6.2	2.3	3.2
HKLR	HY/2011/03	2024-09-27	Mid-Ebb	Sunny	SR10B(N2)	08:09:22	3.6	Middle	2	2	28.85	8.09	27.40	87.8	6.1	2.3	2.4
HKLR	HY/2011/03	2024-09-27	Mid-Ebb	Fine	SR10B(N2)	08:09:10	6.2	Bottom	3	1	28.82	8.08	27.71	87.3	6.1	2.7	2.2
HKLR	HY/2011/03	2024-09-27	Mid-Ebb	Fine	SR10B(N2)	08:08:28	6.2	Bottom	3	2	28.78	8.07	27.72	87.5	6.1	2.5	2.0
HKLR	HY/2011/03	2024-09-27	Mid-Ebb	Fine	CS2(A)	10:23:41	1.0	Surface	1	1	28.89	8.12	26.85	89.3	6.3	2.8	2.3
HKLR	HY/2011/03	2024-09-27	Mid-Ebb	Fine	CS2(A)	10:23:05	1.0	Surface	1	2	28.88	8.12	26.86	88.9	6.2	2.8	2.3
HKLR	HY/2011/03	2024-09-27	Mid-Ebb	Fine	CS2(A)	10:23:28	3.3	Middle	2	1	28.80	8.11	27.25	88.2	6.2	3.0	3.0
HKLR	HY/2011/03	2024-09-27	Mid-Ebb	Fine	CS2(A)	10:22:53	3.3	Middle	2	2	28.79	8.12	27.21	88.0	6.2	3.0	2.4
HKLR	HY/2011/03	2024-09-27	Mid-Ebb	Sunny	CS2(A)	10:23:19	5.5	Bottom	3	1	28.77	8.10	27.53	87.3	6.1	3.4	2.0
HKLR	HY/2011/03	2024-09-27	Mid-Ebb	Sunny	CS2(A)	10:22:41	5.5	Bottom	3	2	28.74	8.11	27.54	87.4	6.1	3.3	2.0

Project	Works	Date (yyyy-mm-dd)	Tide	Weather Condition	Station	Time	Depth, m	Level	Level_Code	Replicate	Temperature, °C	рН	Salinity, ppt	DO, %	DO, mg/L	Turbidity, NTU	SS, mg/L
HKLR	HY/2011/03	2024-09-27	Mid-Ebb	Fine	CS(Mf)5	08:13:50	Dерш, m 1	Surface	1	replicate 1	28.95	8.11	26.93	90.6	6.3	2.1	1.6
HKLR	HY/2011/03	2024-09-27	Mid-Ebb	Fine	CS(Mf)5	08:13:04	1	Surface	1	2	28.91	8.10	26.97	90.1	6.2	2.1	1.8
HKLR	HY/2011/03	2024-09-27	Mid-Ebb	Fine	CS(Mf)5	08:13:33	6.1	Middle	2	1	28.65	8.07	27.77	87.8	6.1	2.3	1.9
HKLR	HY/2011/03	2024-09-27	Mid-Ebb	Fine	CS(Mf)5	08:12:50	6.1	Middle	2	2	28.61	8.06	27.82	88.2	6.1	2.4	2.4
HKLR	HY/2011/03	2024-09-27	Mid-Ebb	Cloudy	CS(Mf)5	08:13:20	11.2	Bottom	3	1	28.59	8.07	28.24	86.4	5.9	2.8	3.3
HKLR	HY/2011/03	2024-09-27	Mid-Ebb	Cloudy	CS(Mf)5	08:12:36	11.2	Bottom	3	2	28.61	8.06	28.15	86.9	6.0	2.7	2.6
HKLR HKLR	HY/2011/03 HY/2011/03	2024-09-27 2024-09-27	Mid-Flood Mid-Flood	Cloudy	IS5 IS5	16:20:42 16:21:18	1	Surface Surface	1	2	29.10 29.14	8.13 8.13	26.88 26.86	94.4 94.7	6.7 6.7	2.6 2.6	2.5
HKLR	HY/2011/03	2024-09-27	Mid-Flood	Cloudy	IS5	16:21:04	4.2	Middle	2	1	28.91	8.10	27.55	93.6	6.6	2.9	2.6
HKLR	HY/2011/03	2024-09-27	Mid-Flood	Cloudy	IS5	16:20:31	4.2	Middle	2	2	28.89	8.09	27.62	93.2	6.6	2.9	2.8
HKLR	HY/2011/03	2024-09-27	Mid-Flood	Cloudy	IS5	16:20:21	7.3	Bottom	3	1	28.89	8.09	27.77	92.7	6.6	3.0	2.5
HKLR	HY/2011/03	2024-09-27	Mid-Flood	Cloudy	IS5	16:20:55	7.3	Bottom	3	2	28.92	8.09	27.75	93.4	6.6	3.0	2.0
HKLR	HY/2011/03	2024-09-27	Mid-Flood	Fine	IS(Mf)6	16:29:48	1.0	Surface	1	1	29.16	8.13	26.95	97.7	6.9	2.8	2.0
HKLR	HY/2011/03	2024-09-27	Mid-Flood	Fine	IS(Mf)6	16:29:30	1.0	Surface	1	2	29.16	8.13	26.91	96.8	6.8	2.7	2.7
HKLR HKLR	HY/2011/03 HY/2011/03	2024-09-27 2024-09-27	Mid-Flood Mid-Flood	Fine Fine	IS(Mf)6 IS(Mf)6	16:29:38 16:29:20	2.1 2.1	Bottom Bottom	3	2	29.12 29.06	8.13 8.14	27.09 27.10	96.2 94.8	6.8 6.7	3.2 3.2	2.2
HKLR	HY/2011/03	2024-09-27	Mid-Flood	Fine	IS7	16:39:32	1.0	Surface	1	1	29.15	8.14	26.95	97.4	6.9	2.2	1.9
HKLR	HY/2011/03	2024-09-27	Mid-Flood	Fine	IS7	16:39:14	1.0	Surface	1	2	29.12	8.13	26.97	96.6	6.8	2.5	3.0
HKLR	HY/2011/03	2024-09-27	Mid-Flood	Fine	IS7	16:39:05	2.2	Bottom	3	1	29.09	8.14	27.11	95.8	6.8	2.6	2.3
HKLR	HY/2011/03	2024-09-27	Mid-Flood	Fine	IS7	16:39:21	2.2	Bottom	3	2	29.11	8.13	27.05	96.2	6.8	2.5	3.3
HKLR	HY/2011/03	2024-09-27	Mid-Flood	Fine	IS8(N)	17:11:00	1	Surface	1	1	29.07	8.12	26.97	94.3	6.7	2.6	2.2
HKLR HKLR	HY/2011/03 HY/2011/03	2024-09-27 2024-09-27	Mid-Flood Mid-Flood	Fine Fine	IS8(N) IS8(N)	17:11:18 17:11:09	1 2.9	Surface Bottom	3	2 1	29.11 29.07	8.13 8.11	26.94 27.07	95.2 94.3	6.8 6.7	2.6	1.5 2.5
HKLR	HY/2011/03 HY/2011/03	2024-09-27	Mid-Flood	Fine	IS8(N)	17:11:09	2.9	Bottom	3	2	28.94	8.11	27.07	93.3	6.6	3.0	2.5
HKLR	HY/2011/03 HY/2011/03	2024-09-27	Mid-Flood	Fine	IS(Mf)9	16:48:30	1.0	Surface	1	1	29.20	8.14	26.93	97.6	6.9	2.3	1.9
HKLR	HY/2011/03	2024-09-27	Mid-Flood	Fine	IS(Mf)9	16:48:10	1.0	Surface	1	2	29.19	8.14	26.93	96.9	6.8	2.4	1.3
HKLR	HY/2011/03	2024-09-27	Mid-Flood	Fine	IS(Mf)9	16:48:19	2.5	Bottom	3	1	29.16	8.13	27.03	96.8	6.8	2.8	2.4
HKLR	HY/2011/03	2024-09-27	Mid-Flood	Fine	IS(Mf)9	16:48:02	2.5	Bottom	3	2	29.13	8.13	27.04	96.4	6.8	2.7	2.0
HKLR	HY/2011/03	2024-09-27	Mid-Flood	Sunny	IS10(N)	17:13:08	1.0	Surface	1	1	29.06	8.11	26.43	88.3	6.2	2.9	2.2
HKLR HKLR	HY/2011/03 HY/2011/03	2024-09-27 2024-09-27	Mid-Flood Mid-Flood	Sunny	IS10(N) IS10(N)	17:13:46 17:13:32	1.0 5.2	Surface Middle	2	2	29.11 28.79	8.11 8.08	26.41 27.40	89.3 87.7	6.2 6.1	2.8 3.3	2.0
HKLR	HY/2011/03 HY/2011/03	2024-09-27	Mid-Flood	Sunny	IS10(N)	17:12:56	5.2	Middle	2	2	28.78	8.09	27.40	87.3	6.1	3.3	1.8
HKLR	HY/2011/03	2024-09-27	Mid-Flood	Sunny	IS10(N)	17:12:46	9.3	Bottom	3	1	28.79	8.09	27.50	87.3	6.1	3.5	2.2
HKLR	HY/2011/03	2024-09-27	Mid-Flood	Sunny	IS10(N)	17:13:23	9.3	Bottom	3	2	28.81	8.08	27.51	87.1	6.1	3.6	2.4
HKLR	HY/2011/03	2024-09-27	Mid-Flood	Fine	SR3(N)	16:07:50	1.0	Surface	1	1	29.18	8.13	26.86	97.6	6.9	2.9	2.0
HKLR	HY/2011/03	2024-09-27	Mid-Flood	Fine	SR3(N)	16:07:33	1.0	Surface	1	2	29.18	8.14	26.85	96.6	6.8	2.9	2.3
HKLR	HY/2011/03	2024-09-27	Mid-Flood	Fine	SR3(N)	16:07:41	2.2	Bottom	3	1	29.16	8.13	26.89	96.2	6.8	3.0	2.7
HKLR HKLR	HY/2011/03	2024-09-27 2024-09-27	Mid-Flood Mid-Flood	Fine Fine	SR3(N) SR4(N3)	16:07:22 17:03:07	2.2	Bottom Surface	3	2	29.12 29.11	8.13 8.12	26.95 26.88	95.0 95.1	6.6 6.8	3.2 2.7	2.3
HKLR	HY/2011/03 HY/2011/03	2024-09-27	Mid-Flood	Fine	SR4(N3)	17:03:07	1.0 1.0	Surface	1	2	29.13	8.12	26.88	95.1	6.7	2.7	2.4
HKLR	HY/2011/03	2024-09-27	Mid-Flood	Fine	SR4(N3)	17:02:59	2.8	Bottom	3	1	29.09	8.11	27.05	94.2	6.7	3.0	2.4
HKLR	HY/2011/03	2024-09-27	Mid-Flood	Fine	SR4(N3)	17:02:40	2.8	Bottom	3	2	28.94	8.10	27.11	92.9	6.6	3.0	2.2
HKLR	HY/2011/03	2024-09-27	Mid-Flood	Fine	SR5(N)	17:04:50	1.0	Surface	1	1	29.06	8.12	26.41	89.5	6.3	2.7	2.1
HKLR	HY/2011/03	2024-09-27	Mid-Flood	Fine	SR5(N)	17:04:11	1.0	Surface	1	2	29.02	8.12	26.45	89.0	6.2	2.7	1.7
HKLR	HY/2011/03	2024-09-27	Mid-Flood	Fine	SR5(N)	17:04:39	4.6	Middle	2	1	28.82	8.09	27.27	87.5	6.1	3.1	3.3
HKLR HKLR	HY/2011/03 HY/2011/03	2024-09-27 2024-09-27	Mid-Flood Mid-Flood	Fine Fine	SR5(N)	17:03:59 17:04:27	4.6 8.1	Middle Bottom	2	1	28.81 28.79	8.10 8.08	27.26 27.58	87.2 87.7	6.1	3.1	2.8 3.2
HKLR	HY/2011/03 HY/2011/03	2024-09-27	Mid-Flood	Fine	SR5(N)	17:04:27	8.1	Bottom	3	2	28.77	8.09	27.58	87.1	6.1	3.6	2.6
HKLR	HY/2011/03	2024-09-27	Mid-Flood	Fine	SR10A(N)	18:07:14	1.0	Surface	1	1	28.92	8.12	27.65	89.2	6.2	2.2	2.1
HKLR	HY/2011/03	2024-09-27	Mid-Flood	Fine	SR10A(N)	18:06:29	1.0	Surface	1	2	28.95	8.13	27.62	88.7	6.2	2.1	3.3
HKLR	HY/2011/03	2024-09-27	Mid-Flood	Fine	SR10A(N)	18:06:56	6.5	Middle	2	1	28.77	8.11	28.12	86.8	6.0	2.5	2.1
HKLR	HY/2011/03	2024-09-27	Mid-Flood	Fine	SR10A(N)	18:06:12	6.5	Middle	2	2	28.74	8.11	28.22	87.3	6.1	2.5	2.6
HKLR HKLR	HY/2011/03 HY/2011/03	2024-09-27 2024-09-27	Mid-Flood Mid-Flood	Fine Fine	SR10A(N) SR10A(N)	18:06:01 18:06:46	11.9 11.9	Bottom	3	2	28.74 28.79	8.12 8.11	28.24 28.11	87.4 87.1	6.1 6.0	2.8	2.4 1.7
HKLR	HY/2011/03 HY/2011/03	2024-09-27	Mid-Flood	Fine	SR10B(N2)	18:18:14	1.0	Surface	1	1	28.95	8.11	27.66	88.1	6.1	2.7	3.2
HKLR	HY/2011/03	2024-09-27	Mid-Flood	Fine	SR10B(N2)	18:18:51	1.0	Surface	1	2	28.95	8.11	27.69	88.2	6.1	2.2	2.0
HKLR	HY/2011/03	2024-09-27	Mid-Flood	Fine	SR10B(N2)	18:18:03	3.6	Middle	2	1	28.85	8.10	27.91	87.3	6.1	2.4	2.8
HKLR	HY/2011/03	2024-09-27	Mid-Flood	Fine	SR10B(N2)	18:18:37	3.6	Middle	2	2	28.68	8.10	27.91	87.3	6.1	2.4	3.9
HKLR	HY/2011/03	2024-09-27	Mid-Flood	Fine	SR10B(N2)	18:17:51	6.1	Bottom	3	1	28.80	8.10	28.06	87.2	6.1	2.8	2.6
HKLR	HY/2011/03	2024-09-27	Mid-Flood	Fine	SR10B(N2)	18:18:27	6.1	Bottom	3	2	28.84	8.10	28.00	87.4	6.1	2.8	3.6
HKLR	HY/2011/03 HY/2011/03	2024-09-27 2024-09-27	Mid-Flood Mid-Flood	Fine Fine	CS2(A) CS2(A)	16:13:21 16:12:47	1.0 1.0	Surface Surface	1	2	28.98 28.94	8.12 8.12	26.54 26.60	92.0 92.2	6.4 6.4	2.4	1.5 2.0
HKLR	HY/2011/03 HY/2011/03	2024-09-27	Mid-Flood	Fine	CS2(A)	16:12:47	3.3	Middle	2	1	28.94	8.12	27.27	92.2 89.8	6.3	3.0	2.0
HKLR	HY/2011/03	2024-09-27	Mid-Flood	Fine	CS2(A)	16:13:09	3.3	Middle	2	2	28.80	8.11	27.26	90.0	6.3	2.9	1.9
HKLR	HY/2011/03	2024-09-27	Mid-Flood	Fine	CS2(A)	16:12:26	5.6	Bottom	3	1	28.75	8.11	27.54	89.0	6.2	3.3	1.7
HKLR	HY/2011/03	2024-09-27	Mid-Flood	Fine	CS2(A)	16:13:00	5.6	Bottom	3	2	28.79	8.11	27.51	89.5	6.2	3.3	2.4
HKLR	HY/2011/03	2024-09-27	Mid-Flood	Fine	CS(Mf)5	17:52:04	1.0	Surface	1	1	29.06	8.12	26.91	89.8	6.4	2.0	3.0
HKLR	HY/2011/03	2024-09-27	Mid-Flood	Fine	CS(Mf)5	17:52:44	1.0	Surface	1	2	29.06	8.13	26.93	89.9	6.4	2.0	2.3
HKLR	HY/2011/03	2024-09-27	Mid-Flood	Fine	CS(Mf)5	17:51:50	6.2	Middle	2	1 1	28.61	8.06	27.86	87.4	6.2	2.4	2.6

Proiect	Works	Data (sasar mm dd)	Tide	Weather Condition	Station	Time	Depth, m	Level	Level Code	Replicate	Temperature, °C	На	Salinity, ppt	DO, %	DO, mg/L	Turbidity, NTU	SS, mg/L
HKLR	HY/2011/03	Date (yyyy-mm-dd) 2024-09-27	Mid-Flood	Fine	CS(Mf)5	17:52:29	6.2	Middle	2	Replicate 2	28.61	8.06	27.87	87.3	6.2	2.3	33, mg/L 3.0
HKLR	HY/2011/03	2024-09-27	Mid-Flood	Fine	CS(Mf)5	17:52:19	11.3	Bottom	3	1	28.52	8.06	27.91	86.4	6.1	2.7	1.7
HKLR	HY/2011/03	2024-09-27	Mid-Flood	Fine	CS(Mf)5	17:51:27	11.3	Bottom	3	2	28.48	8.06	28.35	86.2	6.1	2.6	2.0
HKLR	HY/2011/03	2024-09-30	Mid-Fbb	Sunny	IS5	10:40:58	1.0	Surface	1	1	28.26	7.96	27.71	78.4	5.5	3.4	4.5
HKLR	HY/2011/03	2024-09-30	Mid-Ebb	Sunny	IS5	10:41:45	1.0	Surface	1	2	28.18	7.96	27.67	79.0	5.6	3.4	3.9
HKLR	HY/2011/03	2024-09-30	Mid-Ebb	Sunny	IS5	10:40:48	4.2	Middle	2	1	28.21	7.98	28.22	77.7	5.5	3.4	4.3
HKLR	HY/2011/03	2024-09-30	Mid-Ebb	Sunny	IS5	10:41:21	4.2	Middle	2	2	28.33	7.95	28.17	78.7	5.5	3.4	4.4
HKLR	HY/2011/03	2024-09-30	Mid-Ebb	Sunny	IS5	10:40:31	7.4	Bottom	3	1	28.25	7.97	28.21	77.6	5.5	3.4	4.6
HKLR	HY/2011/03	2024-09-30	Mid-Ebb	Sunny	IS5	10:41:12	7.4	Bottom	3	2	28.30	7.96	28.19	78.7	5.5	3.4	3.5
HKLR	HY/2011/03	2024-09-30	Mid-Ebb	Sunny	IS(Mf)6	10:50:34	1.0	Surface	1	1	28.31	7.98	27.74	78.3	5.5	3.2	5.1
HKLR	HY/2011/03	2024-09-30	Mid-Ebb	Sunny	IS(Mf)6	10:50:57	1.0	Surface	1	2	28.28	7.99	27.70	78.7	5.5	3.2	4.0
HKLR	HY/2011/03	2024-09-30	Mid-Ebb	Sunny	IS(Mf)6	10:50:17	2.0	Bottom	3	1	28.08	7.97	27.98	78.0	5.5	3.2	5.4
HKLR	HY/2011/03	2024-09-30	Mid-Ebb	Sunny	IS(Mf)6	10:50:45	2.0	Bottom	3	2	28.35	7.98	27.97	78.4	5.5	3.3	4.3
HKLR	HY/2011/03	2024-09-30	Mid-Ebb	Sunny	IS7	11:00:42	1.0	Surface	1	1	28.27	7.98	27.62	79.8	5.6	3.2	4.9
HKLR	HY/2011/03	2024-09-30	Mid-Ebb	Sunny	IS7	11:00:58	1.0	Surface	1	2	28.25	7.98	27.67	79.7	5.6	3.2	5.3
HKLR	HY/2011/03	2024-09-30	Mid-Ebb	Sunny	IS7	11:00:27	2.0	Bottom	3	1	28.25	7.97	27.74	79.6	5.6	3.2	3.8
HKLR	HY/2011/03	2024-09-30	Mid-Ebb	Sunny	IS7	11:00:50	2.0	Bottom	3	2	28.22	7.98	27.83	79.6	5.6	3.2	4.4
HKLR	HY/2011/03	2024-09-30	Mid-Ebb	Sunny	IS8(N)	11:33:10	1.0	Surface	1	1	28.23	7.97	27.62	79.3	5.6	3.2	4.4
HKLR	HY/2011/03	2024-09-30	Mid-Ebb	Sunny	IS8(N)	11:33:36	1.0	Surface	1	2	28.22	7.97	27.61	79.6	5.6	3.2	4.2
HKLR	HY/2011/03	2024-09-30	Mid-Ebb	Sunny	IS8(N)	11:32:52	2.8	Bottom	3	1	28.20	7.97	27.85	79.2	5.6	3.2	3.8
HKLR	HY/2011/03	2024-09-30	Mid-Ebb	Sunny	IS8(N)	11:33:22	2.8	Bottom	3	2	28.17	7.97	27.82	78.9	5.6	3.2	4.7
HKLR HKLR	HY/2011/03	2024-09-30	Mid-Ebb Mid-Fbb	Sunny	IS(Mf)9 IS(Mf)9	11:10:37	1.0 1.0	Surface	1	2	28.21 28.28	7.98 7.98	27.66 27.66	78.0 77.3	5.5 5.5	3.2 3.2	5.9 4.6
HKLR	HY/2011/03 HY/2011/03	2024-09-30	Mid-Ebb	Sunny	IS(Mf)9	11:11:06	2.5	Surface Bottom	3	1	28.28	7.98	27.81	77.7	5.5	3.2	5.0
HKLR	HY/2011/03 HY/2011/03	2024-09-30	Mid-Ebb	/	IS(Mf)9	11:10:23	2.5	Bottom	3	2	28.10	7.98	27.85	78.1	5.5	3.2	6.3
HKLR	HY/2011/03 HY/2011/03	2024-09-30	Mid-Ebb	Sunny Fine	IS10(N)	11:15:30	1.0	Surface	1	1	28.26	8.12	27.14	82.3	5.8	2.8	4.8
HKLR	HY/2011/03	2024-09-30	Mid-Ebb	Fine	IS10(N)	11:16:10	1.0	Surface	1	2	28.29	8.12	27.13	82.9	5.8	2.7	6.0
HKLR	HY/2011/03	2024-09-30	Mid-Fbb	Fine	IS10(N)	11:15:56	5.3	Middle	2	1	28.05	8.09	27.82	81.6	5.7	3.1	4.7
HKLR	HY/2011/03	2024-09-30	Mid-Fbb	Fine	IS10(N)	11:15:18	5.3	Middle	2	2	28.05	8.10	27.83	81.5	5.7	3.1	5.0
HKLR	HY/2011/03	2024-09-30	Mid-Ebb	Fine	IS10(N)	11:15:08	9.5	Bottom	3	1	28.05	8.10	27.91	81.4	5.7	3.2	4.2
HKLR	HY/2011/03	2024-09-30	Mid-Ebb	Fine	IS10(N)	11:15:46	9.5	Bottom	3	2	28.07	8.09	27.91	81.1	5.7	3.3	5.2
HKLR	HY/2011/03	2024-09-30	Mid-Ebb	Sunny	SR3(N)	10:31:00	1.0	Surface	1	1	28.05	7.97	27.57	80.4	5.7	3.3	4.4
HKLR	HY/2011/03	2024-09-30	Mid-Ebb	Sunny	SR3(N)	10:31:22	1.0	Surface	1	2	28.15	7.97	27.61	80.2	5.6	3.3	5.8
HKLR	HY/2011/03	2024-09-30	Mid-Ebb	Sunny	SR3(N)	10:30:44	2.1	Bottom	3	1	28.07	7.97	27.72	80.0	5.6	3.4	5.6
HKLR	HY/2011/03	2024-09-30	Mid-Ebb	Sunny	SR3(N)	10:31:07	2.1	Bottom	3	2	28.13	7.98	27.89	80.2	5.6	3.3	4.8
HKLR	HY/2011/03	2024-09-30	Mid-Ebb	Sunny	SR4(N3)	11:22:21	1.0	Surface	1	1	28.18	7.98	27.78	79.9	5.6	3.3	5.6
HKLR	HY/2011/03	2024-09-30	Mid-Ebb	Sunny	SR4(N3)	11:22:52	1.0	Surface	1	2	28.18	7.98	27.77	79.7	5.6	3.3	4.5
HKLR	HY/2011/03	2024-09-30	Mid-Ebb	Sunny	SR4(N3)	11:21:58	2.7	Bottom	3	1	28.04	7.97	28.04	79.7	5.6	3.3	5.2
HKLR	HY/2011/03	2024-09-30	Mid-Ebb	Sunny	SR4(N3)	11:22:31	2.7	Bottom	3	2	28.08	7.97	27.98	79.6	5.6	3.3	4.3
HKLR	HY/2011/03	2024-09-30	Mid-Ebb	Fine	SR5(N)	11:06:40	1.0	Surface	1	1	28.26	8.12	27.13	83.6	5.9	2.6	5.9
HKLR	HY/2011/03	2024-09-30	Mid-Ebb	Fine	SR5(N)	11:06:00	1.0	Surface	1	2	28.24	8.12	27.16	83.0	5.8	2.7	4.4
HKLR	HY/2011/03	2024-09-30	Mid-Ebb	Fine	SR5(N)	11:06:28	4.6	Middle	2	1	28.08	8.10	27.73	81.8	5.7	3.0	4.6
HKLR	HY/2011/03	2024-09-30	Mid-Ebb	Fine	SR5(N)	11:05:48	4.6	Middle	2	2	28.07	8.10	27.73	81.6	5.7	3.0	4.8
HKLR	HY/2011/03	2024-09-30	Mid-Ebb	Fine	SR5(N)	11:06:16	8.1	Bottom	3	1	28.05	8.09	27.95	81.7	5.7	3.5	5.8
HKLR	HY/2011/03	2024-09-30	Mid-Ebb	Fine	SR5(N)	11:05:36	8.1	Bottom	3	2	28.04	8.10	27.95	81.4	5.7	3.4	6.6
HKLR	HY/2011/03	2024-09-30	Mid-Ebb	Fine	SR10A(N)	12:18:11	1.0	Surface	1	2	28.20	8.13	28.00	83.1	5.8	2.2	5.7
HKLR HKLR	HY/2011/03 HY/2011/03	2024-09-30 2024-09-30	Mid-Ebb Mid-Ebb	Fine Fine	SR10A(N) SR10A(N)	12:17:24 12:17:51	1.0 6.5	Surface Middle	2	1	28.22 28.06	8.13 8.11	27.99 28.43	83.1 81.0	5.8 5.6	2.2	4.7 5.8
HKLR	HY/2011/03 HY/2011/03	2024-09-30	Mid-Ebb	Fine	SR10A(N)	12:17:51	6.5	Middle	2	2	28.03	8.11	28.43	81.0	5.6	2.4	4.4
HKLR	HY/2011/03 HY/2011/03	2024-09-30	Mid-Ebb	Fine	SR10A(N)	12:17:08	11.9	Bottom	3	1	28.04	8.11	28.51	81.7	5.7	2.4	6.9
HKLR	HY/2011/03 HY/2011/03	2024-09-30	Mid-Ebb	Fine	SR10A(N)	12:17:40	11.9	Bottom	3	2	28.08	8.11	28.43	81.2	5.6	2.5	6.1
HKLR	HY/2011/03	2024-09-30	Mid-Ebb	Fine	SR10B(N2)	12:26:56	1.0	Surface	1	1	28.22	8.12	28.03	82.4	5.7	2.1	5.4
HKLR	HY/2011/03	2024-09-30	Mid-Ebb	Fine	SR10B(N2)	12:27:38	1.0	Surface	1	2	28.22	8.12	28.05	82.2	5.7	2.1	4.8
HKLR	HY/2011/03	2024-09-30	Mid-Ebb	Fine	SR10B(N2)	12:27:23	3.7	Middle	2	1	28.03	8.11	28.27	81.2	5.6	2.3	6.2
HKLR	HY/2011/03	2024-09-30	Mid-Ebb	Fine	SR10B(N2)	12:26:44	3.7	Middle	2	2	28.12	8.11	28.27	81.2	5.7	2.3	5.4
HKLR	HY/2011/03	2024-09-30	Mid-Ebb	Fine	SR10B(N2)	12:26:32	6.3	Bottom	3	1	28.09	8.11	28.40	81.2	5.7	2.6	6.9
HKLR	HY/2011/03	2024-09-30	Mid-Ebb	Fine	SR10B(N2)	12:27:08	6.3	Bottom	3	2	28.12	8.11	28.35	81.2	5.6	2.5	5.4
HKLR	HY/2011/03	2024-09-30	Mid-Ebb	Fine	CS2(A)	10:11:34	1.0	Surface	1	1	28.14	8.12	27.23	85.7	6.0	2.5	6.8
HKLR	HY/2011/03	2024-09-30	Mid-Ebb	Fine	CS2(A)	10:11:01	1.0	Surface	1	2	28.11	8.12	27.27	86.0	6.0	2.5	6.8
HKLR	HY/2011/03	2024-09-30	Mid-Ebb	Fine	CS2(A)	10:11:23	3.3	Middle	2	1	28.00	8.11	27.75	84.0	5.9	3.0	6.6
HKLR	HY/2011/03	2024-09-30	Mid-Ebb	Fine	CS2(A)	10:10:50	3.3	Middle	2	2	27.98	8.11	27.75	84.0	5.9	3.1	5.2
HKLR	HY/2011/03	2024-09-30	Mid-Ebb	Fine	CS2(A)	10:10:39	5.6	Bottom	3	1	27.97	8.10	27.97	83.4	5.9	3.3	4.9
HKLR	HY/2011/03	2024-09-30	Mid-Ebb	Fine	CS2(A)	10:11:14	5.6	Bottom	3	2	27.99	8.11	27.94	83.7	5.9	3.3	4.2
HKLR	HY/2011/03	2024-09-30	Mid-Ebb	Sunny	CS(Mf)5	12:13:06	1	Surface	1	1	28.20	7.99	27.62	80.0	5.6	3.3	5.8
HKLR	HY/2011/03	2024-09-30	Mid-Ebb	Sunny	CS(Mf)5	12:13:54	1	Surface	1	2	28.27	7.98	27.75	80.0	5.6	3.3	7.0
HKLR	HY/2011/03	2024-09-30	Mid-Ebb	Sunny	CS(Mf)5	12:12:49	5.9	Middle	2	1	27.98	7.98	28.22	78.3	5.5	3.3	4.4
HKLR	HY/2011/03	2024-09-30	Mid-Ebb	Sunny	CS(Mf)5	12:13:33	5.9	Middle	2	2	27.99	7.98	28.23	79.9	5.6	3.3	3.7
HKLR	HY/2011/03	2024-09-30	Mid-Ebb	Sunny	CS(Mf)5	12:12:32	10.8	Bottom	3	1	28.00	7.98	28.16	77.7	5.5	3.3	4.6
HKLR	HY/2011/03	2024-09-30	Mid-Ebb	Sunny	CS(Mf)5	12:13:18	10.8	Bottom	3	2	28.02	7.98	28.21	79.8	5.6	3.3	5.6

Mail	Project	Works	Date (yyyy-mm-dd)	Tide	Weather Condition	Station	Time	Depth, m	Level	Level_Code	Replicate	Temperature, °C	pН	Salinity, ppt	DO, %	DO, mg/L	Turbidity, NTU	SS, mg/L
MAIL   MODILAGE   SCHOOL   MC Floor   Sub-Part   Sub-															78.6			
PRINCE   P	HKLR	HY/2011/03	2024-09-30	Mid-Flood	Cloudy					1	2	28.37		27.70				
Part	HKLR	HY/2011/03	2024-09-30	Mid-Flood	Cloudy	IS5	05:57:31	4.3	Middle	2	1	28.09	7.96	28.16	78.4	5.5	3.4	4.2
March   Michael   Michae									Middle		2							
March   Marc																		
MITCH   MITCH   MATCH   MATC																		
											-							
INTERNATION   MARCHAN																		
INCR.   MONTH   MONTH   MARCH   MARC																		
MACH   MYCHIGHT   S284-99   MAF-level   Church   S.   C.   C.   C.   C.   C.   C.   C.																		
MANUAL   M																		
MARIE   MYCHILLES   2384-298   Method   Chouby   6970   0.0629   71   1   1   1   1   1   1   1   1										3	1							
MORE   MORPHING   MORPHON   MORPHO	HKLR										2		8.00					
HINTER   MYSTELLING   2024-0-93   MAF-FORM   Global   G	HKLR		2024-09-30	Mid-Flood	Cloudy	IS8(N)	05:05:07	1	Surface	1	1	28.26	7.96	27.62	78.9	5.6		8.4
INSERT   MYSSILVEN   2014-09-30   Mof-Food   Cooph   Sight   500-518   3.0	HKLR	HY/2011/03	2024-09-30	Mid-Flood	Cloudy	IS8(N)	05:05:25	1	Surface	1	2	28.25	7.96	27.57	78.9	5.6	3.3	7.3
HANDER   MYCOLIDAD   2004-09-20   Modified   Couchy   Shiff(0) (50-25-6)   1.0   Soffice   1   2   27.57   6.00   27.50   79.73   5.6   3.4   5.8	HKLR	HY/2011/03	2024-09-30	Mid-Flood	Cloudy	IS8(N)	05:04:52	3.0	Bottom	3	1	28.13	7.95	27.91	78.5	5.5	3.2	4.8
MARIE   MYZELIZION   2224-05-05   Mode-Rose   Cooply   Spling										3								
MRIA   MY/2011/09   2004-0-90   Mo-Frood   County   SQMPP   957-550   2.7   Bottom   3   2   2.11   8.03   27.95   75.5   5.6   3.1   5.0					Cloudy	-, ,-			Surface	1								
IMBR   MY/2011/09   2034-09-00   Mo-Free   Free   65000   650-06-00   1.0   560-06-00   560-06-00																		
NORS   NY/7311/08   2024-09-30   Maif-Food   Free   513090   0.18-09-4   1.0   Surface   1   1   28.10   8.12   27.88   88.3   8.9   2.4   5.3										_								
MAIR   MY/2011/09   2024-09-30   Modificide   Fine   0.5180   0.51644   1.0   Soffice   1   2   2.83   8.12   27.38   8.86   5.9   2.5   6.7																		
MRIG. MY/2011/03   2024-09-30   MinFroot   Fine   5150/N   051619   3.6   MinGele   2   1   2800   8.10   27.91   81.8   5.7   2.8   5.8																		
NEISE   NY/2011/00   2024-09-30   Mod-Flood   Frine   S150/00   60:1551   S.3   Modelle   Z.   Z.   2.   2.   2.   2.   2.   2.																		
HMRR   HY/2011/03   2024-09-30   M64-Food   Fine   SISQNN   05:1639   9.6   Dottom   3   1   28.01   8.10   27.27   8.15   5.7   3.2   6.0																		
HMRR   HY/2011/03   2004-09-30   Mid-Flood   Cloudy   SSIQIN   05:15-39   9.6   Return   3   2   22.00   8.10   77:79   81:5   5.7   3.2   6.0   1   1   1   1   1   1   1   1   1											_							
Helika   H7/2011/03   2004-09-30   Medi-Roed   Cousty   S889N   806811   1.0   Surface   1   2   28.36   7.97   27.64   81.3   5.7   3.2   5.1											_							
HMRR   HY/2011/03   2024-09-30   M64-Facel Cousty   S88/N)   666748   2.0   80tom   3   1   283.6   7.97   27.64   81.1   5.7   3.2   5.1																		
HMRR   HY/2011/03   2024-09-30   Molf-flood   Cloudy   SSS(N)   60:092-0   2.0   Bottom   3   1   28.34   7.76   77.90   81.3   5.7   3.2   3.8     HMRR   HY/2011/03   2024-09-30   Molf-flood   Cloudy   SSS(N)   60:082-4   2.0   Bottom   3   2   28.31   7.77   7.78   81.1   5.7   3.2   3.8     HMRR   HY/2011/03   2024-09-30   Molf-flood   Cloudy   SS4(N3)   60:181-1   1.0   Surface   1   1   28.25   8.03   27.64   79.4   5.6   3.3   3.6     HMRR   HY/2011/03   2024-09-30   Molf-flood   Cloudy   SS4(N3)   60:181-1   1.0   Surface   1   2   28.16   8.03   27.761   79.2   5.6   3.3   3.8     HMRR   HY/2011/03   2024-09-30   Molf-flood   Cloudy   SS4(N3)   60:181-2   2.8   Bottom   3   1   28.19   8.02   27.722   79.4   5.6   3.3   3.8     HMRR   HY/2011/03   2024-09-30   Molf-flood   Cloudy   SS4(N3)   60:181-2   2.8   Bottom   3   2   28.00   8.02   27.722   79.4   5.6   3.3   3.8     HMRR   HY/2011/03   2024-09-30   Molf-flood   Cloudy   SS4(N3)   60:181-2   2.8   Bottom   3   2   2.00   8.02   27.727   79.1   5.6   3.3   3.8     HMRR   HY/2011/03   2024-09-30   Molf-flood   Cloudy   SS4(N3)   60:181-2   2.8   Bottom   3   2   2.00   8.02   27.727   79.1   5.6   3.3   3.8     HMRR   HY/2011/03   2024-09-30   Molf-flood   Cloudy   SS4(N3)   60:181-2   2.8   Bottom   3   2   2.00   8.00   27.737   79.1   5.6   2.3   5.5     HMRR   HY/2011/03   2024-09-30   Molf-flood   Cloudy   SS4(N3)   60:181-2   2.8   1.0   2.00					,					1	2							
HMRR   HY/2011/63   2024-09-30   Mid-Flood   Cloudy   SARIN3   65:151   1.0   Surface   1   2   22:15   8.03   27:54   79.4   5.6   3.3   3.6     HMRR   HY/2011/63   2024-09-30   Mid-Flood   Cloudy   SARIN3   65:151   1.0   Surface   1   2   22:15   8.03   27:51   79.2   5.6   3.3   3.8     HMRR   HY/2011/63   2024-09-30   Mid-Flood   Cloudy   SARIN3   65:1437   2.8   Bottom   3   1   22:19   8.02   27:92   79.4   5.6   3.3   4.6     HMRR   HY/2011/63   2024-09-30   Mid-Flood   Flood   F																		
HMLR   11/7011/03   2024-09-30   Mel-flood   Gloudy   SMR(N3)   05.1511   1.0   Surface   1   2   28.16   8.03   27.61   79.2   5.6   3.3   3.8     HMLR   11/7011/03   2024-09-30   Mel-flood   Gloudy   SMR(N3)   05.1457   2.8   Bottom   3   2   28.09   8.02   27.787   79.1   5.6   3.3   5.8     HMLR   11/7011/03   2024-09-30   Mel-flood   Fine   SMS(N)   05.2684   1.0   Surface   1   1   28.12   8.12   27.743   82.1   5.8   2.5   5.3     HMLR   11/7011/03   2024-09-30   Mel-flood   Fine   SMS(N)   05.2684   1.0   Surface   1   2   28.13   8.12   27.742   82.1   5.8   2.5   5.3     HMLR   11/7011/03   2024-09-30   Mel-flood   Fine   SMS(N)   05.2684   1.0   Surface   1   2   28.13   8.12   27.742   82.1   5.8   2.4   4.0     HMLR   11/7011/03   2024-09-30   Mel-flood   Fine   SMS(N)   05.2551   4.5   Middle   2   2   28.03   8.10   27.284   60.9   5.7   2.8   4.4     HMLR   11/7011/03   2024-09-30   Mel-flood   Fine   SMS(N)   05.2551   4.5   Middle   2   2   28.03   8.10   27.284   60.9   5.7   2.8   4.4     HMLR   11/7011/03   2024-09-30   Mel-flood   Fine   SMS(N)   05.2622   8.0   Bottom   3   1   27.99   8.10   28.02   8.11   5.7   2.8   4.4     HMLR   11/7011/03   2024-09-30   Mel-flood   Fine   SMS(N)   05.2622   8.0   Bottom   3   2   28.00   8.10   27.61   8.17   5.7   3.1   5.4     HMLR   11/7011/03   2024-09-30   Mel-flood   Fine   SMS(N)   05.2622   8.0   Bottom   3   2   28.00   8.11   27.60   8.19   5.7   3.2   4.3     HMLR   11/7011/03   2024-09-30   Mel-flood   Fine   SMS(N)   04.1925   1.0   Surface   1   2   28.11   8.11   27.60   8.19   5.7   1.9   6.7     HMLR   11/7011/03   2024-09-30   Mel-flood   Fine   SMS(N)   05.2622   8.0   Bottom   3   2   28.00   8.11   27.60   8.19   5.7   1.9   6.7     HMLR   11/7011/03   2024-09-30   Mel-flood   Fine   SMS(N)   04.1925   1.0   Surface   1   2   28.11   8.11   27.50   8.15   5.7   1.9   6.7     HMLR   11/7011/03   2024-09-30   Mel-flood   Fine   SMS(N)   04.1925   1.0   Surface   1   2   28.03   8.0   8.09   27.79   8.5   6.0   2.0   6.5     HMLR	HKLR	HY/2011/03	2024-09-30	Mid-Flood	Cloudy	SR3(N)	06:08:24	2.0	Bottom	3	2	28.31	7.97	27.81	81.1	5.7	3.2	4.6
HMRR   HV/2011/03   2024-09-30   Mel-flood   Cloudy   SR4N3  05.14-32   Z.8   Bottom 3   1   28.19   8.02   27.79   79.4   5.6   3.3   4.6	HKLR	HY/2011/03	2024-09-30	Mid-Flood	Cloudy	SR4(N3)	05:14:47	1.0	Surface	1	1	28.25	8.03	27.64	79.4	5.6	3.3	3.6
MIX.B   MIY/2011/03   2024-09-30   Mid-Flood   Fine   SSIS(N)   55:448   1.0   Surface   1   2   28.13   8.12   27.43   82.11   5.8   2.5   5.3	HKLR	HY/2011/03	2024-09-30	Mid-Flood	Cloudy	SR4(N3)	05:15:11		Surface	1	2	28.16						3.8
HKIR   HY/2011/03   2024-09-30   Mid-Flood   Fine   SSE(N)   05:26:48   1.0   Surface   1   2   28:13   8.12   27:43   82:1   5.8   2.5   5.3																		
HKKR   HY/2011/03   2024-09-30   Mid-Flood   Fine   SRS(N)   05:26-04   1.0   Surface   1   2   28.13   8.12   27.42   82.1   5.8   2.4   4.0																		
HKIR   HY/2011/03   2024-09-30   Mid-Fbod   Fine   SRS(N)   05.2633   4.5   Middle   2   1   28.03   8.10   27.28   89.9   5.7   2.8   4.4																		
HKIR   HY/2011/03   2024-09-30   Mid-Flood   Fine   SSS(N)   05:25:3   4.5   Middle   2   2   28.03   8.10   27.28   8.11   5.7   2.8   4.4																		
HKIR HY2011/03 2024-09-30 MId-Flood Fine SSS(N) 0525-22 8.0 Bottom 3 1 27.99 8.10 28.02 81.1 5.7 3.1 5.4 HKIR HY2011/03 2024-09-30 MId-Flood Fine SRIDA(N) 04:20:08 1.0 Surface 1 1 2 28.00 8.10 27.00 81.0 27.00 81.0 28.00 81.0 81.0 81.0 81.0 81.0 81.0 81.0																		
HKIR   HY/2011/03   2024-09-30   Mid-Flood   Fine   SRS[N]   05:2622   8.0   Bottom   3   2   28:00   8.10   28:00   8:09   5.7   3.2   4.3																		
HKLR   HY/2011/03   2024-09-30   Mid-Flood   Fine   SR10A(N)   04:19-25   1.0   Surface   1   1   28.20   8.11   27.61   81.7   5.7   1.9   6.7																		
HKR   HY/2011/03   2024-09-30   Mid-Flood   Fine   SR10A(N)   04:19-25   1.0   Surface   1   2   28.21   8.11   27.60   81.9   5.7   1.9   4.9																		
HKIR   HY/2011/03   2024-09-30   Mid-Flood   Fine   SR10A(N)   04:19-09   6.5   Middle   2   1   28.03   8.09   28.15   80.7   5.6   2.2   6.7																		
HKLR   HY/2011/03   2024-09-30   Mid-Flood   Fine   SR10A(N)   04:19-51   6.5   Middle   2   2   2.80.3   8.09   28.16   8.00   5.6   2.1   6.3																		
HKRR   HY/2011/03   2024-09-30   Mid-Flood   Fine   SR10A(N)   04:18:58   12.0   Bottom   3   1   28.04   8.09   28.23   80.6   5.6   2.6   6.0																		
HKLR   HY/2011/03   2024-09-30   Mid-Flood   Fine   SR10B(N2)   04-09-46   1.0   Surface   1   1   28.21   8.11   27.59   85.2   6.0   1.9   5.5																		
HKLR   HY/2011/03   2024-09-30   Mid-Flood   Fine   SR10B(N2)   04:09:05   1.0   Surface   1   2   28.20   8.09   27.59   85.1   6.0   2.0   4.5	HKLR	HY/2011/03	2024-09-30	Mid-Flood	Fine	SR10A(N)	04:19:41	12.0	Bottom	3	2	28.07	8.09	28.25	80.3	5.6	2.6	7.0
HKLR   HY/2011/03   2024-09-30   Mid-Flood   Fine   SR10B(N2)   04-08:49   3.7   Middle   2   1   28.08   8.08   27.95   83.0   5.8   2.2   5.2	HKLR	HY/2011/03	2024-09-30	Mid-Flood	Fine	SR10B(N2)	04:09:46		Surface	1	1				85.2			
HKLR   HY/2011/03   2024-09-30   Mid-Flood   Fine   SR10B(N2)   04-09:30   3.7   Middle   2   2   28.09   8.09   27.91   81.8   5.7   2.2   4.0																		
HKIR HY/2011/03 2024-09-30 Mid-Flood Fine SR10B(N2) 04:09:19 6.3 Bottom 3 1 28:07 8.08 28:13 81.4 5.7 2.5 5.2  HKIR HY/2011/03 2024-09-30 Mid-Flood Fine SR10B(N2) 04:08:36 6.3 Bottom 3 2 27:93 8.07 28:16 81.7 5.7 2.4 4.3  HKIR HY/2011/03 2024-09-30 Mid-Flood Fine CS2(A) 06:18:00 1.0 Surface 1 1 28:05 8.13 27.43 83.4 5.9 2.9 5.2  HKIR HY/2011/03 2024-09-30 Mid-Flood Fine CS2(A) 06:17:22 1.0 Surface 1 2 28:04 8.13 27.45 83.5 5.9 2.8 5.0  HKIR HY/2011/03 2024-09-30 Mid-Flood Fine CS2(A) 06:17:47 3.3 Middle 2 1 27:97 8.12 27:75 82.6 5.8 3.0 4.8  HKIR HY/2011/03 2024-09-30 Mid-Flood Fine CS2(A) 06:17:10 3.3 Middle 2 1 27:97 8.12 27:75 82.6 5.8 3.1 5.6  HKIR HY/2011/03 2024-09-30 Mid-Flood Fine CS2(A) 06:17:10 3.3 Middle 2 2 2 27:97 8.13 27:72 82.5 5.8 3.1 5.6  HKIR HY/2011/03 2024-09-30 Mid-Flood Fine CS2(A) 06:17:37 5.6 Bottom 3 1 27:95 8.12 27:96 82.0 5.8 3.3 4.8  HKIR HY/2011/03 2024-09-30 Mid-Flood Fine CS2(A) 06:16:59 5.6 Bottom 3 1 27:95 8.12 27:96 82.0 5.8 3.3 4.8  HKIR HY/2011/03 2024-09-30 Mid-Flood Cloudy CS(Mf)5 04:21:14 1.0 Surface 1 1 28:21 8.01 27:58 79:7 5.6 3.3 4.0  HKIR HY/2011/03 2024-09-30 Mid-Flood Cloudy CS(Mf)5 04:22:02 1.0 Surface 1 2 28:22 8.04 27:53 81.5 5.7 3.3 4.4  HKIR HY/2011/03 2024-09-30 Mid-Flood Cloudy CS(Mf)5 04:22:02 1.0 Surface 1 2 28:22 8.04 27:53 81.5 5.7 3.3 4.4  HKIR HY/2011/03 2024-09-30 Mid-Flood Cloudy CS(Mf)5 04:22:02 1.0 Surface 1 2 28:22 8.04 27:53 81.5 5.7 3.3 4.4  HKIR HY/2011/03 2024-09-30 Mid-Flood Cloudy CS(Mf)5 04:22:02 1.0 Surface 1 2 28:22 8.04 27:53 81.5 5.7 3.3 4.4  HKIR HY/2011/03 2024-09-30 Mid-Flood Cloudy CS(Mf)5 04:22:02 1.0 Surface 1 2 28:22 8.04 27:53 81.5 5.7 3.3 4.4  HKIR HY/2011/03 2024-09-30 Mid-Flood Cloudy CS(Mf)5 04:22:02 1.0 Surface 1 2 28:22 8.04 27:53 81.5 5.7 3.3 4.4  HKIR HY/2011/03 2024-09-30 Mid-Flood Cloudy CS(Mf)5 04:22:02 1.0 Surface 1 2 28:22 8.04 27:53 81.5 5.7 3.3 4.4  HKIR HY/2011/03 2024-09-30 Mid-Flood Cloudy CS(Mf)5 04:20:03 11.2 Bottom 3 1 28:09 79:8 28:19 77:9 5.5 3.3 6.8																		
HKLR   HY/2011/03   2024-09-30   Mid-Flood   Fine   SR108(N2)   04-08:36   6.3   Bottom   3   2   27.93   8.07   28.16   81.7   5.7   2.4   4.3     HKLR   HY/2011/03   2024-09-30   Mid-Flood   Fine   CS2(A)   06:18:00   1.0   Surface   1   1   28.05   8.13   27.43   83.4   5.9   2.9   5.2     HKLR   HY/2011/03   2024-09-30   Mid-Flood   Fine   CS2(A)   06:17:27   1.0   Surface   1   2   28.04   8.13   27.45   83.5   5.9   2.8   5.0     HKLR   HY/2011/03   2024-09-30   Mid-Flood   Fine   CS2(A)   06:17:47   3.3   Middle   2   1   27.97   8.12   27.75   82.6   5.8   3.0   4.8     HKLR   HY/2011/03   2024-09-30   Mid-Flood   Fine   CS2(A)   06:17:10   3.3   Middle   2   2   27.97   8.13   27.72   82.5   5.8   3.1   5.6     HKLR   HY/2011/03   2024-09-30   Mid-Flood   Fine   CS2(A)   06:17:37   5.6   Bottom   3   1   27.95   8.12   27.96   82.1   5.8   3.4   4.6     HKLR   HY/2011/03   2024-09-30   Mid-Flood   Fine   CS2(A)   06:16:59   5.6   Bottom   3   2   27.93   8.12   27.96   82.1   5.8   3.4   4.6     HKLR   HY/2011/03   2024-09-30   Mid-Flood   Cloudy   CS(Mf)5   04:21:14   1.0   Surface   1   2   28.21   8.01   27.58   79.7   5.6   8.3   3.4   4.6     HKLR   HY/2011/03   2024-09-30   Mid-Flood   Cloudy   CS(Mf)5   04:22:02   1.0   Surface   1   2   28.22   8.04   27.53   81.5   5.7   3.3   4.4     HKLR   HY/2011/03   2024-09-30   Mid-Flood   Cloudy   CS(Mf)5   04:22:02   1.0   Surface   1   2   28.22   8.04   27.53   81.5   5.7   3.3   4.4     HKLR   HY/2011/03   2024-09-30   Mid-Flood   Cloudy   CS(Mf)5   04:22:02   1.0   Surface   1   2   28.23   7.99   28.20   7.8   5.5   3.3   4.0     HKLR   HY/2011/03   2024-09-30   Mid-Flood   Cloudy   CS(Mf)5   04:20:39   11.2   Bottom   3   1   28.09   7.98   28.19   77.9   5.5   3.3   6.8     HKLR   HY/2011/03   2024-09-30   Mid-Flood   Cloudy   CS(Mf)5   04:20:39   11.2   Bottom   3   1   28.09   7.98   28.19   77.9   5.5   3.3   6.8     HKLR   HY/2011/03   2024-09-30   Mid-Flood   Cloudy   CS(Mf)5   04:20:39   11.2   Bottom   3   1   28.09   7.98   28.19   77.																		
HKLR HY/2011/03 2024-09-30 Mid-Flood Fine CS2(A) 06:18:00 1.0 Surface 1 1 28:05 8.13 27.43 83.4 5.9 2.9 5.2 HKLR HY/2011/03 2024-09-30 Mid-Flood Fine CS2(A) 06:17:22 1.0 Surface 1 2 28:04 8.13 27.45 83.5 5.9 2.8 5.0 HKLR HY/2011/03 2024-09-30 Mid-Flood Fine CS2(A) 06:17:47 3.3 Middle 2 1 1 27.97 8.12 27.75 82.6 5.8 3.0 4.8 HKLR HY/2011/03 2024-09-30 Mid-Flood Fine CS2(A) 06:17:10 3.3 Middle 2 2 2 27.97 8.13 27.72 82.5 5.8 3.1 5.6 HKLR HY/2011/03 2024-09-30 Mid-Flood Fine CS2(A) 06:17:37 5.6 Bottom 3 1 27.95 8.12 27.96 82.1 5.8 3.4 4.6 HKLR HY/2011/03 2024-09-30 Mid-Flood Fine CS2(A) 06:16:59 5.6 Bottom 3 1 27.95 8.12 27.96 82.1 5.8 3.4 4.6 HKLR HY/2011/03 2024-09-30 Mid-Flood Cloudy CS(Mf)5 04:21:14 1.0 Surface 1 1 28:21 8.01 27.58 79.7 5.6 3.3 4.0 HKLR HY/2011/03 2024-09-30 Mid-Flood Cloudy CS(Mf)5 04:22:02 1.0 Surface 1 2 28:22 8.04 27.53 81.5 5.7 3.3 4.4 HKLR HY/2011/03 2024-09-30 Mid-Flood Cloudy CS(Mf)5 04:22:02 1.0 Surface 1 2 28:22 8.04 27.53 81.5 5.7 3.3 4.4 HKLR HY/2011/03 2024-09-30 Mid-Flood Cloudy CS(Mf)5 04:22:02 1.0 Surface 1 2 28:22 8.04 27.53 81.5 5.7 3.3 4.4 HKLR HY/2011/03 2024-09-30 Mid-Flood Cloudy CS(Mf)5 04:22:02 1.0 Surface 1 28:13 7.99 28:20 78:3 5.5 3.3 4.0 HKLR HY/2011/03 2024-09-30 Mid-Flood Cloudy CS(Mf)5 04:20:39 11.2 Bottom 3 1 28:09 7.98 28:19 77.9 5.5 5.3 3.3 6.8																		
HKLR HY/2011/03 2024-09-30 Mid-Flood Fine CS2(A) 06:17:22 1.0 Surface 1 2 28.04 8.13 27.45 83.5 5.9 2.8 5.0 HKLR HY/2011/03 2024-09-30 Mid-Flood Fine CS2(A) 06:17:47 3.3 Middle 2 1 27.97 8.12 27.75 82.6 5.8 3.0 4.8 HKLR HY/2011/03 2024-09-30 Mid-Flood Fine CS2(A) 06:17:10 3.3 Middle 2 2 2 27.97 8.13 27.72 82.5 5.8 3.1 5.6 HKLR HY/2011/03 2024-09-30 Mid-Flood Fine CS2(A) 06:17:37 5.6 Bottom 3 1 27.95 8.12 27.96 82.1 5.8 3.4 4.6 HKLR HY/2011/03 2024-09-30 Mid-Flood Fine CS2(A) 06:16:59 5.6 Bottom 3 1 27.95 8.12 27.96 82.1 5.8 3.4 4.6 HKLR HY/2011/03 2024-09-30 Mid-Flood Fine CS2(A) 06:16:59 5.6 Bottom 3 2 27.93 8.12 27.96 82.0 5.8 3.3 4.8 HKLR HY/2011/03 2024-09-30 Mid-Flood Cloudy CS(MI)5 04:21:14 1.0 Surface 1 1 2 28.12 8.01 27.58 79.7 5.6 3.3 4.0 HKLR HY/2011/03 2024-09-30 Mid-Flood Cloudy CS(MI)5 04:22:02 1.0 Surface 1 2 28.22 8.04 27.53 81.5 5.7 3.3 4.4 HKLR HY/2011/03 2024-09-30 Mid-Flood Cloudy CS(MI)5 04:22:02 1.0 Surface 1 2 28.22 8.04 27.53 81.5 5.7 3.3 4.4 HKLR HY/2011/03 2024-09-30 Mid-Flood Cloudy CS(MI)5 04:22:02 1.0 Mid-Flood Cloudy CS(MI)5 04:20:58 6.1 Middle 2 1 28.13 7.99 28.20 78.3 5.5 3.3 4.0 HKLR HY/2011/03 2024-09-30 Mid-Flood Cloudy CS(MI)5 04:20:58 6.1 Middle 2 2 2 28.21 8.02 28.23 79.6 5.6 3.3 3.4 U.0 HKLR HY/2011/03 2024-09-30 Mid-Flood Cloudy CS(MI)5 04:20:58 6.1 Middle 2 2 2 28.21 8.02 28.23 79.6 5.6 3.3 3.4 U.0 HKLR HY/2011/03 2024-09-30 Mid-Flood Cloudy CS(MI)5 04:20:59 11.2 Bottom 3 1 28.09 7.98 28.19 77.9 5.5 3.3 6.8																		
HKLR HY/2011/03 2024-09-30 Mid-Flood Fine CS2(A) 06:17:47 3.3 Middle 2 1 27.97 8.12 27.75 82.6 5.8 3.0 4.8  HKLR HY/2011/03 2024-09-30 Mid-Flood Fine CS2(A) 06:17:10 3.3 Middle 2 2 2 27.97 8.13 27.72 82.5 5.8 3.1 5.6  HKLR HY/2011/03 2024-09-30 Mid-Flood Fine CS2(A) 06:17:37 5.6 Bottom 3 1 27.95 8.12 27.96 82.0 5.8 3.1 5.6  HKLR HY/2011/03 2024-09-30 Mid-Flood Fine CS2(A) 06:16:59 5.6 Bottom 3 2 27.93 8.12 27.96 82.0 5.8 3.3 4.8  HKLR HY/2011/03 2024-09-30 Mid-Flood Cloudy CS(Mf)5 04:21:14 1.0 Surface 1 1 28.21 8.01 27.58 79.7 5.6 3.3 4.0  HKLR HY/2011/03 2024-09-30 Mid-Flood Cloudy CS(Mf)5 04:22:14 1.0 Surface 1 2 28.22 8.04 27.53 81.5 5.7 3.3 4.4  HKLR HY/2011/03 2024-09-30 Mid-Flood Cloudy CS(Mf)5 04:22:02 1.0 Surface 1 2 28.22 8.04 27.53 81.5 5.7 3.3 4.4  HKLR HY/2011/03 2024-09-30 Mid-Flood Cloudy CS(Mf)5 04:22:02 6.1 Middle 2 1 28.13 7.99 28.20 78.3 5.5 3.3 4.0  HKLR HY/2011/03 2024-09-30 Mid-Flood Cloudy CS(Mf)5 04:21:42 6.1 Middle 2 2 2 28.21 8.02 28.23 79.6 5.6 3.3 3.4  HKLR HY/2011/03 2024-09-30 Mid-Flood Cloudy CS(Mf)5 04:20:39 11.2 Bottom 3 1 28.09 7.98 28.19 77.9 5.5 3.3 6.8																		
HKLR HY/2011/03 2024-09-30 Mid-Flood Fine CS2(A) 06:17:10 3.3 Middle 2 2 2 27:97 8.13 27.72 82.5 5.8 3.1 5.6  HKLR HY/2011/03 2024-09-30 Mid-Flood Fine CS2(A) 06:17:37 5.6 Bottom 3 1 27:95 8.12 27:96 82.1 5.8 3.4 4.6  HKLR HY/2011/03 2024-09-30 Mid-Flood Cloudy CS(Mf)5 04:21:14 1.0 Surface 1 1 2 82.1 8.01 27:58 79.7 5.6 3.3 4.0  HKLR HY/2011/03 2024-09-30 Mid-Flood Cloudy CS(Mf)5 04:22:02 1.0 Surface 1 2 28.22 8.04 27:53 81.5 5.7 3.3 4.4  HKLR HY/2011/03 2024-09-30 Mid-Flood Cloudy CS(Mf)5 04:20:29 1.0 Surface 1 2 28.22 8.04 27:53 81.5 5.7 3.3 4.4  HKLR HY/2011/03 2024-09-30 Mid-Flood Cloudy CS(Mf)5 04:20:20 1.0 Surface 1 2 28.22 8.04 27:53 81.5 5.7 3.3 4.4  HKLR HY/2011/03 2024-09-30 Mid-Flood Cloudy CS(Mf)5 04:20:24 6.1 Middle 2 1 28.13 7.99 28.20 78.3 5.5 3.3 4.0  HKLR HY/2011/03 2024-09-30 Mid-Flood Cloudy CS(Mf)5 04:20:39 11.2 Bottom 3 1 28.09 7.98 28.19 77.9 5.5 3.3 6.8																		
HKLR HY/2011/03 2024-09-30 Mid-Flood Fine CS2(A) 06:17:37 5.6 Bottom 3 1 27.95 8.12 27.96 82.1 5.8 3.4 4.6 HKLR HY/2011/03 2024-09-30 Mid-Flood Fine CS2(A) 06:16:59 5.6 Bottom 3 2 27.93 8.12 27.96 82.0 5.8 3.3 4.8 UKLR HY/2011/03 2024-09-30 Mid-Flood Cloudy CS(Mf)5 04:21:14 1.0 Surface 1 1 1 28.21 8.01 27.58 79.7 5.6 3.3 4.0 UKLR HY/2011/03 2024-09-30 Mid-Flood Cloudy CS(Mf)5 04:22:02 1.0 Surface 1 2 28.22 8.04 27.53 81.5 5.7 3.3 4.4 UKLR HY/2011/03 2024-09-30 Mid-Flood Cloudy CS(Mf)5 04:22:02 1.0 Surface 1 2 28.22 8.04 27.53 81.5 5.7 3.3 4.4 UKLR HY/2011/03 2024-09-30 Mid-Flood Cloudy CS(Mf)5 04:22:02 1.0 Mid-Flood Cloudy CS(Mf)5 04:20:30 1.0 Surface 1 2 28.13 7.99 28.20 78.3 5.5 3.3 4.0 UKLR HY/2011/03 2024-09-30 Mid-Flood Cloudy CS(Mf)5 04:20:39 1.1 Middle 2 1 28.13 7.99 28.20 78.3 5.5 3.3 4.0 UKLR HY/2011/03 2024-09-30 Mid-Flood Cloudy CS(Mf)5 04:20:39 11.2 Bottom 3 1 28.09 7.98 28.19 77.9 5.5 3.3 6.8																		
HKLR HY/2011/03 2024-09-30 Mid-Flood Fine CS2(A) 06:16:59 5.6 Bottom 3 2 27:93 8.12 27:96 82.0 5.8 3.3 4.8  HKLR HY/2011/03 2024-09-30 Mid-Flood Cloudy CS(Mf)5 04:21:14 1.0 Surface 1 1 28:21 8.01 27:58 79:7 5.6 3.3 4.0  HKLR HY/2011/03 2024-09-30 Mid-Flood Cloudy CS(Mf)5 04:22:02 1.0 Surface 1 2 28:22 8.04 27:53 81:5 5.7 3.3 4.4  HKLR HY/2011/03 2024-09-30 Mid-Flood Cloudy CS(Mf)5 04:20:58 6.1 Middle 2 1 28:13 7:99 28:20 78:3 5.5 3.3 4.0  HKLR HY/2011/03 2024-09-30 Mid-Flood Cloudy CS(Mf)5 04:21:42 6.1 Middle 2 1 28:13 7:99 28:23 79:6 5.6 3.3 3.4  HKLR HY/2011/03 2024-09-30 Mid-Flood Cloudy CS(Mf)5 04:20:39 11.2 Bottom 3 1 28:09 7:98 28:19 77:9 5.5 3.3 6.8																		
HKLR HY/2011/03 2024-09-30 Mid-Flood Cloudy CS(Mf)5 04:21:14 1.0 Surface 1 1 28:21 8.01 27:58 79.7 5.6 3.3 4.0  HKLR HY/2011/03 2024-09-30 Mid-Flood Cloudy CS(Mf)5 04:22:02 1.0 Surface 1 2 28:22 8.04 27:53 81.5 5.7 3.3 4.4  HKLR HY/2011/03 2024-09-30 Mid-Flood Cloudy CS(Mf)5 04:20:58 6.1 Middle 2 1 28:13 7.99 28:20 78:3 5.5 3.3 4.0  HKLR HY/2011/03 2024-09-30 Mid-Flood Cloudy CS(Mf)5 04:21:42 6.1 Middle 2 2 2 28:21 8.02 28:23 79:6 5.6 3.3 3.4  HKLR HY/2011/03 2024-09-30 Mid-Flood Cloudy CS(Mf)5 04:20:39 11.2 Bottom 3 1 28:09 7:98 28:19 77:9 5.5 3.3 6.8																		
HKLR         HY/2011/03         2024-09-30         Mid-Flood         Cloudy         CS(Mf)5         04:22:02         1.0         Surface         1         2         28.22         8.04         27.53         81.5         5.7         3.3         4.4           HKLR         HY/2011/03         2024-09-30         Mid-Flood         Cloudy         CS(Mf)5         04:20:58         6.1         Middle         2         1         28.13         7.99         28.20         78.3         5.5         3.3         4.0           HKLR         HY/2011/03         2024-09-30         Mid-Flood         Cloudy         CS(Mf)5         04:21:42         6.1         Middle         2         2         28.21         8.02         28.23         79.6         5.6         3.3         3.4           HKLR         HY/2011/03         2024-09-30         Mid-Flood         Cloudy         CS(Mf)5         04:20:39         11.2         Bottom         3         1         28.09         7.98         28.19         77.9         5.5         3.3         6.8																		
HKLR         HY/2011/03         2024-09-30         Mid-Flood         Cloudy         CS(Mf)5         04:20:58         6.1         Middle         2         1         28.13         7.99         28.20         78.3         5.5         3.3         4.0           HKLR         HY/2011/03         2024-09-30         Mid-Flood         Cloudy         CS(Mf)5         04:21:42         6.1         Middle         2         2         28.21         8.02         28.23         79.6         5.6         3.3         3.4           HKLR         HY/2011/03         2024-09-30         Mid-Flood         Cloudy         CS(Mf)5         04:20:39         11.2         Bottom         3         1         28.09         7.98         28.19         77.9         5.5         3.3         6.8																		
HKLR HY/2011/03 2024-09-30 Mid-Flood Cloudy CS(Mf)5 04:21:42 6.1 Middle 2 2 2 28.21 8.02 28.23 79.6 5.6 3.3 3.4  HKLR HY/2011/03 2024-09-30 Mid-Flood Cloudy CS(Mf)5 04:20:39 11.2 Bottom 3 1 28.09 7.98 28.19 77.9 5.5 3.3 6.8																		
HKLR HY/2011/03 2024-09-30 Mid-Flood Cloudy CS(Mf)5 04:20:39 11.2 Bottom 3 1 28.09 7.98 28.19 77.9 5.5 3.3 6.8					·						2							
											1							
	HKLR		2024-09-30	Mid-Flood		CS(Mf)5	04:21:31		Bottom	3	2	28.11		28.25	79.6			6.0

Project	Works HY/2011/03	Date (yyyy-mm-dd)	Tide	Weather Condition	Station	Time	Depth, m	Level	Level_Code	Replicate	Temperature, °C	pH	Salinity, ppt	DO, %	DO, mg/L	Turbidity, NTU	SS, mg/L
HKLR HKLR	HY/2011/03 HY/2011/03 HY/2011/03	2024-10-02 2024-10-02 2024-10-02	Mid-Ebb Mid-Ebb Mid-Ebb	Fine Fine Fine	ISS ISS ISS	11:37:54 11:37:21 11:37:09	1.0 1.0 4.2	Surface Surface Middle	1 1 2	2	27.52 27.49 27.35	8.12 8.12 8.08	26.08 26.11 26.27	86.1 85.9 85.0	6.1 6.0 6.0	2.9 2.9 2.8	4.6 4.9 5.8
HKLR HKLR	HY/2011/03 HY/2011/03	2024-10-02 2024-10-02	Mid-Ebb Mid-Ebb	Fine Fine	IS5 IS5	11:37:42 11:37:33	4.2 7.4	Middle Bottom	2	1	27.37 27.34	8.09 8.08	26.26 26.62	85.2 85.1	6.0	3.0 3.2	5.4 6.3
HKLR HKLR HKLR	HY/2011/03 HY/2011/03 HY/2011/03	2024-10-02 2024-10-02 2024-10-02	Mid-Ebb Mid-Ebb Mid-Ebb	Fine Fine Fine	IS5 IS(Mf)6 IS(Mf)6	11:37:00 11:46:00 11:46:21	7.4 1.0 1.0	Surface Surface	3 1	1 2	27.32 27.57 27.49	8.08 8.10 8.11	26.60 25.85 26.32	84.5 87.8 88.0	5.9 6.2 6.2	2.9 2.8 2.7	5.4 5.7 5.4
HKLR	HY/2011/03 HY/2011/03	2024-10-02 2024-10-02 2024-10-02	Mid-Ebb Mid-Ebb	Fine Fine	IS(Mf)6 IS(Mf)6	11:45:49 11:46:10	2.2	Bottom Bottom	3 3	1 2	27.46 27.46	8.11 8.11	26.21 26.40	86.0 87.0	6.1	3.2 3.0	5.5 5.4
HKLR HKLR	HY/2011/03 HY/2011/03	2024-10-02 2024-10-02	Mid-Ebb Mid-Ebb	Fine Fine	IS7	11:56:55 11:56:39	1.0	Surface Surface	1	2	27.52 27.48	8.11 8.11	26.16 26.30	88.4 87.1	6.2	2.2 2.5	4.7 5.5
HKLR HKLR HKLR	HY/2011/03 HY/2011/03 HY/2011/03	2024-10-02 2024-10-02 2024-10-02	Mid-Ebb Mid-Ebb Mid-Ebb	Fine Fine Fine	IS7 IS7 IS8(N)	11:56:28 11:56:46 12:27:25	2.2 2.2 1.0	Bottom Bottom Surface	3 3 1	2	27.48 27.47 27.29	8.12 8.11 8.12	26.25 26.35 25.89	86.6 86.7 88.5	6.1 6.1 6.4	2.5 2.6 2.5	5.6 5.3 5.0
HKLR	HY/2011/03 HY/2011/03	2024-10-02 2024-10-02 2024-10-02	Mid-Ebb Mid-Ebb	Fine Fine	IS8(N) IS8(N)	12:27:45 12:27:34	1.0	Surface Bottom	1 3	2	27.32 27.28	8.13 8.11	25.88 25.97	89.7 88.6	6.5	2.4 2.6	5.1 5.5
HKLR HKLR	HY/2011/03 HY/2011/03	2024-10-02 2024-10-02	Mid-Ebb Mid-Ebb	Fine Fine	IS8(N) IS(Mf)9	12:27:14 12:07:27	2.9 1.0	Bottom Surface	3	2	27.20 27.53	8.11 8.11	26.09 26.25	87.4 87.6	6.3 6.2	2.7 2.5	8.0 7.0
HKLR HKLR HKLR	HY/2011/03 HY/2011/03 HY/2011/03	2024-10-02 2024-10-02 2024-10-02	Mid-Ebb Mid-Ebb Mid-Ebb	Fine Fine Fine	IS(Mf)9 IS(Mf)9 IS(Mf)9	12:07:11 12:07:03 12:07:18	1.0 2.5 2.5	Surface Bottom Bottom	3 3	1 2	27.52 27.48 27.52	8.11 8.10 8.11	26.26 26.34 26.22	86.8 86.7 87.0	6.1 6.1	2.5 2.7 2.7	5.6 4.9 5.6
HKLR HKLR	HY/2011/03 HY/2011/03	2024-10-02 2024-10-02	Mid-Ebb Mid-Ebb	Fine Fine	IS10(N) IS10(N)	12:31:31 12:30:52	1.0	Surface Surface	1	1 2	28.13 28.10	8.12 8.12	27.34 27.36	82.9 82.2	5.7 5.7	3.2 3.3	5.5 5.6
HKLR HKLR HKLR	HY/2011/03 HY/2011/03	2024-10-02 2024-10-02	Mid-Ebb Mid-Ebb Mid-Ebb	Fine Fine Fine	IS10(N) IS10(N)	12:30:38 12:31:15 12:30:29	5.3 5.3 9.5	Middle Middle	2 2 3	2	27.91 27.91 27.93	8.09 8.09	27.91 27.92 27.97	81.5 81.4 81.3	5.6 5.6 5.6	3.5 3.5 3.8	5.5 5.8 5.7
HKLR	HY/2011/03 HY/2011/03 HY/2011/03	2024-10-02 2024-10-02 2024-10-02	Mid-Ebb Mid-Ebb	Fine Fine	IS10(N) IS10(N) SR3(N)	12:31:07 11:25:30	9.5 9.5	Bottom Bottom Surface	3	2	27.93 27.93 27.54	8.10 8.09 8.11	27.98 26.06	80.9 87.4	5.6	3.9 2.8	5.8 4.8
HKLR HKLR	HY/2011/03 HY/2011/03	2024-10-02 2024-10-02	Mid-Ebb Mid-Ebb	Fine Fine	SR3(N) SR3(N)	11:25:47 11:25:22	1.0 2.2	Surface Bottom	1 3	2	27.55 27.49	8.12 8.10	26.08 26.15	88.2 86.3	6.2 6.0	3.0 3.2	6.0 5.2
HKLR HKLR HKLR	HY/2011/03 HY/2011/03 HY/2011/03	2024-10-02 2024-10-02 2024-10-02	Mid-Ebb Mid-Ebb Mid-Ebb	Fine Fine Fine	SR3(N) SR4(N3) SR4(N3)	11:25:37 12:18:07 12:17:53	2.2 1.0 1.0	Surface Surface	3 1 1	2 1 2	27.55 27.31 27.49	8.10 8.12 8.09	25.84 25.86 26.17	87.1 89.8 85.9	6.1 6.5 6.0	2.8 2.5 2.8	4.8 4.7 5.6
HKLR	HY/2011/03 HY/2011/03	2024-10-02 2024-10-02 2024-10-02	Mid-Ebb Mid-Ebb	Fine Fine	SR4(N3) SR4(N3)	12:17:53 12:18:01 12:17:44	2.9	Bottom Bottom	3 3	1 2	27.49 27.30 27.33	8.11 8.08	25.97 26.35	88.8 84.7	6.4	2.8 2.8 2.9	5.1 5.7
HKLR HKLR	HY/2011/03 HY/2011/03	2024-10-02 2024-10-02	Mid-Ebb Mid-Ebb	Fine Fine	SR5(N) SR5(N)	12:21:43 12:20:59	1.0 1.0	Surface Surface	1	1 2	28.10 28.06	8.12 8.12	27.36 27.40	83.2 82.4	5.7 5.7	3.3 3.3	6.3 5.8
HKLR HKLR HKLR	HY/2011/03 HY/2011/03 HY/2011/03	2024-10-02 2024-10-02 2024-10-02	Mid-Ebb Mid-Ebb Mid-Ebb	Fine Fine Fine	SR5(N) SR5(N) SR5(N)	12:21:29 12:20:48 12:21:18	4.6 4.6 8.2	Middle Middle Bottom	2 2 3	1 2 1	27.94 27.93 27.92	8.09 8.10 8.09	27.83 27.83 27.99	81.5 81.3 81.6	5.6 5.6 5.6	3.5 3.5 3.9	6.8 6.3 6.2
HKLR HKLR	HY/2011/03 HY/2011/03	2024-10-02 2024-10-02	Mid-Ebb Mid-Ebb	Fine Fine	SR5(N) SR10A(N)	12:20:36 13:23:02	8.2 1.0	Bottom Surface	3	2	27.91 28.06	8.09 8.13	28.01 28.09	81.4 82.2	5.6 5.6	3.8 2.6	5.8 6.4
HKLR HKLR HKLR	HY/2011/03 HY/2011/03	2024-10-02 2024-10-02	Mid-Ebb Mid-Ebb Mid-Ebb	Fine Fine Fine	SR10A(N) SR10A(N)	13:22:16 13:22:44 13:21:43	1.0 6.6	Surface Middle Middle	2 2	1 2	28.08 27.93 27.91	8.13 8.10	28.08 28.46 28.50	82.0 79.8 80.5	5.6 5.5 5.5	2.6 2.9 2.9	5.6 6.2
HKLR HKLR	HY/2011/03 HY/2011/03 HY/2011/03	2024-10-02 2024-10-02 2024-10-02	Mid-Ebb Mid-Ebb Mid-Ebb	Fine Fine Fine	SR10A(N) SR10A(N) SR10A(N)	13:21:43 13:21:33 13:22:35	6.6 12.1 12.1	Middle Bottom Bottom	3 3	2 1 2	27.91 27.92 27.94	8.10 8.11 8.10	28.50 28.52 28.46	80.5 80.5 80.2	5.5 5.5 5.5	2.9 3.1 3.0	5.4 6.4 5.6
HKLR HKLR	HY/2011/03 HY/2011/03	2024-10-02 2024-10-02	Mid-Ebb Mid-Ebb	Fine Fine	SR10B(N2) SR10B(N2)	13:30:46 13:31:28	1.0 1.0	Surface Surface	1	1 2	28.08 28.08	8.12 8.12	28.11 28.12	81.4 81.6	5.6 5.6	2.5 2.5	5.8 6.8
HKLR HKLR HKLR	HY/2011/03 HY/2011/03 HY/2011/03	2024-10-02 2024-10-02 2024-10-02	Mid-Ebb Mid-Ebb Mid-Ebb	Fine Fine Fine	SR10B(N2) SR10B(N2) SR10B(N2)	13:31:12 13:30:35 13:30:18	3.7 3.7 6.4	Middle Middle Bottom	2 2 3	2	27.94 27.98 27.96	8.10 8.11 8.11	28.31 28.32 28.41	80.5 80.4 80.2	5.5 5.5 5.5	2.9 2.9 3.1	5.7 6.0 5.6
HKLR	HY/2011/03 HY/2011/03	2024-10-02 2024-10-02 2024-10-02	Mid-Ebb Mid-Ebb	Fine Fine	SR10B(N2) CS2(A)	13:30:58 11:15:34	6.4	Bottom Surface	3	2	27.99 27.99	8.10 8.12	28.37 27.47	80.4 85.1	5.5 5.9	3.1 3.1	6.9 4.8
HKLR HKLR	HY/2011/03 HY/2011/03	2024-10-02 2024-10-02	Mid-Ebb Mid-Ebb	Fine Fine	CS2(A) CS2(A)	11:16:03 11:15:54	1.0 3.3	Surface Middle	1 2	1	28.02 27.88	8.12 8.11	27.43 27.85	84.7 83.2	5.9 5.7	3.0 3.4	5.8 5.7
HKLR HKLR HKLR	HY/2011/03 HY/2011/03 HY/2011/03	2024-10-02 2024-10-02 2024-10-02	Mid-Ebb Mid-Ebb Mid-Ebb	Fine Fine Fine	CS2(A) CS2(A) CS2(A)	11:15:25 11:15:16 11:15:46	3.3 5.6 5.6	Middle Bottom Bottom	3 3	2 1 2	27.87 27.87 27.88	8.11 8.10 8.10	27.85 28.04 28.01	83.2 82.8 82.9	5.7 5.7 5.7	3.5 3.8 3.8	5.6 4.9 5.2
HKLR	HY/2011/03 HY/2011/03	2024-10-02 2024-10-02	Mid-Ebb Mid-Ebb	Fine Fine	CS(Mf)5 CS(Mf)5	13:10:36 13:11:13	1 1	Surface Surface	1 1	1 2	27.32 27.31	8.13 8.13	25.93 25.95	85.4 86.3	6.2	2.1	4.4 5.0
HKLR	HY/2011/03 HY/2011/03	2024-10-02 2024-10-02	Mid-Ebb Mid-Ebb	Fine Fine	CS(Mf)5 CS(Mf)5	13:10:58 13:10:24	6.2	Middle Middle	2	2	26.90 26.89	8.05 8.05	26.73 26.73	83.2 83.5	6.0 6.1 5.9	2.3 2.4 2.6	4.7 5.7 5.2
HKLR HKLR HKLR	HY/2011/03 HY/2011/03 HY/2011/03	2024-10-02 2024-10-02 2024-10-02	Mid-Ebb Mid-Ebb Mid-Flood	Fine Fine Fine	CS(Mf)5 CS(Mf)5 IS5	13:10:50 13:09:51 06:48:07	11.4 11.4 1	Bottom Bottom Surface	3 3 1	2 1	26.86 26.83 28.14	8.05 8.05 8.14	26.64 26.95 27.48	82.1 81.6 83.0	5.9 5.9 5.6	2.5 2.5 2.6	4.3 5.1
HKLR HKLR	HY/2011/03 HY/2011/03	2024-10-02 2024-10-02	Mid-Flood Mid-Flood	Fine Fine	IS5 IS5	06:47:31 06:47:55	1 4.2	Surface Middle	1 2	2	28.14 27.92	8.14 8.09	27.48 27.97	83.7 81.2	5.6 5.5	2.6 2.9	4.7 5.8
HKLR HKLR HKLR	HY/2011/03 HY/2011/03 HY/2011/03	2024-10-02 2024-10-02 2024-10-02	Mid-Flood Mid-Flood Mid-Flood	Fine Fine Fine	IS5 IS5 IS5	06:47:20 06:47:43 06:47:12	7.3 7.3	Middle Bottom Bottom	3 3	1 2	27.92 27.90 27.90	8.09 8.08 8.09	27.98 28.09 28.09	81.0 80.5 80.4	5.4 5.4 5.4	2.9 3.1 3.2	4.8 4.4 4.6
HKLR	HY/2011/03 HY/2011/03	2024-10-02 2024-10-02 2024-10-02	Mid-Flood Mid-Flood	Fine Fine	IS(Mf)6 IS(Mf)6	06:35:19 06:35:05	1.0	Surface Surface	1 1	1 2	28.18 28.17	8.12 8.12	27.48 27.47	85.5 85.2	5.7	2.4 2.4	4.7 5.5
HKLR HKLR	HY/2011/03 HY/2011/03	2024-10-02 2024-10-02	Mid-Flood Mid-Flood	Fine Fine	IS(Mf)6 IS(Mf)6	06:35:12 06:34:57	2.2	Bottom Bottom	3	2	28.14 28.12	8.11 8.10	27.57 27.60	85.1 85.2	5.7 5.7	2.6 2.7	4.3 6.9
HKLR HKLR	HY/2011/03 HY/2011/03 HY/2011/03	2024-10-02 2024-10-02 2024-10-02	Mid-Flood Mid-Flood Mid-Flood	Fine Fine Fine	IS7 IS7 IS7	06:25:23 06:25:39 06:25:30	1.0 1.0 2.2	Surface Surface Bottom	1 1 3	2	28.15 28.17 28.12	8.12 8.11 8.10	27.48 27.46 27.56	84.7 85.1 84.6	5.7 5.7 5.7	2.3 2.2 2.6	4.7 6.0 5.4
HKLR HKLR	HY/2011/03 HY/2011/03	2024-10-02 2024-10-02	Mid-Flood Mid-Flood	Fine Fine	IS7 IS8(N)	06:25:15 05:51:57	2.2	Bottom Surface	3	2	28.11 28.14	8.10 8.10	27.57 27.43	84.5 84.4	5.7	2.6 2.8	4.5 4.6
HKLR HKLR HKLR	HY/2011/03 HY/2011/03 HY/2011/03	2024-10-02 2024-10-02 2024-10-02	Mid-Flood Mid-Flood Mid-Flood	Fine Fine Fine	IS8(N) IS8(N)	05:52:21 05:52:04 05:51:46	3.0 3.0	Surface Bottom Bottom	3 3	2 1 2	28.14 28.09 28.07	8.11 8.08 8.09	27.43 27.66 27.70	84.7 83.9 83.7	5.7 5.6 5.6	2.7 3.1 3.2	4.4 6.0 5.2
HKLR	HY/2011/03 HY/2011/03	2024-10-02 2024-10-02 2024-10-02	Mid-Flood Mid-Flood	Fine Fine	IS(Mf)9 IS(Mf)9	06:15:50 06:15:35	1.0	Surface Surface	1 1	1 2	28.19 28.18	8.11 8.12	27.43 27.43	84.8 84.5	5.7	2.3 2.3	5.6 5.3
HKLR	HY/2011/03 HY/2011/03	2024-10-02 2024-10-02	Mid-Flood Mid-Flood	Fine Fine	IS(Mf)9 IS(Mf)9	06:15:42 06:15:26	2.5	Bottom Bottom	3	2	28.14 28.11	8.10 8.10	27.55 27.57	84.2 84.0	5.7	2.9	6.9
HKLR HKLR HKLR	HY/2011/03 HY/2011/03 HY/2011/03	2024-10-02 2024-10-02 2024-10-02	Mid-Flood Mid-Flood Mid-Flood	Fine Fine Fine	IS10(N) IS10(N) IS10(N)	06:07:15 06:07:51 06:07:40	1.0 1.0 5.3	Surface Surface Middle	1 1 2	1 2 1	27.96 27.99 27.87	8.12 8.12 8.09	27.59 27.59 28.02	82.2 82.3 80.7	5.7 5.7 5.6	2.8 2.9 3.3	5.3 5.5 5.6
HKLR	HY/2011/03 HY/2011/03	2024-10-02 2024-10-02	Mid-Flood Mid-Flood	Fine Fine	IS10(N) IS10(N)	06:07:02 06:07:31	5.3 9.6	Middle Bottom	2 3	2	27.87 27.88	8.09 8.09	28.02 28.06	80.9 81.1	5.6 5.6	3.2 3.5	5.6 5.2
HKLR HKLR HKLR	HY/2011/03 HY/2011/03	2024-10-02 2024-10-02 2024-10-02	Mid-Flood Mid-Flood	Fine Fine Fine	IS10(N) SR3(N) SR3(N)	06:06:51 06:59:16 06:59:32	9.6 1.0	Surface Surface	3 1 1	2 1 2	27.88 28.18 28.18	8.09 8.11 8.12	28.09 27.50 27.49	81.1 84.3 85.0	5.6 5.7 5.7	3.5 2.7 2.7	6.0 4.4 4.5
HKLR HKLR	HY/2011/03 HY/2011/03 HY/2011/03	2024-10-02 2024-10-02 2024-10-02	Mid-Flood Mid-Flood Mid-Flood	Fine Fine	SR3(N) SR3(N) SR3(N)	06:59:32 06:59:23 06:59:05	1.0 2.2 2.2	Surface Bottom Bottom	3 3	1 2	28.18 28.16 28.12	8.12 8.11 8.10	27.56 27.60	85.0 84.4 83.5	5.7 5.6	3.0 3.1	5.6 5.4
HKLR HKLR	HY/2011/03 HY/2011/03	2024-10-02 2024-10-02	Mid-Flood Mid-Flood	Fine Fine	SR4(N3) SR4(N3)	06:01:46	1.0	Surface Surface	1	2	28.15 28.13	8.12 8.12	27.42 27.40	83.5 84.0	5.6 5.7	2.4	4.7 4.9
HKLR HKLR HKLR	HY/2011/03 HY/2011/03 HY/2011/03	2024-10-02 2024-10-02 2024-10-02	Mid-Flood Mid-Flood Mid-Flood	Fine Fine Fine	SR4(N3) SR4(N3) SR5(N)	06:01:17 06:01:36 06:18:10	2.8 2.8 1.0	Bottom Bottom Surface	3 3 1	1 2 1	28.06 28.08 27.98	8.10 8.09 8.12	27.67 27.66 27.61	83.7 83.2 81.7	5.6 5.6 5.6	2.7 2.8 3.0	5.1 5.0 5.8
HKLR HKLR	HY/2011/03 HY/2011/03	2024-10-02 2024-10-02	Mid-Flood Mid-Flood	Fine Fine	SR5(N) SR5(N)	06:17:31 06:17:18	1.0 4.6	Surface Middle	1 2	2	27.98 27.89	8.12 8.09	27.60 27.96	81.7 80.5	5.6 5.6	2.9 3.3	6.7 5.0
HKLR HKLR HKLR	HY/2011/03 HY/2011/03 HY/2011/03	2024-10-02 2024-10-02 2024-10-02	Mid-Flood Mid-Flood Mid-Flood	Fine Fine Fine	SR5(N) SR5(N) SR5(N)	06:17:56 06:17:46 06:17:00	4.6 8.2 8.2	Middle Bottom Bottom	3 3	2 1 2	27.89 27.88 27.86	8.09 8.09 8.09	27.96 28.08 28.09	80.4 80.5 80.7	5.5 5.5 5.6	3.2 3.7 3.6	5.4 5.7 5.9
HKLR HKLR	HY/2011/03 HY/2011/03 HY/2011/03	2024-10-02 2024-10-02 2024-10-02	Mid-Flood Mid-Flood	Fine Fine	SR10A(N) SR10A(N)	05:16:25 05:15:44	1.0 1.0	Surface Surface	1 1	1 2	28.04 28.05	8.11 8.11	27.77 27.76	81.2 81.1	5.6 5.6	2.4 2.4	6.2 5.2
HKLR HKLR	HY/2011/03 HY/2011/03	2024-10-02 2024-10-02	Mid-Flood Mid-Flood	Fine Fine	SR10A(N) SR10A(N)	05:16:08 05:15:31	6.6 6.6	Middle Middle	2 2	1 2	27.89 27.89	8.07 8.07	28.22 28.21	79.5 80.0	5.5 5.5	2.6 2.7	5.4 5.9
HKLR HKLR HKLR	HY/2011/03 HY/2011/03 HY/2011/03	2024-10-02 2024-10-02 2024-10-02	Mid-Flood Mid-Flood Mid-Flood	Fine Fine Fine	SR10A(N) SR10A(N) SR10B(N2)	05:15:21 05:16:00 05:06:33	12.1 12.1 1.0	Bottom Bottom Surface	3 3 1	2	27.90 27.93 28.05	8.08 8.08 8.11	28.27 28.28 27.76	79.8 79.6 84.2	5.5 5.5 5.8	3.1 3.1 2.5	5.9 6.6 5.0
HKLR HKLR	HY/2011/03 HY/2011/03	2024-10-02 2024-10-02	Mid-Flood Mid-Flood	Fine Fine	SR10B(N2) SR10B(N2)	05:05:58 05:05:47	1.0 3.7	Surface Middle	1 2	2	28.05 27.93	8.10 8.08	27.75 28.05	84.0 82.2	5.8 5.7	2.6 2.7	5.3 5.8
HKLR HKLR	HY/2011/03 HY/2011/03	2024-10-02 2024-10-02	Mid-Flood Mid-Flood	Fine Fine	SR10B(N2) SR10B(N2)	05:06:20 05:06:10	3.7 6.4	Middle Bottom	3	1	27.94 27.93	8.09 8.07	28.01 28.20	81.2 80.4	5.6 5.5	2.7 3.1	5.0 6.7
HKLR HKLR HKLR	HY/2011/03 HY/2011/03 HY/2011/03	2024-10-02 2024-10-02 2024-10-02	Mid-Flood Mid-Flood Mid-Flood	Fine Fine Fine	SR10B(N2) CS2(A) CS2(A)	05:05:36 07:11:13 07:10:39	6.4 1.0 1.0	Surface Surface	3 1 1	2 1 2	27.80 27.93 27.93	8.07 8.13 8.13	28.22 27.61 27.62	80.7 82.6 82.7	5.5 5.7 5.7	3.0 3.2 3.2	5.7 4.1 5.0
HKLR HKLR	HY/2011/03 HY/2011/03	2024-10-02 2024-10-02	Mid-Flood Mid-Flood	Fine Fine	CS2(A) CS2(A)	07:10:26 07:11:01	3.3 3.3	Middle Middle	2 2	1 2	27.86 27.86	8.12 8.11	27.85 27.87	81.7 81.8	5.6 5.6	3.5 3.4	5.1 5.4
HKLR HKLR HKLR	HY/2011/03 HY/2011/03 HY/2011/03	2024-10-02 2024-10-02 2024-10-02	Mid-Flood Mid-Flood Mid-Flood	Fine Fine Fine	CS2(A) CS2(A) CS(Mf)5	07:10:14 07:10:52 05:12:33	5.6 5.6 1.0	Bottom Bottom Surface	3 3	2	27.83 27.86 28.14	8.12 8.12 8.12	28.04 28.02 27.44	81.3 81.5 83.2	5.6 5.6 5.6	3.7 3.8 2.3	5.0 5.1 5.4
HKLR HKLR	HY/2011/03 HY/2011/03 HY/2011/03	2024-10-02 2024-10-02 2024-10-02	Mid-Flood Mid-Flood Mid-Flood	Fine Fine Fine	CS(Mf)5 CS(Mf)5 CS(Mf)5	05:12:33 05:11:49 05:12:17	1.0 1.0 6.2	Surface Surface Middle	1 1 2	2	28.14 28.13 27.90	8.12 8.11 8.08	27.44 27.47 28.00	83.2 82.7 80.9	5.6 5.6 5.4	2.3 2.4 2.7	5.4 5.1 5.1
HKLR HKLR	HY/2011/03 HY/2011/03	2024-10-02 2024-10-02	Mid-Flood Mid-Flood	Fine Fine	CS(Mf)5 CS(Mf)5	05:11:37 05:12:04	6.2 11.3	Middle Bottom	2 3	2	27.88 27.88	8.07 8.08	28.02 28.21	81.1 79.8	5.4 5.3	2.7 3.0	5.3 4.1
HKLR HKLR HKLR	HY/2011/03 HY/2011/03	2024-10-02 2024-10-04 2024-10-04	Mid-Flood Mid-Ebb Mid-Ebb	Fine Fine Fine	CS(Mf)5 IS5	05:11:26 12:40:52	11.3 1.0	Surface Surface	3 1 1	2 1 2	27.88 28.16 28.24	8.07 7.99 7.99	28.14 27.96 28.00	80.4 80.6 80.0	5.4 5.6 5.6	3.0 3.5 3.5	4.6 8.4 8.5
HKLR	HY/2011/03	zu24-10-04	MId-Ebb	Fine	IS5	12:41:33	1.0	Surface	1	2	28.24	7.99	28.00	0.08	5.6	3.5	8.5

March	Project HKLR	Works HY/2011/03	Date (yyyy-mm-dd) 2024-10-04	Tide Mid-Ebb	Weather Condition	Station IS5	Time 12:40:42	Depth, m	Level Middle	Level_Code	Replicate 1	Temperature, °C 28.31	pH 7.98	Salinity, ppt 28.46	DO, % 80.3	DO, mg/L 5.6	Turbidity, NTU 3.5	SS, mg/L 8.8
Margin	HKLR	HY/2011/03	2024-10-04	Mid-Ebb	Fine	IS5	12:41:19	4.3	Middle	2	2	28.19	8.01	28.51	79.3	5.6	3.4	9.1
150   150	HKLR	HY/2011/03	2024-10-04	Mid-Ebb	Fine	IS(Mf)6	12:52:01	1.0	Surface	1	1	28.25	8.01	28.20	81.4	5.7	3.3	8.1
March	HKLR	HY/2011/03	2024-10-04	Mid-Ebb	Fine	IS(Mf)6	12:51:48	2.0	Bottom	3		28.23	8.00	28.32	81.2	5.7	3.3	7.3
Section   Sect	HKLR	HY/2011/03	2024-10-04	Mid-Ebb	Fine	IS7	13:02:55	1.0		1		28.26	8.00	28.24	78.9	5.5	3.3	9.6
Column	HKLR	HY/2011/03	2024-10-04	Mid-Ebb	Fine	IS7	13:02:47	2.0	Bottom	3		28.09	8.00	28.43	79.7	5.6	3.4	7.3
March   Marc	HKLR	HY/2011/03	2024-10-04	Mid-Ebb	Fine	IS8(N)	13:34:22	1.0	Surface	1		28.26	8.02	28.28	80.3	5.6	3.4	10.4
1.00	HKLR	HY/2011/03 HY/2011/03	2024-10-04 2024-10-04	Mid-Ebb Mid-Ebb	Fine Fine	IS8(N) IS(Mf)9	13:14:34	2.9 1.0	Bottom Surface	1	1	28.33 28.16	8.01 8.00	28.55 28.36	80.0 81.5	5.6 5.7	3.5 3.5	10.3 9.2
March   Marc	HKLR	HY/2011/03	2024-10-04	Mid-Ebb	Fine	IS(Mf)9	13:14:20	2.6	Bottom	3	1	28.02	7.99	28.62	81.3	5.7	3.5	8.6
March   Marc	HKLR	HY/2011/03	2024-10-04	Mid-Ebb	Fine	IS10(N)	13:17:24	1.0	Surface	1	1	28.10	8.16	27.31	84.0	5.8	3.0	5.0
Math.	HKLR	HY/2011/03	2024-10-04	Mid-Ebb Mid-Ebb	Fine	IS10(N) IS10(N)	13:17:08	5.4 5.4	Middle	2	2	27.81	8.13 8.13	27.95 27.95	82.6 82.7	5.7	3.3	6.1
March   Colonia   March   Colonia   March   Colonia   March	HKLR	HY/2011/03	2024-10-04	Mid-Ebb	Fine	IS10(N)	13:17:00	9.8	Bottom	3		27.83	8.13	28.00	82.2	5.7	3.6	6.4
March   Marc	HKLR	HY/2011/03	2024-10-04	Mid-Ebb	Fine	SR3(N)	12:31:28	1.0	Surface	1		28.32	8.00	27.93	82.7	5.8	3.4	11.3
Mary	HKLR	HY/2011/03	2024-10-04	Mid-Ebb	Fine	SR4(N3)	13:24:05	1.0	Surface	1	1	28.21	7.99	28.20	80.9	5.7	3.5	8.8
March   Marc	HKLR	HY/2011/03	2024-10-04	Mid-Ebb	Fine	SR4(N3)	13:23:47	2.6	Bottom	3	1	28.18	7.99	28.43	80.8	5.7	3.5	8.7
The color	HKLR	HY/2011/03	2024-10-04	Mid-Ebb	Fine	SR5(N)	13:06:21	1.0	Surface	1	2	28.03	8.16	27.36	84.0	5.8	3.1	6.9
Mar.	HKLR	HY/2011/03	2024-10-04	Mid-Ebb	Fine	SR5(N)	13:06:09	4.8	Middle	2	2	27.85	8.14	27.84	82.5	5.7	3.3	6.0
Mar.	HKLR	HY/2011/03	2024-10-04	Mid-Ebb Mid-Ebb	Fine	SR5(N) SR10A(N)	13:05:57	8.5	Bottom	3	2	27.81 27.98	8.13	28.03 27.96	82.7 83.8	5.7	3.6 2.5	7.8
Mar.	HKLR	HY/2011/03	2024-10-04	Mid-Ebb	Fine	SR10A(N)	14:20:53	6.8	Middle	2	1	27.80	8.15	28.43	82.1	5.8 5.6	2.5 2.9	7.4
STATE   CONTINUE   C	HKLR	HY/2011/03	2024-10-04	Mid-Ebb	Fine	SR10A(N)	14:20:12	12.6	Bottom	3	1	27.81	8.16	28.46	82.3	5.6	3.0	4.7
The collection	HKLR HKLR	HY/2011/03 HY/2011/03	2024-10-04 2024-10-04	Mid-Ebb Mid-Ebb	Fine Fine	SR10B(N2) SR10B(N2)	14:31:07 14:31:46	1.0 1.0	Surface Surface	1 1	1 2	28.01 28.02	8.16 8.16	27.98 27.99	83.0 83.3	5.7 5.7	2.4 2.4	5.8 6.0
Section   Company   Comp	HKLR	HY/2011/03	2024-10-04	Mid-Ebb	Fine	SR10B(N2)	14:31:32	3.8	Middle	2	2	27.86	8.14	28.22	82.2	5.6	2.7	5.4
March   Marc	HKLR	HY/2011/03	2024-10-04	Mid-Ebb	Fine	SR10B(N2)	14:31:19	6.6	Bottom Surface	3	2	27.88	8.14	28.31	82.0	5.6	2.9	5.4
March   Marc	HKLR	HY/2011/03	2024-10-04	Mid-Ebb	Fine	CS2(A)	12:17:21	3.4	Middle	2	1	27.86	8.15	27.86	84.9	5.9	3.2	5.3
Dec.   Company	HKLR	HY/2011/03	2024-10-04	Mid-Ebb	Fine	CS2(A)	12:16:42	5.8	Bottom	3	1	27.81	8.15	28.06	84.6	5.8	3.6	5.7
MAIN   MATERIAL   MAIN   MATERIAL   MAIN	HKLR HKLR	HY/2011/03 HY/2011/03	2024-10-04 2024-10-04	Mid-Ebb Mid-Ebb	Fine Fine	CS(Mf)5 CS(Mf)5	14:17:52 14:18:33	1	Surface Surface	1	1	28.25 28.18	8.00 8.01	28.04 27.91	81.6 81.6	5.7 5.7	3.5 3.5	7.3 6.0
MAIN   MONTH   MAIN	HKLR	HY/2011/03	2024-10-04	Mid-Ebb	Fine	CS(Mf)5	14:18:19	5.8	Middle			27.96	8.00	28.51	79.9	5.6	3.5	6.3
Dec   Proposed   Dec   Proposed   Dec   Proposed   Dec   Proposed   Dec   De	HKLR	HY/2011/03	2024-10-04	Mid-Ebb	Fine	CS(Mf)5	14:18:04	10.6	Bottom	3	2	27.98	8.00	28.45	79.3	5.6	3.5	4.9
MAIL APPOINT   2004-000 No.   100	HKLR	HY/2011/03	2024-10-04	Mid-Flood	Fine	IS5	08:42:52	4.3	Middle	2	1	28.05	7.99	28.44	81.3	5.7	3.3	5.0
Inch	HKLR	HY/2011/03	2024-10-04	Mid-Flood	Fine	IS5	08:42:46	7.6	Bottom	3	1	28.06	7.99	28.49	80.0	5.6	3.5	6.8
MICH.   MYCHALES    2004 104   MATERIAN   Price   07   001/22   13   1   1   1   1   1   1   1   1	HKLR	HY/2011/03	2024-10-04	Mid-Flood	Fine Fine	IS(Mf)6	08:32:12 08:32:35	1.0	Surface			28.18	7.93 7.93	27.91 27.86	80.5	5.6	3.3	5.9 5.7
MIGH.   MYG211201   200.0 10.0   MG Mud   Prac   07   02.10   1.0   Sufface   1   2   2   20.2   20.0   20.0   27.5   1.5   3.5	HKLR	HY/2011/03	2024-10-04	Mid-Flood	Fine	IS(Mf)6	08:32:25	2.2	Bottom	3	2	28.10	7.92	28.21	80.4	5.6	3.3	6.1
MINISTER   MARCHE	HKLR	HY/2011/03	2024-10-04	Mid-Flood	Fine	IS7	08:21:45	1.0	Surface			28.21	8.02	28.25	80.7	5.7	3.3	5.5
MAIN   MYSTELER   2001-100   2001-100   Med Food   Free   60070   600-100   1.00   600-100   6	HKLR	HY/2011/03	2024-10-04	Mid-Flood	Fine	IS8(N)	07:50:27	1	Surface	1	1	28.17	8.00	27.93	81.0	5.7	3.3	6.0
SHEER   MY/2011/10   2031-3064   Mef-Bood   Fine   ShEPP  0810/7   1.0   Surface   1   2728   799   2815   810   57   1.4   8.5   1.0	HKLR	HY/2011/03	2024-10-04	Mid-Flood	Fine	IS8(N)	07:50:10	3.0	Bottom	3	1	28.11	7.99	28.21	81.0	5.7	3.3	5.4
MIRCR   MY/2011/201   2020-10-04   Mod-Proce   Free   1510/00, 70 06-10-10   1.0 Septem   3   2   27.79   788   71.45   66.6   5.6   1.4   4.9	HKLR HKLR	HY/2011/03	2024-10-04 2024-10-04	Mid-Flood Mid-Flood	Fine Fine	IS(Mf)9 IS(Mf)9	08:10:27 08:10:47	1.0 1.0	Surface	1	1	27.92 27.91	7.99 7.99	28.16 28.15	81.0 80.8	5.7 5.7	3.4 3.4	8.6 5.9
HRIGR   HY/7011/03   2003-19-04   Mod-Flood   Free   S15000   6005-65   5.5   Models   2   1   27.78   8.15   27.90   8.25   5.7   3.1   2.7   9.15   1.0	HKLR	HY/2011/03	2024-10-04	Mid-Flood	Fine	IS(Mf)9	08:10:36	2.6	Bottom		2	27.91	7.98	28.43	80.6	5.6	3.4	4.9
HMCR   HY/7011/03   2024-1064   Mel-Flood   Free   SISION   0805-56   5.5   Medite   2   2   2.778   8.13   27.97   8.23   5.7   3.1   6.9	HKLR HKLR	HY/2011/03 HY/2011/03	2024-10-04 2024-10-04	Mid-Flood Mid-Flood	Fine Fine	IS10(N) IS10(N)	08:06:48 08:06:34	1.0	Surface Middle			27.98 27.78	8.16 8.13	27.50 27.98	83.8 82.1	5.8 5.7	2.9 3.2	6.8 7.9
MRIG.   MY/2011/03   2020-10-04   MM-Flood   Fine   \$58 N    0851-24   1.0   Surface   1   1   2.03   8.00   27.26   82.0   5.7   3.5   6.9	HKLR	HY/2011/03	2024-10-04	Mid-Flood	Fine	IS10(N)	08:06:25	10.0	Bottom	3	1	27.81	8.13	28.03	82.7	5.7	3.4	5.0
MRGR   MY/001/08   2004-00-04   Mel-Flood   Fine   SH(N)   08-127   2.1   Bottom   3   1   28.65   8.00   28.01   81.6   5.7   3.5   5.7   4.7	HKLR	HY/2011/03	2024-10-04	Mid-Flood	Fine	SR3(N)	08:51:54	1.0	Surface	1	1	28.03	8.00	27.86	82.0	5.7	3.5	6.9
HARR   HY/2011/03   2024-10-04   Mid-Flood   Fine   SRM(N3)   08.01-3   1.0   Surface   1   2   27.93   8.01   28.14   81.3   5.7   3.5   5.4     HARR   HY/2011/03   2024-10-04   Mid-Flood   Fine   SRM(N3)   08.01-5   7.0   Bottom   3   1   28.00   8.00   28.37   8.14   5.7   3.4   5.5     HARR   HY/2011/03   2024-10-04   Mid-Flood   Fine   SRM(N3)   08.01-2   2.7   Bottom   3   2   28.09   8.01   28.44   81.1   5.7   3.4   5.5     HARR   HY/2011/03   2024-10-04   Mid-Flood   Fine   SRM(N3)   08.01-2   2.7   Bottom   3   2   28.09   8.01   28.44   81.1   5.7   3.4   5.5     HARR   HY/2011/03   2024-10-04   Mid-Flood   Fine   SRM(N3)   08.01-2   2.7   Bottom   3   2   27.91   81.1   27.90   88.18   5.7   3.0   3.3     HARR   HY/2011/03   2024-10-04   Mid-Flood   Fine   SRM(N3)   08.01-2   4.8   Mid-Flood   Fine   SRM(N3)   09.01-2   4.8   Mid-Flood   Fine   SRM(N	HKLR HKLR	HY/2011/03 HY/2011/03	2024-10-04 2024-10-04	Mid-Flood Mid-Flood	Fine Fine	SR3(N) SR3(N)	08:51:27 08:52:07	2.1 2.1	Bottom Bottom	3	1 2	28.05 28.11	8.00 8.01	28.01 28.18	81.6 81.8	5.7 5.7	3.5 3.5	5.7 4.7
HMIR. HY/2011/03   2024-10-04 Mid-Flood   Fine   SSE(N)   0815-24   1.0   Surface   1   1   77-93   815   77-52   83.0   5.7   3.0   3.3     HMIR. HY/2011/03   2024-10-04 Mid-Flood   Fine   SSE(N)   0815-24   1.0   Surface   1   2   77-94   815   77-52   83.0   5.7   3.0   3.3     HMIR. HY/2011/03   2024-10-04 Mid-Flood   Fine   SSE(N)   0815-34   1.0   Surface   1   2   77-94   815   77-52   83.1   5.7   2.9   6.4     HMIR. HY/2011/03   2024-10-04 Mid-Flood   Fine   SSE(N)   0815-31   4.8   Middle   2   1   77-81   813   77-90   81.8   5.6   3.1   6.7     HMIR. HY/2011/03   2024-10-04 Mid-Flood   Fine   SSE(N)   0815-31   4.8   Middle   2   2   2.7-81   813   27-90   82.0   5.7   3.2   8.3     HMIR. HY/2011/03   2024-10-04 Mid-Flood   Fine   SSE(N)   0815-36   8.6   Bottom   3   1   27-790   81.3   8.66   82.2   5.7   3.5   5.4     HMIR. HY/2011/03   2024-10-04 Mid-Flood   Fine   SSE(N)   0815-36   8.6   Bottom   3   2   27-76   81.3   28.06   82.2   5.7   3.5   7.9     HMIR. HY/2011/03   2024-10-04 Mid-Flood   Fine   SSE(N)   0815-36   8.6   Bottom   3   2   27-76   81.3   28.06   82.2   5.7   3.5   7.9     HMIR. HY/2011/03   2024-10-04 Mid-Flood   Fine   SSE(N)   0815-36   8.6   Bottom   3   2   27-76   81.3   28.06   82.2   5.7   3.5   7.9     HMIR. HY/2011/03   2024-10-04 Mid-Flood   Fine   SSE(N)   0815-36   8.6   Bottom   3   2   27-76   81.3   28.06   82.2   5.7   3.5   7.9     HMIR. HY/2011/03   2024-10-04 Mid-Flood   Fine   SSE(N)   07-10-06   1.0   Surface   1   2   28.00   81.5   27-65   82.4   5.7   2.4   5.2     HMIR. HY/2011/03   2024-10-04 Mid-Flood   Fine   SSE(N)   07-10-06   1.0   Surface   1   2   28.00   81.5   27-65   82.4   5.7   2.4   5.8     HMIR. HY/2011/03   2024-10-04 Mid-Flood   Fine   SSE(N)   07-10-06   1.0   Surface   1   2   28.00   81.5   27-65   82.4   5.7   2.4   5.8     HMIR. HY/2011/03   2024-10-04 Mid-Flood   Fine   SSE(N)   07-10-06   1.0   Surface   1   2   27-76   81.3   27-76   81.5   27-76   81.5   81.5   81.5   81.5   81.5   81.5   81.5   81.5   81.5   81.5   81.5	HKLR	HY/2011/03	2024-10-04	Mid-Flood	Fine	SR4(N3)	08:01:35	1.0	Surface	1	2	27.93	8.01	28.14	81.3	5.7	3.5	5.4
HMRR   HY/2011/03   2024-104   Mid-Flood   Fine   SSS(N)   0815:10   4.8   Middle   2   1   27.81   8.13   27.90   81.8   5.6   3.1   6.7	HKLR HKLR	HY/2011/03 HY/2011/03	2024-10-04 2024-10-04	Mid-Flood Mid-Flood	Fine Fine	SR4(N3) SR5(N)	08:01:21 08:16:24	2.7 1.0	Bottom Surface	3	2	28.09 27.93	8.01 8.15	28.43 27.52	81.1 83.0	5.7 5.7	3.4 3.0	5.5 3.3
HKLR   HY/2011/03   2024-10-04   Mid-Flood   Fine   SSIS(N)   (815:59   8.6   Bottom   3   2   27.76   8.13   28.06   82.1   5.7   3.6   5.4	HKLR	HY/2011/03	2024-10-04	Mid-Flood	Fine	SR5(N)	08:16:10	4.8	Middle	2	1	27.81	8.13	27.90	81.8	5.6	3.1	6.7
HKIR   HY/2011/03   2024-10-04   Mid-Flood   Fine   SSIDA(N)   07:11:28   1.0   Surface   1   2   28.01   8.15   27.65   82.7   5.7   2.4   6.8	HKLR	HY/2011/03	2024-10-04	Mid-Flood	Fine	SR5(N)	08:15:59	8.6	Bottom	3	1	27.79	8.13	28.04	82.1	5.7	3.6	5.4
HKIR   HY/2011/03   2024-10-04   Mid-Flood   Fine   SRIDA(NI)   07:10-21   16.8   Middle   2   2   27.78   8.11   28.25   81.1   5.6   2.6   6.7	HKLR HKLR	HY/2011/03 HY/2011/03	2024-10-04	Mid-Flood Mid-Flood	Fine Fine	SR10A(N) SR10A(N)	07:11:28 07:10:46	1.0 1.0	Surface Surface	1 1	1 2	28.01 28.02	8.15 8.15	27.65 27.65	82.7 82.4	5.7 5.7	2.4 2.4	5.2 6.8
HKLR   HY/0211/03   2024-10-04   Mid-Flood   Fine   SRIDB(RN)   07:11:02   12:6   Bottom   3   2   27:84   81.2   28.24   81.3   5.6   3.0   5.0     HKLR   HY/0211/03   2024-10-04   Mid-Flood   Fine   SRIDB(RN)   07:01:38   1.0   Surface   1   1   28.04   81.5   27:55   86.1   5.9   2.4   6.8     HKLR   HY/0211/03   2024-10-04   Mid-Flood   Fine   SRIDB(RN)   07:01:00   1.0   Surface   1   2   28.04   81.4   27:62   85.9   5.9   2.5   5.6     HKLR   HY/0211/03   2024-10-04   Mid-Flood   Fine   SRIDB(RN)   07:01:38   3.9   Middle   2   2   27:88   81.2   27:98   83.9   5.8   2.7   6.4     HKLR   HY/0211/03   2024-10-04   Mid-Flood   Fine   SRIDB(RN)   07:01:14   6.7   Bottom   3   1   27:88   81.2   28:15   82.0   5.7   3.0   6.4     HKLR   HY/0211/03   2024-10-04   Mid-Flood   Fine   SRIDB(RN)   07:01:14   6.7   Bottom   3   1   27:88   81.2   28:15   82.0   5.7   3.0   6.4     HKLR   HY/0211/03   2024-10-04   Mid-Flood   Fine   SRIDB(RN)   07:01:25   6.7   Bottom   3   2   27:75   81.1   28:20   82:3   5.7   2.9   5.5     HKLR   HY/0211/03   2024-10-04   Mid-Flood   Fine   SRIDB(RN)   07:00:22   6.7   Bottom   3   2   27:75   81.1   28:20   82:3   5.7   2.9   5.5     HKLR   HY/0211/03   2024-10-04   Mid-Flood   Fine   CS2/A)   09:11:44   1.0   Surface   1   1   27:79   81.6   27:53   84.0   5.8   3.0   5.6     HKLR   HY/0211/03   2024-10-04   Mid-Flood   Fine   CS2/A)   09:11:43   1.0   Surface   1   2   27:91   81.7   27:53   84.0   5.8   3.0   5.6     HKLR   HY/0211/03   2024-10-04   Mid-Flood   Fine   CS2/A)   09:11:31   3.4   Middle   2   2   27:88   81.5   27:79   83.1   5.7   3.3   4.0     HKLR   HY/0211/03   2024-10-04   Mid-Flood   Fine   CS2/A)   09:11:19   5.8   Bottom   3   1   27:78   81.5   27:79   83.0   5.7   3.5   4.2     HKLR   HY/0211/03   2024-10-04   Mid-Flood   Fine   CS2/A)   09:11:19   5.8   Bottom   3   1   27:78   83.0   5.7   3.5   5.7     HKLR   HY/0211/03   2024-10-04   Mid-Flood   Fine   CS2/A)   09:11:19   5.8   Bottom   3   1   27:78   83.0   5.7   3.5   5.7     HKLR   HY/0211/	HKLR	HY/2011/03	2024-10-04	Mid-Flood	Fine	SR10A(N)	07:10:31	6.8	Middle	2		27.78	8.11	28.15	81.1	5.6	2.6	6.7
HKLR   HY/0211/03   2024-10-04   Mid-Flood   Fine   \$\$108(RV)   07:01-05   1.0   Surface   1   2   28.04   8.14   27.62   85.9   5.9   2.5   5.6   HKLR   HY/0211/03   2024-10-04   Mid-Flood   Fine   \$\$108(RV)   07:01-15   3.9   Middle   2   2   27.88   8.13   27.91   83.0   5.7   2.6   5.6   HKLR   HY/0211/03   2024-10-04   Mid-Flood   Fine   \$\$108(RV)   07:01-15   3.9   Middle   2   2   27.88   8.13   27.91   83.0   5.7   2.6   5.6   HKLR   HY/0211/03   2024-10-04   Mid-Flood   Fine   \$\$108(RV)   07:01-15   6.7   80ttom   3   1   27.83   8.12   28.15   82.0   5.7   3.0   6.4   HKLR   HY/0211/03   2024-10-04   Mid-Flood   Fine   \$\$108(RV)   07:00-32   6.7   80ttom   3   2   27.75   8.11   28.20   82.3   5.7   2.9   5.5   HKLR   HY/0211/03   2024-10-04   Mid-Flood   Fine   \$\$108(RV)   07:00-32   6.7   80ttom   3   2   27.75   8.11   28.20   82.3   5.7   2.9   5.5   HKLR   HY/0211/03   2024-10-04   Mid-Flood   Fine   \$\$108(RV)   07:00-32   6.7   80ttom   3   2   27.75   8.11   28.20   82.3   5.7   2.9   5.5   HKLR   HY/0211/03   2024-10-04   Mid-Flood   Fine   \$\$108(RV)   07:00-32   6.7   80ttom   3   2   27.91   8.17   27.53   84.0   5.8   3.0   5.6   HKLR   HY/0211/03   2024-10-04   Mid-Flood   Fine   \$\$108(RV)   07:00-32   6.7   80ttom   3   2   27.91   8.17   27.53   84.0   5.8   3.0   5.6   HKLR   HY/0211/03   2024-10-04   Mid-Flood   Fine   \$\$108(RV)   07:00-32   6.7   80ttom   3   1   27.77   8.15   27.79   83.0   5.7   3.3   4.0   HKLR   HY/0211/03   2024-10-04   Mid-Flood   Fine   \$\$108(RV)   07:00-32   6.7   80ttom   3   1   27.77   8.15   27.79   82.8   5.7   3.5   4.2   HKLR   HY/0211/03   2024-10-04   Mid-Flood   Fine   \$\$108(RV)   07:00-34   1.0   \$\$108(RV	HKLR HKLR	HY/2011/03 HY/2011/03	2024-10-04 2024-10-04	Mid-Flood Mid-Flood	Fine Fine	SR10A(N) SR10B(N2)	07:11:02 07:01:38	12.6 1.0	Bottom Surface	3 1	1	27.84 28.04	8.12 8.15	28.24 27.65	81.3 86.1	5.6 5.9	3.0 2.4	5.0 6.8
HKIR   HY/2011/03   2024-10-04   Mid-Flood   Fine   SK108RY2   070:14   6.7   Bottom   3   1   27.83   81.2   28.15   82.0   5.7   3.0   6.4   HKIR   HY/2011/03   2024-10-04   Mid-Flood   Fine   SK108RY2   070:023   6.7   Bottom   3   2   27.75   81.1   28.20   5.7   3.0   6.4   HKIR   HY/2011/03   2024-10-04   Mid-Flood   Fine   CS2(A)   09:12:19   1.0   Surface   1   1   27.92   81.6   27.75   84.0   5.8   3.0   5.2   HKIR   HY/2011/03   2024-10-04   Mid-Flood   Fine   CS2(A)   09:12:19   1.0   Surface   1   2   27.91   8.17   27.53   84.0   5.8   3.0   5.5   HKIR   HY/2011/03   2024-10-04   Mid-Flood   Fine   CS2(A)   09:12:07   3.4   Middle   2   1   27.82   8.15   27.79   83.1   5.7   3.3   4.0   HKIR   HY/2011/03   2024-10-04   Mid-Flood   Fine   CS2(A)   09:12:07   3.4   Middle   2   1   27.82   8.15   27.79   83.1   5.7   3.3   4.0   HKIR   HY/2011/03   2024-10-04   Mid-Flood   Fine   CS2(A)   09:12:07   3.4   Middle   2   2   27.83   8.15   27.79   83.1   5.7   3.3   4.0   HKIR   HY/2011/03   2024-10-04   Mid-Flood   Fine   CS2(A)   09:11:19   5.8   Bottom   3   1   27.77   8.15   27.99   82.8   5.7   3.5   4.2   HKIR   HY/2011/03   2024-10-04   Mid-Flood   Fine   CS2(A)   09:11:57   5.8   Bottom   3   1   27.77   8.15   27.99   82.8   5.7   3.5   4.2   HKIR   HY/2011/03   2024-10-04   Mid-Flood   Fine   CS2(A)   09:11:57   5.8   Bottom   3   1   27.77   8.15   27.99   83.8   5.7   3.6   5.3   HKIR   HY/2011/03   2024-10-04   Mid-Flood   Fine   CS2(M)   09:11:57   5.8   Bottom   3   2   27.80   8.15   27.98   83.0   5.7   3.6   5.3   HKIR   HY/2011/03   2024-10-04   Mid-Flood   Fine   CS2(M)   09:11:57   5.8   Bottom   3   2   27.80   8.15   27.87   81.3   5.7   3.6   5.3   HKIR   HY/2011/03   2024-10-04   Mid-Flood   Fine   CS2(M)   09:10:02   Mid-Flood   Fine   CS2(M)	HKLR	HY/2011/03	2024-10-04	Mid-Flood	Fine	SR10B(N2)	07:00:43	3.9	Surface Middle	2	1	27.86	8.14 8.12	27.98	83.9	5.8	2.7	6.4
HKIR   HY/2011/03   2024-10-04   Mid-Flood   Fine   CS2/A)   09:12:19   1.0   Surface   1   1   27:92   8.16   27:53   84.0   5.8   3.0   5.5     HKIR   HY/2011/03   2024-10-04   Mid-Flood   Fine   CS2/A)   09:12:19   3.4   Middle   2   1   27:82   81:5   27:79   83:1   5.7   3.3   4.0     HKIR   HY/2011/03   2024-10-04   Mid-Flood   Fine   CS2/A)   09:12:19   3.4   Middle   2   2   27:83   81:5   27:79   83:1   5.7   3.3   4.0     HKIR   HY/2011/03   2024-10-04   Mid-Flood   Fine   CS2/A)   09:11:19   5.8   80tton   3   1   27:77   81:5   27:79   82:8   5.7   3.3   6.1     HKIR   HY/2011/03   2024-10-04   Mid-Flood   Fine   CS2/A)   09:11:19   5.8   80tton   3   1   27:77   81:5   27:79   82:8   5.7   3.5   4.2     HKIR   HY/2011/03   2024-10-04   Mid-Flood   Fine   CS2/A)   09:11:19   5.8   80tton   3   2   27:80   81:5   27:78   82:0   5.7   3.6   5.3     HKIR   HY/2011/03   2024-10-04   Mid-Flood   Fine   CS2/A)   09:11:5   5.8   80tton   3   2   27:80   81:5   27:79   82:8   5.7   3.5   4.2     HKIR   HY/2011/03   2024-10-04   Mid-Flood   Fine   CS2/A)   09:11:5   5.8   80tton   3   2   27:80   81:5   27:78   81:3   5.7   3.6   5.3     HKIR   HY/2011/03   2024-10-04   Mid-Flood   Fine   CS2/A)   09:11:5   5.8   80tton   3   2   27:80   81:5   27:80   81:5   27:80   82:0   5.7   3.6   5.3     HKIR   HY/2011/03   2024-10-04   Mid-Flood   Fine   CS2/A)   09:01:57   5.8   80tton   3   2   27:80   81:5   2	HKLR	HY/2011/03	2024-10-04	Mid-Flood	Fine	SR10B(N2)	07:01:14	6.7	Bottom	3	1	27.83	8.12	28.15	82.0	5.7	3.0	6.4
HKIR   HY/2011/03   2024-10-04   Mid-Flood   Fine   CS2(A)   09:11:91   5.8   Bottom   3   1   27.77   8.15   27.79   82.0   5.7   3.5   4.2   1.2	HKLR HKLR	HY/2011/03 HY/2011/03	2024-10-04 2024-10-04	Mid-Flood Mid-Flood	Fine Fine	CS2(A) CS2(A)	09:12:19 09:11:44	1.0	Surface Surface	1 1	1 2	27.92 27.91	8.16 8.17	27.53 27.53	84.0 84.0	5.8 5.8	3.0 3.0	5.2 5.6
HKIR   HY/2011/03   2024-10-04   Mid-Flood   Fine   CS2(A)   09:11:57   5.8   Bottom   3   2   27:80   8.15   27:98   83.0   5.7   3.6   5.3     HKIR   HY/2011/03   2024-10-04   Mid-Flood   Fine   CS(MI)5   07:02:45   1.0   Surface   1   1   28:14   8.01   27:82   83.1   5.8   3.4   4.5     HKIR   HY/2011/03   2024-10-04   Mid-Flood   Fine   CS(MI)5   07:03:33   1.0   Surface   1   2   28:13   7.98   27:87   81:3   5.7   3.4   6.6     HKIR   HY/2011/03   2024-10-04   Mid-Flood   Fine   CS(MI)5   07:03:34   1.0   Surface   1   2   28:13   7.99   28:52   81:2   5.7   3.5   7.1     HKIR   HY/2011/03   2024-10-04   Mid-Flood   Fine   CS(MI)5   07:03:14   6.0   Middle   2   2   28:05   7.96   28:49   79.9   5.6   3.4   6.3     HKIR   HY/2011/03   2024-10-04   Mid-Flood   Fine   CS(MI)5   07:03:14   6.0   Middle   2   2   28:05   7.96   28:49   79.9   5.6   3.4   6.3     HKIR   HY/2011/03   2024-10-04   Mid-Flood   Fine   CS(MI)5   07:03:34   1.0   Sottom   3   1   28:03   7.98   28:54   81:2   5.7   3.5   5.7     HKIR   HY/2011/03   2024-10-04   Mid-Flood   Fine   CS(MI)5   07:03:03   11.0   Sottom   3   2   28:01   7.95   28:48   79.5   5.6   3.5   5.0     HKIR   HY/2011/03   2024-10-04   Mid-Flood   Fine   CS(MI)5   07:03:03   11.0   Sottom   3   2   28:01   7.95   28:48   79.5   5.6   3.5   5.0     HKIR   HY/2011/03   2024-10-07   Mid-Ebb   Fine   S5   14:27:03   1.0   Surface   1   2   28:10   8:11   26:98   88:8   6.1   3.1   3.5     HKIR   HY/2011/03   2024-10-07   Mid-Ebb   Fine   S5   14:27:35   1.0   Surface   1   2   28:10   8:11   26:97   86:3   6.1   3.1   3.5     HKIR   HY/2011/03   2024-10-07   Mid-Ebb   Fine   S5   14:27:35   1.0   Surface   1   2   28:10   8:11   26:97   86:3   6.1   3.1   3.5     HKIR   HY/2011/03   2024-10-07   Mid-Ebb   Fine   S5   14:27:35   1.0   Surface   1   2   28:10   8:11   26:97   86:3   6.0   3.4   3.6	HKLR	HY/2011/03	2024-10-04	Mid-Flood	Fine	CS2(A)	09:11:31	3.4	Middle	2	2	27.83	8.15	27.78	83.0	5.7	3.3	6.1
HKIR   HY/2011/03   2024-10-04   Mid-Flood   Fine   CS(MI)5   0703-33   1.0   Surface   1   2   28.13   7.98   27.287   81.3   5.7   3.4   6.6	HKLR	HY/2011/03	2024-10-04	Mid-Flood Mid-Flood	Fine	CS2(A)	09:11:57	5.8	Bottom	3	2	27.80	8.15 8.01	27.98 27.82	83.0	5.7	3.6 3.4	5.3
HKIR HY/2011/03 2024-10-04 Mid-Flood Fine CSIMIS 07:01-43 11.0 Bottom 3 1 28:03 7.98 28:54 81.2 5.7 3.5 5.7 HKIR HY/2011/03 2024-10-04 Mid-Flood Fine CSIMIS 07:03-03 11.0 Bottom 3 2 28:01 7.95 28:48 81.2 5.7 3.5 5.0 HKIR HY/2011/03 2024-10-07 Mid-Ebb Fine 85 14:27:01 1.0 Surface 1 1 28:04 8:11 26:98 85:8 6:1 3.1 3.8 HKIR HY/2011/03 2024-10-07 Mid-Ebb Fine 85 14:27:35 1.0 Surface 1 2 28:10 8:11 26:97 86:3 6:1 3.1 3.5 1.0 Surface 1 2 28:10 8:11 26:97 86:3 6:1 3.1 3.5 1.0 Surface 1 2 28:10 8:11 26:97 86:3 6:1 3.1 3.5 1.0 Surface 1 2 28:10 8:11 26:97 86:3 6:1 3.1 3.5 1.0 Surface 1 2 28:10 8:11 26:97 86:3 6:1 3.1 3.5 1.0 Surface 1 2 28:10 8:11 26:97 86:3 6:1 3.1 3.5 1.0 Surface 1 2 28:10 8:11 26:97 86:3 6:1 3.1 3.5 1.0 Surface 1 2 28:10 8:11 26:97 86:3 6:1 3.1 3.5 1.0 Surface 1 2 28:10 8:11 26:97 86:3 6:1 3.1 3.5 1.0 Surface 1 2 28:10 8:11 26:97 86:3 6:1 3.1 3.5 1.0 Surface 1 2 28:10 8:11 26:97 86:3 6:1 3.1 3.5 1.0 Surface 1 2 28:10 8:11 26:97 86:3 6:1 3.1 3.5 1.0 Surface 1 2 28:10 8:11 26:97 86:3 6:1 3.1 3.5 1.0 Surface 1 2 28:10 8:11 26:97 86:3 6:1 3.1 3.5 1.0 Surface 1 2 28:10 8:11 26:97 86:3 6:1 3.1 3.5 1.0 Surface 1 2 28:10 8:11 26:97 86:3 6:1 3.1 3.5 1.0 Surface 1 2 28:10 8:11 26:97 86:3 6:1 3.1 3.5 1.0 Surface 1 2 28:10 8:11 26:97 86:3 6:1 3.1 3.5 1.0 Surface 1 2 28:10 8:10 8:10 8:10 8:10 8:10 8:10 8:10	HKLR	HY/2011/03 HY/2011/03	2024-10-04 2024-10-04	Mid-Flood Mid-Flood	Fine Fine	CS(Mf)5 CS(Mf)5	07:03:33 07:02:30	1.0 6.0	Surface Middle	2	1	28.13	7.98 7.99	27.87 28.52	81.3 81.2	5.7 5.7	3.4 3.5	7.1
HKIR HY/2011/03 2024-10-07 Mid-Ebb Fine ISS 14-27:01 1.0 Surface 1 1 28.04 8.11 25:09 85.8 6.1 3.1 3.8 HKIR HY/2011/03 2024-10-07 Mid-Ebb Fine ISS 14-27:05 1.0 Surface 1 2 28.10 8.11 26:97 86.3 6.1 3.1 3.5 HKIR HY/2011/03 2024-10-07 Mid-Ebb Fine ISS 14-25:51 4.3 Middle 2 1 27:87 8.08 27:23 85.0 6.0 3.4 3.6	HKLR	HY/2011/03	2024-10-04	Mid-Flood	Fine	CS(Mf)5	07:01:43	11.0	Bottom	3	1	28.03	7.98	28.54	81.2	5.7	3.5	5.7
HKLR HY/2011/03 2024-10-07 Mid-Ebb Fine ISS 14:26:51 4.3 Middle 2 1 27.87 8.08 27.23 85.0 6.0 3.4 3.6	HKLR HKLR	HY/2011/03 HY/2011/03	2024-10-07 2024-10-07	Mid-Ebb Mid-Ebb	Fine Fine	ISS ISS	14:27:01 14:27:35	1.0 1.0	Surface Surface	1 1	1 2	28.04 28.10	8.11 8.11	26.98 26.97	85.8 86.3	6.1 6.1	3.1 3.1	3.8 3.5
		HY/2011/03							Middle							6.0	3.4	

Project	Works	Date (yyyy-mm-dd)	Tide	Weather Condition	Station	Time	Depth, m	Level	Level_Code	Replicate	Temperature, °C	рН	Salinity, ppt	DO, %	DO, mg/L	Turbidity, NTU	SS, mg/L
HKLR HKLR HKLR	HY/2011/03 HY/2011/03 HY/2011/03	2024-10-07 2024-10-07 2024-10-07	Mid-Ebb Mid-Ebb Mid-Ebb	Fine Fine Fine	IS5 IS5 IS(Mf)6	14:27:14 14:26:42 14:35:15	7.5 7.5 1.0	Bottom Bottom Surface	3 3 1	1 2 1	27.87 27.82 28.10	8.08 8.08 8.11	27.39 27.39 26.85	85.2 85.1 89.1	6.0 6.0	3.8 3.6 3.0	4.0 3.5 3.4
HKLR	HY/2011/03 HY/2011/03	2024-10-07 2024-10-07 2024-10-07	Mid-Ebb Mid-Ebb	Fine Fine	IS(Mf)6 IS(Mf)6	14:35:33	1.0	Surface Bottom	1 3	2	28.06 28.02	8.11 8.12	27.07 27.08	89.7 88.2	6.4	2.8 3.2	3.8
HKLR HKLR	HY/2011/03 HY/2011/03	2024-10-07 2024-10-07	Mid-Ebb Mid-Ebb	Fine Fine	IS(Mf)6 IS7	14:35:23 14:45:49	2.2 1.0	Bottom Surface	3 1	1	28.03 28.10	8.11 8.10	27.17 27.00	88.9 90.4	6.3 6.4	3.1 2.3	3.7 3.9
HKLR HKLR HKLR	HY/2011/03 HY/2011/03 HY/2011/03	2024-10-07 2024-10-07 2024-10-07	Mid-Ebb Mid-Ebb Mid-Ebb	Fine Fine Fine	IS7 IS7 IS7	14:45:33 14:45:40 14:45:23	1.0 2.3 2.3	Surface Bottom Bottom	3 3	2 1 2	28.06 28.03 28.03	8.11 8.10 8.11	27.07 27.15 27.12	89.1 88.4 88.4	6.3 6.3	2.6 2.7 2.6	3.9 4.2 3.9
HKLR	HY/2011/03 HY/2011/03	2024-10-07 2024-10-07	Mid-Ebb Mid-Ebb	Fine Fine	IS8(N) IS8(N)	15:18:25 15:18:43	1.0	Surface Surface	1 1	1 2	27.99 28.01	8.11 8.11	26.87 26.85	87.2 88.8	6.3	2.7	3.3 3.5
HKLR HKLR	HY/2011/03 HY/2011/03	2024-10-07 2024-10-07	Mid-Ebb Mid-Ebb	Fine Fine	IS8(N) IS8(N)	15:18:34 15:18:14	2.9	Bottom Bottom	3	1 2	27.94 27.83	8.10 8.10	26.97 27.06	87.7 85.7	6.3 6.2	2.9 3.0	3.3 3.9
HKLR HKLR HKLR	HY/2011/03 HY/2011/03 HY/2011/03	2024-10-07 2024-10-07 2024-10-07	Mid-Ebb Mid-Ebb Mid-Ebb	Fine Fine Fine	IS(Mf)9 IS(Mf)9 IS(Mf)9	14:55:01 14:54:45 14:54:37	1.0 1.0 2.5	Surface Surface Bottom	1 1 3	2	28.12 28.10 28.02	8.10 8.10 8.09	27.05 27.05 27.18	88.7 87.8 87.3	6.3 6.2 6.2	2.5 2.4 2.9	3.4 2.8 3.4
HKLR	HY/2011/03 HY/2011/03	2024-10-07 2024-10-07	Mid-Ebb Mid-Ebb	Fine Fine	IS(Mf)9 IS10(N)	14:54:52 15:12:17	2.5	Bottom Surface	3 1	2	28.09 28.21	8.10 8.08	27.12 27.67	87.3 80.5	6.2 5.7	2.8	2.6
HKLR HKLR	HY/2011/03 HY/2011/03	2024-10-07 2024-10-07	Mid-Ebb Mid-Ebb	Fine Fine	IS10(N) IS10(N)	15:11:39 15:11:27	1.0 5.3	Surface Middle	1 2	2	28.17 27.95	8.08 8.05	27.78 28.12	80.1 79.5	5.6 5.5	2.8 3.1	3.0 4.6
HKLR HKLR	HY/2011/03 HY/2011/03 HY/2011/03	2024-10-07 2024-10-07 2024-10-07	Mid-Ebb Mid-Ebb Mid-Ebb	Fine Fine Fine	IS10(N) IS10(N) IS10(N)	15:12:03 15:11:17 15:11:53	5.3 9.6 9.6	Middle Bottom Bottom	3 3	1 2	27.95 27.95 27.98	8.05 8.05 8.05	28.02 28.07 28.04	79.4 79.7 79.4	5.5 5.6 5.5	3.1 3.5 3.6	5.9 3.1 4.5
HKLR	HY/2011/03 HY/2011/03	2024-10-07 2024-10-07	Mid-Ebb Mid-Ebb	Fine Fine	SR3(N) SR3(N)	14:14:40 14:14:56	1.0	Surface Surface	1 1	1 2	28.11 28.12	8.12 8.12	26.95 26.97	88.1 89.0	6.3	2.9	3.5 3.2
HKLR HKLR	HY/2011/03 HY/2011/03	2024-10-07 2024-10-07	Mid-Ebb Mid-Ebb	Fine Fine	SR3(N) SR3(N)	14:14:32 14:14:47	2.3 2.3	Bottom Bottom	3	1 2	28.07 28.11	8.12 8.11	27.03 26.87	87.0 87.9	6.1 6.2	3.2 3.0	3.8
HKLR HKLR HKLR	HY/2011/03 HY/2011/03 HY/2011/03	2024-10-07 2024-10-07 2024-10-07	Mid-Ebb Mid-Ebb Mid-Ebb	Fine Fine Fine	SR4(N3) SR4(N3) SR4(N3)	15:09:29 15:09:14 15:09:22	1.0 1.0 2.8	Surface Surface Bottom	1 1 3	2	27.96 28.08 27.95	8.10 8.09 8.10	26.86 26.99 26.99	88.7 86.2 88.1	6.4 6.1 6.3	2.7 2.8 3.2	5.1 4.5 3.6
HKLR	HY/2011/03 HY/2011/03	2024-10-07 2024-10-07	Mid-Ebb Mid-Ebb	Fine Fine	SR4(N3) SR5(N)	15:09:05 15:01:48	2.8	Bottom Surface	3 1	2	27.94 28.19	8.08	27.16 27.81	84.5 81.2	6.0 5.7	3.2 2.4	3.2 3.8
HKLR	HY/2011/03 HY/2011/03	2024-10-07 2024-10-07	Mid-Ebb Mid-Ebb	Fine Fine	SR5(N) SR5(N)	15:01:08 15:01:35	1.0 4.6	Surface Middle	2	1	28.18 27.97	8.08 8.05	27.70 28.07	81.0 79.6	5.7 5.6	3.0	3.1
HKLR HKLR HKLR	HY/2011/03 HY/2011/03 HY/2011/03	2024-10-07 2024-10-07 2024-10-07	Mid-Ebb Mid-Ebb Mid-Ebb	Fine Fine Fine	SR5(N) SR5(N) SR5(N)	15:00:55 15:01:24 15:00:44	4.6 8.2 8.2	Middle Bottom Bottom	3 3	1 2	27.96 27.96 27.93	8.07 8.05 8.05	27.91 28.02 28.02	79.4 80.1 79.8	5.5 5.6 5.5	3.0 3.6 3.5	3.7 3.0 2.8
HKLR HKLR	HY/2011/03 HY/2011/03	2024-10-07 2024-10-07	Mid-Ebb Mid-Ebb	Fine Fine	SR10A(N) SR10A(N)	16:05:07 16:04:24	1.0 1.0	Surface Surface	1 1	1 2	28.10 28.14	8.09 8.09	27.99 27.99	82.6 82.2	5.7 5.7	2.4	2.5
HKLR HKLR HKLR	HY/2011/03 HY/2011/03	2024-10-07 2024-10-07	Mid-Ebb Mid-Ebb Mid-Ebb	Fine Fine Fine	SR10A(N) SR10A(N)	16:04:05 16:04:51 16:04:40	6.7 6.7 12.3	Middle Middle	2 2	2	27.92 27.91	8.08 8.07 8.07	28.22 28.22 28.21	81.0 80.1 80.9	5.6 5.6	2.8	2.8 1.9
HKLR HKLR	HY/2011/03 HY/2011/03 HY/2011/03	2024-10-07 2024-10-07 2024-10-07	Mid-Ebb Mid-Ebb Mid-Ebb	Fine Fine Fine	SR10A(N) SR10A(N) SR10B(N2)	16:04:40 16:03:40 16:15:41	12.3 12.3 1.0	Bottom Bottom Surface	3 3 1	1 2 1	27.95 27.93 28.11	8.07 8.09 8.08	28.25 28.03	80.9 80.8 81.6	5.6 5.6 5.7	3.0 3.0 2.3	3.1 3.1 2.7
HKLR HKLR	HY/2011/03 HY/2011/03	2024-10-07 2024-10-07	Mid-Ebb Mid-Ebb	Fine Fine	SR10B(N2) SR10B(N2)	16:15:02 16:14:52	1.0 3.6	Surface Middle	1 2	2	28.12 27.99	8.08 8.08	28.09 28.18	81.4 80.7	5.7 5.6	2.3 2.6	3.8 2.8
HKLR HKLR HKLR	HY/2011/03 HY/2011/03 HY/2011/03	2024-10-07 2024-10-07 2024-10-07	Mid-Ebb Mid-Ebb Mid-Ebb	Fine Fine Fine	SR10B(N2) SR10B(N2) SR10B(N2)	16:15:28 16:14:41 16:15:15	3.6 6.2 6.2	Middle Bottom Bottom	3 3	2 1 2	27.98 27.96 27.99	8.07 8.07 8.06	28.19 28.26 28.21	80.5 80.6 80.6	5.6 5.6 5.6	2.6 2.9 3.0	3.0 3.3 3.9
HKLR HKLR	HY/2011/03 HY/2011/03	2024-10-07 2024-10-07 2024-10-07	Mid-Ebb Mid-Ebb	Fine Fine	CS2(A) CS2(A)	14:10:28 14:09:57	1.0	Surface Surface	1 1	1 2	27.99 28.12 28.12	8.10 8.10	27.69 27.75	84.5 84.1	5.9 5.9	2.4 2.5	3.3 2.7
HKLR	HY/2011/03 HY/2011/03	2024-10-07 2024-10-07	Mid-Ebb Mid-Ebb	Fine Fine	CS2(A) CS2(A)	14:09:46 14:10:19	3.3	Middle Middle	2	2	27.97 27.99	8.08	27.93 27.95	82.3 82.0	5.8	2.8	2.8 3.9
HKLR HKLR HKLR	HY/2011/03 HY/2011/03 HY/2011/03	2024-10-07 2024-10-07 2024-10-07	Mid-Ebb Mid-Ebb Mid-Ebb	Fine Fine Fine	CS2(A) CS2(A) CS(Mf)5	14:10:10 14:09:36 16:00:55	5.6 5.6 1	Bottom Bottom Surface	3 3 1	1 2 1	27.97 27.94 27.97	8.07 8.09 8.14	28.00 28.14 26.96	81.8 81.7 83.5	5.7 5.7 6.0	3.1 3.1 2.6	4.9 3.6 3.9
HKLR	HY/2011/03 HY/2011/03	2024-10-07 2024-10-07	Mid-Ebb Mid-Ebb	Fine Fine	CS(Mf)5 CS(Mf)5	16:01:32 16:01:18	1 6.1	Surface Middle	1 2	2	27.96 27.47	8.13 8.07	26.96 27.79	83.8	6.0 5.8	2.5	4.1 3.6
HKLR	HY/2011/03 HY/2011/03	2024-10-07 2024-10-07	Mid-Ebb Mid-Ebb	Fine Fine	CS(Mf)5 CS(Mf)5	16:00:41 16:00:19	6.1 11.2	Middle Bottom	2	1	27.47 27.36	8.08 8.07	27.80 27.91	81.1 80.8	5.8 5.8	2.8 3.2	3.4
HKLR HKLR	HY/2011/03 HY/2011/03 HY/2011/03	2024-10-07 2024-10-07 2024-10-07	Mid-Ebb Mid-Flood Mid-Flood	Fine Fine Fine	CS(Mf)5 IS5 IS5	16:01:09 10:03:05 10:02:28	11.2 1 1	Surface Surface	3 1 1	1 2	27.44 28.31 28.35	8.07 8.14 8.13	27.34 27.81 27.80	80.9 82.8 83.5	5.8 5.7 5.8	3.3 2.9 2.9	4.2 3.2 3.9
HKLR HKLR	HY/2011/03 HY/2011/03	2024-10-07 2024-10-07	Mid-Flood Mid-Flood	Fine Fine	ISS ISS	10:02:16 10:02:54	4.2 4.2	Middle Middle	2 2	1 2	28.02 28.05	8.09 8.09	28.26 28.26	81.0 81.2	5.6 5.6	3.3 3.3	3.1 4.1
HKLR HKLR HKLR	HY/2011/03 HY/2011/03 HY/2011/03	2024-10-07 2024-10-07 2024-10-07	Mid-Flood Mid-Flood Mid-Flood	Fine Fine Fine	IS5 IS5 IS(Mf)6	10:02:41 10:02:07 09:54:08	7.4 7.4 1.0	Bottom Bottom Surface	3 3	2	28.01 27.94 28.33	8.07 8.08 8.10	28.40 28.38 27.81	80.9 80.7 83.8	5.6 5.5 5.8	3.5 3.5 2.7	3.5 3.2 3.3
HKLR	HY/2011/03 HY/2011/03	2024-10-07 2024-10-07	Mid-Flood Mid-Flood	Fine Fine	IS(Mf)6 IS(Mf)6	09:54:23 09:54:16	1.0	Surface Bottom	1 3	2	28.34 28.29	8.10 8.08	27.81 27.89	84.0 83.7	5.8	2.6 2.8	4.3 3.9
HKLR HKLR	HY/2011/03 HY/2011/03	2024-10-07 2024-10-07	Mid-Flood Mid-Flood	Fine Fine	IS(Mf)6 IS7	09:54:00 09:44:38	1.0	Bottom Surface	3	2	28.27 28.33	8.08 8.10	27.92 27.82	83.8 83.5	5.8 5.8	2.8	3.7 4.9
HKLR HKLR HKLR	HY/2011/03 HY/2011/03 HY/2011/03	2024-10-07 2024-10-07 2024-10-07	Mid-Flood Mid-Flood Mid-Flood	Fine Fine Fine	IS7 IS7 IS7	09:44:55 09:44:45 09:44:30	1.0 2.3 2.3	Surface Bottom Bottom	3 3	2 1 2	28.36 28.30 28.27	8.09 8.08 8.08	27.80 27.89 27.90	83.8 83.3 83.3	5.8 5.8 5.8	2.6 2.9 2.9	4.3 3.1 3.5
HKLR HKLR	HY/2011/03 HY/2011/03	2024-10-07 2024-10-07	Mid-Flood Mid-Flood	Fine Fine	IS8(N) IS8(N)	09:12:12 09:11:49	1	Surface Surface	1	1 2	28.33 28.34	8.09 8.09	27.79 27.78	83.2 83.6	5.8	2.7	2.2 3.7
HKLR	HY/2011/03 HY/2011/03	2024-10-07 2024-10-07 2024-10-07	Mid-Flood Mid-Flood Mid-Flood	Fine Fine Fine	IS8(N) IS8(N) IS(Mf)9	09:11:57 09:11:38 09:34:53	3.0 3.0 1.0	Bottom	3	2	28.28 28.18	8.07 8.08 8.12	27.99 28.02 27.78	83.0 83.0 83.7	5.7 5.8 5.8	3.0 3.1 2.6	3.8 4.2 3.3
HKLR HKLR	HY/2011/03 HY/2011/03 HY/2011/03	2024-10-07 2024-10-07 2024-10-07	Mid-Flood Mid-Flood	Fine Fine	IS(Mf)9 IS(Mf)9	09:35:10 09:35:01	1.0	Surface Surface Bottom	1 1 3	1 2 1	28.35 28.36 28.29	8.10 8.09	27.77 27.89	83.8 83.5	5.8 5.8	2.5 2.9	2.5 2.6
HKLR HKLR	HY/2011/03 HY/2011/03	2024-10-07 2024-10-07	Mid-Flood Mid-Flood	Fine Fine	IS(Mf)9 IS10(N)	09:34:45 09:25:13	2.5 1.0	Bottom Surface	3 1	2	28.19 28.08	8.10 8.10	27.89 27.77	83.3 82.2	5.8 5.7	2.9 3.1	3.1 2.7
HKLR HKLR HKLR	HY/2011/03 HY/2011/03 HY/2011/03	2024-10-07 2024-10-07 2024-10-07	Mid-Flood Mid-Flood Mid-Flood	Fine Fine Fine	IS10(N) IS10(N) IS10(N)	09:25:54 09:24:58 09:25:38	1.0 5.4 5.4	Surface Middle Middle	2 2	2 1 2	28.13 27.89 27.88	8.11 8.08 8.09	27.73 27.95 28.00	82.7 80.2 80.2	5.8 5.6 5.6	3.2 3.2 3.4	3.1 3.4 3.4
HKLR	HY/2011/03 HY/2011/03	2024-10-07 2024-10-07 2024-10-07	Mid-Flood Mid-Flood	Fine Fine	IS10(N) IS10(N)	09:25:28 09:24:47	9.8	Bottom Bottom	3 3	1 2	27.92 27.91	8.08 8.07	27.99 28.06	80.1 79.1	5.6 5.5	3.4 3.3	2.4
HKLR	HY/2011/03 HY/2011/03	2024-10-07 2024-10-07	Mid-Flood Mid-Flood	Fine Fine	SR3(N) SR3(N)	10:16:00 10:16:16	1.0	Surface Surface	1	2	28.39 28.36	8.11 8.12	27.81 27.80	84.7 85.2	5.9 5.9	2.8	3.3
HKLR HKLR HKLR	HY/2011/03 HY/2011/03 HY/2011/03	2024-10-07 2024-10-07 2024-10-07	Mid-Flood Mid-Flood Mid-Flood	Fine Fine Fine	SR3(N) SR3(N) SR4(N3)	10:16:08 10:15:50 09:21:09	2.3 2.3 1.0	Bottom Bottom Surface	3 3 1	2	28.34 28.29 28.32	8.11 8.10 8.09	27.89 27.93 27.77	84.8 84.5 81.9	5.9 5.8 5.7	3.2 3.3 2.7	5.5 6.3 3.2
HKLR HKLR	HY/2011/03 HY/2011/03	2024-10-07 2024-10-07	Mid-Flood Mid-Flood	Fine Fine	SR4(N3) SR4(N3)	09:20:52 09:20:42	1.0 2.8	Surface Bottom	1 3	2	28.31 28.22	8.09 8.07	27.76 28.00	82.4 82.1	5.7 5.7	2.7 2.9	2.6 3.9
HKLR HKLR HKLR	HY/2011/03 HY/2011/03 HY/2011/03	2024-10-07 2024-10-07 2024-10-07	Mid-Flood Mid-Flood Mid-Flood	Fine Fine Fine	SR4(N3) SR5(N) SR5(N)	09:21:01 09:35:03 09:34:23	2.8 1.0 1.0	Surface Surface	3 1 1	2 1 2	28.28 28.08 28.10	8.06 8.11 8.11	27.98 27.74 27.76	81.6 81.8 81.8	5.6 5.7 5.7	2.9 2.9 2.8	3.6 3.2 2.8
HKLR HKLR	HY/2011/03 HY/2011/03	2024-10-07 2024-10-07	Mid-Flood Mid-Flood	Fine Fine	SR5(N) SR5(N)	09:34:09 09:34:49	4.6 4.6	Middle Middle	2 2	1 2	27.92 27.92	8.09 8.09	27.93 27.97	80.7 80.6	5.6 5.6	3.5 3.5	3.2 2.1
HKLR HKLR	HY/2011/03 HY/2011/03	2024-10-07 2024-10-07	Mid-Flood Mid-Flood	Fine Fine	SR5(N) SR5(N)	09:34:38 09:33:56	8.2 8.2	Bottom Bottom	3	1 2	27.90 27.88	8.08 8.08	27.99 28.04	80.9 81.0	5.6 5.6	3.5 3.6	4.6 3.7
HKLR HKLR HKLR	HY/2011/03 HY/2011/03 HY/2011/03	2024-10-07 2024-10-07 2024-10-07	Mid-Flood Mid-Flood Mid-Flood	Fine Fine Fine	SR10A(N) SR10A(N) SR10A(N)	08:34:27 08:33:45 08:34:09	1.0 1.0 6.6	Surface Surface Middle	1 1 2	1 2 1	28.15 28.14 27.88	8.10 8.11 8.07	27.79 27.85 28.11	81.4 81.6 79.8	5.7 5.7 5.5	2.1 2.0 2.3	3.9 3.8 4.5
HKLR HKLR	HY/2011/03 HY/2011/03	2024-10-07 2024-10-07	Mid-Flood Mid-Flood	Fine Fine	SR10A(N) SR10A(N)	08:33:30 08:33:18	6.6 12.2	Middle Bottom	2	2	27.88 27.90	8.07 8.07	28.04 28.15	79.8 80.1	5.6 5.6	2.4 2.9	3.7 3.2
HKLR	HY/2011/03 HY/2011/03	2024-10-07 2024-10-07	Mid-Flood Mid-Flood	Fine Fine	SR10A(N) SR10B(N2)	08:34:00 08:23:40 08:23:04	12.2	Surface Surface	3	1	27.93 28.11	8.07 8.11	28.08 27.79	80.4 84.8	5.6 5.9	2.9 2.1	2.9 3.2
HKLR HKLR HKLR	HY/2011/03 HY/2011/03 HY/2011/03	2024-10-07 2024-10-07 2024-10-07	Mid-Flood Mid-Flood Mid-Flood	Fine Fine Fine	SR10B(N2) SR10B(N2) SR10B(N2)	08:23:04 08:22:49 08:23:29	1.0 3.7 3.7	Surface Middle Middle	2 2	2 1 2	28.14 27.94 27.96	8.09 8.07 8.09	27.79 28.14 28.10	85.3 82.9 82.1	6.0 5.8 5.7	2.2 2.5 2.4	3.8 5.1 4.7
HKLR HKLR	HY/2011/03 HY/2011/03	2024-10-07 2024-10-07	Mid-Flood Mid-Flood	Fine Fine	SR10B(N2) SR10B(N2)	08:23:18 08:22:38	6.3 6.3	Bottom Bottom	3	1 2	27.93 27.88	8.08 8.06	28.27 28.29	81.4 81.5	5.7 5.7	2.9 2.6	5.0 4.7
HKLR HKLR HKLR	HY/2011/03 HY/2011/03	2024-10-07 2024-10-07 2024-10-07	Mid-Flood Mid-Flood Mid-Flood	Fine Fine Fine	CS2(A) CS2(A) CS2(A)	10:28:39 10:28:04 10:28:27	1.0 1.0 3.3	Surface Surface Middle	1 1 2	1 2 1	28.09 28.08 27.92	8.11 8.12 8.10	27.91 27.91 27.88	82.6 82.6 81.6	5.8 5.8 5.7	2.2 2.1 2.9	3.8 4.0 4.3
HKLR HKLR HKLR	HY/2011/03 HY/2011/03 HY/2011/03	2024-10-07 2024-10-07 2024-10-07	Mid-Flood Mid-Flood Mid-Flood	Fine Fine Fine	CS2(A) CS2(A) CS2(A)	10:28:27 10:27:51 10:27:39	3.3 3.3 5.6	Middle Middle Bottom	2 2 3	1 2 1	27.92 27.93 27.88	8.10 8.10 8.10	27.88 27.87 28.00	81.6 81.4 81.4	5.7 5.7 5.7	2.9 3.1 3.3	4.3 3.3 3.0
HKLR HKLR	HY/2011/03 HY/2011/03	2024-10-07 2024-10-07	Mid-Flood Mid-Flood	Fine Fine	CS2(A) CS(Mf)5	10:28:17 08:30:43	5.6 1.0	Bottom Surface	3	2	27.92 28.27	8.09 8.11	28.10 27.82	81.8 81.5	5.7 5.6	3.3 2.0	3.9 3.0
HKLR HKLR HKLR	HY/2011/03 HY/2011/03 HY/2011/03	2024-10-07 2024-10-07 2024-10-07	Mid-Flood Mid-Flood Mid-Flood	Fine Fine Fine	CS(Mf)5 CS(Mf)5 CS(Mf)5	08:30:01 08:29:47 08:30:28	1.0 6.1 6.1	Surface Middle Middle	2 2	2 1 2	28.30 27.92 27.92	8.10 8.06 8.07	27.84 28.30 28.30	80.5 78.8 78.8	5.6 5.4 5.4	2.0 2.2 2.2	3.5 3.6 3.3
HKLR HKLR	HY/2011/03 HY/2011/03 HY/2011/03	2024-10-07 2024-10-07 2024-10-07	Mid-Flood Mid-Flood Mid-Flood	Fine Fine Fine	CS(Mf)5 CS(Mf)5 CS(Mf)5	08:30:28 08:29:36 08:30:16	6.1 11.2 11.2	Bottom Bottom	3 3	1 2	27.92 27.89 27.92	8.07 8.05 8.06	28.41 28.46	78.8 78.2 78.0	5.4 5.4 5.3	2.2 2.6 2.6	3.3 3.5 3.5
HKLR HKLR	HY/2011/03 HY/2011/03	2024-10-09 2024-10-09	Mid-Ebb Mid-Ebb	Fine Fine	ISS ISS	04:54:46 04:54:08	1.0 1.0	Surface Surface	1 1	1 2	28.05 28.07	8.13 8.13	27.59 27.57	88.7 89.6	6.2 6.2	2.8 2.8	3.5 2.4
HKLR HKLR HKLR	HY/2011/03 HY/2011/03 HY/2011/03	2024-10-09 2024-10-09 2024-10-09	Mid-Ebb Mid-Ebb Mid-Ebb	Fine Fine Fine	ISS ISS ISS	04:53:55 04:54:34 04:54:20	4.2 4.2 7.4	Middle Middle Bottom	2 2 3	1 2 1	27.82 27.84 27.80	8.09 8.09 8.08	28.07 28.07 28.19	87.0 87.1 86.8	6.0 6.0	3.2 3.2 3.3	3.4 4.1 3.8
HKLR	HY/2011/03 HY/2011/03	2024-10-09	Mid-Ebb	Fine	ISS ISS	04:54:20	7.4	Bottom	3	2	27.78	8.08	28.19	86.7	6.0	3.3	3.5

Project	Works	Date (yyyy-mm-dd)	Tide	Weather Condition	Station	Time	Depth, m	Level	Level_Code	Replicate	Temperature, °C	pH	Salinity, ppt	DO, %	DO, mg/L	Turbidity, NTU	SS, mg/L
HKLR	HY/2011/03 HY/2011/03 HY/2011/03	2024-10-09 2024-10-09 2024-10-09	Mid-Ebb Mid-Ebb Mid-Ebb	Fine Fine Fine	IS(Mf)6 IS(Mf)6 IS(Mf)6	04:43:34 04:43:53 04:43:43	1.0 1.0 2.3	Surface Surface Bottom	1 1 3	1 2 1	28.07 28.08 28.04	8.11 8.11 8.10	27.58 27.58 27.66	90.0 90.1 89.8	6.2 6.2	2.6 2.5 2.7	3.6 3.2 3.8
HKLR	HY/2011/03 HY/2011/03	2024-10-09 2024-10-09	Mid-Ebb Mid-Ebb	Fine Fine	IS(Mf)6 IS7	04:43:26 04:34:12	2.3	Bottom Surface	3	2	28.02 28.07	8.09 8.11	27.69 27.60	89.9 89.7	6.2	2.7 2.5	4.7 3.4
HKLR	HY/2011/03 HY/2011/03	2024-10-09 2024-10-09	Mid-Ebb Mid-Ebb	Fine Fine	IS7 IS7	04:34:29 04:34:03	1.0 2.3	Surface Bottom	3	1	28.09 28.02	8.10 8.10	27.58 27.66	90.0 89.6	6.2 6.2	2.5 2.8	4.8 3.4
HKLR	HY/2011/03 HY/2011/03 HY/2011/03	2024-10-09 2024-10-09 2024-10-09	Mid-Ebb Mid-Ebb Mid-Ebb	Fine Fine Fine	IS7 IS8(N) IS8(N)	04:34:20 04:01:23 04:00:56	2.3 1.0 1.0	Surface Surface	1 1	2 1 2	28.04 28.07 28.08	8.10 8.10 8.10	27.65 27.58 27.57	89.6 89.9 89.8	6.2 6.3 6.3	2.7 2.7 2.7	3.3 3.3 3.6
HKLR	HY/2011/03 HY/2011/03	2024-10-09 2024-10-09	Mid-Ebb Mid-Ebb	Fine Fine	IS8(N) IS8(N)	04:01:04	3.0	Bottom Bottom	3 3	1 2	28.02 27.96	8.08 8.09	27.82 27.84	89.4 89.1	6.2	3.0 3.1	2.7 3.5
HKLR	HY/2011/03 HY/2011/03	2024-10-09 2024-10-09	Mid-Ebb Mid-Ebb	Fine Fine	IS(Mf)9 IS(Mf)9	04:25:14 04:24:59	1.0	Surface Surface	1	2	28.10 28.09	8.11 8.12	27.57 27.58	90.0 89.8	6.3 6.2	2.3 2.4	3.0 3.2
HKLR	HY/2011/03 HY/2011/03 HY/2011/03	2024-10-09 2024-10-09 2024-10-09	Mid-Ebb Mid-Ebb Mid-Ebb	Fine Fine Fine	IS(Mf)9 IS(Mf)9 IS10(N)	04:25:06 04:24:49 04:22:34	2.6 2.6 1.0	Bottom Bottom Surface	3 3 1	1 2 1	28.04 27.98 27.82	8.10 8.11 8.12	27.67 27.68 27.46	89.5 89.4 89.9	6.2 6.2 6.3	2.8 2.7 2.8	2.6 3.4 3.7
HKLR	HY/2011/03 HY/2011/03	2024-10-09 2024-10-09	Mid-Ebb Mid-Ebb	Fine Fine	IS10(N) IS10(N)	04:23:14	1.0	Surface Middle	1 2	2	27.85 27.68	8.13 8.10	27.44 27.81	90.4 87.6	6.3	2.9	2.3
HKLR	HY/2011/03 HY/2011/03	2024-10-09 2024-10-09	Mid-Ebb Mid-Ebb	Fine Fine	IS10(N) IS10(N)	04:23:01	5.4 9.8	Middle Bottom	3	1	27.68 27.71	8.11 8.10	27.83 27.84	87.7 87.5	6.1	3.3 3.4	2.2 3.8
HKLR	HY/2011/03 HY/2011/03 HY/2011/03	2024-10-09 2024-10-09 2024-10-09	Mid-Ebb Mid-Ebb Mid-Ebb	Fine Fine Fine	IS10(N) SR3(N) SR3(N)	04:22:09 05:05:52 05:06:23	9.8 1.0 1.0	Surface Surface	3 1 1	1 2	27.70 28.10 28.09	8.10 8.11 8.12	27.88 27.57 27.56	87.0 90.1 90.6	6.1 6.3 6.3	3.3 2.7 2.6	3.9 3.7 4.1
HKLR	HY/2011/03 HY/2011/03	2024-10-09 2024-10-09	Mid-Ebb Mid-Ebb	Fine Fine	SR3(N) SR3(N)	05:06:00 05:05:42	2.3	Bottom Bottom	3 3	1 2	28.07 28.03	8.11 8.10	27.67 27.68	90.1 89.8	6.2	3.0 3.1	3.2 1.6
HKLR	HY/2011/03 HY/2011/03	2024-10-09 2024-10-09	Mid-Ebb Mid-Ebb	Fine Fine	SR4(N3) SR4(N3)	04:11:02 04:10:44 04:10:54	1.0	Surface Surface	1	2	28.07 28.05	8.10 8.10	27.60 27.59	88.7 89.1	6.2	2.5 2.6	3.5 3.3
HKLR	HY/2011/03 HY/2011/03 HY/2011/03	2024-10-09 2024-10-09 2024-10-09	Mid-Ebb Mid-Ebb Mid-Ebb	Fine Fine Fine	SR4(N3) SR4(N3) SR5(N)	04:10:35 04:31:34	2.8 2.8 1.0	Bottom Bottom Surface	3 3	2	28.02 27.98 27.84	8.08 8.08 8.13	27.79 27.82 27.46	88.4 88.8 88.6	6.1 6.2 6.2	2.8 2.8 2.7	2.6 3.4 5.0
HKLR HKLR	HY/2011/03 HY/2011/03	2024-10-09 2024-10-09	Mid-Ebb Mid-Ebb	Fine Fine	SR5(N) SR5(N)	04:32:16 04:31:20	1.0 4.6	Surface Middle	1 2	2	27.82 27.71	8.13 8.11	27.45 27.77	88.8 87.5	6.2 6.1	2.8 3.2	4.0 3.0
HKLR	HY/2011/03 HY/2011/03 HY/2011/03	2024-10-09 2024-10-09 2024-10-09	Mid-Ebb Mid-Ebb Mid-Ebb	Fine Fine Fine	SR5(N) SR5(N) SR5(N)	04:32:03 04:31:48 04:31:07	4.6 8.2 8.2	Middle Bottom Bottom	3 3	2 1 2	27.71 27.69 27.68	8.11 8.10 8.11	27.78 27.84 27.87	87.8 87.7 87.8	6.1 6.1	3.2 3.4 3.5	3.4 2.7 2.4
HKLR	HY/2011/03 HY/2011/03	2024-10-09 2024-10-09 2024-10-09	Mid-Ebb Mid-Ebb	Fine Fine	SR10A(N) SR10A(N)	03:29:36	1.0	Surface Surface	1 1	1 2	27.94 27.94	8.12 8.12	27.65 27.68	87.9 87.9	6.1	2.1 2.2	2.4 2.4 3.1
HKLR HKLR	HY/2011/03 HY/2011/03	2024-10-09 2024-10-09	Mid-Ebb Mid-Ebb	Fine Fine	SR10A(N) SR10A(N)	03:28:42 03:29:20	6.7 6.7	Middle Middle	2 2	1 2	27.74 27.74	8.09 8.09	28.04 28.07	86.3 86.2	6.0 6.0	2.4	3.8 2.4
HKLR	HY/2011/03 HY/2011/03 HY/2011/03	2024-10-09 2024-10-09 2024-10-09	Mid-Ebb Mid-Ebb Mid-Ebb	Fine Fine Fine	SR10A(N) SR10A(N) SR10B(N2)	03:29:11 03:28:32 03:19:11	12.3 12.3 1.0	Bottom Bottom Surface	3 3 1	1 2 1	27.77 27.75 27.92	8.09 8.09 8.12	28.09 28.13 27.65	86.6 86.5 92.4	6.0 6.0 6.4	2.8 2.8 2.2	3.4 2.5 4.0
HKLR HKLR	HY/2011/03 HY/2011/03	2024-10-09 2024-10-09	Mid-Ebb Mid-Ebb	Fine Fine	SR10B(N2) SR10B(N2)	03:18:34 03:18:21	1.0 3.7	Surface Middle	1 2	2	27.94 27.79	8.10 8.08	27.65 28.02	92.4 89.6	6.4 6.2	2.4 2.5	5.0 5.7
HKLR HKLR	HY/2011/03 HY/2011/03	2024-10-09 2024-10-09	Mid-Ebb Mid-Ebb	Fine Fine	SR10B(N2) SR10B(N2)	03:18:59	3.7 6.4	Middle Bottom	3	1	27.80 27.78	8.10 8.09	27.99 28.14	88.4 87.9	6.1 6.1	2.4 3.0 2.8	4.6 4.4 3.6
HKLR	HY/2011/03 HY/2011/03 HY/2011/03	2024-10-09 2024-10-09 2024-10-09	Mid-Ebb Mid-Ebb Mid-Ebb	Fine Fine Fine	SR10B(N2) CS2(A) CS2(A)	03:18:10 05:27:04 05:26:29	6.4 1.0 1.0	Surface Surface	3 1 1	2 1 2	27.73 27.81 27.80	8.07 8.13 8.14	28.17 27.53 27.55	90.4 90.7	6.1 6.3 6.4	2.8 2.7 2.6	3.6 4.6 4.1
HKLR	HY/2011/03 HY/2011/03	2024-10-09 2024-10-09	Mid-Ebb Mid-Ebb	Fine Fine	CS2(A) CS2(A)	05:26:16 05:26:52	3.4	Middle Middle	2 2	1 2	27.70 27.69	8.13 8.12	27.73 27.74	89.1 89.0	6.2	3.3 3.2	4.2 4.9
HKLR	HY/2011/03 HY/2011/03	2024-10-09 2024-10-09	Mid-Ebb Mid-Ebb	Fine Fine	CS2(A) CS2(A)	05:26:05	5.7	Bottom	3	2	27.66 27.69	8.13 8.12	27.87 27.91	88.7 89.0	6.2	3.7 3.8	5.5 4.1
HKLR	HY/2011/03 HY/2011/03 HY/2011/03	2024-10-09 2024-10-09 2024-10-09	Mid-Ebb Mid-Ebb Mid-Ebb	Fine Fine Fine	CS(Mf)5 CS(Mf)5 CS(Mf)5	03:22:46 03:22:03 03:21:50	1 1 6.2	Surface Surface Middle	1 1 2	1 2 1	28.04 28.04 27.75	8.10 8.09 8.06	27.65 27.67 28.18	88.6 88.3 86.4	6.1 6.0	2.0 2.0 2.3	5.0 3.6 2.2
HKLR	HY/2011/03 HY/2011/03	2024-10-09 2024-10-09	Mid-Ebb Mid-Ebb	Fine Fine	CS(Mf)5 CS(Mf)5	03:22:30 03:21:38	6.2 11.4	Middle Bottom	2	2	27.75 27.74	8.07 8.06	28.20 28.28	86.0 85.5	5.9 5.9	2.2	3.0 2.1
HKLR	HY/2011/03 HY/2011/03 HY/2011/03	2024-10-09 2024-10-09 2024-10-09	Mid-Ebb Mid-Flood Mid-Flood	Fine Fine Fine	CS(Mf)5 IS5 IS5	03:22:19 16:01:17 16:00:41	11.4 1 1	Surface Surface	3 1 1	2 1 2	27.74 27.85 27.81	8.07 8.11 8.11	28.32 26.87 26.88	85.3 91.4 91.3	5.9 6.5 6.5	2.9 2.9 2.9	3.5 3.7 3.6
HKLR	HY/2011/03 HY/2011/03	2024-10-09 2024-10-09	Mid-Flood Mid-Flood	Fine Fine	ISS ISS	16:00:31 16:01:04	4.3	Middle Middle	2 2	1 2	27.66 27.68	8.09	27.10 27.11	90.6 90.4	6.4	3.3 3.3	3.3 5.7
HKLR	HY/2011/03 HY/2011/03	2024-10-09 2024-10-09	Mid-Flood Mid-Flood	Fine Fine	ISS ISS	16:00:55 16:00:22	7.6 7.6	Bottom Bottom	3	2	27.66 27.63	8.08 8.09	27.31 27.30	90.4 90.5	6.4 6.4	3.5 3.4	2.4
HKLR	HY/2011/03 HY/2011/03 HY/2011/03	2024-10-09 2024-10-09 2024-10-09	Mid-Flood Mid-Flood Mid-Flood	Fine Fine Fine	IS(Mf)6 IS(Mf)6 IS(Mf)6	16:09:52 16:10:10 16:09:41	1.0 1.0 2.2	Surface Surface Bottom	1 1 3	2	27.86 27.82 27.78	8.12 8.11 8.13	26.72 26.95 26.95	94.4 95.2 93.0	6.7 6.7 6.6	3.5 3.3 3.8	5.0 8.0 4.3
HKLR	HY/2011/03 HY/2011/03	2024-10-09 2024-10-09	Mid-Flood Mid-Flood	Fine Fine	IS(Mf)6 IS7	16:10:00 16:19:12	2.2	Bottom Surface	3 1	2	27.80 27.84	8.12 8.11	27.04 26.89	93.8 95.6	6.6	3.7 2.5	3.2 2.4
HKLR	HY/2011/03 HY/2011/03	2024-10-09 2024-10-09 2024-10-09	Mid-Flood Mid-Flood Mid-Flood	Fine Fine Fine	IS7 IS7 IS7	16:18:57 16:18:46 16:19:04	2.3	Surface Bottom	3 3	2 1 2	27.82 27.78	8.12 8.13	26.96 26.99 27.02	94.1 93.4 93.4	6.6	2.7	3.2 3.7 2.7
HKLR	HY/2011/03 HY/2011/03 HY/2011/03	2024-10-09 2024-10-09 2024-10-09	Mid-Flood Mid-Flood	Fine Fine	IS8(N) IS8(N)	16:50:59 16:51:18	2.3 1 1	Surface Surface	1 1	1 2	27.79 27.74 27.75	8.11 8.12 8.12	26.75 26.74	92.5 93.6	6.6 6.7 6.7	2.7 2.8 2.8	3.0 2.9
HKLR	HY/2011/03 HY/2011/03	2024-10-09 2024-10-09	Mid-Flood Mid-Flood	Fine Fine	IS8(N) IS8(N)	16:51:09 16:50:49	2.9 2.9	Bottom Bottom	3	1 2	27.69 27.61	8.11 8.11	26.83 26.89	92.7 91.5	6.7 6.6	3.1 3.1	3.2 2.4
HKLR	HY/2011/03 HY/2011/03 HY/2011/03	2024-10-09 2024-10-09 2024-10-09	Mid-Flood Mid-Flood Mid-Flood	Fine Fine Fine	IS(Mf)9 IS(Mf)9 IS(Mf)9	16:29:25 16:29:08 16:28:59	1.0 1.0 2.6	Surface Surface Bottom	1 1 3	1 2 1	27.83 27.82 27.75	8.11 8.11 8.11	26.95 26.96 27.06	94.0 93.1 92.3	6.7 6.6 6.5	2.7 2.6 3.0	2.7 3.0 4.9
HKLR	HY/2011/03 HY/2011/03	2024-10-09 2024-10-09	Mid-Flood Mid-Flood	Fine Fine	IS(Mf)9 IS10(N)	16:29:15 16:52:45	2.6 1.0	Bottom Surface	3 1	2	27.81 27.95	8.11 8.11	27.00 27.30	92.5 88.3	6.5 6.2	2.9 2.6	3.4 5.6
HKLR	HY/2011/03 HY/2011/03	2024-10-09 2024-10-09	Mid-Flood Mid-Flood	Fine Fine	IS10(N) IS10(N)	16:52:07 16:51:54	1.0 5.4	Surface Middle	2	1	27.93 27.75	8.11 8.09	27.36 27.82	87.9 87.2	6.2	2.7 3.0	5.7
HKLR	HY/2011/03 HY/2011/03 HY/2011/03	2024-10-09 2024-10-09 2024-10-09	Mid-Flood Mid-Flood Mid-Flood	Fine Fine Fine	IS10(N) IS10(N) IS10(N)	16:52:31 16:51:44 16:52:21	5.4 9.7 9.7	Middle Bottom Bottom	3 3	1 2	27.75 27.76 27.78	8.08 8.09 8.08	27.78 27.82 27.82	87.1 87.3 87.0	6.1 6.1 6.1	2.9 3.3 3.3	4.9 4.1 3.6
HKLR HKLR	HY/2011/03 HY/2011/03	2024-10-09 2024-10-09	Mid-Flood Mid-Flood	Fine Fine	SR3(N) SR3(N)	15:46:46 15:47:03	1.0 1.0	Surface Surface	1	1 2	27.85 27.86	8.11 8.12	26.83 26.86	93.5 94.7	6.6 6.7	3.0 3.1	3.1 3.4
HKLR	HY/2011/03 HY/2011/03	2024-10-09 2024-10-09	Mid-Flood Mid-Flood	Fine Fine	SR3(N) SR3(N)	15:46:38 15:46:53	2.4	Bottom	3	2	27.82 27.85	8.12 8.11	26.94 26.78	92.5 93.2	6.5	3.3 3.1	2.6
HKLR	HY/2011/03 HY/2011/03 HY/2011/03	2024-10-09 2024-10-09 2024-10-09	Mid-Flood Mid-Flood Mid-Flood	Fine Fine Fine	SR4(N3) SR4(N3) SR4(N3)	16:43:00 16:42:44 16:42:52	1.0 1.0 2.9	Surface Surface Bottom	1 1 3	1 2 1	27.71 27.82 27.69	8.11 8.11 8.11	26.75 26.89 26.84	94.5 91.7 93.3	6.8 6.5 6.7	2.7 2.8 3.1	2.2 2.7 2.7
HKLR HKLR	HY/2011/03 HY/2011/03	2024-10-09 2024-10-09	Mid-Flood Mid-Flood	Fine Fine	SR4(N3) SR5(N)	16:42:35 16:42:36	2.9 1.0	Bottom Surface	3 1	1	27.70 27.94	8.10 8.11	27.02 27.37	90.1 89.8	6.4	3.1 2.5	2.6 2.9
HKLR	HY/2011/03 HY/2011/03 HY/2011/03	2024-10-09 2024-10-09 2024-10-09	Mid-Flood Mid-Flood Mid-Flood	Fine Fine Fine	SR5(N) SR5(N) SR5(N)	16:41:56 16:42:23 16:41:43	1.0 4.6 4.6	Surface Middle Middle	2 2	2 1 2	27.92 27.77 27.76	8.11 8.08 8.10	27.32 27.76 27.68	89.0 87.5 87.5	6.2 6.1 6.1	2.6 3.0 3.0	2.7 3.0 2.2
HKLR HKLR	HY/2011/03 HY/2011/03	2024-10-09 2024-10-09	Mid-Flood Mid-Flood	Fine Fine	SR5(N) SR5(N)	16:42:13 16:41:32	8.2 8.2	Bottom Bottom	3	1 2	27.76 27.75	8.08 8.09	27.84 27.84	87.7 87.5	6.1 6.1	3.5 3.4	3.3 2.9
HKLR	HY/2011/03 HY/2011/03 HY/2011/03	2024-10-09 2024-10-09 2024-10-09	Mid-Flood Mid-Flood Mid-Flood	Fine Fine Fine	SR10A(N) SR10A(N) SR10A(N)	17:48:25 17:47:42 17:47:20	1.0 1.0 6.7	Surface Surface Middle	1 1 2	1 2 1	27.92 27.95 27.77	8.11 8.11 8.10	27.92 27.92 28.26	89.9 90.0 87.8	6.2 6.2 6.1	2.3 2.3 2.7	2.6 3.9 2.8
HKLR	HY/2011/03 HY/2011/03 HY/2011/03	2024-10-09 2024-10-09 2024-10-09	Mid-Flood Mid-Flood Mid-Flood	Fine Fine Fine	SR10A(N) SR10A(N) SR10A(N)	17:47:20 17:48:09 17:47:02	6.7 6.7 12.3	Middle Middle Bottom	2 2 3	2	27.77 27.77 27.78	8.10 8.10 8.11	28.26 28.25 28.29	87.8 86.7 87.3	6.1 6.0 6.1	2.7 2.9	4.2 2.6
HKLR HKLR	HY/2011/03 HY/2011/03	2024-10-09 2024-10-09	Mid-Flood Mid-Flood	Fine Fine	SR10A(N) SR10B(N2)	17:47:59 17:57:37	12.3 1.0	Bottom Surface	3	2	27.80 27.93	8.10 8.11	28.25 27.96	87.4 88.0	6.1 6.1	2.9	5.4 2.8
HKLR	HY/2011/03 HY/2011/03 HY/2011/03	2024-10-09 2024-10-09 2024-10-09	Mid-Flood Mid-Flood Mid-Flood	Fine Fine Fine	SR10B(N2) SR10B(N2) SR10B(N2)	17:56:53 17:56:43 17:57:19	1.0 3.7 3.7	Surface Middle Middle	2 2	2 1 2	27.93 27.83 27.82	8.11 8.11 8.10	27.98 28.15 28.15	87.9 87.1 86.9	6.1 6.0 6.0	2.3 2.6 2.6	3.8 3.7 4.5
HKLR	HY/2011/03 HY/2011/03	2024-10-09 2024-10-09 2024-10-09	Mid-Flood Mid-Flood	Fine Fine	SR10B(N2) SR10B(N2) SR10B(N2)	17:56:31 17:57:05	6.3	Bottom Bottom	3 3	1 2	27.82 27.82 27.83	8.10 8.09	28.23 28.20	87.0 87.0	6.0	2.8 2.8	3.6 4.8
HKLR HKLR	HY/2011/03 HY/2011/03	2024-10-09 2024-10-09	Mid-Flood Mid-Flood	Fine Fine	CS2(A) CS2(A)	15:51:20 15:50:52	1.0 1.0	Surface Surface	1	1 2	27.87 27.86	8.11 8.12	27.36 27.39	92.5 92.8	6.5 6.5	2.7 2.9	3.3 3.6
HKLR	HY/2011/03 HY/2011/03 HY/2011/03	2024-10-09 2024-10-09 2024-10-09	Mid-Flood Mid-Flood Mid-Flood	Fine Fine Fine	CS2(A) CS2(A) CS2(A)	15:50:42 15:51:11 15:50:32	3.4 3.4 5.7	Middle Middle Bottom	2 2 3	1 2 1	27.74 27.75 27.72	8.10 8.10 8.10	27.76 27.78 27.96	90.6 90.0 89.9	6.4 6.3 6.3	3.2 3.2 3.7	5.0 3.9 4.7
HKLR HKLR	HY/2011/03 HY/2011/03	2024-10-09 2024-10-09	Mid-Flood Mid-Flood	Fine Fine	CS2(A) CS(Mf)5	15:51:04 17:33:26	5.7 1.0	Bottom Surface	3 1	2	27.75 27.73	8.09 8.14	27.87 26.93	89.8 90.2	6.3 6.5	3.6 2.4	4.4 3.2
HKLR HKLR	HY/2011/03 HY/2011/03	2024-10-09 2024-10-09	Mid-Flood Mid-Flood	Fine Fine Fine	CS(Mf)5 CS(Mf)5	17:34:03 17:33:48	1.0 6.2	Surface Middle Middle	2 2	2 1 2	27.73 27.31	8.13 8.08	26.94 27.74 27.74	90.1 86.9 87.4	6.4 6.2	2.3 2.9	2.4 3.0 2.1
HKLR	HY/2011/03 HY/2011/03 HY/2011/03	2024-10-09 2024-10-09 2024-10-09	Mid-Flood Mid-Flood Mid-Flood	Fine Fine Fine	CS(Mf)5 CS(Mf)5 CS(Mf)5	17:33:13 17:33:40 17:32:06	6.2 11.4 11.4	Bottom Bottom	3 3	1 2	27.31 27.30 27.25	8.09 8.09 8.09	27.74 27.40 27.83	87.4 86.7 86.3	6.3 6.2 6.2	3.0 3.5 3.3	2.1 2.9 2.4
HKLR HKLR	HY/2011/03 HY/2011/03	2024-10-11 2024-10-11	Mid-Ebb Mid-Ebb	Sunny Sunny	ISS ISS	06:50:10 06:50:53	1.0 1.0	Surface Surface	1 1	1 2	28.14 28.22	7.97 7.96	28.12 28.12	84.2 84.4	5.9 5.9	3.4 3.5	2.9 2.4
HKLR	HY/2011/03 HY/2011/03 HY/2011/03	2024-10-11 2024-10-11 2024-10-11	Mid-Ebb Mid-Ebb Mid-Ebb	Sunny Sunny	ISS ISS	06:49:52 06:50:34 06:49:46	4.1 4.1 7.2	Middle Middle Bottom	2 2 3	1 2 1	27.94 27.94 27.96	7.96 7.96 7.96	28.46 28.34 28.02	83.2 84.4 82.8	5.8 5.9 5.8	3.4 3.4 3.4	2.5 3.3 3.0
HKLR	HY/2011/03 HY/2011/03 HY/2011/03	2024-10-11 2024-10-11 2024-10-11	Mid-Ebb Mid-Ebb Mid-Ebb	Sunny Sunny Sunny	ISS ISS IS(Mf)6	06:50:24 06:39:12	7.2 7.2 1.0	Bottom Bottom Surface	3 3	2	27.95 27.95 28.04	7.96 7.97	28.45 28.02	82.8 81.0 87.0	5.8 5.7 6.1	3.4 3.5 3.4	4.4 3.6
	HY/2011/03	2024-10-11	Mid-Ebb	Sunny	IS(Mf)6	06:39:35	1.0	Surface	1	2	27.95	7.97	28.01	86.5	6.1	3.5	4.6

Project HKLR	Works HY/2011/03	Date (yyyy-mm-dd) 2024-10-11	Tide Mid-Ebb	Weather Condition Sunny	Station IS(Mf)6	Time 06:38:58	Depth, m	Level	Level_Code	Replicate 1	Temperature, °C 27.98	р <b>н</b> 7.96	Salinity, ppt 28.02	DO, % 86.8	DO, mg/L 6.1	Turbidity, NTU	SS, mg/L 3.6
HKLR HKLR	HY/2011/03 HY/2011/03	2024-10-11 2024-10-11 2024-10-11	Mid-Ebb Mid-Ebb	Sunny	IS(Mf)6 IS7	06:39:25 06:29:12	2.2	Bottom Surface	3 1	2	27.88 28.07	7.96 7.90	28.03 28.04	85.4 86.9	6.0	3.3 3.2	4.0 3.4
HKLR	HY/2011/03 HY/2011/03	2024-10-11 2024-10-11 2024-10-11	Mid-Ebb Mid-Ebb Mid-Ebb	Sunny	IS7 IS7 IS7	06:29:35 06:28:51 06:29:24	1.0 2.0 2.0	Surface Bottom	3 3	1 2	28.06 27.94 27.99	7.90 7.89 7.89	28.03 28.01 28.02	87.6 87.1 87.4	6.1 6.1 6.1	3.3 3.2 3.2	3.5 3.0 3.6
HKLR HKLR HKLR	HY/2011/03 HY/2011/03 HY/2011/03	2024-10-11 2024-10-11 2024-10-11	Mid-Ebb Mid-Ebb	Sunny Sunny Sunny	IS8(N) IS8(N)	05:58:04 05:58:22	1.0 1.0	Surface Surface	1 1	1 2	27.99 28.05 27.80	7.89 7.98 7.98	28.02 28.02 28.03	86.7 86.9	6.1 6.1	3.4 3.4	3.8 3.6
HKLR HKLR	HY/2011/03 HY/2011/03	2024-10-11 2024-10-11	Mid-Ebb Mid-Ebb	Sunny Sunny	IS8(N) IS8(N)	05:57:47 05:58:11	3.0	Bottom Bottom	3	2	27.97 27.96	7.97 7.98	28.01 28.02	86.3 87.0	6.0	3.4 3.4	3.7 4.2
HKLR HKLR HKLR	HY/2011/03 HY/2011/03 HY/2011/03	2024-10-11 2024-10-11 2024-10-11	Mid-Ebb Mid-Ebb Mid-Ebb	Sunny Sunny Sunny	IS(Mf)9 IS(Mf)9 IS(Mf)9	06:19:17 06:19:37 06:18:48	1.0 1.0 2.6	Surface Surface Bottom	1 1 3	2	28.06 28.08 28.06	7.99 7.99 7.98	28.02 28.02 28.01	87.4 86.8 86.9	6.1 6.1	3.4 3.3 3.5	3.6 4.5 3.5
HKLR HKLR	HY/2011/03 HY/2011/03	2024-10-11 2024-10-11	Mid-Ebb Mid-Ebb	Sunny Fine	IS(Mf)9 IS10(N)	06:19:26 05:55:14	2.6 1.0	Bottom Surface	3	2	28.01 27.99	7.98 8.12	28.01 27.34	86.9 91.5	6.1 6.4	3.5 2.7	3.9 4.6
HKLR HKLR HKLR	HY/2011/03 HY/2011/03 HY/2011/03	2024-10-11 2024-10-11 2024-10-11	Mid-Ebb Mid-Ebb Mid-Ebb	Fine Fine Fine	IS10(N) IS10(N) IS10(N)	05:54:33 05:54:59 05:54:18	1.0 5.4 5.4	Surface Middle Middle	2 2	2 1 2	27.95 27.84 27.84	8.12 8.10 8.10	27.36 27.90 27.88	91.3 89.1 89.4	6.3 6.2 6.2	2.6 3.0 3.0	3.8 4.4 2.9
HKLR HKLR	HY/2011/03 HY/2011/03	2024-10-11 2024-10-11	Mid-Ebb Mid-Ebb	Fine Fine	IS10(N) IS10(N)	05:54:49 05:54:08	9.7 9.7	Bottom Bottom	3	1 2	27.88 27.86	8.10 8.10	27.94 27.97	89.3 89.0	6.2 6.2	3.4 3.3	4.4 2.9
HKLR HKLR HKLR	HY/2011/03 HY/2011/03 HY/2011/03	2024-10-11 2024-10-11 2024-10-11	Mid-Ebb Mid-Ebb Mid-Ebb	Sunny Sunny Sunny	SR3(N) SR3(N) SR3(N)	06:59:37 07:00:00 06:59:10	1.0 1.0 2.0	Surface Surface Bottom	1 1 3	2	28.22 28.21 28.19	7.97 7.97 7.96	28.14 28.12 28.17	85.7 86.2 85.5	6.0 6.0	3.4 3.4 3.4	3.2 3.0 3.1
HKLR HKLR	HY/2011/03 HY/2011/03	2024-10-11 2024-10-11	Mid-Ebb Mid-Ebb	Sunny Sunny	SR3(N) SR4(N3)	06:59:50 06:08:48	2.0 1.0	Bottom Surface	3	2	28.16 27.79	7.97 7.96	28.19 28.01	86.0 87.4	6.0 6.1	3.4 3.2	3.5 3.0
HKLR HKLR HKLR	HY/2011/03 HY/2011/03 HY/2011/03	2024-10-11 2024-10-11 2024-10-11	Mid-Ebb Mid-Ebb Mid-Ebb	Sunny Sunny Sunny	SR4(N3) SR4(N3) SR4(N3)	06:09:12 06:08:33 06:08:58	1.0 2.7 2.7	Surface Bottom Bottom	3 3	1 2	27.78 27.77 27.78	7.96 7.95 7.95	28.02 28.02 28.01	86.8 86.9 87.1	6.1 6.1	3.2 3.2 3.3	2.5 3.4 2.4
HKLR	HY/2011/03 HY/2011/03	2024-10-11 2024-10-11	Mid-Ebb Mid-Ebb	Fine Fine	SR5(N) SR5(N)	06:04:23 06:05:06	1.0	Surface Surface	1 1	1 2	27.97 27.95	8.12 8.12	27.37 27.35	90.1	6.3 6.3	2.5 2.5	4.4 3.3
HKLR HKLR HKLR	HY/2011/03 HY/2011/03 HY/2011/03	2024-10-11 2024-10-11 2024-10-11	Mid-Ebb Mid-Ebb Mid-Ebb	Fine Fine Fine	SR5(N) SR5(N) SR5(N)	06:04:53 06:04:08 06:03:57	4.7 4.7 8.4	Middle Middle Bottom	2 2 3	2	27.87 27.86 27.85	8.10 8.10 8.10	27.83 27.84 27.97	89.0 88.8 89.2	6.2 6.1 6.2	2.9 2.9 3.2	3.6 2.4 2.8
HKLR	HY/2011/03 HY/2011/03	2024-10-11 2024-10-11 2024-10-11	Mid-Ebb Mid-Ebb	Fine Fine	SR5(N) SR10A(N)	06:04:39 04:59:24	8.4 1.0	Bottom Surface	3 1	2	27.87 28.05	8.09 8.12	27.93 27.49	89.3 89.6	6.2	3.3 2.0	3.7 4.0
HKLR HKLR HKLR	HY/2011/03 HY/2011/03 HY/2011/03	2024-10-11 2024-10-11 2024-10-11	Mid-Ebb Mid-Ebb Mid-Ebb	Fine Fine Fine	SR10A(N) SR10A(N) SR10A(N)	04:58:43 04:58:27 04:59:08	1.0 6.7 6.7	Surface Middle Middle	2 2	2 1 2	28.06 27.87 27.87	8.12 8.09 8.09	27.52 27.98 28.00	89.7 88.0 87.8	6.2 6.1 6.0	2.1 2.3 2.3	3.0 1.8 2.7
HKLR	HY/2011/03 HY/2011/03	2024-10-11 2024-10-11 2024-10-11	Mid-Ebb Mid-Ebb	Fine Fine	SR10A(N) SR10A(N)	04:58:16 04:58:58	12.3	Bottom Bottom	3 3	1 2	27.90 27.92	8.09 8.09	28.15 28.17	88.2 88.3	6.1	2.9 2.9	1.6 2.0
HKLR	HY/2011/03 HY/2011/03	2024-10-11 2024-10-11	Mid-Ebb Mid-Ebb	Fine Fine	SR10B(N2) SR10B(N2)	04:48:44	1.0	Surface Surface	1	2	28.05 28.06	8.11 8.10	27.49 27.46	94.6 94.4	6.5 6.5	2.1	2.2
HKLR HKLR HKLR	HY/2011/03 HY/2011/03 HY/2011/03	2024-10-11 2024-10-11 2024-10-11	Mid-Ebb Mid-Ebb Mid-Ebb	Fine Fine Fine	SR10B(N2) SR10B(N2) SR10B(N2)	04:47:50 04:48:32 04:48:19	3.7 3.7 6.4	Middle Middle Bottom	2 2 3	1 2 1	27.94 27.95 27.94	8.08 8.10 8.09	27.93 27.90 28.11	91.5 90.3 89.7	6.3 6.2 6.2	2.4 2.3 2.8	2.9 3.3 2.4
HKLR HKLR	HY/2011/03 HY/2011/03	2024-10-11 2024-10-11	Mid-Ebb Mid-Ebb	Fine Fine	SR10B(N2) CS2(A)	04:47:38 06:58:31	1.0	Surface Surface	3 1	1 2	27.89 27.95	8.08 8.12	28.12 27.36	89.6 91.4	6.2 6.4	2.7 2.7	2.7 3.1
HKLR HKLR HKLR	HY/2011/03 HY/2011/03 HY/2011/03	2024-10-11 2024-10-11 2024-10-11	Mid-Ebb Mid-Ebb Mid-Ebb	Fine Fine Fine	CS2(A) CS2(A) CS2(A)	06:57:54 06:57:41 06:58:17	1.0 3.4 3.4	Surface Middle Middle	2 2	2 1 2	27.94 27.88 27.86	8.13 8.12 8.11	27.38 27.72 27.73	91.7 90.3 90.3	6.4 6.3 6.3	2.7 3.2 3.1	2.3 2.8 3.2
HKLR	HY/2011/03 HY/2011/03	2024-10-11 2024-10-11	Mid-Ebb Mid-Ebb	Fine Fine	CS2(A) CS2(A)	06:57:29 06:58:08	5.7 5.7	Bottom Bottom	3	2	27.85 27.88	8.12 8.11	27.89 27.89	90.3	6.2 6.2	3.5 3.6	2.6
HKLR HKLR HKLR	HY/2011/03 HY/2011/03 HY/2011/03	2024-10-11 2024-10-11 2024-10-11	Mid-Ebb Mid-Ebb Mid-Ebb	Sunny Sunny Sunny	CS(Mf)5 CS(Mf)5 CS(Mf)5	05:22:42 05:23:29 05:22:26	1 1 6	Surface Surface Middle	1 1 2	1 2 1	28.00 28.01 27.92	7.95 7.98 7.93	28.20 28.17 28.45	83.8 85.3 82.7	5.9 6.0 5.8	3.4 3.5 3.4	2.4 2.7 2.2
HKLR HKLR	HY/2011/03 HY/2011/03	2024-10-11 2024-10-11	Mid-Ebb Mid-Ebb	Sunny Sunny	CS(Mf)5 CS(Mf)5	05:23:10 05:21:39	6 11.0	Middle Bottom	3	1	28.00 27.88	7.96 7.92	28.41 28.45	84.4 82.3	5.9 5.8	3.4 3.4	2.4 3.1
HKLR HKLR HKLR	HY/2011/03 HY/2011/03 HY/2011/03	2024-10-11 2024-10-11 2024-10-11	Mid-Ebb Mid-Flood Mid-Flood	Sunny Sunny Sunny	CS(Mf)5 IS5 IS5	05:22:59 18:26:35 18:27:16	11.0 1 1	Surface Surface	3 1 1	1 2	27.90 28.05 28.13	7.95 7.96 7.96	28.55 28.04 28.01	83.7 84.1 82.2	5.9 5.9 5.8	3.5 3.4 3.4	2.7 2.2 2.6
HKLR HKLR	HY/2011/03 HY/2011/03	2024-10-11 2024-10-11	Mid-Flood Mid-Flood	Sunny Sunny	ISS ISS	18:26:25 18:27:02	4.3 4.3	Middle Middle	2 2	1 2	28.20 28.08	7.98 7.95	28.31 28.32	82.2 81.8	5.8 5.7	3.4 3.4	2.4 2.8
HKLR HKLR	HY/2011/03 HY/2011/03 HY/2011/03	2024-10-11 2024-10-11 2024-10-11	Mid-Flood Mid-Flood Mid-Flood	Sunny Sunny Sunny	ISS ISS IS(Mf)6	18:26:17 18:26:49 18:37:11	7.6 7.6 1.0	Bottom Bottom Surface	3 3	2	28.17 28.12 28.08	7.97 7.96 7.97	28.30 28.35 28.10	81.5 81.0 85.6	5.7 5.7 6.0	3.4 3.5 3.4	1.8 2.1 3.2
HKLR HKLR	HY/2011/03 HY/2011/03	2024-10-11 2024-10-11	Mid-Flood Mid-Flood	Sunny Sunny	IS(Mf)6 IS(Mf)6	18:37:28 18:36:58	1.0 2.2	Surface Bottom	1 3	2	28.15 27.97	7.97 7.97	28.08 28.18	85.2 85.2	6.0 6.0	3.5 3.4	3.1 3.7
HKLR HKLR HKLR	HY/2011/03 HY/2011/03 HY/2011/03	2024-10-11 2024-10-11 2024-10-11	Mid-Flood Mid-Flood Mid-Flood	Sunny Sunny Sunny	IS(Mf)6 IS7 IS7	18:37:22 18:47:49 18:48:05	2.2 1.0 1.0	Surface Surface	3 1 1	2 1 2	27.98 28.07 28.07	7.97 7.97 7.97	28.13 28.12 28.13	85.6 85.6 85.1	6.0 6.0	3.4 3.5 3.5	3.2 3.3 3.7
HKLR	HY/2011/03 HY/2011/03	2024-10-11 2024-10-11 2024-10-11	Mid-Flood Mid-Flood	Sunny	IS7 IS7	18:47:34 18:47:57	2 2	Bottom Bottom	3 3	1 2	27.93 27.97	7.96 7.96	28.19 28.15	84.7 84.9	5.9 5.9	3.5 3.4	3.6 4.1
HKLR HKLR HKLR	HY/2011/03 HY/2011/03 HY/2011/03	2024-10-11 2024-10-11 2024-10-11	Mid-Flood Mid-Flood Mid-Flood	Sunny Sunny Sunny	IS8(N) IS8(N) IS8(N)	19:19:45 19:20:11 19:19:27	1 1 2.9	Surface Surface Bottom	1 1 3	1 2 1	28.14 28.12 28.12	7.98 7.98 7.97	28.07 28.06 28.09	85.4 85.8 84.7	6.0 6.0 5.9	3.5 3.3 3.4	2.4 2.1 3.0
HKLR	HY/2011/03 HY/2011/03 HY/2011/03	2024-10-11 2024-10-11 2024-10-11	Mid-Flood Mid-Flood	Sunny Sunny	IS8(N) IS(Mf)9	19:19:57 19:58:10	2.9 2.9	Bottom Surface	3	2	28.12 28.09 28.12	7.98 7.96	28.08 28.13	85.5 85.9	6.0	3.4 3.4 3.4	2.5 3.1
HKLR HKLR HKLR	HY/2011/03 HY/2011/03 HY/2011/03	2024-10-11 2024-10-11 2024-10-11	Mid-Flood Mid-Flood Mid-Flood	Sunny Sunny Sunny	IS(Mf)9 IS(Mf)9 IS(Mf)9	18:58:33 18:57:56 18:58:16	1.0 2.6 2.6	Surface Bottom Bottom	1 3 3	2 1 2	28.11 28.09 28.06	7.96 7.96 7.96	28.14 28.15 28.17	85.1 85.7 85.4	6.0 6.0	3.5 3.4 3.4	2.5 3.2 3.0
HKLR	HY/2011/03 HY/2011/03 HY/2011/03	2024-10-11 2024-10-11 2024-10-11	Mid-Flood Mid-Flood	Fine Fine	IS10(N) IS10(N)	19:43 19:44	1.0	Surface Surface	1 1	1 2	28.08 28.11	8.11 8.11	27.09 27.05	89.8 90.4	6.2	2.8 2.7	3.2 3.7
HKLR HKLR HKLR	HY/2011/03 HY/2011/03	2024-10-11 2024-10-11 2024-10-11	Mid-Flood Mid-Flood Mid-Flood	Fine Fine Fine	IS10(N) IS10(N) IS10(N)	19:43 19:44 19:43	5.3 5.3 9.6	Middle Middle	2 2 3	2	27.90 27.90 27.93	8.09 8.08 8.09	27.87 27.86 27.91	88.9 88.9 89.1	6.1 6.1	3.1 3.1	3.2 2.8 4.8
HKLR	HY/2011/03 HY/2011/03 HY/2011/03	2024-10-11 2024-10-11 2024-10-11	Mid-Flood Mid-Flood	Fine Sunny	IS10(N) IS10(N) SR3(N)	19:44 19:44 18:16:49	9.6 1.0	Bottom Bottom Surface	3 1	1 2 1	27.94 27.92	8.08 7.97	27.91 27.91 28.10	88.8 85.6	6.2 6.1 6.0	3.3 3.4 3.4	4.5 4.6
HKLR HKLR	HY/2011/03 HY/2011/03	2024-10-11 2024-10-11	Mid-Flood Mid-Flood	Sunny	SR3(N) SR3(N)	18:17:11 18:16:36 18:16:56	1.0 2.2	Surface Bottom	3 3	1	28.02 27.94	7.97 7.97	28.13 28.14	86.1 86.3	6.0	3.6 3.5	4.8 4.9
HKLR HKLR	HY/2011/03 HY/2011/03 HY/2011/03	2024-10-11 2024-10-11 2024-10-11	Mid-Flood Mid-Flood Mid-Flood	Sunny Sunny Sunny	SR3(N) SR4(N3) SR4(N3)	19:09:54 19:10:23	2.2 1.0 1.0	Surface Surface	1 1	2 1 2	28.00 28.20 28.17	7.98 7.98 7.99	28.15 28.11 28.11	86.1 85.7 85.0	6.0 6.0 5.9	3.4 3.3 3.4	5.9 4.2 5.3
HKLR HKLR HKLR	HY/2011/03 HY/2011/03	2024-10-11 2024-10-11 2024-10-11	Mid-Flood Mid-Flood Mid-Flood	Sunny Sunny Fine	SR4(N3) SR4(N3) SR5(N)	19:09:36 19:10:04 19:34	2.8 2.8 1.0	Bottom Bottom	3 3	2	27.97 28.24 28.09	7.97 7.98 8.11	28.11 28.17 27.09	84.8 84.9 91.3	5.9 5.9 6.3	3.3 3.3 2.5	2.8 3.5 2.5
HKLR HKLR	HY/2011/03 HY/2011/03 HY/2011/03	2024-10-11 2024-10-11 2024-10-11	Mid-Flood Mid-Flood Mid-Flood	Fine Fine Fine	SR5(N) SR5(N)	19:34 19:34	1.0 1.0 4.7	Surface Surface Middle	1 1 2	1 2 1	28.09 28.07 27.92	8.11 8.11 8.08	27.09 27.07 27.78	91.3 90.7 89.3	6.3 6.2	2.5 2.5 2.9	2.5 3.6 2.7
HKLR HKLR	HY/2011/03 HY/2011/03	2024-10-11 2024-10-11	Mid-Flood Mid-Flood	Fine Fine	SR5(N) SR5(N)	19:33 19:34	4.7 8.3	Middle Bottom	2	2	27.92 27.93	8.10 8.08	27.73 27.92	89.4 89.6	6.2 6.2	2.9 3.5	3.0 3.2
HKLR HKLR HKLR	HY/2011/03 HY/2011/03 HY/2011/03	2024-10-11 2024-10-11 2024-10-11	Mid-Flood Mid-Flood Mid-Flood	Fine Fine Fine	SR5(N) SR10A(N) SR10A(N)	19:33 20:38 20:38	8.3 1.0 1.0	Surface Surface	3 1 1	2 1 2	27.91 28.01 28.04	8.09 8.12 8.12	27.93 27.87 27.85	89.7 91.9 91.6	6.2 6.3	3.4 2.3 2.3	2.7 4.6 3.4
HKLR HKLR	HY/2011/03 HY/2011/03	2024-10-11 2024-10-11	Mid-Flood Mid-Flood	Fine Fine	SR10A(N) SR10A(N)	20:38 20:37	6.6 6.6	Middle Middle	2 2	1 2	27.86 27.84	8.11 8.11	28.45 28.52	88.4 89.4	6.1 6.2	2.7	1.8
HKLR HKLR HKLR	HY/2011/03 HY/2011/03 HY/2011/03	2024-10-11 2024-10-11 2024-10-11	Mid-Flood Mid-Flood Mid-Flood	Fine Fine Fine	SR10A(N) SR10A(N) SR10B(N2)	20:37 20:38 20:48	12.2 12.2 1.0	Bottom Bottom Surface	3 3 1	1 2 1	27.85 27.88 28.04	8.12 8.11 8.11	28.56 28.47 27.92	89.0 88.9 89.7	6.1 6.2	2.9 2.8 2.3	2.4 4.0 2.2
HKLR HKLR	HY/2011/03 HY/2011/03	2024-10-11 2024-10-11	Mid-Flood Mid-Flood	Fine Fine	SR10B(N2) SR10B(N2)	20:49 20:48	1.0 3.7	Surface Middle	2	2	28.03 27.93	8.11 8.11	27.94 28.25	89.8 88.7	6.2 6.1	2.2	2.6 2.9
HKLR HKLR HKLR	HY/2011/03 HY/2011/03 HY/2011/03	2024-10-11 2024-10-11 2024-10-11	Mid-Flood Mid-Flood Mid-Flood	Fine Fine Fine	SR10B(N2) SR10B(N2) SR10B(N2)	20:48 20:48 20:48	3.7 6.3 6.3	Middle Bottom Bottom	3 3	2 1 2	27.93 27.92 27.94	8.10 8.10 8.10	28.22 28.40 28.34	88.7 88.7 88.8	6.1 6.1 6.1	2.5 2.8 2.8	2.8 3.1 2.6
HKLR HKLR	HY/2011/03 HY/2011/03	2024-10-11 2024-10-11	Mid-Flood Mid-Flood	Fine Fine	CS2(A) CS2(A)	18:39 18:39	1.0 1.0	Surface Surface	1 1	1 2	28.04 28.02	8.12 8.12	27.10 27.14	94.1 94.8	6.5 6.6	2.5 2.6	3.2 2.8
HKLR HKLR HKLR	HY/2011/03 HY/2011/03 HY/2011/03	2024-10-11 2024-10-11 2024-10-11	Mid-Flood Mid-Flood Mid-Flood	Fine Fine Fine	CS2(A) CS2(A) CS2(A)	18:38 18:39 18:38	3.4 3.4 5.7	Middle Middle Bottom	2 2 3	1 2 1	27.90 27.92 27.90	8.11 8.10 8.11	27.73 27.74 27.93	92.5 91.7 91.9	6.4 6.4 6.4	3.0 3.0 3.5	3.1 2.6 2.9
HKLR HKLR	HY/2011/03 HY/2011/03	2024-10-11 2024-10-11	Mid-Flood Mid-Flood	Fine Sunny	CS2(A) CS(Mf)5	18:39 19:55:06	5.7 1.0	Bottom Surface	3 1	2	27.93 28.09	8.10 7.98	27.87 28.10	91.8 82.7	6.3 5.8	3.4 3.4	3.0 4.1
HKLR HKLR HKLR	HY/2011/03 HY/2011/03 HY/2011/03	2024-10-11 2024-10-11 2024-10-11	Mid-Flood Mid-Flood	Sunny Sunny Sunny	CS(Mf)5 CS(Mf)5	19:55:47 19:54:49 19:55:33	1.0 5.9	Surface Middle	1 2 2	2 1 2	28.16 27.87	7.97 7.97	28.04 28.32 28.31	81.4 82.0 80.4	5.7 5.7	3.4 3.5	3.0 2.4 5.3
HKLR HKLR	HY/2011/03 HY/2011/03 HY/2011/03	2024-10-11 2024-10-11 2024-10-11	Mid-Flood Mid-Flood Mid-Flood	Sunny Sunny Sunny	CS(Mf)5 CS(Mf)5 CS(Mf)5	19:54:32 19:55:18	5.9 10.8 10.8	Middle Bottom Bottom	3	1 2	27.88 27.89 27.91	7.97 7.97 7.97	28.31 28.34 28.32	80.4 80.9 80.1	5.6 5.7 5.6	3.5 3.5 3.5	5.3 4.7 5.3
HKLR HKLR	HY/2011/03 HY/2011/03	2024-10-14 2024-10-14	Mid-Ebb Mid-Ebb	Sunny Sunny	ISS ISS	10:30:40 10:31:25 10:30:20	1.0	Surface Surface	1 1 2	1 2 1	29.49 29.41	7.99 7.98	28.20 28.23	86.1 85.9	6.0 6.0	3.3 3.1	3.1 3.3
HKLR HKLR HKLR	HY/2011/03 HY/2011/03 HY/2011/03	2024-10-14 2024-10-14 2024-10-14	Mid-Ebb Mid-Ebb Mid-Ebb	Sunny Sunny Sunny	ISS ISS	10:30:20 10:31:04 10:30:02	4.3 4.3 7.6	Middle Middle Bottom	2 2 3	1 2 1	29.21 29.21 29.22	7.98 7.98 7.98	28.51 28.50 28.54	86.1 84.9 82.7	6.0 6.0 5.8	3.3 3.2 3.3	3.8 3.0 3.5
HKLR HKLR	HY/2011/03 HY/2011/03	2024-10-14 2024-10-14	Mid-Ebb Mid-Ebb	Sunny Sunny	IS5 IS(Mf)6	10:30:52	7.6 1.0	Bottom Surface	3 1	1	29.23 29.39	7.98 8.01	28.49 28.21	84.5 88.4	5.9 6.2	3.2 3.1	3.1 4.0
HKLR HKLR HKLR	HY/2011/03 HY/2011/03 HY/2011/03	2024-10-14 2024-10-14 2024-10-14	Mid-Ebb Mid-Ebb Mid-Ebb	Sunny Sunny Sunny	IS(Mf)6 IS(Mf)6 IS(Mf)6	10:20:07 10:19:31 10:19:57	1.0 2.0 2.0	Surface Bottom Bottom	3 3	2 1 2	29.14 29.31 29.30	8.01 8.00 8.01	28.21 28.20 28.20	88.6 88.0 88.7	6.2 6.2	3.2 3.1 3.2	3.4 3.3 2.7
· men	,		200				0					3.01				,	

Project HKLR	Works HY/2011/03	Date (yyyy-mm-dd) 2024-10-14	Tide Mid-Ebb	Weather Condition Sunny	Station IS7	Time 10:09:44	Depth, m 1.0	Level Surface	Level_Code	Replicate 1	Temperature, °C 29.31	<b>pH</b> 7.99	Salinity, ppt 28.21	DO, % DO, mg/L 88.7 6.2	Turbidity, NTU 3.3	SS, mg/L 3.5
HKLR HKLR HKLR	HY/2011/03 HY/2011/03 HY/2011/03	2024-10-14 2024-10-14 2024-10-14	Mid-Ebb Mid-Ebb Mid-Ebb	Sunny Sunny Sunny	IS7 IS7 IS7	10:10:11 10:09:20 10:09:54	1.0 2.0 2.0	Surface Bottom Bottom	3 3	2 1 2	29.22 29.25 29.15	7.99 7.98 7.98	28.22 28.20 28.21	88.2 6.2 88.5 6.2 87.1 6.1	3.1 3.3 3.2	3.6 3.8 2.8
HKLR	HY/2011/03 HY/2011/03	2024-10-14 2024-10-14	Mid-Ebb Mid-Ebb	Sunny	IS8(N) IS8(N)	09:35:38 09:36:04	1.0	Surface Surface	1 1	1 2	29.13 29.12	7.99 7.99	28.20 28.21	89.1 6.2 88.5 6.2	3.3 3.2	2.8
HKLR HKLR HKLR	HY/2011/03 HY/2011/03	2024-10-14 2024-10-14 2024-10-14	Mid-Ebb Mid-Ebb Mid-Ebb	Sunny	IS8(N) IS8(N) IS(Mf)9	09:35:22 09:35:48 10:01:55	2.8 2.8 1.0	Bottom Bottom	3 3	1 2 1	29.11 29.12 29.34	7.98 7.98 7.94	28.21 28.20 28.21	88.6 6.2 88.6 6.2 89.1 6.2	3.3 3.2 3.1	3.8 2.8 3.6
HKLR HKLR	HY/2011/03 HY/2011/03 HY/2011/03	2024-10-14 2024-10-14 2024-10-14	Mid-Ebb Mid-Ebb	Sunny Sunny Sunny	IS(Mf)9 IS(Mf)9	10:01:55 10:02:18 10:01:31	1.0 1.0 2.6	Surface Surface Bottom	1 1 3	2	29.34 29.33 29.21	7.94 7.94 7.93	28.20 28.21	89.1 6.2 88.5 6.2 88.6 6.2	3.1 3.2 3.1	3.5 3.3 3.2
HKLR HKLR	HY/2011/03 HY/2011/03	2024-10-14 2024-10-14	Mid-Ebb Mid-Ebb	Sunny Fine	IS(Mf)9 IS10(N)	10:02:05 10:18:37	2.6 1.0	Bottom Surface	3	2	29.26 27.88	7.93 8.09	28.22 27.84	88.8 6.2 94.0 6.7	3.2 2.7	2.7 3.6
HKLR HKLR HKLR	HY/2011/03 HY/2011/03 HY/2011/03	2024-10-14 2024-10-14 2024-10-14	Mid-Ebb Mid-Ebb Mid-Ebb	Fine Fine Fine	IS10(N) IS10(N) IS10(N)	10:19:17 10:19:03 10:18:22	1.0 5.4 5.4	Surface Middle Middle	2 2	2 1 2	27.92 27.86 27.85	8.09 8.08 8.07	27.84 28.35 28.33	94.8 6.8 91.8 6.6 91.4 6.5	2.7 3.0 3.0	4.8 3.3 3.4
HKLR	HY/2011/03 HY/2011/03 HY/2011/03	2024-10-14 2024-10-14 2024-10-14	Mid-Ebb Mid-Ebb	Fine Fine	IS10(N) IS10(N)	10:18:52 10:18:52	9.8 9.8	Bottom Bottom	3 3	1 2	27.88 27.87	8.08 8.07	28.37 28.39	91.1 6.5 91.0 6.5	3.3 3.2	2.1 2.6
HKLR HKLR	HY/2011/03 HY/2011/03	2024-10-14 2024-10-14	Mid-Ebb Mid-Ebb	Sunny Sunny	SR3(N) SR3(N)	10:45:02 10:45:34	1.0 1.0	Surface Surface	1 1	2	29.01 29.11	7.99 7.99	28.33 28.31	87.3 6.1 87.8 6.1	3.1 3.2	3.6 3.4
HKLR HKLR HKLR	HY/2011/03 HY/2011/03 HY/2011/03	2024-10-14 2024-10-14 2024-10-14	Mid-Ebb Mid-Ebb Mid-Ebb	Sunny Sunny Sunny	SR3(N) SR3(N) SR4(N3)	10:44:31 10:45:15 09:45:37	2.1 2.1 1.0	Bottom Bottom Surface	3 3 1	1 2 1	29.03 29.09 29.33	7.99 8.00 8.00	28.36 28.38 28.23	88.0 6.2 87.8 6.1 88.6 6.2	3.1 3.2 3.1	3.4 3.4 3.1
HKLR	HY/2011/03 HY/2011/03	2024-10-14 2024-10-14	Mid-Ebb Mid-Ebb	Sunny	SR4(N3) SR4(N3)	09:46:04 09:45:22	1.0	Surface Bottom	1 3	2	29.35 29.33	8.00 7.99	28.22 28.20	89.3 6.3 88.8 6.2	3.1 3.1	4.4
HKLR	HY/2011/03 HY/2011/03	2024-10-14 2024-10-14	Mid-Ebb Mid-Ebb	Fine Fine	SR4(N3) SR5(N)	09:45:47 10:29:09	1.0	Bottom Surface	3	2 1 2	29.28 27.95	7.99 8.09	28.21 27.95	89.1 6.2 91.3 6.5	3.1 2.7	3.3
HKLR HKLR HKLR	HY/2011/03 HY/2011/03 HY/2011/03	2024-10-14 2024-10-14 2024-10-14	Mid-Ebb Mid-Ebb Mid-Ebb	Fine Fine Fine	SR5(N) SR5(N) SR5(N)	10:28:24 10:28:55 10:28:10	1.0 4.6 4.6	Surface Middle Middle	1 2 2	1 2	27.96 27.89 27.88	8.09 8.07 8.07	27.95 28.32 28.33	91.5 6.5 90.4 6.4 90.5 6.5	2.7 3.1 3.1	3.1 3.4 2.2
HKLR HKLR	HY/2011/03 HY/2011/03	2024-10-14 2024-10-14	Mid-Ebb Mid-Ebb	Fine Fine	SR5(N) SR5(N)	10:28:41 10:27:58	8.1 8.1	Bottom Bottom	3	1 2	27.89 27.88	8.07 8.07	28.41 28.42	90.6 6.4 90.8 6.5	3.5 3.4	3.2 2.8
HKLR HKLR HKLR	HY/2011/03 HY/2011/03 HY/2011/03	2024-10-14 2024-10-14 2024-10-14	Mid-Ebb Mid-Ebb Mid-Ebb	Fine Fine Fine	SR10A(N) SR10A(N) SR10A(N)	09:17:36 09:16:53 09:16:39	1.0 1.0 6.6	Surface Surface Middle	1 1 2	1 2 1	28.07 28.08 27.94	8.08 8.08 8.06	28.18 28.18 28.58	90.7 6.4 91.9 6.5 90.3 6.4	2.2 2.3 2.5	3.3 3.0 2.6
HKLR	HY/2011/03 HY/2011/03	2024-10-14 2024-10-14 2024-10-14	Mid-Ebb Mid-Ebb	Fine Fine	SR10A(N) SR10A(N)	09:17:19 09:17:09	6.6 12.1	Middle Bottom	2 3	2	27.94 27.97	8.07 8.07	28.60 28.68	89.3 6.3 89.7 6.4	2.4 3.0	3.6 3.0
HKLR HKLR	HY/2011/03 HY/2011/03	2024-10-14 2024-10-14	Mid-Ebb Mid-Ebb	Fine Fine	SR10A(N) SR10B(N2)	09:16:28 09:05:41	12.1 1.0	Bottom Surface	3 1	2	27.96 28.06	8.07 8.08	28.67 28.17	90.3 6.4 95.1 6.7	3.0 2.3	3.6 2.2
HKLR HKLR HKLR	HY/2011/03 HY/2011/03 HY/2011/03	2024-10-14 2024-10-14 2024-10-14	Mid-Ebb Mid-Ebb Mid-Ebb	Fine Fine Fine	SR10B(N2) SR10B(N2) SR10B(N2)	09:05:02 09:04:48 09:05:28	1.0 3.6 3.6	Surface Middle Middle	2 2	2 1 2	28.07 27.97 27.98	8.07 8.06 8.07	28.16 28.51 28.48	95.9 6.8 93.0 6.6 91.3 6.5	2.4 2.6 2.5	2.9 3.1 2.4
HKLR HKLR	HY/2011/03 HY/2011/03	2024-10-14 2024-10-14	Mid-Ebb Mid-Ebb	Fine Fine	SR10B(N2) SR10B(N2)	09:05:16 09:04:36	6.2 6.2	Bottom Bottom	3 3	1 2	27.97 27.94	8.06 8.06	28.64 28.65	90.6 6.4 90.9 6.5	2.9 2.8	2.3 2.6
HKLR HKLR HKLR	HY/2011/03 HY/2011/03	2024-10-14 2024-10-14	Mid-Ebb Mid-Ebb	Fine Fine	CS2(A) CS2(A)	11:20:54 11:20:18 11:20:06	1.0 1.0	Surface Surface	1 1 2	2	27.85 27.83	8.10 8.10	27.97 28.00	93.7 6.7 94.6 6.8 93.2 6.7	2.7 2.6	3.8 3.0
HKLR HKLR	HY/2011/03 HY/2011/03 HY/2011/03	2024-10-14 2024-10-14 2024-10-14	Mid-Ebb Mid-Ebb Mid-Ebb	Fine Fine Fine	CS2(A) CS2(A) CS2(A)	11:20:41 11:19:54	3.3 3.3 5.6	Middle Middle Bottom	2 2 3	2	27.80 27.78 27.80	8.10 8.09 8.10	28.29 28.29 28.42	93.2 6.7 92.7 6.6 92.7 6.6	3.1 3.0 3.4	2.9 3.6 5.4
HKLR HKLR	HY/2011/03 HY/2011/03	2024-10-14 2024-10-14	Mid-Ebb Mid-Ebb	Fine Fine	CS2(A) CS(Mf)5	11:20:32 08:54:22	5.6 1	Bottom Surface	3	2 1	27.81 29.35	8.09 7.98	28.42 28.36	92.4 6.6 87.0 6.1	3.5 3.2	4.8 3.5
HKLR HKLR	HY/2011/03 HY/2011/03 HY/2011/03	2024-10-14 2024-10-14 2024-10-14	Mid-Ebb Mid-Ebb Mid-Ebb	Fine Fine Fine	CS(Mf)5 CS(Mf)5 CS(Mf)5	08:55:14 08:54:06 08:54:51	5.9 5.9	Surface Middle Middle	2 2	1 2	29.34 29.34 29.26	7.96 7.99	28.39 28.60 28.64	85.5 6.0 86.1 6.0 84.4 5.9	3.2 3.2 3.2	4.1 3.1 4.1
HKLR	HY/2011/03 HY/2011/03	2024-10-14 2024-10-14	Mid-Ebb Mid-Ebb	Sunny	CS(Mf)5 CS(Mf)5	08:53:42 08:54:39	10.8	Bottom Bottom	3 3	1 2	29.24 29.22	7.95 7.98	28.74 28.64	85.4 6.0 84.0 5.9	3.2 3.1	3.0
HKLR	HY/2011/03 HY/2011/03	2024-10-14 2024-10-14	Mid-Flood Mid-Flood	Sunny	ISS ISS	16:18:00 16:18:45	1 1 4.2	Surface Surface	1	2	29.22 29.14	7.98 7.98	28.31 28.31 28.53	83.9 5.9 85.8 6.0 83.5 5.9	3.1 3.1	3.0 3.4 2.3
HKLR HKLR HKLR	HY/2011/03 HY/2011/03 HY/2011/03	2024-10-14 2024-10-14 2024-10-14	Mid-Flood Mid-Flood	Sunny Sunny Sunny	ISS ISS	16:17:50 16:18:25 16:17:33	4.2 4.2 7.4	Middle Middle Bottom	2 2 3	1 2 1	29.17 29.29 29.21	7.97 7.99	28.65 28.64	83.5 5.9 83.9 5.9 82.7 5.8	3.1 3.2 3.2	3.4 3.6
HKLR HKLR	HY/2011/03 HY/2011/03	2024-10-14 2024-10-14	Mid-Flood Mid-Flood	Sunny Fine	IS5 IS(Mf)6	16:18:14 16:27:36	7.4 1.0	Bottom Surface	3	2	29.26 29.22	7.98 7.99	28.21 28.31	83.2 5.9 87.3 6.1	3.2 3.1	3.3 2.9
HKLR HKLR HKLR	HY/2011/03 HY/2011/03 HY/2011/03	2024-10-14 2024-10-14 2024-10-14	Mid-Flood Mid-Flood Mid-Flood	Fine Fine Fine	IS(Mf)6 IS(Mf)6 IS(Mf)6	16:27:59 16:27:19 16:27:48	1.0 2.1 2.1	Surface Bottom Bottom	3 3	2 1 2	29.22 29.08 29.12	7.99 7.98 7.98	28.32 28.38 28.34	86.8 6.1 86.4 6.1 86.6 6.1	3.1 3.1 3.1	3.9 3.2 3.1
HKLR	HY/2011/03 HY/2011/03	2024-10-14 2024-10-14	Mid-Flood Mid-Flood	Fine Fine	IS7	16:36:45 16:37:00	1.0	Surface Surface	1 1	1 2	29.27 29.26	7.98 7.98	28.32 28.33	87.4 6.1 86.7 6.1	3.3 3.2	2.7
HKLR HKLR HKLR	HY/2011/03 HY/2011/03	2024-10-14 2024-10-14	Mid-Flood Mid-Flood Mid-Flood	Fine Fine Fine	IS7 IS7	16:36:29 16:36:53 17:09:42	2 2 1	Bottom Bottom	3 3 1	1 2 1	29.24 29.21 29.17	7.98 7.98 7.99	28.34 28.36 28.29	86.5 6.1 86.6 6.1	3.3 3.2 3.2	2.8 3.4 3.0
HKLR	HY/2011/03 HY/2011/03 HY/2011/03	2024-10-14 2024-10-14 2024-10-14	Mid-Flood Mid-Flood	Fine Fine	IS8(N) IS8(N) IS8(N)	17:10:06 17:09:25	1 2.8	Surface Surface Bottom	1 1 3	2	29.17 29.24 29.06	7.99 7.99	28.27 28.37	87.6 6.1 86.8 6.1 87.4 6.1	3.2 3.3	3.5 2.5
HKLR HKLR	HY/2011/03 HY/2011/03	2024-10-14 2024-10-14	Mid-Flood Mid-Flood	Fine Fine	IS8(N) IS(Mf)9	17:09:54 16:46:25	2.8 1.0	Bottom Surface	3 1	2	29.07 29.35	7.99 8.00	28.32 28.30	87.1 6.1 87.1 6.1	3.2 3.2	3.2 3.2
HKLR HKLR HKLR	HY/2011/03 HY/2011/03 HY/2011/03	2024-10-14 2024-10-14 2024-10-14	Mid-Flood Mid-Flood Mid-Flood	Fine Fine Fine	IS(Mf)9 IS(Mf)9 IS(Mf)9	16:47:03 16:46:15 16:46:33	1.0 2.5 2.5	Surface Bottom Bottom	3 3	2 1 2	29.32 29.12 29.39	8.01 7.99 8.00	28.30 28.30 28.36	87.5 6.1 86.4 6.1 87.2 6.1	3.1 3.2 3.2	2.9 3.4 3.5
HKLR HKLR	HY/2011/03 HY/2011/03	2024-10-14 2024-10-14	Mid-Flood Mid-Flood	Fine Fine	IS10(N) IS10(N)	17:19:13 17:19:54	1.0 1.0	Surface Surface	1	1 2	28.09 28.12	8.08 8.08	27.59 27.56	91.4 6.5 91.9 6.6	2.8	2.9 3.8
HKLR HKLR HKLR	HY/2011/03 HY/2011/03 HY/2011/03	2024-10-14 2024-10-14 2024-10-14	Mid-Flood Mid-Flood Mid-Flood	Fine Fine Fine	IS10(N) IS10(N) IS10(N)	17:19:39 17:19:01 17:18:51	5.4 5.4 9.8	Middle Middle Bottom	2 2	2	27.94 27.95 27.96	8.06 8.07 8.07	28.30 28.30 28.37	90.6 6.4 90.7 6.5 90.8 6.5	3.0 3.0 3.2	3.4 3.0 2.6
HKLR	HY/2011/03 HY/2011/03	2024-10-14 2024-10-14 2024-10-14	Mid-Flood Mid-Flood	Fine Fine	IS10(N) SR3(N)	17:19:30 16:04:05	9.8	Bottom Surface	3	2	27.98 29.31	8.06 7.99	28.35 28.29	90.5 6.4 87.4 6.1	3.2 3.2 3.2	3.0 3.5
HKLR	HY/2011/03 HY/2011/03	2024-10-14 2024-10-14	Mid-Flood Mid-Flood	Fine Fine	SR3(N) SR3(N)	16:04:28 16:03:49	1.0 2.2	Surface Bottom	3	1	29.30 29.28	7.99 7.98	28.32 28.33	87.9 6.2 87.2 6.1	3.2 3.3	3.4 3.7
HKLR HKLR HKLR	HY/2011/03 HY/2011/03 HY/2011/03	2024-10-14 2024-10-14 2024-10-14	Mid-Flood Mid-Flood Mid-Flood	Fine Fine Fine	SR3(N) SR4(N3) SR4(N3)	16:04:12 17:00:13 17:00:44	2.2 1.0 1.0	Surface Surface	3 1 1	2 1 2	29.25 29.29 29.27	7.99 8.00 8.00	28.34 28.26 28.25	87.7 6.1 87.3 6.1 86.9 6.1	3.2 3.2 3.2	3.6 4.2 5.2
HKLR HKLR	HY/2011/03 HY/2011/03	2024-10-14 2024-10-14	Mid-Flood Mid-Flood	Fine Fine	SR4(N3) SR4(N3)	16:59:52 17:00:23	2.8 2.8	Bottom Bottom	3	1 2	29.27 29.24	7.99 8.00	28.28 28.27	86.9 6.1 87.3 6.1	3.2 3.2	3.3 3.0
HKLR HKLR HKLR	HY/2011/03 HY/2011/03 HY/2011/03	2024-10-14 2024-10-14 2024-10-14	Mid-Flood Mid-Flood Mid-Flood	Fine Fine Fine	SR5(N) SR5(N) SR5(N)	17:09:29 17:08:50 17:09:16	1.0 1.0 4.6	Surface Surface Middle	1 1 2	1 2 1	28.10 28.07 27.96	8.09 8.08 8.07	27.58 27.61 28.22	93.2 6.7 92.4 6.6 91.6 6.5	2.7 2.7 3.0	5.4 4.6 3.4
HKLR HKLR	HY/2011/03 HY/2011/03	2024-10-14 2024-10-14	Mid-Flood Mid-Flood	Fine Fine	SR5(N) SR5(N)	17:08:39 17:09:05	4.6 8.2	Middle Bottom	2 3	2	27.95 27.96	8.08 8.06	28.20 28.38	91.2 6.5 91.4 6.5	3.0 3.5	3.2 2.6
HKLR HKLR HKLR	HY/2011/03 HY/2011/03	2024-10-14 2024-10-14	Mid-Flood Mid-Flood	Fine Fine	SR5(N) SR10A(N)	17:08:28 18:10:25	8.2 1.0	Bottom Surface Surface	3 1	2 1 2	27.94 28.04	8.07 8.10	28.38 28.60	91.2 6.5 93.0 6.6	3.4 2.8	3.4 2.8
HKLR HKLR	HY/2011/03 HY/2011/03 HY/2011/03	2024-10-14 2024-10-14 2024-10-14	Mid-Flood Mid-Flood	Fine Fine Fine	SR10A(N) SR10A(N) SR10A(N)	18:09:31 18:09:57 18:09:14	1.0 6.5 6.5	Middle Middle	1 2 2	1 2	28.06 27.92 27.91	8.10 8.09 8.09	28.58 29.01 29.06	93.4 6.6 90.0 6.4 91.4 6.5	2.8 3.2 3.2	2.6 3.0 4.0
HKLR HKLR	HY/2011/03 HY/2011/03	2024-10-14 2024-10-14	Mid-Flood Mid-Flood	Fine Fine	SR10A(N) SR10A(N)	18:09:01 18:09:46	12.0 12.0	Bottom Bottom	3	1 2	27.92 27.94	8.10 8.09	29.09 29.01	91.0 6.4 89.9 6.4	3.3 3.3	3.9 3.6
HKLR HKLR HKLR	HY/2011/03 HY/2011/03 HY/2011/03	2024-10-14 2024-10-14 2024-10-14	Mid-Flood Mid-Flood Mid-Flood	Fine Fine Fine	SR10B(N2) SR10B(N2) SR10B(N2)	18:18:51 18:19:26 18:18:40	1.0 1.0 3.7	Surface Surface Middle	1 1 2	1 2 1	28.06 28.05 27.97	8.09 8.09 8.09	28.64 28.68 28.87	90.7 6.4 90.5 6.4 89.8 6.4	2.6 2.5 2.8	3.4 3.0 3.6
HKLR HKLR	HY/2011/03 HY/2011/03	2024-10-14 2024-10-14	Mid-Flood Mid-Flood	Fine Fine	SR10B(N2) SR10B(N2)	18:19:13 18:18:29	3.7 6.3	Middle Bottom	3	2	27.97 27.97	8.08 8.09	28.85 28.98	89.7 6.4 89.9 6.4	2.8 3.1	4.6 3.2
HKLR HKLR HKLR	HY/2011/03 HY/2011/03 HY/2011/03	2024-10-14 2024-10-14 2024-10-14	Mid-Flood Mid-Flood Mid-Flood	Fine Fine Fine	SR10B(N2) CS2(A) CS2(A)	18:19:02 16:15:27 16:14:55	6.3 1.0 1.0	Surface Surface	3 1	2 1 2	27.98 27.86 27.87	8.08 8.09 8.09	28.92 27.69 27.74	89.9 6.4 96.2 6.9 97.3 7.0	3.0 2.4 2.5	4.5 4.8 5.5
HKLR HKLR	HY/2011/03 HY/2011/03	2024-10-14 2024-10-14 2024-10-14	Mid-Flood Mid-Flood	Fine Fine	CS2(A) CS2(A)	16:14:35 16:15:17 16:14:45	3.4	Middle Middle	2 2	1 2	27.80 27.79	8.08 8.08	28.27 28.26	93.9 6.7 94.8 6.8	3.0 3.0	3.2 4.0
HKLR HKLR	HY/2011/03 HY/2011/03	2024-10-14 2024-10-14	Mid-Flood Mid-Flood	Fine Fine	CS2(A) CS2(A)	16:14:32 16:15:07	5.8 5.8	Bottom Bottom	3 3	2	27.79 27.81	8.08 8.07	28.46 28.43	94.0 6.7 93.8 6.7	3.4 3.4	3.6 3.5
HKLR HKLR HKLR	HY/2011/03 HY/2011/03 HY/2011/03	2024-10-14 2024-10-14 2024-10-14	Mid-Flood Mid-Flood Mid-Flood	Sunny Sunny Sunny	CS(Mf)5 CS(Mf)5 CS(Mf)5	17:52:00 17:52:42 17:51:43	1.0 1.0 5.8	Surface Surface Middle	1 1 2	1 2 1	29.31 29.24 29.03	7.99 8.00 7.99	28.23 28.29 28.50	83.1 5.8 84.4 5.9 82.1 5.8	3.2 3.1 3.1	3.5 3.6 3.0
HKLR HKLR	HY/2011/03 HY/2011/03	2024-10-14 2024-10-14	Mid-Flood Mid-Flood	Sunny Sunny	CS(Mf)5 CS(Mf)5	17:52:28 17:51:24	5.8 10.6	Middle Bottom	2 3	2	29.02 29.06	7.99 7.99	28.51 28.51	83.7 5.9 81.8 5.8	3.1 3.1	4.1 3.9
HKLR HKLR HKLR	HY/2011/03 HY/2011/03 HY/2011/03	2024-10-14 2024-10-16 2024-10-16	Mid-Flood Mid-Ebb Mid-Ebb	Sunny Fine Fine	CS(Mf)5 IS5 IS5	17:52:10 10:48:26 10:49:02	10.6 1.0 1.0	Surface Surface	3 1 1	2 1 2	29.04 27.85 27.87	7.99 8.08 8.09	28.53 27.46 27.41	82.6 5.8 90.4 6.5 90.4 6.5	3.2 3.0 2.9	3.2 4.4 4.2
HKLR HKLR	HY/2011/03 HY/2011/03 HY/2011/03	2024-10-16 2024-10-16	Mid-Ebb Mid-Ebb	Fine Fine	ISS ISS	10:48:16 10:48:49	4.3 4.3	Middle Middle	2 2	1 2	27.76 27.76	8.07 8.07	27.65 27.61	89.5 6.4 89.4 6.4	3.4 3.3	3.6 4.8
HKLR HKLR	HY/2011/03 HY/2011/03	2024-10-16 2024-10-16	Mid-Ebb Mid-Ebb	Fine Fine	ISS ISS	10:48:07	7.6 7.6	Bottom	3	1 2	27.74 27.76	8.07 8.06	27.75 27.74	89.2 6.4 89.2 6.4	3.4 3.5	6.2 4.8
HKLR HKLR HKLR	HY/2011/03 HY/2011/03 HY/2011/03	2024-10-16 2024-10-16 2024-10-16	Mid-Ebb Mid-Ebb Mid-Ebb	Fine Fine Fine	IS(Mf)6 IS(Mf)6 IS(Mf)6	10:57:48 10:58:05 10:57:36	1.0 1.0 2.2	Surface Surface Bottom	1 1 3	1 2 1	27.87 27.85 27.82	8.10 8.09 8.11	27.29 27.40 27.45	93.2 6.7 94.3 6.8 91.9 6.6	3.2 3.1 3.5	4.4 4.6 4.3
HKLR HKLR	HY/2011/03 HY/2011/03	2024-10-16 2024-10-16	Mid-Ebb Mid-Ebb	Fine Fine	IS(Mf)6 IS7	10:57:55 11:07:11	2.2 1.0	Bottom Surface	3	2	27.84 27.87	8.10 8.10	27.47 27.37	92.8 6.6 94.9 6.8	3.5 2.8	4.6 3.9
HKLR	HY/2011/03	2024-10-16	Mid-Ebb	Fine	IS7	11:06:53	1.0	Surface	1	2	27.86	8.10	27.40	93.7 6.7	2.9	4.0

Project	Works	Date (yyyy-mm-dd) 2024-10-16	Tide Mid-Ebb	Weather Condition	Station	Time 11:06:41	Depth, m	Level	Level_Code Replicate	Temperature, °C	pН	Salinity, ppt	DO, % DO, mg/L	Turbidity, NTU	SS, mg/L
HKLR HKLR HKLR	HY/2011/03 HY/2011/03 HY/2011/03	2024-10-16 2024-10-16 2024-10-16	Mid-Ebb Mid-Ebb	Fine Fine Fine	IS7 IS7 IS8(N)	11:05:41 11:07:01 11:40:38	2.3 2.3 1.0	Bottom Bottom Surface	3 1 3 2 1 1	27.83 27.84 27.85	8.11 8.10 8.10	27.43 27.44 27.42	92.7 6.6 93.3 6.7 90.9 6.6	3.0 3.0 2.8	4.4 3.8 4.3
HKLR HKLR	HY/2011/03 HY/2011/03	2024-10-16 2024-10-16	Mid-Ebb Mid-Ebb	Fine Fine	IS8(N) IS8(N)	11:40:56 11:40:47	1.0 2.9	Surface Bottom	1 2 3 1	27.86 27.82	8.10 8.09	27.42 27.52	91.7 6.6 90.9 6.6	2.8 3.0	3.6 4.3
HKLR HKLR	HY/2011/03 HY/2011/03	2024-10-16 2024-10-16	Mid-Ebb Mid-Ebb	Fine Fine	IS8(N) IS(Mf)9	11:40:27 11:17:19	2.9 1.0	Bottom Surface	3 2 1 1	27.77 27.88	8.09 8.10	27.56 27.51	90.0 6.5 92.7 6.6	3.1 2.7	5.1 3.9
HKLR HKLR	HY/2011/03 HY/2011/03	2024-10-16 2024-10-16 2024-10-16	Mid-Ebb Mid-Ebb Mid-Ebb	Fine Fine Fine	IS(Mf)9 IS(Mf)9 IS(Mf)9	11:16:59 11:17:09 11:16:50	1.0 2.6 2.6	Surface Bottom Bottom	1 2 3 1 3 2	27.87 27.87 27.83	8.11 8.10 8.11	27.50 27.59 27.61	91.9 6.6 91.5 6.6 91.1 6.5	2.7 2.9 3.0	3.8 2.0 3.5
HKLR	HY/2011/03 HY/2011/03 HY/2011/03	2024-10-16 2024-10-16 2024-10-16	Mid-Ebb Mid-Ebb	Fine Fine	IS10(N) IS10(N)	11:33:04 11:33:43	1.0	Surface Surface	1 1 1 1 1 1 1 1 1 1 1 1 1 1 1 1 1 1 1	27.83 27.96 27.98	8.10 8.10	27.45 27.43	88.5 6.3 88.7 6.4	2.2	6.3
HKLR HKLR	HY/2011/03 HY/2011/03	2024-10-16 2024-10-16	Mid-Ebb Mid-Ebb	Fine Fine	IS10(N) IS10(N)	11:33:29 11:32:52	5.4	Middle Middle	2 1 2	27.87 27.88	8.09	27.88 27.88	87.8 6.3 87.9 6.3	2.6	4.4
HKLR HKLR	HY/2011/03 HY/2011/03	2024-10-16 2024-10-16	Mid-Ebb Mid-Ebb	Fine Fine	IS10(N) IS10(N)	11:32:42 11:33:19	9.8 9.8	Bottom Bottom	3 1 3 2	27.89 27.91	8.09 8.09	27.93 27.91	88.0 6.3 87.7 6.3	2.7	4.1 5.2
HKLR HKLR HKLR	HY/2011/03 HY/2011/03 HY/2011/03	2024-10-16 2024-10-16 2024-10-16	Mid-Ebb Mid-Ebb Mid-Ebb	Fine Fine Fine	SR3(N) SR3(N) SR3(N)	10:34:19 10:34:38 10:34:08	1.0 1.0 2.4	Surface Surface Bottom	1 1 2 3 1	27.89 27.90 27.87	8.09 8.09 8.09	27.28 27.36 27.36	91.7 6.6 93.8 6.7 90.6 6.5	3.3 3.4 3.6	5.0 3.7 2.8
HKLR HKLR	HY/2011/03 HY/2011/03	2024-10-16 2024-10-16	Mid-Ebb Mid-Ebb	Fine Fine	SR3(N) SR4(N3)	10:34:26 11:31:58	2.4	Bottom Surface	3 2	27.88 27.80	8.09 8.10	27.30 27.37	91.6 6.6 92.4 6.7	3.4 2.7	3.1 4.4
HKLR HKLR	HY/2011/03 HY/2011/03	2024-10-16 2024-10-16	Mid-Ebb Mid-Ebb	Fine Fine	SR4(N3) SR4(N3)	11:31:42 11:31:50	1.0 2.8	Surface Bottom	1 2 3 1	27.85 27.78	8.10 8.09	27.44 27.47	90.7 6.5 91.5 6.6	2.8 3.1	3.2 4.0
HKLR HKLR	HY/2011/03 HY/2011/03 HY/2011/03	2024-10-16 2024-10-16 2024-10-16	Mid-Ebb Mid-Ebb Mid-Ebb	Fine Fine Fine	SR4(N3) SR5(N) SR5(N)	11:31:32 11:23:20 11:22:42	2.8 1.0 1.0	Surface Surface	3 2 1 1 1 2	27.79 27.97 27.96	8.09 8.11 8.10	27.58 27.45 27.47	89.5 6.4 90.3 6.5 89.6 6.4	3.0 2.2 2.3	3.8 4.8 4.7
HKLR	HY/2011/03 HY/2011/03	2024-10-16 2024-10-16 2024-10-16	Mid-Ebb Mid-Ebb	Fine Fine	SR5(N) SR5(N)	11:22:31 11:23:08	4.5 4.5	Middle Middle	1 2 2 1 2 2	27.87 27.88	8.10 8.09	27.82 27.82	88.5 6.3 88.9 6.4	2.3 2.7 2.7	5.6 5.4
HKLR HKLR	HY/2011/03 HY/2011/03	2024-10-16 2024-10-16	Mid-Ebb Mid-Ebb	Fine Fine	SR5(N) SR5(N)	11:22:58 11:22:20	7.9 7.9	Bottom Bottom	3 1 3 2	27.88 27.87	8.09 8.09	27.93 27.93	88.5 6.3 88.4 6.3	3.1 3.1	5.5 4.9
HKLR	HY/2011/03 HY/2011/03	2024-10-16 2024-10-16	Mid-Ebb Mid-Ebb	Fine Fine	SR10A(N) SR10A(N)	12:25:24 12:26:19	1.0	Surface Surface	1 1 1	28.01 28.00	8.12 8.12	28.23 28.23	90.5 6.5 89.7 6.4	2.9	4.3
HKLR HKLR	HY/2011/03 HY/2011/03 HY/2011/03	2024-10-16 2024-10-16 2024-10-16	Mid-Ebb Mid-Ebb Mid-Ebb	Fine Fine Fine	SR10A(N) SR10A(N) SR10A(N)	12:25:49 12:25:09 12:24:57	6.5 6.5 11.9	Middle Middle Bottom	2 1 2 2 3 1	27.91 27.89 27.90	8.11 8.11 8.12	28.51 28.58 28.59	87.4 6.2 88.8 6.3 88.8 6.3	3.2 3.1 3.2	4.9 4.3 6.4
HKLR	HY/2011/03 HY/2011/03	2024-10-16 2024-10-16	Mid-Ebb Mid-Ebb	Fine Fine	SR10A(N) SR10B(N2)	12:25:38	11.9	Bottom Surface	3 2	27.93 28.00	8.11 8.11	28.51 28.30	87.3 6.2 87.9 6.3	3.2 2.5	5.0
HKLR	HY/2011/03 HY/2011/03	2024-10-16 2024-10-16	Mid-Ebb Mid-Ebb	Fine Fine	SR10B(N2) SR10B(N2)	12:34:46 12:35:16	1.0 3.7	Surface Middle	1 2 1	28.00 27.92	8.11 8.10	28.28 28.45	88.7 6.3 86.9 6.2	2.6 2.8	5.5 4.4
HKLR HKLR HKLR	HY/2011/03 HY/2011/03 HY/2011/03	2024-10-16 2024-10-16 2024-10-16	Mid-Ebb Mid-Ebb Mid-Ebb	Fine Fine Fine	SR10B(N2) SR10B(N2) SR10B(N2)	12:34:35 12:34:24 12:34:57	3.7 6.3 6.3	Middle Bottom Bottom	2 2 3 1 3 2	27.94 27.94 27.95	8.11 8.11 8.10	28.44 28.51 28.47	87.0 6.2 87.2 6.2 87.0 6.2	2.7 3.1 3.0	4.3 4.9 4.5
HKLR HKLR	HY/2011/03 HY/2011/03 HY/2011/03	2024-10-16 2024-10-16 2024-10-16	Mid-Ebb Mid-Ebb	Fine Fine Fine	CS2(A) CS2(A)	10:37:22 10:36:51	1.0	Surface Surface	1 1 1 1 1 2	27.70 27.71	8.10 8.10	27.54 27.56	93.1 6.7 93.9 6.8	2.0 2.1	4.5 4.8 4.8
HKLR HKLR	HY/2011/03 HY/2011/03	2024-10-16 2024-10-16	Mid-Ebb Mid-Ebb	Fine Fine	CS2(A) CS2(A)	10:37:12 10:36:41	3.4 3.4	Middle Middle	2 1 2 2	27.66 27.65	8.10 8.09	27.92 27.91	91.0 6.6 91.9 6.6	3.0 3.1	4.3 4.2
HKLR HKLR HKLR	HY/2011/03 HY/2011/03	2024-10-16 2024-10-16	Mid-Ebb Mid-Ebb Mid-Ebb	Fine Fine Fine	CS2(A) CS2(A) CS(Mf)5	10:36:28 10:37:04 12:21:53	5.7 5.7 1	Bottom Bottom	3 1 3 2	27.66 27.67 27.83	8.08 8.09	28.05 28.02 27.52	91.3 6.6 90.9 6.5 89.2 6.4	3.4 3.4 2.3	3.9 4.9 2.8
HKLR HKLR	HY/2011/03 HY/2011/03 HY/2011/03	2024-10-16 2024-10-16 2024-10-16	Mid-Ebb Mid-Ebb Mid-Ebb	Fine Fine Fine	CS(Mf)5 CS(Mf)5 CS(Mf)5	12:21:53 12:22:32 12:22:17	1 6.3	Surface Surface Middle	1 1 2 2 2 1	27.83 27.83 27.58	8.11 8.11 8.07	27.52 27.53 28.12	89.2 6.4 89.1 6.4 86.5 6.2	2.3 2.3 2.8	2.8 2.7 3.0
HKLR HKLR	HY/2011/03 HY/2011/03	2024-10-16 2024-10-16	Mid-Ebb Mid-Ebb	Fine Fine	CS(Mf)5 CS(Mf)5	12:21:38 12:22:08	6.3 11.5	Middle Bottom	2 2 3 1	27.57 27.54	8.07 8.07	28.14 27.92	86.8 6.3 86.3 6.2	2.9 3.3	3.0 3.5
HKLR HKLR	HY/2011/03 HY/2011/03	2024-10-16 2024-10-16	Mid-Ebb Mid-Flood	Fine Fine Fine	CS(Mf)5 IS5	12:20:59 05:52:56	11.5	Surface Surface	3 2 1 1 1 2	27.52 27.93	8.07 8.09	28.22 27.68	85.7 6.2 88.1 6.3	3.2 3.2	4.4 3.0
HKLR HKLR	HY/2011/03 HY/2011/03 HY/2011/03	2024-10-16 2024-10-16 2024-10-16	Mid-Flood Mid-Flood Mid-Flood	Fine Fine	IS5 IS5 IS5	05:52:16 05:52:03 05:52:44	4.2 4.2	Surface Middle Middle	1 2 2 1 2 2	27.94 27.79 27.80	8.10 8.07 8.06	27.64 28.02 28.03	89.1 6.3 86.6 6.1 86.5 6.1	3.2 3.6 3.5	2.8 3.6 2.6
HKLR HKLR	HY/2011/03 HY/2011/03	2024-10-16 2024-10-16	Mid-Flood Mid-Flood	Fine Fine	ISS ISS	05:52:28 05:51:54	7.4	Bottom Bottom	3 1 3 2	27.77	8.06 8.06	28.10 28.09	86.0 6.1 86.1 6.1	3.6 3.6	3.5 3.6
HKLR	HY/2011/03 HY/2011/03	2024-10-16 2024-10-16	Mid-Flood Mid-Flood	Fine Fine	IS(Mf)6 IS(Mf)6	05:42:29 05:42:11	1.0	Surface Surface	1 1 1 2	27.95 27.95	8.09 8.09	27.64 27.63	90.4 6.4 90.1 6.4	3.0	2.8 3.3
HKLR HKLR	HY/2011/03 HY/2011/03 HY/2011/03	2024-10-16 2024-10-16 2024-10-16	Mid-Flood Mid-Flood Mid-Flood	Fine Fine Fine	IS(Mf)6 IS(Mf)6 IS7	05:42:19 05:41:58 05:33:25	2.2 2.2 1.0	Bottom Bottom Surface	3 1 3 2	27.93 27.93 27.98	8.08 8.07 8.08	27.70 27.76 27.62	89.9 6.4 89.1 6.3 89.3 6.3	3.2 3.2 3.1	4.0 3.2 2.7
HKLR	HY/2011/03 HY/2011/03	2024-10-16 2024-10-16	Mid-Flood Mid-Flood	Fine Fine	IS7 IS7	05:33:08 05:33:16	1.0	Surface Bottom	1 2 3 1	27.97 27.95	8.09	27.64 27.69	88.8 6.3 88.9 6.3	3.2 3.4	3.0 3.9
HKLR HKLR	HY/2011/03 HY/2011/03	2024-10-16 2024-10-16	Mid-Flood Mid-Flood	Fine Fine	IS7 IS8(N)	05:32:59 05:00:41	2.3	Bottom Surface	3 2 1 1	27.94 27.97	8.08 8.08	27.70 27.60	88.6 6.3 90.2 6.4	3.4 2.8	4.0 3.4
HKLR HKLR HKLR	HY/2011/03 HY/2011/03 HY/2011/03	2024-10-16 2024-10-16 2024-10-16	Mid-Flood Mid-Flood Mid-Flood	Fine Fine Fine	IS8(N) IS8(N) IS8(N)	05:00:11 05:00:19 05:00:01	3.0 3.0	Surface Bottom Bottom	1 2 3 1 3 2	27.98 27.94 27.91	8.08 8.07 8.07	27.60 27.77 27.80	89.5 6.4 89.5 6.4 88.5 6.3	2.9 3.2 3.3	4.7 4.5 3.4
HKLR HKLR	HY/2011/03 HY/2011/03	2024-10-16 2024-10-16	Mid-Flood Mid-Flood	Fine Fine	IS(Mf)9 IS(Mf)9	05:24:04 05:24:22	1.0 1.0	Surface Surface	1 1 1 2	27.98 27.98	8.10 8.09	27.63 27.63	90.0 6.4 90.5 6.4	2.8 2.7	3.2 3.9
HKLR HKLR HKLR	HY/2011/03 HY/2011/03 HY/2011/03	2024-10-16 2024-10-16	Mid-Flood Mid-Flood	Fine Fine Fine	IS(Mf)9 IS(Mf)9	05:24:11	2.6	Bottom Bottom	3 1 3 2	27.95 27.91 27.74	8.08 8.09 8.11	27.70 27.72 27.60	90.0 6.4 89.1 6.3 91.1 6.6	3.1 3.0 2.2	4.8 3.4
HKLR	HY/2011/03 HY/2011/03 HY/2011/03	2024-10-16 2024-10-16 2024-10-16	Mid-Flood Mid-Flood Mid-Flood	Fine Fine	IS10(N) IS10(N) IS10(N)	05:13:39 05:14:18 05:14:05	1.0 1.0 5.4	Surface Surface Middle	1 1 2 2 2 1	27.74 27.78 27.77	8.11 8.11	27.60 27.95	92.0 6.6 89.2 6.4	2.2	4.5 3.8 4.7
HKLR HKLR	HY/2011/03 HY/2011/03	2024-10-16 2024-10-16	Mid-Flood Mid-Flood	Fine Fine	IS10(N) IS10(N)	05:13:27 05:13:54	5.4 9.8	Middle Bottom	2 2 3 1	27.76 27.78	8.10 8.10	27.94 27.96	88.7 6.4 88.3 6.3	2.5 3.0	4.2 3.9
HKLR	HY/2011/03 HY/2011/03	2024-10-16 2024-10-16	Mid-Flood Mid-Flood	Fine Fine	IS10(N) SR3(N)	05:13:16	9.8	Surface	3 2	27.77 27.96	8.10	27.98 27.65	88.5 6.4 88.7 6.3	2.9 3.0	4.0 3.0
HKLR HKLR HKLR	HY/2011/03 HY/2011/03 HY/2011/03	2024-10-16 2024-10-16 2024-10-16	Mid-Flood Mid-Flood Mid-Flood	Fine Fine Fine	SR3(N) SR3(N) SR3(N)	06:03:34 06:03:18 06:03:00	1.0 2.4 2.4	Surface Bottom Bottom	1 2 3 1 3 2	27.95 27.95 27.92	8.09 8.08 8.08	27.63 27.74 27.74	89.2 6.3 88.7 6.3 88.4 6.3	2.9 3.2 3.3	4.1 3.3 2.9
HKLR HKLR	HY/2011/03 HY/2011/03	2024-10-16 2024-10-16	Mid-Flood Mid-Flood	Fine Fine	SR4(N3) SR4(N3)	05:09:53 05:09:37	1.0	Surface Surface	1 1 1 1 1 1 1 1 1 1 1 1 1 1 1 1 1 1 1	27.96 27.95	8.08 8.08	27.62 27.61	89.6 6.4 89.7 6.4	2.7 2.8	2.8 3.1
HKLR	HY/2011/03 HY/2011/03 HY/2011/03	2024-10-16 2024-10-16	Mid-Flood Mid-Flood	Fine Fine	SR4(N3) SR4(N3)	05:09:45 05:09:26	2.8	Bottom Bottom	3 1 3 2	27.93 27.91	8.07 8.07	27.75 27.78	89.4 6.4 89.2 6.3	2.9 2.9	2.4
HKLR HKLR HKLR	HY/2011/03 HY/2011/03 HY/2011/03	2024-10-16 2024-10-16 2024-10-16	Mid-Flood Mid-Flood Mid-Flood	Fine Fine Fine	SR5(N) SR5(N) SR5(N)	05:24:44 05:24:00 05:24:29	1.0 1.0 4.4	Surface Surface Middle	1 1 2 2 2 1	27.83 27.83 27.79	8.11 8.11 8.10	27.71 27.71 27.94	88.2 6.3 88.4 6.3 87.6 6.3	2.2 2.1 2.7	4.3 3.8 4.6
HKLR HKLR	HY/2011/03 HY/2011/03	2024-10-16 2024-10-16	Mid-Flood Mid-Flood	Fine Fine	SR5(N) SR5(N)	05:23:46 05:24:16	4.4 7.7	Middle Bottom	2 2 3 1	27.78 27.79	8.10 8.10	27.95 28.00	87.7 6.3 87.6 6.3	2.6 3.0	3.7 4.0
HKLR HKLR HKLR	HY/2011/03 HY/2011/03 HY/2011/03	2024-10-16 2024-10-16 2024-10-16	Mid-Flood Mid-Flood Mid-Flood	Fine Fine Fine	SR5(N) SR10A(N) SR10A(N)	05:23:34 04:20:15 04:19:33	7.7 1.0 1.0	Surface Surface	3 2 1 1 1 2	27.78 27.94 27.95	8.10 8.10 8.10	28.01 27.94 27.94	87.9 6.3 87.9 6.3 89.0 6.4	2.9 2.3 2.3	5.6 4.3 4.0
HKLR HKLR	HY/2011/03 HY/2011/03 HY/2011/03	2024-10-16 2024-10-16 2024-10-16	Mid-Flood Mid-Flood	Fine Fine Fine	SRIOA(N) SRIOA(N)	04:19:33 04:19:19 04:19:57	6.5 6.5	Middle Middle	1 2 2 1 2 2	27.86 27.86	8.08 8.09	28.20 28.21	89.0 6.4 87.7 6.3 86.6 6.2	2.5 2.6 2.5	3.7 5.3
HKLR HKLR	HY/2011/03 HY/2011/03	2024-10-16 2024-10-16	Mid-Flood Mid-Flood	Fine Fine	SR10A(N) SR10A(N)	04:19:08 04:19:48	11.9 11.9	Bottom Bottom	3 1 3 2	27.88 27.88	8.09 8.09	28.25 28.26	87.6 6.3 86.8 6.2	3.0 3.0	4.2 3.8
HKLR HKLR HKLR	HY/2011/03 HY/2011/03 HY/2011/03	2024-10-16 2024-10-16 2024-10-16	Mid-Flood Mid-Flood Mid-Flood	Fine Fine Fine	SR10B(N2) SR10B(N2) SR10B(N2)	04:09:47 04:09:06 04:08:52	1.0 1.0 3.6	Surface Surface Middle	1 1 2 2 2 1	27.93 27.94 27.88	8.09 8.07 8.06	27.93 27.93 28.15	91.6 6.5 92.1 6.6 89.7 6.4	2.4 2.5 2.7	3.6 3.7 4.8
HKLR HKLR	HY/2011/03 HY/2011/03	2024-10-16 2024-10-16	Mid-Flood Mid-Flood	Fine Fine Fine	SR10B(N2) SR10B(N2)	04:09:31 04:09:20	3.6 6.2	Middle Bottom	2 1 2 2 3 1	27.88 27.88 27.88	8.06 8.08 8.07	28.13 28.23	89.7 6.4 88.2 6.3 87.7 6.3	2.7 2.5 3.0	4.6 3.7
HKLR HKLR	HY/2011/03 HY/2011/03	2024-10-16 2024-10-16	Mid-Flood Mid-Flood	Fine Fine	SR10B(N2) CS2(A)	04:08:42 06:17:03	6.2 1.0	Bottom Surface	3 2 1 1	27.85 27.65	8.06 8.13	28.24 27.73	88.2 6.3 90.9 6.6	3.0 2.8	4.1 3.8
HKLR HKLR HKLR	HY/2011/03 HY/2011/03 HY/2011/03	2024-10-16 2024-10-16 2024-10-16	Mid-Flood Mid-Flood Mid-Flood	Fine Fine Fine	CS2(A) CS2(A) CS2(A)	06:16:26 06:16:52 06:16:14	1.0 3.3 3.3	Surface Middle Middle	1 2 2 1 2 2	27.64 27.61 27.62	8.13 8.12 8.13	27.76 27.96 27.95	91.8 6.6 90.0 6.5 90.6 6.6	2.6 3.0 3.1	3.5 4.6 4.2
HKLR HKLR	HY/2011/03 HY/2011/03 HY/2011/03	2024-10-16 2024-10-16 2024-10-16	Mid-Flood Mid-Flood Mid-Flood	Fine Fine Fine	CS2(A) CS2(A)	06:16:14 06:16:03 06:16:43	3.3 5.6 5.6	Bottom Bottom	2 2 3 1 3 2	27.62 27.61 27.62	8.13 8.13 8.12	27.95 28.05 28.05	90.6 6.6 90.0 6.5 89.8 6.5	3.1 3.4 3.6	4.2 4.3 3.3
HKLR HKLR	HY/2011/03 HY/2011/03	2024-10-16 2024-10-16	Mid-Flood Mid-Flood	Fine Fine	CS(Mf)5 CS(Mf)5	04:22:34 04:21:52	1.0 1.0	Surface Surface	1 1 1 2	27.94 27.93	8.07 8.06	27.62 27.65	88.6 6.3 88.2 6.3	2.3 2.3	2.7 3.6
HKLR HKLR HKLR	HY/2011/03 HY/2011/03 HY/2011/03	2024-10-16 2024-10-16 2024-10-16	Mid-Flood Mid-Flood Mid-Flood	Fine Fine Fine	CS(Mf)5 CS(Mf)5 CS(Mf)5	04:22:20 04:21:38 04:21:26	6.2 6.2 11.3	Middle Middle Bottom	2 1 2 2 3 1	27.77 27.76 27.76	8.05 8.04 8.03	28.08 28.07 28.20	86.5 6.1 86.5 6.1 85.4 6.1	2.6 2.7 3.1	3.8 2.5 2.8
HKLR HKLR	HY/2011/03 HY/2011/03 HY/2011/03	2024-10-16 2024-10-16 2024-10-18	Mid-Flood Mid-Flood Mid-Ebb	Fine Fine Fine	CS(Mf)5 CS(Mf)5 IS5	04:21:26 04:22:08 12:16:07	11.3 11.3 1.0	Bottom Bottom Surface	3 1 3 2 1 1	27.76 27.75 28.02	8.03 8.04 8.09	28.20 28.21 27.85	85.4 6.1 85.7 6.1 92.3 6.8	3.1 3.1 3.1	2.8 2.7 4.4
HKLR HKLR	HY/2011/03 HY/2011/03	2024-10-18 2024-10-18	Mid-Ebb Mid-Ebb	Fine Fine	ISS ISS	12:15:33 12:15:55	1.0 4.2	Surface Middle	1 2 2	28.00 27.93	8.08 8.07	27.87 28.04	91.9 6.8 91.5 6.8	3.1 3.4	8.3 7.2
HKLR	HY/2011/03 HY/2011/03	2024-10-18 2024-10-18	Mid-Ebb Mid-Ebb Mid-Ebb	Fine Fine	ISS ISS	12:15:21	4.2 7.4	Middle Bottom	2 2 3 1 2	27.92 27.91	8.07 8.06	28.05 28.11	91.4 6.8 91.3 6.8	3.4 3.3	7.1 7.0
HKLR HKLR HKLR	HY/2011/03 HY/2011/03 HY/2011/03	2024-10-18 2024-10-18 2024-10-18	Mid-Ebb Mid-Ebb Mid-Ebb	Fine Fine Fine	ISS IS(Mf)6 IS(Mf)6	12:15:46 12:26:05 12:25:46	7.4 1.0 1.0	Surface Surface	3 2 1 1 1 2	27.92 28.04 28.06	8.06 8.08 8.09	28.10 27.83 27.76	91.4 6.8 95.1 7.0 94.2 7.0	3.5 3.4 3.4	7.0 6.1 5.1
HKLR HKLR	HY/2011/03 HY/2011/03	2024-10-18 2024-10-18	Mid-Ebb Mid-Ebb	Fine Fine	IS(Mf)6 IS(Mf)6	12:25:55 12:25:36	2.2	Bottom Bottom	3 1 3 2	28.04 28.02	8.09 8.09	27.87 27.86	93.8 6.9 92.7 6.9	4.0 4.0	6.0 6.5
HKLR	HY/2011/03 HY/2011/03	2024-10-18 2024-10-18	Mid-Ebb Mid-Ebb	Fine Fine	IS7 IS7	12:35:08 12:34:52	1.0	Surface Surface	1 1 1 2	28.06 28.06	8.10 8.10	27.82 27.84	95.7 7.1 94.9 7.0	2.6 2.8	5.8 5.9
HKLR	HY/2011/03 HY/2011/03	2024-10-18 2024-10-18	Mid-Ebb Mid-Ebb	Fine Fine	IS7 IS7	12:34:59 12:34:40	2.3	Bottom	3 1 2	28.05 28.02	8.10 8.10	27.88 27.88	94.6 7.0 94.1 6.9	2.9 3.0	5.6 5.6

Project HKLR	Works HY/2011/03	Date (yyyy-mm-dd) 2024-10-18	Tide Mid-Ebb	Weather Condition Fine	Station IS8(N)	Time 13:08:56	Depth, m	Level Surface	Level_Code 1	Replicate 1	Temperature, °C 28.07	pH 8.07	Salinity, ppt 27.81	DO, % DO, mg/l 92.1 6.8	Turbidity, NTU	SS, mg/L 6.4
HKLR HKLR	HY/2011/03 HY/2011/03	2024-10-18 2024-10-18	Mid-Ebb Mid-Ebb	Fine Fine	IS8(N) IS8(N)	13:09:15 13:09:05	1.0 2.9	Surface Bottom	1 3	2	28.09 28.05	8.07 8.06	27.80 27.88	92.7 6.9 92.1 6.8	2.8 3.2	6.2 6.0
HKLR HKLR HKLR	HY/2011/03 HY/2011/03 HY/2011/03	2024-10-18 2024-10-18 2024-10-18	Mid-Ebb Mid-Ebb Mid-Ebb	Fine Fine Fine	IS8(N) IS(Mf)9 IS(Mf)9	13:08:46 12:44:19 12:44:02	2.9 1.0 1.0	Surface Surface	3 1 1	1 2	28.02 28.06 28.06	8.06 8.09 8.10	27.91 27.89 27.88	91.5 6.8 94.4 7.0 93.8 6.9	3.3 3.0 3.0	5.1 5.2 5.4
HKLR HKLR	HY/2011/03 HY/2011/03	2024-10-18 2024-10-18	Mid-Ebb Mid-Ebb	Fine Fine	IS(Mf)9 IS(Mf)9	12:44:10 12:43:54	2.5 2.5	Bottom Bottom	3	1 2	28.05 28.02	8.09 8.09	27.95 27.96	93.7 6.9 93.4 6.9	3.1 3.2	3.6 4.5
HKLR HKLR HKLR	HY/2011/03 HY/2011/03 HY/2011/03	2024-10-18 2024-10-18 2024-10-18	Mid-Ebb Mid-Ebb Mid-Ebb	Fine Fine Fine	IS10(N) IS10(N) IS10(N)	13:25:37 13:24:58 13:24:46	1.0 1.0 5.3	Surface Surface Middle	1 1 2	2	28.20 28.19 27.94	8.06 8.07 8.07	27.13 27.14 27.66	90.0 6.6 89.9 6.6 88.9 6.5	2.4 2.3 2.7	5.7 6.2 6.8
HKLR HKLR	HY/2011/03 HY/2011/03	2024-10-18 2024-10-18	Mid-Ebb Mid-Ebb	Fine Fine	IS10(N) IS10(N)	13:25:23 13:25:13	5.3 9.6	Middle Bottom	2	2	27.93 27.98	8.06 8.06	27.72 27.84	88.9 6.5 89.0 6.5	2.7 2.8	6.1 6.1
HKLR HKLR HKLR	HY/2011/03 HY/2011/03 HY/2011/03	2024-10-18 2024-10-18 2024-10-18	Mid-Ebb Mid-Ebb Mid-Ebb	Fine Fine Fine	IS10(N) SR3(N) SR3(N)	13:24:36 12:03:41 12:03:59	9.6 1.0 1.0	Surface Surface	3 1 1	2 1 2	27.96 28.03 28.03	8.06 8.07 8.08	27.85 27.79 27.83	89.2 6.5 92.3 6.8 93.8 6.9	2.8 3.3 3.3	6.1 5.9 5.4
HKLR	HY/2011/03 HY/2011/03	2024-10-18 2024-10-18 2024-10-18	Mid-Ebb Mid-Ebb	Fine Fine	SR3(N) SR3(N)	12:03:32	2.4	Bottom Bottom	3	1 2	28.02 28.02	8.07 8.08	27.84 27.81	91.2 6.7 92.3 6.8	3.4 3.3	5.4 5.8
HKLR HKLR HKLR	HY/2011/03 HY/2011/03 HY/2011/03	2024-10-18 2024-10-18 2024-10-18	Mid-Ebb Mid-Ebb Mid-Ebb	Fine Fine Fine	SR4(N3) SR4(N3) SR4(N3)	12:58:33 12:58:18 12:58:26	1.0 1.0 2.8	Surface Surface Bottom	1 1 3	1 2 1	28.04 28.06 28.03	8.07 8.07 8.07	27.80 27.82 27.87	92.6 6.9 91.6 6.8 91.8 6.8	2.5 2.6 2.8	6.3 6.0 6.2
HKLR HKLR	HY/2011/03 HY/2011/03	2024-10-18 2024-10-18	Mid-Ebb Mid-Ebb	Fine Fine	SR4(N3) SR5(N)	12:58:05 13:14:43	2.8 1.0	Bottom Surface	3	2	28.03 28.14	8.06 8.08	27.92 27.17	90.6 6.7 90.3 6.6	2.8 2.7	5.5 7.1
HKLR HKLR HKLR	HY/2011/03 HY/2011/03 HY/2011/03	2024-10-18 2024-10-18 2024-10-18	Mid-Ebb Mid-Ebb Mid-Ebb	Fine Fine Fine	SR5(N) SR5(N) SR5(N)	13:14:02 13:14:32 13:13:53	1.0 4.5 4.5	Surface Middle Middle	1 2 2	2 1 2	28.05 27.94 27.93	8.08 8.07 8.08	27.24 27.60 27.62	89.4 6.6 88.9 6.5 88.1 6.5	2.7 3.0 2.9	6.2 6.2 5.1
HKLR	HY/2011/03 HY/2011/03	2024-10-18 2024-10-18 2024-10-18	Mid-Ebb Mid-Ebb	Fine Fine	SR5(N) SR5(N)	13:14:20 13:13:40	8.0 8.0	Bottom Bottom	3 3	1 2	27.96 27.96	8.06 8.07	27.94 27.93	88.8 6.5 87.8 6.4	3.5 3.5	5.1 5.8
HKLR HKLR HKLR	HY/2011/03 HY/2011/03 HY/2011/03	2024-10-18 2024-10-18 2024-10-18	Mid-Ebb Mid-Ebb Mid-Ebb	Fine Fine Fine	SR10A(N) SR10A(N) SR10A(N)	14:20:21 14:19:29 14:19:55	1.0 1.0 6.5	Surface Surface Middle	1 1 2	1 2 1	28.01 28.02 27.94	8.08 8.08 8.07	28.39 28.39 28.73	88.3 6.4 88.6 6.4 86.5 6.3	2.2 2.2 2.6	6.6 5.7 6.3
HKLR	HY/2011/03 HY/2011/03 HY/2011/03	2024-10-18 2024-10-18 2024-10-18	Mid-Ebb Mid-Ebb	Fine Fine	SR10A(N) SR10A(N)	14:19:12 14:19:02	6.5 11.9	Middle Bottom	2 3	2	27.93 27.94	8.08 8.09	28.77 28.78	87.2 6.3 87.3 6.3	2.6 2.8	5.2 5.5
HKLR HKLR HKLR	HY/2011/03 HY/2011/03 HY/2011/03	2024-10-18 2024-10-18 2024-10-18	Mid-Ebb Mid-Ebb Mid-Ebb	Fine Fine Fine	SR10A(N) SR10B(N2) SR10B(N2)	14:19:46 14:29:48 14:30:25	11.9 1.0 1.0	Surface Surface	3	1	27.95 28.01 28.01	8.07 8.07 8.07	28.74 28.43 28.45	86.6 6.3 87.6 6.4 87.2 6.3	2.8 2.1 2.0	6.1 5.3 5.8
HKLR HKLR	HY/2011/03 HY/2011/03 HY/2011/03	2024-10-18 2024-10-18	Mid-Ebb Mid-Ebb	Fine Fine	SR10B(N2) SR10B(N2)	14:30:13 14:29:37	3.6 3.6	Middle Middle	2 2	1 2	27.97 27.98	8.06 8.06	28.60 28.60	86.6 6.3 86.5 6.3	2.5 2.5	4.3 5.0
HKLR HKLR HKLR	HY/2011/03 HY/2011/03 HY/2011/03	2024-10-18 2024-10-18 2024-10-18	Mid-Ebb Mid-Ebb Mid-Ebb	Fine Fine Fine	SR10B(N2) SR10B(N2) CS2(A)	14:29:26 14:30:00 12:18:57	6.1 6.1 1.0	Bottom Bottom Surface	3 3 1	1 2 1	27.97 27.98 27.92	8.06 8.06 8.08	28.69 28.64 27.42	86.7 6.3 86.7 6.3 92.6 6.8	2.8 2.8 2.6	4.7 5.5 4.3
HKLR HKLR	HY/2011/03 HY/2011/03	2024-10-18 2024-10-18	Mid-Ebb Mid-Ebb	Fine Fine	CS2(A) CS2(A)	12:18:22 12:18:13	1.0 3.3	Surface Middle	1 2	2	27.85 27.77	8.07 8.07	27.55 27.93	92.4 6.8 90.4 6.6	2.6 3.3	5.3 6.0
HKLR HKLR HKLR	HY/2011/03 HY/2011/03 HY/2011/03	2024-10-18 2024-10-18 2024-10-18	Mid-Ebb Mid-Ebb Mid-Ebb	Fine Fine Fine	CS2(A) CS2(A) CS2(A)	12:18:47 12:18:01 12:18:38	3.3 5.6 5.6	Middle Bottom Bottom	2 3 3	2 1 2	27.77 27.78 27.78	8.08 8.06 8.07	27.92 28.25 28.23	90.8 6.7 88.4 6.5 89.1 6.5	3.2 3.5 3.5	5.4 6.2 5.6
HKLR	HY/2011/03 HY/2011/03	2024-10-18 2024-10-18 2024-10-18	Mid-Ebb Mid-Ebb	Fine Fine	CS(Mf)5 CS(Mf)5	13:50:32 13:49:54	1 1	Surface Surface	1 1	1 2	28.07 28.07	8.10 8.09	28.00 28.01	88.6 6.5 88.5 6.5	2.2	4.5 5.2
HKLR HKLR HKLR	HY/2011/03 HY/2011/03 HY/2011/03	2024-10-18 2024-10-18 2024-10-18	Mid-Ebb Mid-Ebb Mid-Ebb	Fine Fine Fine	CS(Mf)5 CS(Mf)5 CS(Mf)5	13:50:18 13:49:41 13:50:09	6.3 6.3 11.5	Middle Middle Bottom	2 2 3	1 2 1	27.81 27.81 27.79	8.04 8.03 8.05	28.54 28.55 28.28	86.9 6.4 87.1 6.4 86.9 6.4	2.8 2.8 2.9	5.4 5.6 8.6
HKLR HKLR	HY/2011/03 HY/2011/03	2024-10-18 2024-10-18	Mid-Ebb Mid-Flood	Fine Fine	CS(Mf)5 IS5	13:49:17 08:24:25	11.5 1	Bottom Surface	3 1	2	27.79 28.00	8.03 8.10	28.57 27.98	86.9 6.4 89.1 6.5	2.9 2.8	9.3 4.9
HKLR HKLR HKLR	HY/2011/03 HY/2011/03	2024-10-18 2024-10-18 2024-10-18	Mid-Flood Mid-Flood Mid-Flood	Fine Fine Fine	ISS ISS	08:23:46 08:23:34 08:24:13	1 4.2 4.2	Surface Middle Middle	2 2	1 2	28.02 27.87 27.87	8.11 8.07 8.07	27.95 28.25 28.26	90.1 6.6 87.8 6.4 88.0 6.4	2.7 3.0 3.0	4.6 5.1 6.1
HKLR	HY/2011/03 HY/2011/03 HY/2011/03	2024-10-18 2024-10-18 2024-10-18	Mid-Flood Mid-Flood	Fine Fine	ISS ISS	08:23:58 08:23:25	7.4	Bottom Bottom	3 3	1 2	27.83 27.86	8.06 8.07	28.32 28.30	87.4 6.4 87.0 6.3	3.0 3.1	6.2 5.4
HKLR HKLR HKLR	HY/2011/03 HY/2011/03 HY/2011/03	2024-10-18 2024-10-18 2024-10-18	Mid-Flood Mid-Flood Mid-Flood	Fine Fine Fine	IS(Mf)6 IS(Mf)6 IS(Mf)6	08:13:26 08:13:45 08:13:15	1.0 1.0 2.2	Surface Surface Bottom	1 1 3	2	28.03 28.03 28.01	8.11 8.11 8.09	27.95 27.96 28.05	91.0 6.6 91.6 6.7 90.4 6.6	2.7 2.7 2.9	5.2 4.6 5.6
HKLR HKLR	HY/2011/03 HY/2011/03 HY/2011/03	2024-10-18 2024-10-18	Mid-Flood Mid-Flood	Fine Fine	IS(Mf)6 IS7	08:13:34 08:05:14	2.2 1.0	Bottom Surface	3	2	28.01 28.05	8.10 8.10	28.01 27.95	90.7 6.6 90.8 6.6	2.8 2.5	4.4 5.8
HKLR HKLR HKLR	HY/2011/03 HY/2011/03 HY/2011/03	2024-10-18 2024-10-18 2024-10-18	Mid-Flood Mid-Flood Mid-Flood	Fine Fine Fine	IS7 IS7 IS7	08:04:58 08:05:06 08:04:50	1.0 2.3 2.3	Surface Bottom Bottom	1 3 3	2 1 2	28.05 28.03 28.02	8.11 8.09 8.09	27.96 28.00 28.01	90.4 6.6 90.5 6.6 90.1 6.6	2.6 2.9 2.9	6.0 5.1 5.4
HKLR HKLR	HY/2011/03 HY/2011/03	2024-10-18 2024-10-18	Mid-Flood Mid-Flood	Fine Fine	IS8(N) IS8(N)	07:31:27 07:32:28	1	Surface Surface	1	1 2	28.05 28.03	8.07 8.07	27.93 27.94	90.5 6.6 91.3 6.7	2.6 2.6	4.1 4.1
HKLR HKLR HKLR	HY/2011/03 HY/2011/03 HY/2011/03	2024-10-18 2024-10-18 2024-10-18	Mid-Flood Mid-Flood Mid-Flood	Fine Fine Fine	IS8(N) IS8(N) IS(Mf)9	07:31:35 07:31:18 07:54:19	3.0 3.0 1.0	Bottom Bottom Surface	3 3	1 2 1	28.01 27.98 28.06	8.06 8.07 8.10	28.07 28.09 27.95	90.3 6.6 89.9 6.6 91.0 6.6	2.8 2.9 2.4	4.2 5.2 9.5
HKLR HKLR	HY/2011/03 HY/2011/03	2024-10-18 2024-10-18	Mid-Flood Mid-Flood	Fine Fine	IS(Mf)9 IS(Mf)9	07:54:34 07:54:25	1.0 2.5	Surface Bottom	1 3	2	28.06 28.03	8.10 8.09	27.95 28.02	91.4 6.7 90.8 6.6	2.4	9.3 9.7
HKLR HKLR HKLR	HY/2011/03 HY/2011/03 HY/2011/03	2024-10-18 2024-10-18 2024-10-18	Mid-Flood Mid-Flood Mid-Flood	Fine Fine Fine	IS(Mf)9 IS10(N) IS10(N)	07:54:09 07:51:03 07:51:43	2.5 1.0 1.0	Surface Surface	3 1 1	2 1 2	27.98 27.85 27.86	8.08 8.08 8.07	28.03 27.61 27.64	90.3 6.6 89.4 6.6 89.9 6.6	2.8 2.4 2.4	9.1 5.3 5.3
HKLR HKLR	HY/2011/03 HY/2011/03	2024-10-18 2024-10-18	Mid-Flood Mid-Flood	Fine Fine	IS10(N) IS10(N)	07:51:28 07:50:50	5.6 5.6	Middle Middle	2 2	1 2	27.89 27.88	8.06 8.06	28.02 28.02	88.1 6.5 88.1 6.4	2.7 2.7	5.0 5.5
HKLR HKLR HKLR	HY/2011/03 HY/2011/03 HY/2011/03	2024-10-18 2024-10-18 2024-10-18	Mid-Flood Mid-Flood Mid-Flood	Fine Fine Fine	IS10(N) IS10(N) SR3(N)	07:51:17 07:50:38 08:36:43	10.1 10.1 1.0	Bottom Bottom Surface	3 3	2	27.89 27.90 28.02	8.06 8.07 8.10	28.01 28.05 27.96	88.1 6.5 88.3 6.5 89.2 6.5	3.2 3.1 2.6	5.2 5.0 11.9
HKLR HKLR	HY/2011/03 HY/2011/03	2024-10-18 2024-10-18	Mid-Flood Mid-Flood	Fine Fine	SR3(N) SR3(N)	08:37:02 08:36:34	1.0 2.5	Surface Bottom	1 3	2	28.02 27.98	8.11 8.09	27.95 28.04	90.1 6.6 88.5 6.5	2.5 3.2	11.9 4.8
HKLR HKLR HKLR	HY/2011/03 HY/2011/03 HY/2011/03	2024-10-18 2024-10-18 2024-10-18	Mid-Flood Mid-Flood Mid-Flood	Fine Fine Fine	SR3(N) SR4(N3) SR4(N3)	08:36:51 07:40:49 07:41:07	2.5 1.0 1.0	Surface Surface	3 1 1	2 1 2	28.01 28.02 28.04	8.10 8.08 8.08	28.03 27.94 27.94	89.2 6.5 90.9 6.6 90.7 6.6	3.1 2.3 2.2	5.4 6.6 6.4
HKLR HKLR	HY/2011/03 HY/2011/03	2024-10-18 2024-10-18	Mid-Flood Mid-Flood	Fine Fine	SR4(N3) SR4(N3)	07:40:58 07:40:39	2.7 2.7	Bottom Bottom	3	2	28.00 27.97	8.06 8.07	28.07 28.10	90.5 6.6 90.5 6.6	2.5 2.4	5.1 5.5
HKLR HKLR HKLR	HY/2011/03 HY/2011/03 HY/2011/03	2024-10-18 2024-10-18 2024-10-18	Mid-Flood Mid-Flood Mid-Flood	Fine Fine Fine	SR5(N) SR5(N) SR5(N)	08:00:57 08:00:14 08:00:00	1.0 1.0 4.5	Surface Surface Middle	1 1 2	1 2 1	27.89 27.89 27.90	8.06 8.07 8.05	27.69 27.69 28.01	87.5 6.4 87.9 6.4 87.4 6.4	2.4 2.4 2.7	5.5 6.0 6.3
HKLR	HY/2011/03 HY/2011/03	2024-10-18 2024-10-18	Mid-Flood Mid-Flood	Fine Fine	SR5(N) SR5(N)	08:00:43 08:00:31	4.5 7.9	Middle Bottom	2 3	1	27.91 27.92	8.05 8.05	28.01 28.07	87.0 6.4 87.3 6.4	2.7 3.2	6.1 5.5
HKLR HKLR HKLR	HY/2011/03 HY/2011/03 HY/2011/03	2024-10-18 2024-10-18 2024-10-18	Mid-Flood Mid-Flood Mid-Flood	Fine Fine Fine	SR5(N) SR10A(N) SR10A(N)	07:59:48 06:57:48 06:57:03	7.9 1.0 1.0	Surface Surface	3 1 1	2 1 2	27.90 27.94 27.95	8.05 8.04 8.04	28.07 28.05 28.12	87.9 6.4 86.9 6.3 87.7 6.4	3.1 2.0 2.0	6.3 5.3 4.9
HKLR HKLR HKLR	HY/2011/03 HY/2011/03	2024-10-18 2024-10-18	Mid-Flood Mid-Flood Mid-Flood	Fine Fine Fine	SR10A(N) SR10A(N) SR10A(N)	06:56:47 06:57:31 06:56:36	6.4 6.4 11.8	Middle Middle	2 2 3	1 2 1	27.91 27.90 27.92	8.02 8.02	28.41 28.41 28.45	86.8 6.3 85.9 6.3	2.3 2.1 2.7	5.4 5.8 4.7
HKLR HKLR	HY/2011/03 HY/2011/03 HY/2011/03	2024-10-18 2024-10-18 2024-10-18	Mid-Flood Mid-Flood	Fine Fine	SR10A(N) SR10B(N2)	06:57:21 06:47:38	11.8 1.0	Bottom Bottom Surface	3	2	27.92 27.94	8.03 8.02 8.03	28.48 28.12	86.2 6.3 91.0 6.6	2.6 2.1	5.9 6.7
HKLR HKLR HKLR	HY/2011/03 HY/2011/03	2024-10-18 2024-10-18 2024-10-18	Mid-Flood Mid-Flood Mid-Flood	Fine Fine Fine	SR10B(N2) SR10B(N2) SR10B(N2)	06:47:00 06:47:26 06:46:45	1.0 3.6 3.6	Surface Middle Middle	1 2 2	2 1 2	27.95 27.92 27.91	8.02 8.03 8.01	28.09 28.27 28.34	91.8 6.7 87.6 6.4 89.3 6.5	2.2 2.3 2.4	5.8 5.3 5.6
HKLR HKLR	HY/2011/03 HY/2011/03 HY/2011/03	2024-10-18 2024-10-18	Mid-Flood Mid-Flood	Fine Fine	SR10B(N2) SR10B(N2)	06:46:34 06:47:14	6.2 6.2	Bottom Bottom	3	1 2	27.90 27.93	8.01 8.01	28.48 28.48	87.8 6.4 87.4 6.4	2.5 2.6	5.9 6.6
HKLR HKLR HKLR	HY/2011/03 HY/2011/03 HY/2011/03	2024-10-18 2024-10-18 2024-10-18	Mid-Flood Mid-Flood Mid-Flood	Fine Fine Fine	CS2(A) CS2(A)	08:50:25 08:49:49 08:50:14	1.0 1.0 3.4	Surface Surface Middle	1 1 2	1 2 1	27.75 27.75 27.74	8.10 8.10 8.09	27.72 27.73 28.00	90.1 6.6 89.9 6.6 89.1 6.6	3.4 3.3 3.7	5.2 5.5 5.2
HKLR HKLR	HY/2011/03 HY/2011/03	2024-10-18 2024-10-18	Mid-Flood Mid-Flood	Fine Fine	CS2(A) CS2(A)	08:49:38 08:50:04	3.4 5.7	Middle Bottom	2 3	2	27.75 27.76	8.11 8.09	28.00 28.16	88.4 6.5 87.2 6.4	3.6 4.1	6.0 6.0
HKLR HKLR HKLR	HY/2011/03 HY/2011/03 HY/2011/03	2024-10-18 2024-10-18 2024-10-18	Mid-Flood Mid-Flood Mid-Flood	Fine Fine Fine	CS2(A) CS(Mf)5 CS(Mf)5	08:49:28 06:51:22 06:50:39	5.7 1.0 1.0	Bottom Surface Surface	3 1 1	2 1 2	27.76 28.00 28.00	8.11 8.07 8.06	28.16 27.95 27.97	87.1 6.4 90.6 6.6 90.3 6.6	4.0 2.4 2.6	6.4 5.3 4.1
HKLR HKLR	HY/2011/03 HY/2011/03	2024-10-18 2024-10-18	Mid-Flood Mid-Flood	Fine Fine	CS(Mf)5 CS(Mf)5	06:51:07 06:50:26	6.2 6.2	Middle Middle	2 2	1 2	27.84 27.85	8.05 8.04	28.30 28.29	89.0 6.5 89.2 6.5	2.7 2.8	4.8 4.6
HKLR HKLR HKLR	HY/2011/03 HY/2011/03 HY/2011/03	2024-10-18 2024-10-18 2024-10-21	Mid-Flood Mid-Flood Mid-Ebb	Fine Fine Fine	CS(Mf)5 CS(Mf)5 IS5	06:50:16 06:50:55 14:46:27	11.4 11.4 1.0	Bottom Bottom Surface	3 3 1	1 2 1	27.86 27.84 28.40	8.03 8.04 8.12	28.34 28.36 27.94	88.6 6.5 88.4 6.5 97.2 7.0	3.1 3.0 2.8	4.1 5.5 4.2
HKLR HKLR	HY/2011/03 HY/2011/03	2024-10-21 2024-10-21	Mid-Ebb Mid-Ebb	Fine Fine	ISS ISS	14:45:50 14:46:14	1.0 4.2	Surface Middle	1 2	2	28.35 28.24	8.12 8.11	27.95 28.22	96.4 6.9 95.9 6.9	2.8 3.2	4.2 4.9
HKLR HKLR HKLR	HY/2011/03 HY/2011/03 HY/2011/03	2024-10-21 2024-10-21 2024-10-21	Mid-Ebb Mid-Ebb Mid-Ebb	Fine Fine Fine	ISS ISS ISS	14:45:39 14:45:30 14:46:04	7.4 7.4	Middle Bottom Bottom	2 3 3	2 1 2	28.22 28.21 28.23	8.11 8.10 8.10	28.23 28.26 28.24	95.8 6.9 95.9 6.9 95.9 6.9	3.2 3.2 3.3	5.7 5.6 6.2
HKLR HKLR	HY/2011/03 HY/2011/03	2024-10-21 2024-10-21	Mid-Ebb Mid-Ebb	Fine Fine	IS(Mf)6 IS(Mf)6	14:57:07 14:56:51	1.0 1.0	Surface Surface	1 1	1 2	28.39 28.38	8.12 8.13	27.93 27.90	99.3 7.1 98.3 7.1	2.9 2.9	6.5 5.6
HKLR HKLR HKLR	HY/2011/03 HY/2011/03 HY/2011/03	2024-10-21 2024-10-21 2024-10-21	Mid-Ebb Mid-Ebb	Fine Fine Fine	IS(Mf)6 IS(Mf)6 IS7	14:56:59 14:56:41 15:06:02	2.2 2.2 1.0	Bottom Bottom Surface	3 3 1	1 2	28.36 28.32 28.39	8.13 8.13 8.13	28.03 28.03 27.93	97.3 7.0 95.9 6.9 99.0 7.1	3.4 3.4 2.6	6.2 5.4 5.2
HKLR HKLR	HY/2011/03 HY/2011/03	2024-10-21 2024-10-21	Mid-Ebb Mid-Ebb	Fine Fine	IS7	15:05:46 15:05:37	1.0 2.3	Surface Bottom	1 3	2	28.38 28.33	8.13 8.13	27.95 28.08	98.6 7.1 98.2 7.1	2.9 3.0	4.7 7.2
HKLR HKLR HKLR	HY/2011/03 HY/2011/03	2024-10-21 2024-10-21 2024-10-21	Mid-Ebb Mid-Ebb Mid-Ebb	Fine Fine Fine	IS7 IS8(N)	15:05:53 15:40:22 15:40:40	2.3 1.0 1.0	Surface Surface	3 1 1	2 1 2	28.36 28.38 28.39	8.13 8.11 8.12	28.05 27.93 27.91	98.4 7.1 96.2 6.9 96.8 7.0	3.0 3.0 2.9	5.9 6.1 6.7
HKLR	HY/2011/03	zuz4-10-21	iviia-Ebb	FINE	IS8(N)	15:40:40	1.0	Surface	1	L 2	28.39	8.12	27.91	7.0 م.مد	2.9	b./

Project Works	Date (yyyy-mm-dd)	Tide	Weather Condition	Station	Time	Depth, m	Level	Level_Code	Replicate	Temperature, °C	pH	Salinity, ppt	DO, %	DO, mg/L	Turbidity, NTU	SS, mg/L
HKLR HY/2011/0: HKLR HY/2011/0: HKLR HY/2011/0:	3 2024-10-21	Mid-Ebb Mid-Ebb Mid-Ebb	Fine Fine Fine	IS8(N) IS8(N) IS(Mf)9	15:40:31 15:40:13 15:15:53	3.0 3.0 1.0	Bottom Bottom Surface	3 3 1	1 2 1	28.36 28.30 28.39	8.10 8.10 8.12	28.04 28.09 27.97	96.3 95.8 98.3	6.9 6.9 7.1	3.3 3.4 2.8	7.5 8.2
HKLR HY/2011/0: HKLR HY/2011/0:	3 2024-10-21	Mid-Ebb Mid-Ebb	Fine Fine	IS(Mf)9 IS(Mf)9	15:15:35 15:15:43	1.0	Surface Bottom	1 3	2	28.38 28.36	8.13 8.12	27.96 28.11	97.8 97.7	7.0	2.8 3.0	7.7 4.6
HKLR HY/2011/0	3 2024-10-21	Mid-Ebb Mid-Ebb	Fine Fine	IS(Mf)9 IS10(N)	15:15:27 15:36:44	2.5 1.0	Bottom Surface	3 1	1	28.32 28.37	8.12 8.13	28.11 27.71	97.5 92.8	7.0 6.7	3.0 2.8	4.4 4.5
HKLR HY/2011/0: HKLR HY/2011/0: HKLR HY/2011/0:	3 2024-10-21	Mid-Ebb Mid-Ebb Mid-Ebb	Fine Fine Fine	IS10(N) IS10(N) IS10(N)	15:36:07 15:35:55 15:36:30	1.0 5.3 5.3	Surface Middle Middle	2 2	2 1 2	28.35 28.17 28.17	8.13 8.13 8.13	27.73 28.12 28.13	92.4 91.8 91.8	6.6 6.6 6.6	2.8 3.1 3.0	5.7 4.8 3.8
HKLR HY/2011/0: HKLR HY/2011/0:	3 2024-10-21	Mid-Ebb Mid-Ebb	Fine Fine	IS10(N) IS10(N)	15:36:21 15:35:42	9.6 9.6	Bottom Bottom	3 3	1 2	28.20 28.17	8.13 8.12	28.18 28.22	91.9 91.9	6.6	3.1 3.1	4.0 3.9
HKLR HY/2011/0	3 2024-10-21	Mid-Ebb Mid-Ebb	Fine Fine	SR3(N) SR3(N)	14:33:52 14:34:10	1.0	Surface Surface	1	1 2	28.38 28.39	8.12 8.12	27.92 27.94	97.7 99.3	7.0 7.1	3.0	4.9 4.6
HKLR HY/2011/0: HKLR HY/2011/0: HKLR HY/2011/0:	3 2024-10-21	Mid-Ebb Mid-Ebb Mid-Ebb	Fine Fine Fine	SR3(N) SR3(N) SR4(N3)	14:33:57 14:33:42 15:30:46	2.4 2.4 1.0	Bottom Bottom Surface	3 3 1	2	28.38 28.35 28.36	8.12 8.12 8.12	27.96 27.99 27.94	97.3 95.9 96.3	7.0 6.9 6.9	3.1 3.3 2.8	6.1 6.2 4.8
HKLR HY/2011/0: HKLR HY/2011/0:	3 2024-10-21	Mid-Ebb Mid-Ebb	Fine Fine	SR4(N3) SR4(N3)	15:30:32 15:30:39	1.0	Surface Bottom	1 3	2	28.37 28.34	8.11 8.11	27.93 28.06	95.7 95.5	6.9	2.9	6.0 4.0
HKLR HY/2011/0	3 2024-10-21	Mid-Ebb Mid-Ebb	Fine Fine	SR4(N3) SR5(N)	15:30:21 15:27:26	2.8	Bottom Surface	3	1	28.34 28.35	8.10 8.13	28.07 27.74	94.5 93.1	6.8	3.1 2.8	5.7 3.8
HKLR HY/2011/0 HKLR HY/2011/0 HKLR HY/2011/0	3 2024-10-21	Mid-Ebb Mid-Ebb Mid-Ebb	Fine Fine Fine	SR5(N) SR5(N) SR5(N)	15:26:46 15:27:14 15:26:35	1.0 4.6 4.6	Surface Middle Middle	2 2	1 2	28.27 28.19 28.18	8.13 8.13 8.13	27.77 28.05 28.06	92.5 92.0 91.6	6.7 6.6 6.6	2.8 3.0 3.0	4.1 4.0 3.1
HKLR HY/2011/0: HKLR HY/2011/0:	3 2024-10-21 3 2024-10-21	Mid-Ebb Mid-Ebb	Fine Fine	SR5(N) SR5(N)	15:26:24 15:27:03	8.2 8.2	Bottom Bottom	3	1 2	28.19 28.19	8.13 8.12	28.23 28.23	91.5 92.1	6.6 6.6	3.5 3.5	4.6 4.0
HKLR HY/2011/0 HKLR HY/2011/0 HKLR HY/2011/0	3 2024-10-21	Mid-Ebb Mid-Ebb Mid-Ebb	Fine Fine Fine	SR10A(N) SR10A(N) SR10A(N)	16:27:34 16:26:45 16:26:30	1.0	Surface Surface Middle	1 1 2	2	28.30 28.29 28.17	8.13 8.14 8.13	28.44 28.43 28.74	92.6 92.4 90.8	6.6 6.6	2.4 2.3 2.7	6.5 5.1 4.8
HKLR HY/2011/0: HKLR HY/2011/0: HKLR HY/2011/0:	3 2024-10-21	Mid-Ebb Mid-Ebb	Fine Fine	SR10A(N) SR10A(N)	16:27:13 16:26:18	6.6 6.6 12.1	Middle Bottom	2 3	2	28.17 28.18	8.13 8.14	28.72 28.74	90.2 91.2	6.5	2.7 2.9	5.2 5.9
HKLR HY/2011/0: HKLR HY/2011/0:	3 2024-10-21	Mid-Ebb Mid-Ebb	Fine Fine	SR10A(N) SR10B(N2)	16:27:03 16:39:39	12.1 1.0	Bottom Surface	3 1	2	28.18 28.30	8.13 8.13	28.72 28.48	90.5 91.4	6.5 6.5	2.9 2.3	6.0 4.6
HKLR HY/2011/0: HKLR HY/2011/0: HKLR HY/2011/0:	3 2024-10-21	Mid-Ebb Mid-Ebb Mid-Ebb	Fine Fine Fine	SR10B(N2) SR10B(N2) SR10B(N2)	16:39:02 16:39:27 16:38:50	1.0 3.7 3.7	Surface Middle Middle	2 2	2 1 2	28.29 28.21 28.22	8.13 8.13 8.13	28.46 28.61 28.61	91.6 90.6 90.7	6.5 6.5	2.3 2.6 2.5	5.1 5.8 5.1
HKLR HY/2011/0 HKLR HY/2011/0	3 2024-10-21	Mid-Ebb Mid-Ebb	Fine Fine	SR10B(N2) SR10B(N2)	16:38:40 16:39:15	6.4	Bottom Bottom	3 3	1 2	28.23 28.21	8.13 8.12	28.66 28.65	91.1 90.8	6.5	2.8	5.4 6.3
HKLR HY/2011/0	3 2024-10-21 3 2024-10-21	Mid-Ebb Mid-Ebb	Fine Fine	CS2(A) CS2(A)	14:31:27 14:30:55	1.0 1.0	Surface Surface	1	2	28.21 28.17	8.13 8.13	27.86 27.92	94.9 95.1	6.8	2.7	3.9 4.5
HKLR HY/2011/0: HKLR HY/2011/0: HKLR HY/2011/0:	3 2024-10-21	Mid-Ebb Mid-Ebb Mid-Ebb	Fine Fine Fine	CS2(A) CS2(A) CS2(A)	14:31:17 14:30:45 14:30:34	3.4 3.4 5.7	Middle Middle Bottom	2 2 3	1 2 1	28.09 28.09 28.09	8.13 8.13 8.12	28.19 28.20 28.40	93.2 93.1 92.3	6.7 6.7	3.1 3.2 3.4	4.1 4.6 4.2
HKLR HY/2011/0: HKLR HY/2011/0:	3 2024-10-21 3 2024-10-21	Mid-Ebb Mid-Ebb	Fine Fine	CS2(A) CS(Mf)5	14:31:08 16:22:11	5.7 1	Bottom Surface	3	2	28.11 28.33	8.13 8.12	28.35 28.11	92.6 91.5	6.7 6.6	3.4 2.4	4.2 3.7
HKLR HY/2011/0: HKLR HY/2011/0:	3 2024-10-21	Mid-Ebb Mid-Ebb	Fine Fine	CS(Mf)5 CS(Mf)5	16:22:49	6.3	Surface Middle	2	1	28.33 27.93 27.93	8.12 8.07	28.11 28.72 28.73	92.1 89.4 89.3	6.6 6.4	2.3 2.8 2.7	3.2 4.9 4.1
HKLR HY/2011/0: HKLR HY/2011/0: HKLR HY/2011/0:	3 2024-10-21	Mid-Ebb Mid-Ebb Mid-Ebb	Fine Fine Fine	CS(Mf)5 CS(Mf)5 CS(Mf)5	16:21:57 16:22:26 16:21:40	6.3 11.5 11.5	Middle Bottom Bottom	3 3	2 1 2	27.93 27.92 27.91	8.07 8.07	28.73 28.03 28.73	89.3 88.8 88.8	6.4 6.4	2.7 3.0 2.9	4.1 5.0 3.6
HKLR HY/2011/0 HKLR HY/2011/0	3 2024-10-21 3 2024-10-21	Mid-Flood Mid-Flood	Fine Fine	ISS ISS	10:40:11 10:39:22	1	Surface Surface	1 1	1 2	28.26 28.29	8.12 8.13	28.00 27.98	92.0 93.9	6.6 6.7	2.9 2.8	5.0 6.3
HKLR HY/2011/0: HKLR HY/2011/0: HKLR HY/2011/0:	3 2024-10-21	Mid-Flood Mid-Flood	Fine Fine Fine	ISS ISS	10:39:09 10:39:59 10:39:36	4.2 4.2 7.4	Middle Middle Bottom	2 2 3	1 2 1	28.02 28.01 27.93	8.09 8.08 8.08	28.35 28.37 28.45	90.3 90.4 89.6	6.5 6.5 6.4	3.0 3.1 3.2	6.0 5.6 2.9
HKLR HY/2011/0: HKLR HY/2011/0:	3 2024-10-21	Mid-Flood Mid-Flood	Fine Fine	ISS IS(Mf)6	10:39:36	7.4	Bottom Surface	3	2	28.01 28.33	8.09 8.13	28.42 27.99	89.7 95.3	6.4	3.3 2.7	3.2 6.0
HKLR HY/2011/0 HKLR HY/2011/0	3 2024-10-21 3 2024-10-21	Mid-Flood Mid-Flood	Fine Fine	IS(Mf)6 IS(Mf)6	10:29:54 10:29:21	1.0 2.2	Surface Bottom	1 3	2	28.35 28.28	8.14 8.12	27.98 28.12	95.7 94.9	6.8 6.8	2.7 2.9	5.3 4.3
HKLR HY/2011/0: HKLR HY/2011/0: HKLR HY/2011/0:	3 2024-10-21	Mid-Flood Mid-Flood Mid-Flood	Fine Fine Fine	IS(Mf)6 IS7 IS7	10:29:44 10:20:49 10:20:33	2.2 1.0 1.0	Surface Surface	3 1 1	2 1 2	28.30 28.36 28.33	8.13 8.13 8.13	28.09 27.97 28.01	95.1 95.1 94.7	6.8 6.8 6.8	2.9 2.5 2.6	5.1 4.4 5.3
HKLR HY/2011/0: HKLR HY/2011/0:	3 2024-10-21	Mid-Flood Mid-Flood	Fine Fine	IS7 IS7	10:20:41	2.3	Bottom Bottom	3 3	1 2	28.31 28.29	8.12 8.12	28.07 28.09	94.7	6.8	3.0	4.3 5.2
HKLR HY/2011/0	3 2024-10-21	Mid-Flood Mid-Flood	Fine Fine	IS8(N) IS8(N)	09:46:39 09:48:37	1 1	Surface Surface	1	2	28.35 28.30	8.11 8.11	27.95 27.98	94.8 95.7	6.8	2.6	3.4 4.0
HKLR HY/2011/0: HKLR HY/2011/0: HKLR HY/2011/0:	3 2024-10-21	Mid-Flood Mid-Flood Mid-Flood	Fine Fine Fine	IS8(N) IS8(N) IS(Mf)9	09:46:47 09:46:28 10:10:23	3.1 3.1 1.0	Bottom Bottom Surface	3 3 1	1 2 1	28.26 28.23 28.35	8.11 8.12 8.13	28.18 28.21 27.97	94.5 93.4 94.8	6.8 6.7 6.8	2.9 2.9 2.6	4.1 5.0 4.0
HKLR HY/2011/0	3 2024-10-21 3 2024-10-21	Mid-Flood Mid-Flood	Fine Fine	IS(Mf)9 IS(Mf)9	10:10:38 10:10:29	1.0 2.5	Surface Bottom	1 3	2	28.37 28.33	8.13 8.12	27.96 28.09	95.2 94.2	6.8 6.7	2.5 3.0	4.1 5.2
HKLR HY/2011/0 HKLR HY/2011/0 HKLR HY/2011/0	3 2024-10-21	Mid-Flood Mid-Flood Mid-Flood	Fine Fine Fine	IS(Mf)9 IS10(N) IS10(N)	10:10:13 10:21:38 10:20:58	2.5 1.0 1.0	Surface Surface	3 1 1	2 1 2	28.25 28.19 28.15	8.12 8.13 8.13	28.08 27.95 27.96	93.5 93.4 93.0	6.7 6.7	3.0 2.6 2.5	4.0 5.3 5.0
HKLR HY/2011/0: HKLR HY/2011/0:	3 2024-10-21	Mid-Flood Mid-Flood	Fine Fine	IS10(N) IS10(N)	10:21:22	5.5	Middle Middle	2 2	1 2	28.09 28.08	8.12 8.12	28.28 28.28	91.3 91.4	6.6	2.9 2.9	6.1 6.3
HKLR HY/2011/0	3 2024-10-21	Mid-Flood Mid-Flood	Fine Fine	IS10(N) IS10(N)	10:21:12 10:20:32	9.9 9.9	Bottom Bottom	3	2	28.10 28.10	8.12 8.13	28.26 28.30	91.6 91.7	6.6	3.2 3.2	6.8 5.1
HKLR HY/2011/0: HKLR HY/2011/0: HKLR HY/2011/0:	3 2024-10-21	Mid-Flood Mid-Flood Mid-Flood	Fine Fine Fine	SR3(N) SR3(N) SR3(N)	10:54:59 10:55:16 10:55:06	1.0 1.0 2.4	Surface Surface Bottom	1 1 3	2	28.30 28.32 28.28	8.12 8.13 8.12	27.99 27.98 28.10	92.6 93.5 92.2	6.6 6.7 6.6	3.0 2.8 3.2	4.5 6.3 6.4
HKLR HY/2011/0: HKLR HY/2011/0:	3 2024-10-21 3 2024-10-21	Mid-Flood Mid-Flood	Fine Fine	SR3(N) SR4(N3)	10:54:50 09:56:17	2.4 1.0	Bottom Surface	3	2	28.23 28.33	8.11 8.12	28.12 27.95	91.3 94.4	6.5 6.8	3.3 2.4	6.7 6.2
HKLR HY/2011/0: HKLR HY/2011/0: HKLR HY/2011/0:	3 2024-10-21	Mid-Flood Mid-Flood Mid-Flood	Fine Fine Fine	SR4(N3) SR4(N3) SR4(N3)	09:55:58 09:56:07 09:55:48	1.0 2.8 2.8	Surface Bottom Bottom	3	1	28.28 28.25 28.21	8.12 8.10 8.11	27.96 28.16 28.22	94.5 94.1 94.4	6.8 6.7 6.7	2.3 2.6 2.6	5.2 5.3 5.5
HKLR HY/2011/0: HKLR HY/2011/0:	3 2024-10-21	Mid-Flood Mid-Flood	Fine Fine	SR5(N) SR5(N)	10:29:24 10:28:42	1.0	Surface Surface	1 1	1 2	28.18 28.18	8.13 8.13	27.99 27.99	91.6 91.8	6.6	2.7 2.6	5.4 5.4
HKLR HY/2011/0 HKLR HY/2011/0	3 2024-10-21 3 2024-10-21	Mid-Flood Mid-Flood	Fine Fine	SR5(N) SR5(N)	10:29:09 10:28:29	4.7 4.7	Middle Middle	2 2	2	28.13 28.11	8.12 8.12	28.23 28.24	90.8 91.1	6.5 6.5	2.8 2.8	5.4 4.1
HKLR HY/2011/0: HKLR HY/2011/0: HKLR HY/2011/0:	3 2024-10-21	Mid-Flood Mid-Flood Mid-Flood	Fine Fine Fine	SR5(N) SR5(N) SR10A(N)	10:28:59 10:28:17 09:23:50	8.3 8.3 1.0	Bottom Bottom Surface	3 3 1	1 2 1	28.12 28.10 28.29	8.12 8.12 8.11	28.29 28.29 28.23	91.2 91.5 91.3	6.5 6.6 6.5	3.3 3.2 2.2	4.6 5.2 4.0
HKLR HY/2011/0	3 2024-10-21 3 2024-10-21	Mid-Flood Mid-Flood	Fine Fine	SR10A(N) SR10A(N)	09:23:05 09:22:48	1.0 6.5	Surface Middle	1 2	2	28.30 28.15	8.11 8.09	28.25 28.56	91.2 90.0	6.5 6.5	2.3 2.5	4.7 4.0
HKLR HY/2011/0 HKLR HY/2011/0 HKLR HY/2011/0	3 2024-10-21	Mid-Flood Mid-Flood Mid-Flood	Fine Fine Fine	SR10A(N) SR10A(N) SR10A(N)	09:23:33 09:22:38 09:23:23	6.5 11.9 11.9	Middle Bottom Bottom	3 3	2 1 2	28.14 28.16 28.16	8.10 8.10 8.10	28.55 28.58 28.59	89.6 90.5 90.1	6.4 6.5 6.4	2.4 2.8 2.8	4.8 4.8 4.6
HKLR HY/2011/0: HKLR HY/2011/0: HKLR HY/2011/0:	3 2024-10-21	Mid-Flood Mid-Flood Mid-Flood	Fine Fine Fine	SR10A(N) SR10B(N2) SR10B(N2)	09:23:23 09:12:38 09:11:57	11.9 1.0 1.0	Surface Surface	1 1	1 2	28.16 28.31 28.32	8.10 8.10 8.09	28.59 28.25 28.23	90.1 95.0 95.7	6.4 6.8 6.9	2.8 2.3 2.4	4.6 3.4 4.7
HKLR HY/2011/0 HKLR HY/2011/0	3 2024-10-21 3 2024-10-21	Mid-Flood Mid-Flood	Fine Fine	SR10B(N2) SR10B(N2)	09:12:24 09:11:39	3.8 3.8	Middle Middle	2 2	1 2	28.20 28.18	8.10 8.08	28.40 28.46	91.7 92.9	6.6 6.7	2.5 2.6	3.2 4.3
HKLR HY/2011/0: HKLR HY/2011/0: HKLR HY/2011/0:	3 2024-10-21	Mid-Flood Mid-Flood Mid-Flood	Fine Fine Fine	SR10B(N2) SR10B(N2) CS2(A)	09:12:11 09:11:28 11:30:24	6.5 6.5 1.0	Bottom Bottom Surface	3 3 1	1 2 1	28.19 28.14 28.10	8.09 8.08 8.15	28.56 28.60 28.01	90.9 91.2 92.7	6.5 6.4 6.7	2.8 2.7 3.1	6.7 5.8 4.4
HKLR HY/2011/0: HKLR HY/2011/0:	3 2024-10-21 3 2024-10-21	Mid-Flood Mid-Flood	Fine Fine	CS2(A) CS2(A)	11:31:09 11:30:58	1.0 3.3	Surface Middle	1 2	2	28.10 28.05	8.14 8.14	28.00 28.20	92.9 91.8	6.7 6.6	3.2 3.4	5.4 3.6
HKLR HY/2011/0: HKLR HY/2011/0:	3 2024-10-21	Mid-Flood Mid-Flood	Fine Fine	CS2(A) CS2(A)	11:30:12	3.3 5.6	Middle Bottom	3	1	28.05 28.03	8.15 8.14	28.20 28.34	91.5 91.0	6.6	3.4 3.8	3.5 4.9
HKLR HY/2011/0: HKLR HY/2011/0: HKLR HY/2011/0:	3 2024-10-21	Mid-Flood Mid-Flood	Fine Fine Fine	CS2(A) CS(Mf)5 CS(Mf)5	11:30:01 09:05:44 09:05:00	5.6 1.0 1.0	Surface Surface	3 1 1	2 1 2	28.02 28.30 28.28	8.15 8.11 8.10	28.34 28.03 28.07	90.9 93.5 93.0	6.5 6.6 6.7	3.6 2.4 2.5	3.6 5.6 4.3
HKLR HY/2011/0	3 2024-10-21 3 2024-10-21	Mid-Flood Mid-Flood	Fine Fine	CS(Mf)5 CS(Mf)5	09:05:28 09:04:46	6.2 6.2	Middle Middle	2 2	1 2	28.04 28.06	8.09 8.08	28.45 28.44	91.2 91.8	6.5 6.6	2.7 2.8	5.2 4.0
HKLR HY/2011/0: HKLR HY/2011/0: HKLR HY/2011/0:	3 2024-10-21	Mid-Flood Mid-Flood Mid-Ebb	Fine Fine Fine	CS(Mf)5 CS(Mf)5 IS5	09:04:36 09:05:16 5:14	11.4 11.4 1.0	Bottom Bottom Surface	3 3 1	1 2 1	28.07 28.02 28.40	8.08 8.08 8.07	28.49 28.51 28.25	90.8 90.9 88.5	6.4 6.5 6.1	3.1 3.0 2.4	5.0 5.4 4.1
HKLR HY/2011/0: HKLR HY/2011/0: HKLR HY/2011/0:	3 2024-10-23	Mid-Ebb Mid-Ebb Mid-Ebb	Fine Fine Fine	ISS ISS	5:14 5:13 5:14	1.0 1.0 4.3	Surface Surface Middle	1 1 2	2	28.45 28.12	8.07 8.07 8.04	28.25 28.25 28.42	90.4 87.1	6.1 6.2 6.0	2.4 2.4 2.6	4.1 5.1 4.3
HKLR HY/2011/0: HKLR HY/2011/0:	3 2024-10-23 3 2024-10-23	Mid-Ebb Mid-Ebb	Fine Fine	ISS ISS	5:13 5:13	4.3 7.5	Middle Bottom	2 3	2	28.12 28.08	8.05 8.04	28.42 28.47	88.4 87.5	6.1 6.1	2.3 3.0	5.0 5.0
HKLR HY/2011/0: HKLR HY/2011/0: HKLR HY/2011/0:	3 2024-10-23	Mid-Ebb Mid-Ebb Mid-Ebb	Fine Fine Fine	ISS IS(Mf)6 IS(Mf)6	5:13 5:04 5:04	7.5 1.0 1.0	Surface Surface	3 1	2 1 2	28.11 28.55 28.58	8.05 8.07 8.08	28.45 28.20 28.18	91.9 92.3	6.1 6.3 6.4	3.0 2.2 2.2	4.7 4.5 4.5
HKLR HY/2011/0: HKLR HY/2011/0:	3 2024-10-23 3 2024-10-23	Mid-Ebb Mid-Ebb	Fine Fine	IS(Mf)6 IS(Mf)6	5:03 5:04	2.3 2.3	Bottom Bottom	3 3	1 2	28.40 28.45	8.07 8.07	28.30 28.27	91.6 91.7	6.3 6.3	2.3 2.4	6.0 5.4
HKLR HY/2011/0	3 2024-10-23 3 2024-10-23	Mid-Ebb Mid-Ebb	Fine Fine	IS7 IS7	4:54 4:54	1.0 1.0	Surface Surface	1	1 2	28.59 28.52	8.07 8.07	28.17 28.23	91.9 91.4	6.3	2.0 2.1	4.2 3.1
HKLR HY/2011/0 HKLR HY/2011/0 HKLR HY/2011/0	3 2024-10-23	Mid-Ebb Mid-Ebb Mid-Ebb	Fine Fine Fine	IS7 IS7 IS8(N)	4:54 4:54 4:18	2.3 2.3 1.0	Bottom Bottom Surface	3 3 1	1 2 1	28.49 28.44 28.63	8.06 8.06	28.24 28.27 28.14	91.3 91.5 91.7	6.3 6.3	2.4 2.4 2.3	3.3 4.9 5.0
HKLR HY/2011/0. HKLR HY/2011/0.	3 2024-10-23 3 2024-10-23	Mid-Ebb Mid-Ebb	Fine Fine	IS8(N) IS8(N)	4:19 4:18	1.0 3.0	Surface Surface Bottom	1 1 3	2	28.51 28.40	8.06 8.06	28.20 28.30	91.8 91.1	6.3 6.3	2.5 2.6	5.5 4.5
HKLR HY/2011/0		Mid-Ebb	Fine	IS8(N)	4:18	3.0	Bottom	3	2	28.32	8.06	28.34	90.5	6.3	2.6	4.4

Project Works	Date (yyyy-mm-dd)	Tide	Weather Condition	Station	Time	Depth, m	Level	Level_Code	Replicate	Temperature, °C	pH	Salinity, ppt	DO, %	DO, mg/L	Turbidity, NTU	SS, mg/L
HKLR HY/2011/03 HKLR HY/2011/03 HKLR HY/2011/03	2024-10-23 2024-10-23 2024-10-23	Mid-Ebb Mid-Ebb Mid-Ebb	Fine Fine Fine	IS(Mf)9 IS(Mf)9 IS(Mf)9	4:44 4:44 4:44	1.0 1.0 2.6	Surface Surface Bottom	1 1 3	1 2 1	28.50 28.57 28.49	8.07 8.07 8.06	28.22 28.18 28.25	91.1 91.5 90.7	6.3 6.3	2.3 2.1 2.6	4.2 4.4 5.8
HKLR HY/2011/03 HKLR HY/2011/03	2024-10-23 2024-10-23 2024-10-23	Mid-Ebb Mid-Ebb	Fine Fine	IS(Mf)9 IS10(N)	4:44 4:48	2.6 1.0	Bottom Surface	3	2	28.35 28.32	8.06 8.14	28.28 28.15	90.5 92.9	6.3 7.0	2.6 2.3	4.6 4.5
HKLR HY/2011/03 HKLR HY/2011/03	2024-10-23 2024-10-23	Mid-Ebb Mid-Ebb	Fine Fine	IS10(N) IS10(N)	4:49 4:49	1.0 5.3	Surface Middle	1 2	1	28.35 28.20	8.13 8.11	28.15 28.49	93.4 91.1	7.0 6.8	2.4 2.9	4.6 6.7
HKLR HY/2011/03 HKLR HY/2011/03 HKLR HY/2011/03	2024-10-23 2024-10-23 2024-10-23	Mid-Ebb Mid-Ebb Mid-Ebb	Fine Fine Fine	IS10(N) IS10(N) IS10(N)	4:48 4:48 4:48	5.3 9.6 9.6	Middle Bottom Bottom	3	2 1 2	28.21 28.24 28.21	8.12 8.11 8.12	28.47 28.53 28.53	91.7 91.7 91.8	6.8 6.8 6.8	3.0 3.3 3.2	4.2 5.0 4.8
HKLR HY/2011/03 HKLR HY/2011/03	2024-10-23 2024-10-23	Mid-Ebb Mid-Ebb	Fine Fine	SR3(N) SR3(N)	5:26 5:26	1.0	Surface Surface	1 1	1 2	28.48 28.49	8.08 8.07	28.23 28.23	90.5 89.9	6.2	2.6	4.2 5.1
HKLR HY/2011/03 HKLR HY/2011/03	2024-10-23 2024-10-23	Mid-Ebb Mid-Ebb	Fine Fine	SR3(N) SR3(N)	5:26 5:26	2.3 2.3	Bottom Bottom	3	1 2	28.43 28.37	8.07 8.06	28.29 28.30	89.7 89.0	6.2	3.0	4.1
HKLR HY/2011/03 HKLR HY/2011/03 HKLR HY/2011/03	2024-10-23 2024-10-23 2024-10-23	Mid-Ebb Mid-Ebb Mid-Ebb	Fine Fine Fine	SR4(N3) SR4(N3) SR4(N3)	4:29 4:29 4:29	1.0 1.0 2.9	Surface Surface Bottom	1 1 3	1 2 1	28.44 28.56 28.41	8.06 8.06 8.05	28.22 28.17 28.28	91.0 91.2 90.5	6.3 6.3	2.1 2.1 2.2	4.3 5.8 4.7
HKLR HY/2011/03 HKLR HY/2011/03	2024-10-23 2024-10-23	Mid-Ebb Mid-Ebb	Fine Fine	SR4(N3) SR5(N)	4:28 5:00	2.9	Bottom Surface	3	2	28.29 28.31	8.06 8.13	28.35 28.17	90.9 91.0	6.3	2.2	5.5
HKLR HY/2011/03 HKLR HY/2011/03	2024-10-23 2024-10-23	Mid-Ebb Mid-Ebb	Fine Fine	SR5(N) SR5(N)	4:59 4:59	1.0 4.5	Surface Middle	1 2	1	28.31 28.23	8.13 8.11	28.16 28.45	91.2 90.5	6.8	2.3	4.5 4.2
HKLR HY/2011/03 HKLR HY/2011/03 HKLR HY/2011/03	2024-10-23 2024-10-23 2024-10-23	Mid-Ebb Mid-Ebb Mid-Ebb	Fine Fine Fine	SR5(N) SR5(N) SR5(N)	5:00 4:59 5:00	4.5 7.9 7.9	Middle Bottom Bottom	3 3	1 2	28.23 28.18 28.20	8.11 8.11 8.11	28.44 28.57 28.56	90.1 90.9 90.5	6.7 6.8 6.7	2.8 3.0 3.2	5.4 4.2 4.4
HKLR HY/2011/03 HKLR HY/2011/03	2024-10-23 2024-10-23	Mid-Ebb Mid-Ebb	Fine Fine	SR10A(N) SR10A(N)	3:52 3:51	1.0	Surface Surface	1	1 2	28.42 28.48	8.10 8.11	28.45 28.40	91.0 90.4	6.8 6.7	2.0 2.0	5.1 3.7
HKLR HY/2011/03 HKLR HY/2011/03 HKLR HY/2011/03	2024-10-23 2024-10-23 2024-10-23	Mid-Ebb Mid-Ebb Mid-Ebb	Fine Fine Fine	SR10A(N) SR10A(N)	3:51 3:52 3:51	6.4	Middle Middle	2	2	28.29 28.29 28.29	8.08 8.08	28.76 28.76 28.80	89.3 89.0 89.9	6.6 6.6 6.7	2.2 2.1 2.6	5.0 4.9 5.0
HKLR HY/2011/03 HKLR HY/2011/03 HKLR HY/2011/03	2024-10-23 2024-10-23 2024-10-23	Mid-Ebb Mid-Ebb	Fine Fine	SR10A(N) SR10A(N) SR10B(N2)	3:52 3:42	11.7 11.7 1.0	Bottom Bottom Surface	3 1	2	28.34 28.50	8.08 8.10	28.80 28.40	89.6 95.9	6.6 7.1	2.5 2.1	4.6 5.6
HKLR HY/2011/03 HKLR HY/2011/03	2024-10-23 2024-10-23	Mid-Ebb Mid-Ebb	Fine Fine	SR10B(N2) SR10B(N2)	3:41 3:41	1.0	Surface Middle	1 2	2	28.51 28.36	8.07 8.06	28.40 28.65	95.1 93.0	7.1 6.9	2.1 2.2	4.5 4.1
HKLR HY/2011/03 HKLR HY/2011/03 HKLR HY/2011/03	2024-10-23 2024-10-23 2024-10-23	Mid-Ebb Mid-Ebb Mid-Ebb	Fine Fine Fine	SR10B(N2) SR10B(N2) SR10B(N2)	3:42 3:41 3:42	3.8 6.6 6.6	Middle Bottom Bottom	3	2 1 2	28.38 28.30 28.32	8.07 8.06 8.07	28.53 28.79 28.76	91.6 90.7 90.7	6.8 6.5 6.7	2.3 2.4 2.5	4.3 3.8 4.1
HKLR HY/2011/03 HKLR HY/2011/03	2024-10-23 2024-10-23 2024-10-23	Mid-Ebb Mid-Ebb	Fine Fine	CS2(A)	5:52 5:51	1.0	Surface Surface	1	1 2	28.25 28.24	8.14 8.15	28.02 28.07	92.4 91.9	6.9	2.8 2.9	4.5 5.1
HKLR HY/2011/03 HKLR HY/2011/03	2024-10-23 2024-10-23	Mid-Ebb Mid-Ebb	Fine Fine	CS2(A) CS2(A)	5:52 5:51	3.3 3.3	Middle Middle	2	1 2	28.19 28.20	8.13 8.14	28.24 28.27	91.4 90.9	6.8 6.8	3.0 3.2	5.1 4.6
HKLR HY/2011/03 HKLR HY/2011/03 HKLR HY/2011/03	2024-10-23 2024-10-23 2024-10-23	Mid-Ebb Mid-Ebb Mid-Ebb	Fine Fine Fine	CS2(A) CS2(A) CS(Mf)5	5:51 5:51 3:46	5.6 5.6 1	Bottom Bottom Surface	3 3 1	1 2 1	28.15 28.16 28.54	8.14 8.13 8.06	28.44 28.44 28.21	91.5 91.2 89.6	6.8 6.8	3.5 3.7 1.9	3.8 5.3 3.6
HKLR HY/2011/03 HKLR HY/2011/03	2024-10-23 2024-10-23	Mid-Ebb Mid-Ebb	Fine Fine	CS(Mf)5 CS(Mf)5	3:46 3:46	6.1	Surface Middle	1 2	2	28.48 28.12	8.05 8.04	28.26 28.47	89.1 87.5	6.2 6.1	2.0 2.2	3.6 4.8
HKLR HY/2011/03 HKLR HY/2011/03	2024-10-23 2024-10-23	Mid-Ebb Mid-Ebb	Fine Fine	CS(Mf)5 CS(Mf)5	3:45 3:45	6.1 11.1	Middle Bottom	2	1	28.13 28.13	8.03 8.03	28.47 28.50	87.7 87.3	6.1 5.9	2.2	4.2 3.3
HKLR HY/2011/03 HKLR HY/2011/03 HKLR HY/2011/03	2024-10-23 2024-10-23 2024-10-23	Mid-Ebb Mid-Flood Mid-Flood	Fine Fine Fine	CS(Mf)5 IS5 IS5	3:46 16:10 16:10	11.1 1 1	Surface Surface	3 1 1	2 1 2	28.13 28.60 28.45	8.04 8.07 8.07	28.49 28.16 28.23	87.8 91.7 90.7	6.1 6.3 6.3	2.4 2.7 2.6	3.4 5.9 3.7
HKLR HY/2011/03 HKLR HY/2011/03	2024-10-23 2024-10-23	Mid-Flood Mid-Flood	Fine Fine	IS5 IS5	16:09 16:10	4.2 4.2	Middle Middle	2	1 2	28.22 28.24	8.06 8.06	28.36 28.36	89.9 89.8	6.3 6.2	2.9 2.9	6.9 3.7
HKLR HY/2011/03 HKLR HY/2011/03	2024-10-23 2024-10-23	Mid-Flood Mid-Flood	Fine Fine	IS5 IS5	16:09 16:10	7.4	Bottom Bottom	3	2	28.21 28.22	8.05 8.05	28.39 28.38	90.0	6.3	3.0	4.0 3.4
HKLR HY/2011/03 HKLR HY/2011/03 HKLR HY/2011/03	2024-10-23 2024-10-23 2024-10-23	Mid-Flood Mid-Flood Mid-Flood	Fine Fine Fine	IS(Mf)6 IS(Mf)6 IS(Mf)6	16:19 16:20 16:19	1.0 1.0 2.2	Surface Surface Bottom	1 1 3	1 2 1	28.56 28.60 28.53	8.08 8.07 8.08	28.16 28.16 28.23	93.2 93.8 92.8	6.5 6.5 6.4	2.3 2.3 2.6	3.4 4.3 3.4
HKLR HY/2011/03 HKLR HY/2011/03	2024-10-23 2024-10-23	Mid-Flood Mid-Flood	Fine Fine	IS(Mf)6 IS7	16:19 16:28	2.2 1.0	Bottom Surface	3	2	28.48 28.57	8.08 8.08	28.26 28.17	91.7 93.8	6.4 6.5	2.7 2.4	3.7 3.4
HKLR HY/2011/03 HKLR HY/2011/03 HKLR HY/2011/03	2024-10-23 2024-10-23 2024-10-23	Mid-Flood Mid-Flood Mid-Flood	Fine Fine Fine	IS7 IS7 IS7	16:28 16:28 16:28	1.0 2.3 2.3	Surface Bottom Bottom	1 3 3	2 1 2	28.56 28.51 28.50	8.08 8.08	28.19 28.26 28.27	93.6 93.5 93.4	6.5 6.5	2.6 2.6 2.7	3.5 3.2 3.2
HKLR HY/2011/03 HKLR HY/2011/03	2024-10-23 2024-10-23 2024-10-23	Mid-Flood Mid-Flood	Fine Fine	IS8(N) IS8(N)	17:00 17:00	1 1	Surface Surface	1 1	1 2	28.50 28.54 28.52	8.08 8.06 8.07	28.18 28.19	92.3 92.6	6.4	2.7	3.2 3.0 3.5
HKLR HY/2011/03 HKLR HY/2011/03	2024-10-23 2024-10-23	Mid-Flood Mid-Flood	Fine Fine	IS8(N) IS8(N)	17:00 17:00	2.9 2.9	Bottom Bottom	3	1 2	28.52 28.41	8.06 8.06	28.23 28.28	92.3 91.7	6.4 6.4	3.0 3.1	4.0 4.8
HKLR HY/2011/03 HKLR HY/2011/03 HKLR HY/2011/03	2024-10-23 2024-10-23 2024-10-23	Mid-Flood Mid-Flood Mid-Flood	Fine Fine Fine	IS(Mf)9 IS(Mf)9 IS(Mf)9	16:38 16:38 16:38	1.0 1.0 2.6	Surface Surface Bottom	1 1 3	2	28.55 28.54 28.50	8.07 8.08 8.07	28.20 28.20 28.27	93.5 93.1 93.0	6.5 6.5	2.4 2.5 2.8	4.3 4.1 4.0
HKLR HY/2011/03 HKLR HY/2011/03	2024-10-23 2024-10-23	Mid-Flood Mid-Flood	Fine Fine	IS(Mf)9 IS10(N)	16:38 17:00	2.6	Bottom Surface	3	2	28.45 28.57	8.07 8.12	28.28 28.10	93.1 91.0	6.5	2.7	4.3 5.1
HKLR HY/2011/03 HKLR HY/2011/03	2024-10-23 2024-10-23	Mid-Flood Mid-Flood	Fine Fine	IS10(N) IS10(N)	17:01 17:01	1.0 5.3	Surface Middle Middle	2	2	28.60 28.31	8.12 8.10	28.08 28.53	91.6 90.7	6.8	2.6	4.0 3.5
HKLR HY/2011/03 HKLR HY/2011/03 HKLR HY/2011/03	2024-10-23 2024-10-23 2024-10-23	Mid-Flood Mid-Flood Mid-Flood	Fine Fine Fine	IS10(N) IS10(N) IS10(N)	17:00 17:01 17:00	5.3 9.5 9.5	Bottom Bottom	3 3	2 1 2	28.30 28.31 28.29	8.10 8.10 8.10	28.54 28.58 28.61	90.3 90.2 90.4	6.7 6.7	2.9 3.2 3.1	8.2 3.5 3.8
HKLR HY/2011/03 HKLR HY/2011/03	2024-10-23 2024-10-23	Mid-Flood Mid-Flood	Fine Fine	SR3(N) SR3(N)	15:55 15:55	1.0 1.0	Surface Surface	1 1	1 2	28.55 28.59	8.07 8.07	28.18 28.16	92.3 93.9	6.4 6.5	2.9 2.9	3.9 4.6
HKLR HY/2011/03 HKLR HY/2011/03 HKLR HY/2011/03	2024-10-23 2024-10-23 2024-10-23	Mid-Flood Mid-Flood Mid-Flood	Fine Fine Fine	SR3(N) SR3(N) SR4(N3)	15:55 15:55 16:52	2.3 2.3 1.0	Bottom Bottom Surface	3 3 1	1 2 1	28.54 28.46 28.50	8.07 8.07	28.21 28.25 28.20	92.3 90.8 92.3	6.4 6.3 6.4	3.0 3.1 3.0	4.0 4.6 4.0
HKLR HY/2011/03 HKLR HY/2011/03	2024-10-23 2024-10-23	Mid-Flood Mid-Flood	Fine Fine	SR4(N3) SR4(N3)	16:52 16:52	1.0	Surface Bottom	1 3	2	28.51 28.50	8.07 8.06	28.20 28.25	92.1 91.9	6.4	3.2 3.3	5.1 3.2
HKLR HY/2011/03 HKLR HY/2011/03	2024-10-23 2024-10-23	Mid-Flood Mid-Flood	Fine Fine	SR4(N3) SR5(N)	16:52 16:48	2.8	Bottom Surface	3	1	28.50 28.52	8.06 8.14	28.26 28.11	91.6 92.4	6.3	3.3 2.5	3.1
HKLR HY/2011/03 HKLR HY/2011/03 HKLR HY/2011/03	2024-10-23 2024-10-23 2024-10-23	Mid-Flood Mid-Flood Mid-Flood	Fine Fine Fine	SR5(N) SR5(N) SR5(N)	16:49 16:49 16:48	1.0 4.5 4.5	Surface Middle Middle	2 2	1 2	28.56 28.34 28.35	8.13 8.11 8.13	28.11 28.45 28.44	92.7 90.6 90.7	6.9 6.7 6.7	2.4 2.6 2.6	2.9 3.6 4.8
HKLR HY/2011/03 HKLR HY/2011/03	2024-10-23 2024-10-23	Mid-Flood Mid-Flood	Fine Fine	SR5(N) SR5(N)	16:48 16:49	7.9 7.9	Bottom Bottom	3	1 2	28.29 28.29	8.13 8.11	28.63 28.63	90.9 91.0	6.7 6.8	2.9 3.0	3.2 3.9
HKLR HY/2011/03 HKLR HY/2011/03	2024-10-23 2024-10-23	Mid-Flood Mid-Flood	Fine Fine	SR10A(N) SR10A(N)	17:51 17:52	1.0	Surface Surface	1	2	28.52 28.48	8.13 8.12	28.65 28.67	92.7 92.5	6.9	2.4 2.5	3.6 4.1
HKLR HY/2011/03 HKLR HY/2011/03 HKLR HY/2011/03	2024-10-23 2024-10-23 2024-10-23	Mid-Flood Mid-Flood Mid-Flood	Fine Fine Fine	SR10A(N) SR10A(N) SR10A(N)	17:52 17:51 17:51	6.4 6.4 11.7	Middle Middle Bottom	2 2 3	1 2 1	28.34 28.35 28.35	8.12 8.12 8.13	28.98 28.97 28.98	89.8 91.0 90.6	6.6 6.7 6.7	2.6 2.6 2.7	3.6 5.0 3.8
HKLR HY/2011/03 HKLR HY/2011/03	2024-10-23 2024-10-23	Mid-Flood Mid-Flood	Fine Fine	SR10A(N) SR10B(N2)	17:51 18:02	11.7	Bottom Surface	3	1	28.36 28.52	8.12 8.11	28.99 28.69	90.4 90.9	6.7 6.7	2.8 2.3	6.6 3.5
HKLR HY/2011/03 HKLR HY/2011/03 HKLR HY/2011/03	2024-10-23 2024-10-23 2024-10-23	Mid-Flood Mid-Flood Mid-Flood	Fine Fine Fine	SR10B(N2) SR10B(N2) SR10B(N2)	18:01 18:01 18:02	1.0 3.8 3.8	Surface Middle Middle	1 2 2	2 1 2	28.51 28.41 28.41	8.12 8.11 8.11	28.69 28.86 28.86	90.9 90.1 90.0	6.7 6.7	2.3 2.6 2.6	4.6 4.4 4.0
HKLR HY/2011/03 HKLR HY/2011/03	2024-10-23 2024-10-23	Mid-Flood Mid-Flood	Fine Fine	SR10B(N2) SR10B(N2)	18:01 18:01	6.6 6.6	Bottom Bottom	3	1 2	28.37 28.40	8.11 8.10	28.94 28.91	89.9 89.6	6.6 6.6	2.8 2.9	4.5 3.7
HKLR HY/2011/03 HKLR HY/2011/03	2024-10-23 2024-10-23	Mid-Flood Mid-Flood	Fine Fine	CS2(A) CS2(A)	16:00 16:01	1.0	Surface Surface	1 1 2	2	28.34 28.35	8.12 8.12	28.19 28.16	96.0 95.4	7.2 7.1	2.5 2.5	3.0 3.6
HKLR HY/2011/03 HKLR HY/2011/03 HKLR HY/2011/03	2024-10-23 2024-10-23 2024-10-23	Mid-Flood Mid-Flood Mid-Flood	Fine Fine Fine	CS2(A) CS2(A) CS2(A)	16:01 16:00 16:01	3.3 3.3 5.5	Middle Middle Bottom	2 2 3	1 2 1	28.22 28.17 28.18	8.10 8.10 8.10	28.46 28.46 28.60	93.9 93.8 94.0	7.0 7.0 7.0	2.7 2.7 3.3	3.7 3.8 4.8
HKLR HY/2011/03 HKLR HY/2011/03	2024-10-23 2024-10-23	Mid-Flood Mid-Flood	Fine Fine	CS2(A) CS(Mf)5	16:00 17:44	5.5 1.0	Bottom Surface	3	2	28.17 28.49	8.09 8.07	28.62 28.26	93.7 88.6	7.0 6.1	3.2 2.6	3.5 4.3
HKLR HY/2011/03 HKLR HY/2011/03 HKLR HY/2011/03	2024-10-23 2024-10-23 2024-10-23	Mid-Flood Mid-Flood Mid-Flood	Fine Fine Fine	CS(Mf)5 CS(Mf)5 CS(Mf)5	17:44 17:43 17:44	1.0 6.2 6.2	Surface Middle Middle	1 2 2	2 1 2	28.47 28.08 28.08	8.07 8.04 8.04	28.27 28.59 28.58	88.8 87.1 86.9	6.1 6.0 6.0	2.4 2.7 2.8	3.6 4.3 3.3
HKLR HY/2011/03 HKLR HY/2011/03	2024-10-23 2024-10-23 2024-10-23	Mid-Flood Mid-Flood	Fine Fine	CS(Mf)5 CS(Mf)5	17:44 17:44 17:43	11.3 11.3	Bottom Bottom	3	1 2	28.09 28.07	8.04 8.04	28.58 28.28 28.59	86.8 87.3	6.0	2.8 2.9 3.0	3.3 3.2 3.5
HKLR HY/2011/03 HKLR HY/2011/03	2024-10-25 2024-10-25	Mid-Ebb Mid-Ebb	Cloudy Cloudy	ISS ISS	06:55:18 06:56:03	1.0 1.0	Surface Surface	1	1 2	28.72 28.64	7.95 7.96	28.51 28.48	78.5 78.7	5.4 5.5	3.4 3.4	2.7 3.1
HKLR HY/2011/03 HKLR HY/2011/03 HKLR HY/2011/03	2024-10-25 2024-10-25 2024-10-25	Mid-Ebb Mid-Ebb Mid-Ebb	Cloudy Cloudy Cloudy	IS5 IS5 IS5	06:54:58 06:55:42 06:54:40	4.2 4.2 7.4	Middle Middle Bottom	2 2 3	1 2 1	28.44 28.44 28.45	7.95 7.95 7.95	28.78 28.79 28.77	77.5 78.7 77.1	5.4 5.5 5.4	3.4 3.4 3.4	3.6 3.9 3.4
HKLR HY/2011/03 HKLR HY/2011/03	2024-10-25 2024-10-25	Mid-Ebb Mid-Ebb	Cloudy	ISS IS(Mf)6	06:55:30 06:44:22	7.4 1.0	Bottom Surface	3	2	28.46 28.62	7.95 7.95	28.82 28.48	75.3 81.7	5.2 5.7	3.3 3.4	2.7 3.2
HKLR HY/2011/03 HKLR HY/2011/03	2024-10-25 2024-10-25	Mid-Ebb Mid-Ebb	Cloudy Cloudy	IS(Mf)6 IS(Mf)6	06:44:45 06:44:09	1.0 2.1	Surface Bottom	1 3	1	28.37 28.54	7.95 7.94	28.49 28.49	81.1 81.2	5.6 5.6	3.3 3.4	3.5 2.6
HKLR HY/2011/03 HKLR HY/2011/03 HKLR HY/2011/03	2024-10-25 2024-10-25 2024-10-25	Mid-Ebb Mid-Ebb Mid-Ebb	Cloudy Cloudy Cloudy	IS(Mf)6 IS7 IS7	06:44:35 06:34:22 06:34:49	2.1 1.0 1.0	Surface Surface	3 1 1	2 1 2	28.53 28.54 28.45	7.94 7.98 7.98	28.48 28.49 28.49	81.2 81.0 81.2	5.6 5.6 5.6	3.5 3.3 3.3	3.3 3.0 3.1
HKLR HY/2011/03 HKLR HY/2011/03	2024-10-25 2024-10-25	Mid-Ebb Mid-Ebb	Cloudy	IS7 IS7	06:33:58 06:34:32	2.0	Bottom Bottom	3	1 2	28.48 28.38	7.97 7.98	28.48 28.48	80.6 81.3	5.6 5.6	3.3 3.3	3.7 4.2
HKLR HY/2011/03 HKLR HY/2011/03	2024-10-25 2024-10-25	Mid-Ebb Mid-Ebb	Cloudy Cloudy	IS8(N) IS8(N)	06:03:21 06:03:47	1.0	Surface Surface	1 1 2	2	28.36 28.35	7.96 7.96	28.51 28.50	81.2 81.9	5.6 5.7	3.4 3.5	3.4 2.8
HKLR HY/2011/03 HKLR HY/2011/03 HKLR HY/2011/03	2024-10-25 2024-10-25 2024-10-25	Mid-Ebb Mid-Ebb Mid-Ebb	Cloudy Cloudy Cloudy	IS8(N) IS8(N) IS(Mf)9	06:03:05 06:03:31 06:23:33	3.0 3.0 1.0	Bottom Bottom Surface	3 3 1	1 2 1	28.34 28.35 28.57	7.95 7.95 7.96	28.48 28.49 28.49	81.4 81.7 81.3	5.6 5.7 5.6	3.4 3.4 3.4	3.0 2.3 4.0
HKLR HY/2011/03	2024-10-25	Mid-Ebb	Cloudy	IS(Mf)9	06:23:56	1.0	Surface	1	2	28.56	7.96	28.50	80.8	5.6	3.4	3.2

Project Works	Date (yyyy-mm-dd)	Tide	Weather Condition	Station	Time	Depth, m	Level	Level_Code	Replicate	Temperature, °C	рН	Salinity, ppt	DO, %	DO, mg/L	Turbidity, NTU	SS, mg/L
HKLR HY/2011/0 HKLR HY/2011/0 HKLR HY/2011/0	3 2024-10-25	Mid-Ebb Mid-Ebb Mid-Ebb	Cloudy Cloudy Cloudy	IS(Mf)9 IS(Mf)9 IS10(N)	06:23:09 06:23:43 06:17:05	2.5 2.5 1.0	Bottom Bottom Surface	3 3 1	1 2 1	28.44 28.49 28.73	7.95 7.95 7.96	28.48 28.49 28.87	81.1 79.7 77.8	5.6 5.5 5.8	3.5 3.4 3.2	3.9 3.0 3.5
HKLR HY/2011/0 HKLR HY/2011/0	3 2024-10-25	Mid-Ebb Mid-Ebb	Cloudy	IS10(N) IS10(N)	06:17:41	1.0	Surface Middle	1 2	2	28.86 28.49	7.95 7.95	28.88 28.79	77.8 77.4	5.8	3.2 3.2 3.2	4.6 4.6
HKLR HY/2011/0	3 2024-10-25	Mid-Ebb Mid-Ebb	Cloudy	IS10(N) IS10(N)	06:17:27 06:16:42	4.6 8.2	Middle Bottom	2	1	28.49 28.53	7.95 7.95	28.82 28.40	77.5 77.4	5.8 5.8	3.1 3.2	6.0 3.7
HKLR HY/2011/0 HKLR HY/2011/0 HKLR HY/2011/0	3 2024-10-25	Mid-Ebb Mid-Ebb Mid-Ebb	Cloudy Cloudy Cloudy	IS10(N) SR3(N) SR3(N)	06:17:19 07:05:40 07:06:12	8.2 1.0 1.0	Surface Surface	3 1	2 1 2	28.53 28.24 28.34	7.95 7.96 7.96	28.36 28.57 28.60	77.2 80.0 80.5	5.8 5.5 5.6	3.1 3.3 3.3	4.7 3.6 3.5
HKLR HY/2011/0 HKLR HY/2011/0	3 2024-10-25	Mid-Ebb Mid-Ebb	Cloudy	SR3(N) SR3(N)	07:05:09 07:05:53	2.1	Bottom Bottom	3 3	1 2	28.26 28.32	7.95 7.96	28.61 28.62	79.8 80.3	5.5	3.3 3.4	3.9 4.5
HKLR HY/2011/0	3 2024-10-25	Mid-Ebb Mid-Ebb	Cloudy	SR4(N3) SR4(N3)	06:13:20 06:13:47	1.0 1.0	Surface Surface	1 1	1 2	28.56 28.58	7.91 7.91	28.49 28.48	81.7 81.1	5.7 5.6	3.4 3.3	3.5 4.1
HKLR HY/2011/0 HKLR HY/2011/0 HKLR HY/2011/0	3 2024-10-25	Mid-Ebb Mid-Ebb Mid-Ebb	Cloudy Cloudy Cloudy	SR4(N3) SR4(N3) SR5(N)	06:13:05 06:13:30 06:27:03	2.6 2.6 1.0	Bottom Bottom Surface	3 3 1	1 2 1	28.56 28.51 28.97	7.90 7.90 7.97	28.49 28.50 28.76	81.2 81.4 77.8	5.6 5.6 5.8	3.4 3.3 3.2	3.9 4.2 3.7
HKLR HY/2011/0 HKLR HY/2011/0	3 2024-10-25	Mid-Ebb Mid-Ebb	Cloudy	SR5(N) SR5(N)	06:27:38 06:26:52	1.0	Surface Middle	1 2	2	28.98 28.71	7.97 7.96	28.74 28.78	77.8 77.0	5.8	3.2 3.2	3.9 4.4
HKLR HY/2011/0	3 2024-10-25	Mid-Ebb Mid-Ebb	Cloudy	SR5(N) SR5(N)	06:27:27	4.6 8.2	Middle Bottom	3	1	28.72 28.76	7.96 7.97	28.76 28.40	77.4 76.9	5.8 5.8	3.2 3.2	5.8 5.2
HKLR HY/2011/0 HKLR HY/2011/0 HKLR HY/2011/0	3 2024-10-25	Mid-Ebb Mid-Ebb Mid-Ebb	Cloudy Cloudy Cloudy	SR5(N) SR10A(N) SR10A(N)	06:27:17 05:25:53 05:26:30	8.2 1.0 1.0	Surface Surface	3 1 1	1 2	28.78 28.81 28.78	7.97 7.97 7.97	28.39 28.88 28.88	77.3 77.8 77.3	5.8 5.8 5.8	3.1 3.2 3.3	5.9 4.5 3.5
HKLR HY/2011/0 HKLR HY/2011/0	3 2024-10-25 3 2024-10-25	Mid-Ebb Mid-Ebb	Cloudy Cloudy	SR10A(N) SR10A(N)	05:25:41 05:26:21	5.9 5.9	Middle Middle	2 2	1 2	28.53 28.53	7.96 7.96	28.80 28.88	77.4 76.1	5.8 5.7	3.3 3.2	3.9 3.8
HKLR HY/2011/0 HKLR HY/2011/0 HKLR HY/2011/0	3 2024-10-25	Mid-Ebb Mid-Ebb	Cloudy Cloudy Cloudy	SR10A(N) SR10A(N)	05:25:30 05:26:05 05:16:28	10.8	Bottom	3	2	28.59 28.60 28.81	7.97 7.97 7.97	28.35 28.36 28.32	77.0 76.1 77.6	5.8 5.7 5.8	3.3 3.2 3.2	3.7 3.6
HKLR HY/2011/0 HKLR HY/2011/0 HKLR HY/2011/0	3 2024-10-25	Mid-Ebb Mid-Ebb Mid-Ebb	Cloudy	SR10B(N2) SR10B(N2) SR10B(N2)	05:17:08 05:16:16	1.0 1.0 3.8	Surface Surface Middle	1 1 2	2	28.84 28.56	7.97 7.97 7.96	28.33 28.77	77.7 77.3	5.8 5.8	3.1 3.1	3.5 3.2 2.2
HKLR HY/2011/0 HKLR HY/2011/0	3 2024-10-25 3 2024-10-25	Mid-Ebb Mid-Ebb	Cloudy	SR10B(N2) SR10B(N2)	05:16:58 05:15:55	3.8 6.6	Middle Bottom	2 3	2	28.57 28.56	7.96 7.96	28.83 28.74	76.9 76.9	5.8 5.8	3.1 3.1	3.4 2.9
HKLR HY/2011/0 HKLR HY/2011/0 HKLR HY/2011/0	3 2024-10-25	Mid-Ebb Mid-Ebb Mid-Ebb	Cloudy Cloudy Cloudy	SR10B(N2) CS2(A) CS2(A)	05:16:41 07:15:48 07:16:25	6.6 1.0 1.0	Surface Surface	3 1 1	2 1 2	28.60 28.95 28.96	7.96 7.95 7.95	28.75 28.87 28.88	76.3 77.9 78.0	5.7 5.9 5.9	3.2 3.2 3.2	3.0 2.9 3.3
HKLR HY/2011/0 HKLR HY/2011/0	3 2024-10-25	Mid-Ebb Mid-Ebb	Cloudy	CS2(A) CS2(A)	07:15:39 07:16:13	3.1 3.1	Middle Middle	2 2	1 2	28.69 28.70	7.94 7.95	28.82 28.85	77.5 77.8	5.8 5.8	3.1 3.1	3.5 3.6
HKLR HY/2011/0 HKLR HY/2011/0	3 2024-10-25 3 2024-10-25	Mid-Ebb Mid-Ebb	Cloudy Cloudy	CS2(A) CS2(A)	07:15:24 07:16:06	5.2 5.2	Bottom Bottom	3	1 2	28.77 28.78	7.94 7.95	28.45 28.40	77.2 78.2	5.8 5.9	3.1 3.1	3.4 3.5
HKLR HY/2011/0 HKLR HY/2011/0 HKLR HY/2011/0	3 2024-10-25	Mid-Ebb Mid-Ebb Mid-Ebb	Cloudy	CS(Mf)5 CS(Mf)5 CS(Mf)5	05:26:05 05:26:57 05:25:49	1 1 5.9	Surface Surface Middle	1 1 2	1 2 1	28.58 28.57 28.57	7.97 7.94 7.95	28.67 28.64 28.92	78.1 79.6 77.0	5.4 5.5	3.3 3.3 3.3	2.4 2.9
HKLR HY/2011/0 HKLR HY/2011/0	3 2024-10-25 3 2024-10-25	Mid-Ebb Mid-Ebb Mid-Ebb	Cloudy Cloudy Cloudy	CS(Mf)5 CS(Mf)5 CS(Mf)5	05:25:49 05:26:34 05:25:25	5.9 5.9 10.8	Middle Middle Bottom	2 2 3	1 2 1	28.57 28.49 28.47	7.95 7.92 7.94	28.92 28.88 28.92	77.0 78.7 76.6	5.4 5.5 5.3	3.3 3.3 3.3	6.5 2.7 3.4
HKLR HY/2011/0 HKLR HY/2011/0	3 2024-10-25 3 2024-10-25	Mid-Ebb Mid-Flood	Cloudy	CS(Mf)5 IS5	05:26:22 18:45:52	10.8	Bottom Surface	3	1	28.45 28.45	7.91 7.95	29.02 28.59	78.0 78.4	5.4 5.4	3.2 3.4	2.9 4.2
HKLR HY/2011/0 HKLR HY/2011/0 HKLR HY/2011/0	3 2024-10-25	Mid-Flood Mid-Flood Mid-Flood	Cloudy Cloudy Cloudy	IS5 IS5 IS5	18:46:37 18:45:42 18:46:17	1 4.3 4.3	Surface Middle Middle	2 2	2 1 2	28.37 28.40 28.52	7.95 7.94 7.97	28.59 28.93 28.81	76.5 76.5 76.1	5.3 5.3 5.3	3.4 3.4 3.5	4.4 4.3 3.9
HKLR HY/2011/0 HKLR HY/2011/0	3 2024-10-25 3 2024-10-25	Mid-Flood Mid-Flood	Cloudy Cloudy	IS5 IS5	18:45:25 18:46:06	7.6 7.6	Bottom Bottom	3 3	1 2	28.44 28.49	7.95 7.96	28.49 28.92	75.8 75.3	5.3 5.2	3.5 3.4	5.4 4.8
HKLR HY/2011/0	3 2024-10-25	Mid-Flood Mid-Flood	Cloudy	IS(Mf)6 IS(Mf)6	18:56:28 18:56:51	1.0	Surface Surface	1	2	28.45 28.45	7.94 7.94	28.60 28.61	80.0 79.3	5.5 5.5	3.2 3.3	4.8 5.5
HKLR HY/2011/0 HKLR HY/2011/0 HKLR HY/2011/0	3 2024-10-25	Mid-Flood Mid-Flood Mid-Flood	Cloudy Cloudy Cloudy	IS(Mf)6 IS(Mf)6 IS7	18:56:11 18:56:40 19:06:43	2.0 2.0 1.0	Bottom Bottom Surface	3 3 1	1 2 1	28.31 28.35 28.50	7.94 7.94 7.96	28.62 28.64 28.58	79.1 79.2 79.7	5.5 5.5 5.5	3.2 3.3 3.4	6.2 4.7 2.8
HKLR HY/2011/0 HKLR HY/2011/0	3 2024-10-25 3 2024-10-25	Mid-Flood Mid-Flood	Cloudy	IS7	19:06:58 19:06:27	1.0	Surface Bottom	1 3	2	28.49 28.47	7.97 7.95	28.58 28.58	80.1 79.0	5.5 5.5	3.4 3.4	3.4 4.0
HKLR HY/2011/0 HKLR HY/2011/0 HKLR HY/2011/0	3 2024-10-25	Mid-Flood Mid-Flood Mid-Flood	Cloudy Cloudy Cloudy	IS7 IS8(N) IS8(N)	19:06:51 19:38:37 19:39:01	2 1 1	Surface Surface	3 1 1	2 1 2	28.44 28.40 28.47	7.96 7.95 7.95	28.64 28.59 28.60	79.8 79.9 79.4	5.5 5.5 5.5	3.5 3.3 3.4	5.6 2.5 4.1
HKLR HY/2011/C HKLR HY/2011/C	3 2024-10-25	Mid-Flood Mid-Flood	Cloudy Cloudy	IS8(N) IS8(N)	19:38:20 19:38:49	2.8 2.8	Bottom Bottom	3 3	1 2	28.47 28.29 28.30	7.95 7.94 7.94	28.66 28.62	79.4 79.0 79.2	5.5 5.5	3.4 3.3 3.3	4.1 3.9 4.1
HKLR HY/2011/0	3 2024-10-25 3 2024-10-25	Mid-Flood Mid-Flood	Cloudy	IS(Mf)9 IS(Mf)9	19:17:40 19:18:18	1.0 1.0	Surface Surface	1 1	1 2	28.58 28.55	7.96 7.96	28.54 28.53	79.9 79.5	5.5 5.5	3.3 3.4	4.0 4.7
HKLR HY/2011/0 HKLR HY/2011/0 HKLR HY/2011/0	3 2024-10-25	Mid-Flood Mid-Flood Mid-Flood	Cloudy Cloudy Cloudy	IS(Mf)9 IS(Mf)9 IS10(N)	19:17:30 19:17:48 19:26:59	2.6 2.6 1.0	Bottom Bottom Surface	3 3	2	28.35 28.62 28.82	7.95 7.96 8.00	28.56 28.55 28.44	79.5 79.9 78.5	5.5 5.5 5.9	3.3 3.3 3.1	4.3 3.8 2.8
HKLR HY/2011/0 HKLR HY/2011/0	3 2024-10-25	Mid-Flood Mid-Flood	Cloudy	IS10(N) IS10(N)	19:27:45 19:26:47	1.0	Surface Middle	1 2	2	28.85 28.59	8.00 7.99	28.39 28.88	77.3 77.4	5.8	3.1 3.1	3.5 3.4
HKLR HY/2011/0	3 2024-10-25	Mid-Flood Mid-Flood	Cloudy	IS10(N) IS10(N)	19:27:30 19:26:35	4.5 8.0	Middle Bottom	3	2	28.59 28.61	7.99 7.99	28.88 28.79	77.2 77.0	5.8 5.8	3.2 3.1	3.3 4.2
HKLR HY/2011/0 HKLR HY/2011/0 HKLR HY/2011/0	3 2024-10-25	Mid-Flood Mid-Flood Mid-Flood	Cloudy Cloudy Cloudy	IS10(N) SR3(N) SR3(N)	19:27:22 18:35:57 18:36:20	8.0 1.0 1.0	Surface Surface	3 1 1	2 1 2	28.63 28.54 28.53	7.99 7.96 7.96	28.77 28.61 28.59	76.8 79.9 80.4	5.8 5.5 5.6	3.2 3.3 3.4	3.7 4.7 4.2
HKLR HY/2011/0	3 2024-10-25 3 2024-10-25	Mid-Flood Mid-Flood	Cloudy	SR3(N) SR3(N)	18:35:41 18:36:04	2.1 2.1	Bottom Bottom	3	1 2	28.51 28.48	7.96 7.97	28.64 28.66	80.6 80.4	5.6 5.6	3.3 3.3	3.7 4.9
HKLR HY/2011/0 HKLR HY/2011/0 HKLR HY/2011/0	3 2024-10-25	Mid-Flood Mid-Flood Mid-Flood	Cloudy Cloudy Cloudy	SR4(N3) SR4(N3) SR4(N3)	19:27:48 19:28:19 19:27:27	1.0 1.0 2.6	Surface Surface Bottom	1 1 3	1 2 1	28.52 28.50 28.50	7.95 7.95 7.95	28.57 28.55 28.65	79.4 80.0	5.6 5.5 5.5	3.4 3.4 3.3	4.0 4.6 4.2
HKLR HY/2011/0 HKLR HY/2011/0	3 2024-10-25	Mid-Flood Mid-Flood	Cloudy	SR4(N3) SR5(N)	19:27:58 19:17:00	2.6 2.6	Bottom Surface	3	2	28.47 29.00	7.95 7.97	28.60 28.83	79.7 77.7	5.5 5.8	3.4 3.1	3.2 4.6
HKLR HY/2011/0	3 2024-10-25	Mid-Flood Mid-Flood	Cloudy	SR5(N) SR5(N)	19:17:28 19:16:52	1.0 4.7	Surface Middle	1 2	2	28.97 28.71	7.97 7.96	28.84 28.87	77.2 77.4	5.8 5.8	3.1 3.2	4.3 5.9
HKLR HY/2011/0 HKLR HY/2011/0 HKLR HY/2011/0	3 2024-10-25	Mid-Flood Mid-Flood Mid-Flood	Cloudy Cloudy Cloudy	SR5(N) SR5(N) SR5(N)	19:17:17 19:16:39 19:17:09	4.7 8.4 8.4	Middle Bottom Bottom	3 3	1 2	28.69 28.77 28.70	7.96 7.96 7.96	28.86 28.39 28.42	76.9 76.7 76.6	5.8 5.8 5.8	3.2 3.2 3.2	3.3 3.9 3.8
HKLR HY/2011/0 HKLR HY/2011/0	3 2024-10-25 3 2024-10-25	Mid-Flood Mid-Flood	Cloudy	SR10A(N) SR10A(N)	20:15:22 20:15:55	1.0	Surface Surface	1 1	1 2	29.00 29.00	8.00	28.88 28.88	77.3 76.9	5.8	3.1 3.1	4.5 4.8
HKLR HY/2011/0	3 2024-10-25	Mid-Flood Mid-Flood	Cloudy	SR10A(N) SR10A(N)	20:15:13	5.4	Middle Middle	2	2	28.75 28.71	7.99 7.99	28.83 28.82	77.2 76.8	5.8	3.1 3.2	4.4 3.5
HKLR HY/2011/0 HKLR HY/2011/0 HKLR HY/2011/0	3 2024-10-25 3 2024-10-25	Mid-Flood Mid-Flood Mid-Flood	Cloudy Cloudy Cloudy	SR10A(N) SR10A(N) SR10B(N2)	20:14:54 20:15:34 20:26:33	9.8 9.8 1.0	Bottom Bottom Surface	3 3 1	1 2 1	28.79 28.78 28.95	8.00 8.00 7.99	28.31 28.19 28.29	76.5 76.4 78.1	5.8 5.8 5.9	3.1 3.2 3.3	4.4 4.2 4.0
HKLR HY/2011/0 HKLR HY/2011/0	3 2024-10-25 3 2024-10-25	Mid-Flood Mid-Flood	Cloudy	SR10B(N2) SR10B(N2)	20:27:14 20:26:22	1.0 3.8	Surface Middle	1 2	2	28.90 28.72	8.00 7.99	28.33 28.78	77.9 78.1	5.8 5.9	3.3 3.2	4.7
HKLR HY/2011/0 HKLR HY/2011/0 HKLR HY/2011/0	3 2024-10-25	Mid-Flood Mid-Flood Mid-Flood	Cloudy Cloudy Cloudy	SR10B(N2) SR10B(N2) SR10B(N2)	20:26:51 20:26:10 20:26:43	3.8 6.6 6.6	Middle Bottom Bottom	3 3	2 1 2	28.70 28.74 28.73	7.99 7.99 7.99	28.80 28.78 28.84	77.7 77.5 77.3	5.8 5.8 5.8	3.3 3.3 3.2	4.1 5.7 4.0
HKLR HY/2011/0 HKLR HY/2011/0	3 2024-10-25 3 2024-10-25	Mid-Flood Mid-Flood	Cloudy Cloudy	CS2(A) CS2(A)	18:26:31 18:26:58	1.0 1.0	Surface Surface	1 1	1 2	28.74 28.76	7.97 7.97	28.86 28.86	77.7 77.4	5.8 5.8	3.2 3.2	5.2 4.2
HKLR HY/2011/0 HKLR HY/2011/0	3 2024-10-25 3 2024-10-25	Mid-Flood Mid-Flood	Cloudy	CS2(A)	18:26:21 18:26:48	3.1 3.1	Middle Middle	2 2	2	28.51 28.51	7.97 7.97	28.79 28.77	77.6 77.1	5.8 5.8	3.2 3.2	3.7 3.5
HKLR HY/2011/0 HKLR HY/2011/0 HKLR HY/2011/0	3 2024-10-25	Mid-Flood Mid-Flood Mid-Flood	Cloudy Cloudy Cloudy	CS2(A) CS2(A) CS(Mf)5	18:26:10 18:26:40 20:17:55	5.2 5.2 1.0	Bottom Bottom Surface	3 3 1	1 2 1	28.50 28.50 28.54	7.97 7.96 7.96	28.34 28.32 28.57	78.4 76.9 77.0	5.9 5.8 5.3	3.3 3.1 3.3	5.7 5.6 4.0
HKLR HY/2011/0	3 2024-10-25 3 2024-10-25	Mid-Flood Mid-Flood	Cloudy	CS(Mf)5 CS(Mf)5	20:18:37 20:17:38	1.0 5.9	Surface Middle	1 2	2	28.47 28.26	7.95 7.95	28.51 28.79	75.7 76.3	5.3 5.3	3.3 3.4	4.1 3.7
HKLR HY/2011/0 HKLR HY/2011/0 HKLR HY/2011/0	3 2024-10-25	Mid-Flood Mid-Flood Mid-Flood	Cloudy Cloudy Cloudy	CS(Mf)5 CS(Mf)5 CS(Mf)5	20:18:23 20:17:19 20:18:05	5.9 10.8 10.8	Middle Bottom Bottom	3 3	2 1 2	28.25 28.29 28.27	7.95 7.95 7.95	28.78 28.81 28.79	74.7 75.2 74.4	5.2 5.2 5.2	3.4 3.4 3.4	3.4 3.0 3.5
HKLR HY/2011/C HKLR HY/2011/C	3 2024-10-28	Mid-Ebb Mid-Ebb	Sunny	ISS ISS	10:40:46 10:41:32	1.0 1.0	Surface Surface	1 1	1 2	28.27 28.72 28.64	7.95 8.00 7.99	28.17 28.20	74.4 80.1 79.9	5.6 5.6	3.4 3.3 3.3	2.8 3.4
HKLR HY/2011/0 HKLR HY/2011/0	3 2024-10-28 3 2024-10-28	Mid-Ebb Mid-Ebb	Sunny	ISS ISS	10:40:26 10:41:10	4.2 4.2	Middle Middle	2	1 2	28.44 28.44	7.99 7.99	28.48 28.47	80.1 78.9	5.6 5.5	3.5 3.5	3.3 3.4
HKLR HY/2011/0 HKLR HY/2011/0 HKLR HY/2011/0	3 2024-10-28	Mid-Ebb Mid-Ebb Mid-Ebb	Sunny Sunny Sunny	IS5 IS5 IS(Mf)6	10:40:07 10:40:58 10:29:50	7.4 7.4 1.0	Bottom Bottom Surface	3 3 1	1 2 1	28.45 28.46 28.62	7.99 7.99 7.99	28.51 28.46 28.13	76.7 78.5 83.1	5.4 5.5 5.8	3.5 3.4 3.3	3.9 4.7 3.2
HKLR HY/2011/0 HKLR HY/2011/0	3 2024-10-28 3 2024-10-28	Mid-Ebb Mid-Ebb	Sunny	IS(Mf)6 IS(Mf)6	10:30:13 10:29:37	1.0 2.0	Surface Bottom	1 3	2	28.37 28.54	7.99 7.98	28.12 28.10	83.8 83.3	5.9 5.8	3.4 3.3	3.7 3.8
HKLR HY/2011/0 HKLR HY/2011/0	3 2024-10-28 3 2024-10-28	Mid-Ebb Mid-Ebb	Sunny Sunny	IS(Mf)6 IS7	10:30:03	2.0 1.0	Bottom Surface	3 1	1	28.53 28.54	7.98 7.99	28.11 28.10	83.6 83.1	5.8 5.8	3.4 3.5	3.1 2.6
HKLR HY/2011/0 HKLR HY/2011/0 HKLR HY/2011/0	3 2024-10-28	Mid-Ebb Mid-Ebb Mid-Ebb	Sunny Sunny Sunny	IS7 IS7 IS7	10:20:15 10:19:22 10:20:00	1.0 2.0 2.0	Surface Bottom Bottom	3 3	2 1 2	28.45 28.48 28.38	7.99 7.98 7.98	28.11 28.11 28.10	82.5 82.6 82.6	5.8 5.8 5.8	3.5 3.5 3.4	3.4 3.4 3.9
HKLR HY/2011/0 HKLR HY/2011/0	3 2024-10-28 3 2024-10-28	Mid-Ebb Mid-Ebb	Sunny Sunny	IS8(N) IS8(N)	09:47:49 09:48:15	1.0 1.0	Surface Surface	1 1	1 2	28.36 28.35	7.94 7.94	28.11 28.10	83.6 83.0	5.9 5.8	3.5 3.5	4.0 4.9
HKLR HY/2011/0	3 2024-10-28 3 2024-10-28	Mid-Ebb Mid-Ebb	Sunny Sunny	IS8(N) IS8(N)	09:47:34 09:47:59	2.9	Bottom Bottom	3	2	28.34 28.35	7.93 7.93	28.11 28.12	83.1 83.3	5.8 5.8	3.5 3.5	4.0 3.5
HKLR HY/2011/0 HKLR HY/2011/0 HKLR HY/2011/0	3 2024-10-28	Mid-Ebb Mid-Ebb Mid-Ebb	Sunny Sunny Sunny	IS(Mf)9 IS(Mf)9 IS(Mf)9	10:09:01 10:09:24 10:08:37	1.0 1.0 2.6	Surface Surface Bottom	1 1 3	1 2 1	28.57 28.56 28.44	8.02 8.02 8.01	28.11 28.11 28.10	82.9 83.1 82.5	5.8 5.8 5.8	3.4 3.5 3.5	4.0 3.4 3.2
HKLR HY/2011/0		Mid-Ebb	Sunny	IS(Mf)9	10:09:12	2.6	Bottom	3	2	28.49	8.02	28.10	83.2	5.8	3.6	3.2

Project Works	Date (yyyy-mm-dd)	Tide	Weather Condition	Station	Time	Depth, m	Level	Level_Code	Replicate	Temperature, °C	pН	Salinity, ppt	DO, %	DO, mg/L	Turbidity, NTU	SS, mg/L
HKLR HY/2011/0 HKLR HY/2011/0 HKLR HY/2011/0	3 2024-10-28	Mid-Ebb Mid-Ebb Mid-Ebb	Sunny Sunny Sunny	IS10(N) IS10(N) IS10(N)	10:03:34 10:04:08 10:03:22	1.0 1.0 4.5	Surface Surface Middle	1 1 2	1 2 1	28.53 28.56 28.28	8.01 8.01 8.00	28.52 28.60 28.07	78.9 79.0 78.6	6.0 6.0	3.4 3.3 3.4	3.6 3.0 3.2
HKLR HY/2011/0 HKLR HY/2011/0	3 2024-10-28	Mid-Ebb Mid-Ebb	Sunny	IS10(N) IS10(N)	10:03:54 10:03:09	4.5 8.0	Middle Bottom	2 3	2	28.29 28.28	8.00 8.01	28.08 28.46	78.2 78.2	6.0	3.3 3.3	2.9
HKLR HY/2011/0	3 2024-10-28	Mid-Ebb Mid-Ebb	Sunny	IS10(N) SR3(N)	10:03:46 10:51:08	8.0 1.0	Bottom Surface	3 1	1	28.32 28.24	8.01 7.98	28.60 28.30	77.6 81.3	5.9 5.7	3.4 3.5	4.7 2.6
HKLR HY/2011/0 HKLR HY/2011/0 HKLR HY/2011/0	3 2024-10-28	Mid-Ebb Mid-Ebb Mid-Ebb	Sunny Sunny Sunny	SR3(N) SR3(N) SR3(N)	10:51:43 10:50:37 10:51:21	1.0 2.1 2.1	Surface Bottom Bottom	3 3	2 1 2	28.34 28.26 28.32	7.98 7.98 7.99	28.28 28.33 28.35	81.8 82.0 81.8	5.7 5.7 5.7	3.5 3.5 3.5	3.6 2.7 3.7
HKLR HY/2011/0 HKLR HY/2011/0	3 2024-10-28	Mid-Ebb Mid-Ebb	Sunny Sunny	SR4(N3) SR4(N3)	09:57:48 09:58:16	1.0	Surface Surface	1 1	1 2	28.56 28.58	7.99	28.11 28.12	83.2 82.7	5.8	3.3 3.4	3.7 5.1
HKLR HY/2011/0	3 2024-10-28	Mid-Ebb Mid-Ebb	Sunny	SR4(N3) SR4(N3)	09:57:32 09:57:58	2.7 2.7	Bottom Bottom	3	2	28.56 28.51	7.98 7.98	28.10 28.11	83.0 81.6	5.8 5.7	3.3 3.4	3.7 4.8
HKLR HY/2011/0 HKLR HY/2011/0 HKLR HY/2011/0	3 2024-10-28	Mid-Ebb Mid-Ebb Mid-Ebb	Sunny Sunny Sunny	SR5(N) SR5(N) SR5(N)	10:14:00 10:14:35 10:13:47	1.0 1.0 4.4	Surface Surface Middle	1 1 2	1 2 1	28.53 28.55 28.30	7.99 7.99 7.98	28.65 28.66 28.60	78.9 79.0 78.5	6.0 6.0	3.4 3.4 3.4	3.1 3.1 3.0
HKLR HY/2011/0	3 2024-10-28	Mid-Ebb Mid-Ebb	Sunny	SR5(N) SR5(N)	10:14:24	4.4	Middle Bottom	2 3	2	28.30 28.29	7.98 7.98	28.63 28.23	78.8 78.2	6.0 5.9	3.4 3.4	2.9 3.4
HKLR HY/2011/0	3 2024-10-28	Mid-Ebb Mid-Ebb	Sunny	SR5(N) SR10A(N)	10:14:14 09:06:04	7.8	Bottom Surface	3	2	28.29 28.45	7.98 7.98	28.18 28.50	79.2 79.1	6.0	3.3 3.5	3.5 2.8
HKLR HY/2011/0 HKLR HY/2011/0 HKLR HY/2011/0	3 2024-10-28	Mid-Ebb Mid-Ebb Mid-Ebb	Sunny Sunny Sunny	SR10A(N) SR10A(N) SR10A(N)	09:06:42 09:05:53 09:06:33	1.0 5.5 5.5	Surface Middle Middle	2 2	1 2	28.58 28.21 28.21	7.97 7.97 7.97	28.48 28.12 28.11	79.1 78.3 78.7	6.0 6.0	3.5 3.5 3.4	2.5 2.7 3.2
HKLR HY/2011/0 HKLR HY/2011/0	03 2024-10-28 03 2024-10-28	Mid-Ebb Mid-Ebb	Sunny Sunny	SR10A(N) SR10A(N)	09:05:42 09:06:17	10.0	Bottom Bottom	3 3	1 2	28.25 28.25	7.97 7.97	28.60 28.48	78.2 78.6	6.0	3.5 3.5	3.4 3.4
HKLR HY/2011/0 HKLR HY/2011/0 HKLR HY/2011/0	3 2024-10-28	Mid-Ebb Mid-Ebb	Sunny	SR10B(N2) SR10B(N2)	08:56:40 08:57:20 08:56:28	1.0	Surface Surface Middle	1	2	28.53 28.50 28.25	7.99 7.99 7.98	28.51 28.54 28.12	79.1 78.6 78.7	6.0 6.0	3.3 3.3 3.3	2.8 3.2 3.2
HKLR HY/2011/0 HKLR HY/2011/0 HKLR HY/2011/0	3 2024-10-28	Mid-Ebb Mid-Ebb Mid-Ebb	Sunny Sunny Sunny	SR10B(N2) SR10B(N2) SR10B(N2)	08:57:10 08:56:01	3.8 3.8 6.6	Middle Bottom	2 2	2	28.25 28.31	7.98 7.99	28.08 28.60	77.4 78.3	5.9	3.3 3.3	4.3 3.0
HKLR HY/2011/0 HKLR HY/2011/0	03 2024-10-28 03 2024-10-28	Mid-Ebb Mid-Ebb	Sunny Sunny	SR10B(N2) CS2(A)	08:56:52 11:15:45	6.6 1.0	Bottom Surface	3	2	28.32 28.69	7.99 7.99	28.59 28.05	77.4 79.1	5.9 6.0	3.4 3.4	3.6 2.8
HKLR HY/2011/0 HKLR HY/2011/0 HKLR HY/2011/0	3 2024-10-28	Mid-Ebb Mid-Ebb Mid-Ebb	Sunny Sunny Sunny	CS2(A) CS2(A) CS2(A)	11:16:22 11:15:36 11:16:11	1.0 3.1 3.1	Surface Middle Middle	2 2	2 1 2	28.70 28.43 28.44	7.99 7.99 7.99	28.04 28.55 28.49	79.1 78.7 78.8	6.0 6.0	3.4 3.5 3.5	3.9 3.8 3.8
HKLR HY/2011/0 HKLR HY/2011/0	3 2024-10-28	Mid-Ebb Mid-Ebb	Sunny	CS2(A) CS2(A)	11:15:22 11:16:03	5.2	Bottom	3 3	1 2	28.48 28.50	7.99 7.98	28.47 28.46	78.7 78.5	6.0	3.5 3.4	3.3 3.5
HKLR HY/2011/0 HKLR HY/2011/0	03 2024-10-28 03 2024-10-28	Mid-Ebb Mid-Ebb	Sunny Sunny	CS(Mf)5 CS(Mf)5	09:06:33 09:07:25	1	Surface Surface	1	1 2	28.58 28.57	7.97 8.00	28.26 28.29	81.5 80.0	5.7 5.6	3.4 3.4	3.7 4.4
HKLR HY/2011/0 HKLR HY/2011/0 HKLR HY/2011/0	3 2024-10-28	Mid-Ebb Mid-Ebb Mid-Ebb	Sunny Sunny Sunny	CS(Mf)5 CS(Mf)5 CS(Mf)5	09:06:17 09:07:02 09:05:51	6 6 11.0	Middle Middle Bottom	2 2 3	1 2 1	28.57 28.49 28.47	7.95 7.98 7.94	28.50 28.54 28.64	80.6 78.9 79.9	5.6 5.5 5.6	3.4 3.4 3.4	3.6 3.5 3.4
HKLR HY/2011/0 HKLR HY/2011/0	03 2024-10-28 03 2024-10-28	Mid-Ebb Mid-Flood	Sunny Sunny	CS(Mf)5 IS5	09:06:50 16:02:41	11.0 11.0	Bottom Surface	3 3 1	2	28.45 28.45	7.97 7.97	28.54 28.28	78.5 77.9	5.5 5.5	3.5 3.6	4.0 2.9
HKLR HY/2011/0 HKLR HY/2011/0	03 2024-10-28 03 2024-10-28	Mid-Flood Mid-Flood	Sunny	ISS ISS	16:03:26 16:02:31	4.3	Surface Middle	2	1	28.37 28.40	7.97 7.99	28.28 28.50	79.8 77.5	5.6 5.4	3.5 3.6	3.8 3.4
HKLR HY/2011/0 HKLR HY/2011/0 HKLR HY/2011/0	3 2024-10-28	Mid-Flood Mid-Flood Mid-Flood	Sunny Sunny Sunny	ISS ISS	16:03:06 16:02:14 16:02:54	4.3 7.6 7.6	Middle Bottom Bottom	3 3	2 1 2	28.52 28.44 28.49	7.96 7.98 7.97	28.62 28.61 28.18	77.9 76.7 77.2	5.5 5.4 5.4	3.6 3.6 3.5	3.4 3.0 3.8
HKLR HY/2011/0 HKLR HY/2011/0	03 2024-10-28 03 2024-10-28	Mid-Flood Mid-Flood	Sunny Sunny	IS(Mf)6 IS(Mf)6	16:11:47 16:12:10	1.0 1.0	Surface Surface	1	1 2	28.45 28.45	7.98 7.99	28.27 28.27	81.1 81.5	5.7 5.7	3.3 3.3	3.3 3.1
HKLR HY/2011/0	3 2024-10-28	Mid-Flood Mid-Flood	Sunny	IS(Mf)6 IS(Mf)6	16:11:30	2.0	Bottom	3	2	28.31 28.35	7.97 7.98	28.27 28.33	80.4 81.2	5.6	3.3 3.3	3.7 2.9
HKLR HY/2011/0 HKLR HY/2011/0 HKLR HY/2011/0	3 2024-10-28	Mid-Flood Mid-Flood	Sunny Sunny Sunny	IS7 IS7 IS7	16:22:02 16:22:19 16:21:46	1.0 1.0 2	Surface Surface Bottom	1 1 3	1 2 1	28.50 28.49 28.47	7.99 7.99 7.98	28.23 28.22 28.25	81.3 80.9 80.9	5.7 5.7 5.7	3.4 3.4 3.4	3.8 3.7 4.9
HKLR HY/2011/0 HKLR HY/2011/0	03 2024-10-28 03 2024-10-28	Mid-Flood Mid-Flood	Sunny Sunny	IS7 IS8(N)	16:22:10 16:52:56	2	Bottom Surface	3	2	28.44 28.40	7.99 7.96	28.24 28.29	81.3 81.4	5.7 5.7	3.5 3.4	4.0 2.6
HKLR HY/2011/0 HKLR HY/2011/0 HKLR HY/2011/0	3 2024-10-28	Mid-Flood Mid-Flood Mid-Flood	Sunny Sunny Sunny	IS8(N) IS8(N) IS8(N)	16:53:20 16:52:39 16:53:08	2.9 2.9	Surface Bottom Bottom	3 3	2 1 2	28.47 28.29 28.30	7.96 7.96 7.96	28.30 28.31 28.33	80.7 80.5 80.6	5.6 5.6 5.6	3.4 3.4 3.4	3.3 3.5 3.3
HKLR HY/2011/0 HKLR HY/2011/0	3 2024-10-28	Mid-Flood Mid-Flood	Sunny	IS(Mf)9 IS(Mf)9	16:31:59 16:32:36	1.0	Surface Surface	1 1	1 2	28.58 28.55	7.98 7.98	28.20 28.18	82.0 81.2	5.7	3.3 3.3	3.1 4.4
HKLR HY/2011/0	3 2024-10-28	Mid-Flood Mid-Flood	Sunny	IS(Mf)9 IS(Mf)9	16:31:49 16:32:07	2.6 2.6	Bottom Bottom	3	2	28.35 28.62	7.98 7.98	28.28 28.23	81.8 81.5	5.7 5.7	3.3 3.4	3.7 3.2
HKLR HY/2011/0 HKLR HY/2011/0 HKLR HY/2011/0	3 2024-10-28	Mid-Flood Mid-Flood Mid-Flood	Sunny Sunny Sunny	IS10(N) IS10(N) IS10(N)	16:46:42 16:47:28 16:46:30	1.0 1.0 4.5	Surface Surface Middle	1 1 2	2	28.58 28.61 28.35	8.03 8.03 8.02	28.64 28.64 28.57	78.7 78.4 78.6	6.0 5.9 6.0	3.4 3.5 3.5	3.0 4.6 3.3
HKLR HY/2011/0 HKLR HY/2011/0	2024-10-28 2024-10-28	Mid-Flood Mid-Flood	Sunny	IS10(N) IS10(N)	16:47:14 16:46:19	4.5 8.0	Middle Bottom	2 3	2	28.35 28.37	8.02 8.03	28.55 28.12	78.1 79.4	5.9 6.0	3.4 3.5	3.1 3.3
HKLR HY/2011/0	3 2024-10-28	Mid-Flood Mid-Flood	Sunny	IS10(N) SR3(N)	16:47:05 15:50:46	8.0 1.0	Bottom Surface	3	1	28.39 28.54	7.98 7.98	28.10 28.26	77.9 81.4	5.9	3.4	3.8 4.0
HKLR HY/2011/0 HKLR HY/2011/0 HKLR HY/2011/0	3 2024-10-28	Mid-Flood Mid-Flood Mid-Flood	Sunny Sunny Sunny	SR3(N) SR3(N) SR3(N)	15:51:07 15:50:30 15:50:53	1.0 2.0 2.0	Surface Bottom Bottom	3 3	2 1 2	28.53 28.51 28.48	7.98 7.97 7.98	28.29 28.30 28.31	81.9 81.2 81.7	5.7 5.7 5.7	3.4 3.4 3.5	3.3 3.8 5.3
HKLR HY/2011/0 HKLR HY/2011/0	2024-10-28 2024-10-28	Mid-Flood Mid-Flood	Sunny Sunny	SR4(N3) SR4(N3)	16:43:07 16:43:35	1.0 1.0	Surface Surface	1 1	1 2	28.52 28.50	7.98 7.98	28.22 28.23	81.7 81.2	5.7 5.7	3.4 3.5	6.4 5.6
HKLR HY/2011/0 HKLR HY/2011/0 HKLR HY/2011/0	3 2024-10-28	Mid-Flood Mid-Flood Mid-Flood	Sunny Sunny Sunny	SR4(N3) SR4(N3) SR5(N)	16:42:46 16:43:17 16:35:43	2.6 2.6 1.0	Bottom Bottom Surface	3 3 1	1 2 1	28.50 28.47 28.71	7.97 7.97 7.99	28.29 28.25 28.22	80.8 81.0 79.8	5.7 5.7 6.0	3.5 3.5 3.3	3.7 3.7 3.3
HKLR HY/2011/0	3 2024-10-28	Mid-Flood Mid-Flood	Sunny	SR5(N) SR5(N)	16:36:12 16:35:33	1.0	Surface Middle	1 2	2	28.66 28.48	7.99 7.98	28.17 28.66	78.6 78.7	6.0	3.3 3.3	2.9
HKLR HY/2011/0	3 2024-10-28	Mid-Flood Mid-Flood	Sunny	SR5(N) SR5(N)	16:36:00 16:35:22	4.5 8.0	Middle Bottom	2	1	28.46 28.50	7.99 7.98	28.66 28.57	78.5 78.3	6.0	3.4 3.3	3.2 3.3
HKLR HY/2011/0 HKLR HY/2011/0 HKLR HY/2011/0	3 2024-10-28	Mid-Flood Mid-Flood Mid-Flood	Sunny Sunny Sunny	SR5(N) SR10A(N) SR10A(N)	16:35:52 17:48:05 17:48:38	8.0 1.0 1.0	Surface Surface	3 1 1	1 2	28.49 28.74 28.75	7.99 8.02 8.03	28.55 28.07 28.11	78.1 79.4 79.2	5.9 6.0 6.0	3.4 3.3 3.3	3.2 3.3 4.4
HKLR HY/2011/0 HKLR HY/2011/0	03 2024-10-28 03 2024-10-28	Mid-Flood Mid-Flood	Sunny Sunny	SR10A(N) SR10A(N)	17:47:56 17:48:27	5.4 5.4	Middle Middle	2 2	1 2	28.48 28.49	8.02 8.02	28.56 28.58	79.4 79.0	6.0 6.0	3.3 3.3	3.0 2.6
HKLR HY/2011/0	3 2024-10-28	Mid-Flood Mid-Flood	Sunny	SR10A(N) SR10A(N)	17:47:37	9.8	Bottom	3	2	28.56 28.57	8.02 8.02	28.56 28.62	78.8 78.6	6.0	3.3	3.7 3.3
HKLR HY/2011/0 HKLR HY/2011/0 HKLR HY/2011/0	03 2024-10-28	Mid-Flood Mid-Flood Mid-Flood	Sunny Sunny Sunny	SR10B(N2) SR10B(N2) SR10B(N2)	17:57:22 17:58:09 17:57:11	1.0 1.0 3.8	Surface Surface Middle	1 1 2	1 2 1	28.76 28.76 28.51	8.03 8.03 8.02	28.66 28.66 28.61	78.6 78.2 78.5	6.0 5.9 6.0	3.4 3.4 3.4	3.8 2.6 4.8
HKLR HY/2011/0 HKLR HY/2011/0	03 2024-10-28 03 2024-10-28	Mid-Flood Mid-Flood	Sunny Sunny	SR10B(N2) SR10B(N2)	17:57:40 17:56:58	3.8 6.6	Middle Bottom	2 3	2	28.47 28.55	8.02 8.02	28.60 28.09	78.1 77.8	5.9 5.9	3.5 3.4	3.1 2.9
HKLR HY/2011/0 HKLR HY/2011/0 HKLR HY/2011/0	3 2024-10-28	Mid-Flood Mid-Flood Mid-Flood	Sunny Sunny Sunny	SR10B(N2) CS2(A) CS2(A)	17:57:32 15:41:15 15:41:41	6.6 1.0 1.0	Surface Surface	3 1 1	2 1 2	28.54 28.79 28.76	7.99 7.99	27.97 28.61 28.62	77.7 78.7 78.2	5.9 6.0 5.9	3.4 3.3 3.3	3.7 3.0 3.2
HKLR HY/2011/0 HKLR HY/2011/0	03 2024-10-28 03 2024-10-28	Mid-Flood Mid-Flood	Sunny Sunny	CS2(A) CS2(A)	15:41:04 15:41:31	3.2 3.2	Middle Middle	2 2	1 2	28.50 28.48	7.98 7.98	28.65 28.64	78.4 77.9	6.0 5.9	3.3 3.3	3.2 2.8
HKLR HY/2011/0 HKLR HY/2011/0	03 2024-10-28 03 2024-10-28	Mid-Flood Mid-Flood	Sunny	CS2(A) CS2(A)	15:40:53 15:41:23	5.4 5.4	Bottom Bottom	3 3 1	2	28.56 28.49	7.98 7.98	28.17 28.20	77.7 77.6	5.9 5.9	3.2 3.3	3.2 3.7 3.5
HKLR HY/2011/0 HKLR HY/2011/0 HKLR HY/2011/0	3 2024-10-28	Mid-Flood Mid-Flood Mid-Flood	Sunny Sunny Sunny	CS(Mf)5 CS(Mf)5 CS(Mf)5	17:36:14 17:36:56 17:35:57	1.0 1.0 6.0	Surface Surface Middle	1 2	1 2 1	28.54 28.47 28.26	7.99 8.00 7.99	28.14 28.20 28.41	77.5 78.8 76.5	5.4 5.5 5.4	3.4 3.5 3.3	3.5 3.3 3.6
HKLR HY/2011/0	03 2024-10-28 03 2024-10-28	Mid-Flood Mid-Flood	Sunny Sunny	CS(Mf)5 CS(Mf)5	17:36:41 17:35:32	6.0 11.0	Middle Bottom	2	2	28.25 28.29	7.99 7.99	28.42 28.42	78.1 76.2	5.5 5.4	3.3 3.3	3.4 3.0
HKLR HY/2011/0 HKLR HY/2011/0 HKLR HY/2011/0	3 2024-10-30	Mid-Flood Mid-Ebb Mid-Ebb	Sunny Fine Fine	CS(Mf)5 IS5 IS5	17:36:24 12:16:53 12:15:56	11.0 1.0 1.0	Surface Surface	3 1 1	2 1 2	28.27 28.09 28.13	7.99 8.10 8.11	28.44 27.02 27.01	77.0 92.9 94.3	5.4 6.5 6.5	3.4 2.4 2.3	2.7 3.6 4.5
HKLR HY/2011/0 HKLR HY/2011/0	3 2024-10-30	Mid-Ebb Mid-Ebb	Fine Fine	ISS ISS	12:15:56 12:16:41 12:15:44	4.3 4.3	Middle Middle	2 2	1 2	27.80 27.80	8.06 8.06	28.17 28.18	88.0 88.4	6.1 6.1	2.8 2.6	4.9 3.9
HKLR HY/2011/0	2024-10-30 2024-10-30	Mid-Ebb Mid-Ebb	Fine Fine	ISS ISS	12:16:12 12:15:34	7.5 7.5	Bottom Bottom	3	2	27.74 27.79	8.05 8.06	28.25 28.23	87.3 88.0	6.1 6.1	3.2 3.2	4.5 4.0
HKLR HY/2011/0 HKLR HY/2011/0 HKLR HY/2011/0	3 2024-10-30	Mid-Ebb Mid-Ebb Mid-Ebb	Fine Fine Fine	IS(Mf)6 IS(Mf)6 IS(Mf)6	12:05:50 12:06:09 12:05:37	1.0 1.0 2.2	Surface Surface Bottom	1 1 3	1 2 1	28.19 28.22 28.08	8.11 8.12 8.10	26.99 26.98 27.11	96.7 97.1 96.4	6.7 6.7	2.5 2.5 2.8	4.0 4.6 4.4
HKLR HY/2011/0 HKLR HY/2011/0	2024-10-30 2024-10-30	Mid-Ebb Mid-Ebb	Fine Fine	IS(Mf)6 IS7	12:05:59 11:56:27	2.2 1.0	Bottom Surface	3 1	2	28.12 28.23	8.10 8.11	27.08 26.97	96.4 96.4	6.7 6.7	2.8 2.3	5.2 4.6
HKLR HY/2011/0 HKLR HY/2011/0	03 2024-10-30 03 2024-10-30	Mid-Ebb Mid-Ebb Mid-Ebb	Fine Fine Fine	IS7 IS7 IS7	11:56:11 11:56:19	1.0 2.3	Surface Bottom	1 3 3	2 1 2	28.18 28.15	8.11 8.09	27.02 27.06	95.9 95.8	6.6	2.4 2.9 2.9	5.3 4.0 3.8
HKLR HY/2011/0 HKLR HY/2011/0 HKLR HY/2011/0	3 2024-10-30	Mid-Ebb Mid-Ebb Mid-Ebb	Fine Fine Fine	IS8(N) IS8(N)	11:56:03 11:21:04 11:21:51	2.3 1.0 1.0	Surface Surface	1 1	1 2	28.11 28.23 28.16	8.09 8.09 8.09	27.09 26.95 26.98	95.6 95.8 96.3	6.6 6.6 6.7	2.9 2.6 2.7	3.8 3.4 4.6
HKLR HY/2011/0 HKLR HY/2011/0	2024-10-30 2024-10-30	Mid-Ebb Mid-Ebb	Fine Fine	IS8(N) IS8(N)	11:21:13 11:20:52	3.0 3.0	Bottom Bottom	3 3	1 2	28.06 28.02	8.08 8.08	27.14 27.17	95.1 94.6	6.6 6.6	3.0 3.1	4.6 3.9
HKLR HY/2011/0	2024-10-30 2024-10-30	Mid-Ebb Mid-Ebb	Fine Fine	IS(Mf)9 IS(Mf)9	11:46:27 11:46:41	1.0	Surface Surface	1	2	28.18 28.22	8.11 8.11	26.99 26.97	95.6 96.1	6.6 6.7	2.5 2.3	4.6 3.0
HKLR HY/2011/0 HKLR HY/2011/0 HKLR HY/2011/0	3 2024-10-30	Mid-Ebb Mid-Ebb Mid-Ebb	Fine Fine Fine	IS(Mf)9 IS(Mf)9 IS10(N)	11:46:33 11:46:17 11:44:12	2.6 2.6 1.0	Bottom Bottom Surface	3 3 1	1 2 1	28.15 28.04 28.09	8.09 8.09 8.11	27.09 27.10 26.57	95.2 94.6 94.1	6.6 6.6 6.9	3.1 3.1 2.3	4.4 4.3 5.6
HKLR HY/2011/0		Mid-Ebb	Fine	IS10(N)	11:44:51	1.0	Surface	1	2	28.12	8.11	26.58	94.6	6.9	2.3	4.7

Project Works	Date (yyyy-mm-dd)	Tide	Weather Condition	Station	Time	Depth, m	Level	Level_Code	Replicate	Temperature, °C	pН	Salinity, ppt	DO, %	DO, mg/L	Turbidity, NTU	SS, mg/L
HKLR HY/2011,	/03 2024-10-30	Mid-Ebb	Fine	IS10(N)	11:44:36	5.4	Middle	2	1	27.96	8.09	27.96	89.1	6.5	2.9	4.8
HKLR HY/2011, HKLR HY/2011,		Mid-Ebb Mid-Ebb	Fine Fine	IS10(N) IS10(N)	11:43:56 11:44:26	5.4 9.7	Middle Bottom	3	2	27.97 27.99	8.09 8.09	27.94 27.99	89.4 89.6	6.5	3.0 3.5	4.7 5.8
HKLR HY/2011,	/03 2024-10-30	Mid-Ebb	Fine	IS10(N)	11:43:46	9.7	Bottom	3	2	27.97	8.09	28.01	89.5	6.5	3.4	4.8
HKLR HY/2011		Mid-Ebb	Fine Fine	SR3(N)	12:27:47 12:27:31	1.0	Surface	1	1	28.15 28.15	8.11	27.84 27.84	95.3 94.3	6.6	2.5 2.7	4.2 3.4
HKLR HY/2011, HKLR HY/2011,		Mid-Ebb Mid-Ebb	Fine	SR3(N) SR3(N)	12:27:31	1.0 2.3	Surface Bottom	3	1	28.12	8.11 8.10	27.92	94.3	6.5	3.0	3.8
HKLR HY/2011,	/03 2024-10-30	Mid-Ebb	Fine	SR3(N)	12:27:22	2.3	Bottom	3	2	28.06	8.09	27.94	93.0	6.5	3.2	4.0
HKLR HY/2011/ HKLR HY/2011/		Mid-Ebb Mid-Ebb	Fine Fine	SR4(N3) SR4(N3)	11:31:02 11:31:20	1.0	Surface Surface	1	2	28.12 28.20	8.09 8.09	26.99 26.96	95.4 95.2	6.6	2.2	5.8 4.6
HKLR HY/2011,	/03 2024-10-30	Mid-Ebb	Fine	SR4(N3)	11:31:11	2.9	Bottom	3	1	28.06	8.07	27.14	94.6	6.6	2.6	3.5
HKLR HY/2011,		Mid-Ebb	Fine Fine	SR4(N3)	11:30:51 11:55:27	2.9	Bottom	3	2	27.99 28.08	8.08 8.11	27.20 26.61	94.9 92.7	6.6	2.5 2.5	4.7
HKLR HY/2011, HKLR HY/2011,		Mid-Ebb Mid-Ebb	Fine	SR5(N) SR5(N)	11:55:27	1.0	Surface Surface	1	2	28.09	8.11	26.58	92.7	6.8	2.3	4.4
HKLR HY/2011,	/03 2024-10-30	Mid-Ebb	Fine	SR5(N)	11:54:33	4.6	Middle	2	1	27.99	8.09	27.91	88.8	6.4	2.8	4.0
HKLR HY/2011, HKLR HY/2011,		Mid-Ebb Mid-Ebb	Fine Fine	SR5(N) SR5(N)	11:55:13 11:55:03	4.6 8.1	Middle Bottom	3	2	27.98 27.97	8.08	27.90 28.02	88.4 88.7	6.4	2.8 3.4	3.9 4.3
HKLR HY/2011,	/03 2024-10-30	Mid-Ebb	Fine	SR5(N)	11:54:20	8.1	Bottom	3	2	27.95	8.08	28.03	89.0	6.5	3.2	5.4
HKLR HY/2011, HKLR HY/2011		Mid-Ebb Mid-Ebb	Fine Fine	SR10A(N) SR10A(N)	10:50:59 10:50:16	1.0	Surface Surface	1	2	28.17 28.21	8.11 8.11	26.86 26.71	92.3 92.1	6.7	2.3 2.3	4.7
HKLR HY/2011, HKLR HY/2011,		Mid-Ebb	Fine	SRIUA(N)	10:49:58	6.5	Middle	2	1	28.00	8.09	28.23	87.6	6.3	2.5	4.0
HKLR HY/2011,		Mid-Ebb	Fine	SR10A(N)	10:50:42	6.5	Middle	2	2	28.00	8.09	28.23	87.2	6.3	2.5 3.1	5.7 5.1
HKLR HY/2011, HKLR HY/2011,		Mid-Ebb Mid-Ebb	Fine Fine	SR10A(N) SR10A(N)	10:49:48	11.9 11.9	Bottom Bottom	3	2	28.01 28.05	8.09 8.09	28.29 28.30	88.0 87.8	6.4	3.1	5.1
HKLR HY/2011,	/03 2024-10-30	Mid-Ebb	Fine	SR10B(N2)	10:40:50	1.0	Surface	1	1	28.22	8.11	26.85	96.7	7.0	2.3	6.1
HKLR HY/2011, HKLR HY/2011,		Mid-Ebb Mid-Ebb	Fine Fine	SR10B(N2) SR10B(N2)	10:40:08	1.0 3.8	Surface Middle	1 2	2	28.23 28.06	8.09	26.86 28.12	96.5 90.7	7.0 6.6	2.4	5.0 4.3
HKLR HY/2011,		Mid-Ebb	Fine	SR10B(N2)	10:40:35	3.8	Middle	2	2	28.08	8.09	28.03	89.5	6.5	2.7	6.2
HKLR HY/2011,		Mid-Ebb	Fine	SR10B(N2)	10:39:38	6.5	Bottom	3	1	27.91	8.07	28.30	88.9	6.3	2.9	4.1
HKLR HY/2011, HKLR HY/2011		Mid-Ebb Mid-Ebb	Fine Fine	SR10B(N2) CS2(A)	10:40:24 12:46:25	6.5 1.0	Bottom Surface	3	2	28.04 28.02	8.08 8.12	28.27 26.41	88.8 94.0	6.4	3.1 2.8	5.1 4.8
HKLR HY/2011,	/03 2024-10-30	Mid-Ebb	Fine	CS2(A)	12:45:47	1.0	Surface	1	2	28.01	8.12	26.53	93.6	6.8	2.9	4.5
HKLR HY/2011,		Mid-Ebb Mid-Ebb	Fine Fine	CS2(A) CS2(A)	12:46:12 12:45:36	3.3 3.3	Middle Middle	2	1	27.95 27.96	8.11 8.12	27.75 27.76	89.9 89.3	6.5 6.5	3.1 3.2	4.7 5.2
HKLR HY/2011, HKLR HY/2011,		Mid-Ebb Mid-Ebb	Fine Fine	CS2(A) CS2(A)	12:45:36	3.3 5.6	Middle Bottom	3	1	27.96 27.93	8.12	27.76 27.96	89.3 89.1	6.5	3.2 3.8	5.2 4.9
HKLR HY/2011,	/03 2024-10-30	Mid-Ebb	Fine	CS2(A)	12:45:25	5.6	Bottom	3	2	27.92	8.11	27.96	89.3	6.5	3.6	5.4
HKLR HY/2011/ HKLR HY/2011/		Mid-Ebb Mid-Ebb	Fine Fine	CS(Mf)5 CS(Mf)5	10:45:35 10:44:51	1	Surface Surface	1	2	28.17 28.14	8.09 8.08	27.00 27.03	94.2 93.5	6.5	2.3	3.0
HKLR HY/2011,		Mid-Ebb	Fine	CS(Mf)5	10:44:51	6.2	Middle	2	1	27.79	8.06	28.24	88.6	6.2	2.7	3.9
HKLR HY/2011,	/03 2024-10-30	Mid-Ebb	Fine	CS(Mf)5	10:44:37	6.2	Middle	2	2	27.81	8.05	28.25	88.6	6.2	2.7	3.6
HKLR HY/2011, HKLR HY/2011,		Mid-Ebb Mid-Ebb	Fine Fine	CS(Mf)5 CS(Mf)5	10:44:26	11.3 11.3	Bottom Bottom	3	2	27.81 27.81	8.05 8.06	28.22 28.25	87.8 87.8	6.0	3.0	5.0 3.9
HKLR HY/2011,	/03 2024-10-30	Mid-Flood	Fine	IS5	16:35:06	1	Surface	1	1	28.28	8.10	26.96	97.1	6.9	2.7	4.7
HKLR HY/2011, HKLR HY/2011		Mid-Flood Mid-Flood	Fine Fine	IS5	16:34:24 16:34:51	4.2	Surface	2	2	28.18 27.99	8.10	27.00 28.09	96.1 92.5	6.9	2.6 3.1	5.4 5.5
HKLR HY/2011, HKLR HY/2011,		Mid-Flood Mid-Flood	Fine	ISS ISS	16:34:51	4.2	Middle Middle	2	2	27.99	8.07	28.10	92.3	6.6	3.1	4.4
HKLR HY/2011,	/03 2024-10-30	Mid-Flood	Fine	IS5	16:34:03	7.4	Bottom	3	1	27.95	8.07	28.15	92.1	6.6	3.2	4.7
HKLR HY/2011, HKLR HY/2011,		Mid-Flood Mid-Flood	Fine Fine	ISS IS(Mf)6	16:34:40 16:44:12	7.4 1.0	Bottom Surface	3	2	27.97 28.28	8.07 8.10	28.13 26.96	92.6 99.2	7.1	3.2 2.6	4.1 4.8
HKLR HY/2011,		Mid-Flood	Fine	IS(Mf)6	16:43:55	1.0	Surface	1	2	28.25	8.11	26.94	98.4	7.0	2.6	4.1
HKLR HY/2011,		Mid-Flood	Fine	IS(Mf)6	16:44:03	2.2	Bottom	3	1	28.23	8.10	27.03	97.8	7.0	3.2	5.8
HKLR HY/2011, HKLR HY/2011,		Mid-Flood Mid-Flood	Fine Fine	IS(Mf)6 IS7	16:43:46 16:53:12	2.2 1.0	Bottom Surface	3	2	28.19 28.27	8.11 8.11	27.04 26.98	96.2 99.3	6.9 7.1	3.4 2.5	4.5
HKLR HY/2011,		Mid-Flood	Fine	IS7	16:52:53	1.0	Surface	1	2	28.26	8.11	27.00	98.7	7.1	2.8	5.4
HKLR HY/2011, HKLR HY/2011		Mid-Flood	Fine Fine	IS7	16:53:01 16:52:46	2.3	Bottom	3	1	28.22 28.21	8.11 8.11	27.06 27.07	98.3 97.7	7.0	2.9 3.0	4.5 3.8
HKLR HY/2011, HKLR HY/2011,		Mid-Flood Mid-Flood	Fine	IS7 IS8(N)	17:25:27	1	Bottom Surface	3	1	28.25	8.09	26.97	96.9	6.9	2.9	3.7
HKLR HY/2011,	/03 2024-10-30	Mid-Flood	Fine	IS8(N)	17:25:43	1	Surface	1	2	28.24	8.10	26.96	97.7	7.0	2.8	4.0
HKLR HY/2011, HKLR HY/2011,		Mid-Flood Mid-Flood	Fine Fine	IS8(N) IS8(N)	17:25:35 17:25:17	2.9	Bottom Bottom	3	2	28.23 28.15	8.08	27.03 27.08	97.0 96.1	6.9	3.2 3.4	4.1
HKLR HY/2011,		Mid-Flood	Fine	IS(Mf)9	17:02:42	1.0	Surface	1	1	28.25	8.10	27.00	98.6	7.0	2.6	3.6
HKLR HY/2011,		Mid-Flood	Fine	IS(Mf)9	17:02:23	1.0	Surface	1	2	28.25	8.11	27.00	97.8	7.0	2.8	3.6
HKLR HY/2011, HKLR HY/2011,		Mid-Flood Mid-Flood	Fine Fine	IS(Mf)9 IS(Mf)9	17:02:31 17:02:15	2.6	Bottom	3	2	28.21 28.17	8.10 8.10	27.08 27.08	97.9 97.5	7.0	3.1 2.9	2.6 3.4
HKLR HY/2011,	/03 2024-10-30	Mid-Flood	Fine	IS10(N)	17:29:40	1.0	Surface	1	1	28.31	8.10	26.63	93.2	6.8	2.6	6.2
HKLR HY/2011, HKLR HY/2011,		Mid-Flood Mid-Flood	Fine Fine	IS10(N) IS10(N)	17:30:19 17:30:05	1.0 5.3	Surface Middle	2	2	28.34 28.03	8.10 8.08	26.61 27.85	93.9 89.4	6.8	2.5 2.9	4.8 4.2
HKLR HY/2011,		Mid-Flood	Fine	IS10(N)	17:29:27	5.3	Middle	2	2	28.02	8.08	27.84	89.0	6.5	2.9	3.7
HKLR HY/2011,		Mid-Flood	Fine	IS10(N)	17:29:55	9.5	Bottom	3	1	28.05	8.08	27.92	88.9	6.4	3.3	3.8
HKLR HY/2011, HKLR HY/2011,		Mid-Flood Mid-Flood	Fine Fine	IS10(N) SR3(N)	17:29:17 16:20:27	9.5 1.0	Bottom Surface	3	2	28.03 28.25	8.08	27.95 27.80	89.0 97.7	6.5 7.0	3.2 2.9	4.6 3.4
HKLR HY/2011,	/03 2024-10-30	Mid-Flood	Fine	SR3(N)	16:20:45	1.0	Surface	1	2	28.27	8.10	27.79	98.9	7.1	2.9	4.3
HKLR HY/2011, HKLR HY/2011,		Mid-Flood Mid-Flood	Fine Fine	SR3(N) SR3(N)	16:20:33 16:20:18	2.3	Bottom	3	1 2	28.23	8.10 8.09	27.84 27.88	97.3 95.4	7.0	3.0	4.9
HKLR HY/2011, HKLR HY/2011,		Mid-Flood Mid-Flood	Fine Fine	SR3(N) SR4(N3)	16:20:18	2.3 1.0	Bottom Surface	1	1	28.17 28.22	8.09	27.88	95.4	6.7 7.0	3.2 2.9	6.0 3.7
HKLR HY/2011,	/03 2024-10-30	Mid-Flood	Fine	SR4(N3)	17:16:22	1.0	Surface	1	2	28.23	8.09	26.98	97.1	6.9	3.1	4.2
HKLR HY/2011, HKLR HY/2011,		Mid-Flood Mid-Flood	Fine Fine	SR4(N3) SR4(N3)	17:16:29 17:16:14	2.8	Bottom	3	2	28.22 27.88	8.09	27.05 27.06	96.6 95.7	6.9	3.3	3.1
HKLR HY/2011,	/03 2024-10-30	Mid-Flood	Fine	SR5(N)	17:20:32	1.0	Surface	1	1	28.30	8.11	26.41	94.7	6.9	2.6	4.6
HKLR HY/2011, HKLR HY/2011		Mid-Flood	Fine Fine	SR5(N) SR5(N)	17:19:50 17:20:20	1.0 4.5	Surface	1 2	2	28.25 28.07	8.12 8.09	26.48 27.75	94.1 89.2	6.8	2.6 2.8	4.1 5.0
HKLR HY/2011, HKLR HY/2011,		Mid-Flood Mid-Flood	Fine	SR5(N) SR5(N)	17:20:20	4.5	Middle Middle	2	2	28.07	8.10	27.74	89.2	6.5	2.8	4.5
HKLR HY/2011,	/03 2024-10-30	Mid-Flood	Fine	SR5(N)	17:19:26	8.0	Bottom	3	1	28.03	8.10	27.97	89.0	6.4	3.3	4.6
HKLR HY/2011, HKLR HY/2011,		Mid-Flood Mid-Flood	Fine Fine	SR5(N) SR10A(N)	17:20:08 18:20:48	8.0 1.0	Bottom Surface	3	2	28.03 28.19	8.09 8.10	27.97 27.06	89.6 93.7	6.5	3.4 2.7	3.8 5.2
HKLR HY/2011,	/03 2024-10-30	Mid-Flood	Fine	SRIUA(N)	18:20:01	1.0	Surface	1	2	28.23	8.12	27.10	93.9	6.8	2.6	4.8
HKLR HY/2011,	/03 2024-10-30	Mid-Flood	Fine	SR10A(N)	18:19:43	6.4	Middle	2	1	28.03	8.10	28.46	88.9	6.4	3.1	4.8 3.2
HKLR HY/2011, HKLR HY/2011,	/03 2024-10-30 /03 2024-10-30	Mid-Flood Mid-Flood	Fine Fine	SR10A(N) SR10A(N)	18:20:30 18:19:33	6.4 11.8	Middle Bottom	2	1	28.03 28.04	8.10 8.11	28.47 28.48	88.1 88.8	6.3	3.1 3.3	3.2
HKLR HY/2011,	/03 2024-10-30	Mid-Flood	Fine	SR10A(N)	18:20:19	11.8	Bottom	3	2	28.05	8.10	28.47	88.5	6.4	3.3	4.8
HKLR HY/2011, HKLR HY/2011,		Mid-Flood Mid-Flood	Fine Fine	SR10B(N2) SR10B(N2)	18:31:25 18:30:46	1.0	Surface Surface	1	1 2	28.22 28.22	8.10 8.10	27.12 27.02	92.5 92.4	6.7	2.5 2.5	4.0 4.1
HKLR HY/2011,		Mid-Flood Mid-Flood	Fine	SR10B(N2) SR10B(N2)	18:30:46	3.7	Middle	2	1	27.95	8.10	28.28	92.4 88.3	6.4	2.9	3.8
HKLR HY/2011,	/03 2024-10-30	Mid-Flood	Fine	SR10B(N2)	18:30:35	3.7	Middle	2	2	28.11	8.09	28.29	88.4	6.4	2.9	4.8
HKLR HY/2011, HKLR HY/2011,		Mid-Flood Mid-Flood	Fine Fine	SR10B(N2) SR10B(N2)	18:30:24 18:30:59	6.4	Bottom	3	2	28.07 28.10	8.09	28.42 28.36	88.2 88.0	6.3	3.2	3.1 4.4
HKLR HY/2011/		Mid-Flood	Fine	CS2(A)	16:30:15	1.0	Surface	1	1	28.13	8.11	26.59	97.0	7.0	2.5	4.1
HKLR HY/2011,	/03 2024-10-30	Mid-Flood	Fine	CS2(A)	16:29:41	1.0	Surface	1	2	28.11	8.11	26.61	97.1	7.1	2.5	4.2
HKLR HY/2011, HKLR HY/2011,		Mid-Flood Mid-Flood	Fine Fine	CS2(A) CS2(A)	16:30:04 16:29:31	3.3	Middle Middle	2	2	27.98 27.94	8.09 8.10	27.82 27.82	91.7 91.4	6.7	2.8	5.6 4.1
HKLR HY/2011,	/03 2024-10-30	Mid-Flood	Fine	CS2(A)	16:29:54	5.5	Bottom	3	1	27.96	8.09	28.01	91.5	6.6	3.5	4.9
HKLR HY/2011,		Mid-Flood	Fine	CS2(A)	16:29:20	5.5	Bottom	3	2	27.94	8.09	28.03	90.9	6.6	3.4	4.9
HKLR HY/2011, HKLR HY/2011,		Mid-Flood Mid-Flood	Fine Fine	CS(Mf)5 CS(Mf)5	18:07:33 18:08:10	1.0	Surface Surface	1	2	28.22 28.20	8.10 8.10	27.06 27.06	92.5 93.1	6.6	2.5 2.3	3.4
HKLR HY/2011,	/03 2024-10-30	Mid-Flood	Fine	CS(Mf)5	18:07:57	6.2	Middle	2	1	27.76	8.04	28.39	87.9	6.3	2.8	3.5
HKLR HY/2011, HKLR HY/2011,		Mid-Flood Mid-Flood	Fine Fine	CS(Mf)5 CS(Mf)5	18:07:18 18:07:47	6.2 11.4	Middle Bottom	3	2	27.76 27.78	8.04	28.40 27.98	88.1 87.3	6.3	2.7 3.0	3.4
HKLR HY/2011		Mid-Flood	Fine	CS(Mf)5	18:07:07	11.4	Bottom	3	2	27.76	8.04	28.39	87.5	6.2	3.0	3.5

Project Works	Date (yyyy-mm-dd)	Tide	Weather Condition	Station	Time	Depth, m	Level	Level_Code	Replicate	Temperature, °C	pН	Salinity, ppt	DO, %	DO, mg/L	Turbidity, NTU	SS, mg/L
HKLR HY/2011/03 HKLR HY/2011/03 HKLR HY/2011/03	2024-11-01 2024-11-01 2024-11-01	Mid-Ebb Mid-Ebb Mid-Ebb	Cloudy Cloudy Cloudy	ISS ISS ISS	11:47:33 11:48:18 11:47:24	1.0 1.0 4.2	Surface Surface Middle	1 1 2	1 2 1	27.95 28.03 28.10	7.99 7.99 7.98	27.11 27.11 27.45	77.9 76.0 76.0	5.4 5.3 5.3	3.4 3.4 3.4	3.6 3.4 5.2
HKLR HY/2011/03 HKLR HY/2011/03	2024-11-01 2024-11-01	Mid-Ebb Mid-Ebb	Cloudy	ISS ISS	11:47:58 11:47:06	4.2 7.4	Middle Bottom	2 3	2	27.98 28.07	8.01 7.99	27.33 27.01	75.6 75.3	5.3 5.2	3.4 3.4	5.3 6.3
HKLR HY/2011/03 HKLR HY/2011/03 HKLR HY/2011/03	2024-11-01 2024-11-01 2024-11-01	Mid-Ebb Mid-Ebb Mid-Ebb	Cloudy Cloudy Cloudy	ISS IS(Mf)6 IS(Mf)6	11:47:46 11:56:39 11:57:02	7.4 1.0 1.0	Surface Surface	3 1 1	2 1 2	28.02 28.08 28.07	8.00 8.02 8.02	27.44 27.14 27.13	74.8 79.4 79.0	5.2 5.5 5.5	3.5 3.4 3.4	5.0 4.8 3.7
HKLR HY/2011/03 HKLR HY/2011/03	2024-11-01 2024-11-01 2024-11-01	Mid-Ebb Mid-Ebb	Cloudy Cloudy	IS(Mf)6 IS(Mf)6	11:56:26 11:56:49	2.1 2.1	Bottom Bottom	3 3	1 2	28.07 28.05 28.02	8.02 8.01 8.02	27.16 27.15	79.0 79.0 79.4	5.5 5.5	3.4 3.5 3.4	6.1 4.7
HKLR HY/2011/03 HKLR HY/2011/03	2024-11-01 2024-11-01	Mid-Ebb Mid-Ebb	Cloudy Cloudy	IS7	12:06:55 12:07:11	1.0 1.0	Surface Surface	1 1	1 2	28.11 28.08	8.01 8.01	27.11 27.09	80.1 79.3	5.6 5.5	3.3 3.3	4.1 4.1
HKLR HY/2011/03 HKLR HY/2011/03	2024-11-01 2024-11-01	Mid-Ebb Mid-Ebb	Cloudy	IS7	12:06:38	2.0	Bottom Bottom	3	2	27.88 28.15	8.01 8.01	27.19 27.14	79.9 79.6 79.2	5.5	3.3	5.3 4.9
HKLR HY/2011/03 HKLR HY/2011/03 HKLR HY/2011/03	2024-11-01 2024-11-01 2024-11-01	Mid-Ebb Mid-Ebb Mid-Ebb	Cloudy Cloudy Cloudy	IS8(N) IS8(N) IS8(N)	12:40:48 12:41:12 12:40:32	1.0 1.0 2.8	Surface Surface Bottom	1 1 3	1 2 1	28.03 28.03 27.89	8.00 8.01 7.99	27.10 27.10 27.10	79.2 79.6 78.5	5.5 5.5 5.4	3.6 3.5 3.6	6.2 7.1 3.8
HKLR HY/2011/03 HKLR HY/2011/03	2024-11-01 2024-11-01	Mid-Ebb Mid-Ebb	Cloudy	IS8(N) IS(Mf)9	12:41:00 12:16:52	2.8	Bottom Surface	3	2	27.93 28.05	8.00 8.01	27.16 27.13	79.3 79.8	5.5 5.5	3.6 3.5	4.2 5.1
HKLR HY/2011/03 HKLR HY/2011/03 HKLR HY/2011/03	2024-11-01 2024-11-01 2024-11-01	Mid-Ebb Mid-Ebb	Cloudy Cloudy Cloudy	IS(Mf)9 IS(Mf)9	12:17:28 12:16:41 12:16:59	2.5	Surface Bottom	3	1	28.03 28.03 28.00	8.01 8.00 8.00	27.14 27.20 27.16	79.3 78.9 79.1	5.5 5.5 5.5	3.6 3.6 3.6	4.4 5.1 4.6
HKLR HY/2011/03 HKLR HY/2011/03 HKLR HY/2011/03	2024-11-01 2024-11-01 2024-11-01	Mid-Ebb Mid-Ebb Mid-Ebb	Fine Fine	IS(Mf)9 IS10(N) IS10(N)	12:43:02 12:43:41	2.5 1.0 1.0	Surface Surface	1 1	1 2	28.12 28.15	8.12 8.12	27.62 27.60	93.5 94.0	6.6	2.5 2.5	3.6 4.2
HKLR HY/2011/03 HKLR HY/2011/03	2024-11-01 2024-11-01	Mid-Ebb Mid-Ebb	Fine Fine	IS10(N) IS10(N)	12:43:27 12:42:50	5.3 5.3	Middle Middle	2 2	1 2	27.95 27.94	8.10 8.10	28.38 28.37	91.0 91.0	6.5 6.5	2.8 2.8	4.0 3.3
HKLR HY/2011/03 HKLR HY/2011/03 HKLR HY/2011/03	2024-11-01 2024-11-01 2024-11-01	Mid-Ebb Mid-Ebb Mid-Ebb	Fine Fine Cloudy	IS10(N) IS10(N) SR3(N)	12:42:40 12:43:17 11:35:38	9.5 9.5 1.0	Bottom Bottom Surface	3 3	2	27.96 27.97 27.82	8.10 8.10 8.00	28.44 28.43 27.13	90.9 90.6 79.8	6.5 6.4 5.6	3.0 3.1 3.5	4.0 3.1 4.8
HKLR HY/2011/03 HKLR HY/2011/03	2024-11-01 2024-11-01	Mid-Ebb Mid-Ebb	Cloudy	SR3(N) SR3(N)	11:35:59 11:35:24	1.0	Surface Bottom	1 3	2	27.92 27.84	8.00 8.00	27.11 27.16	80.3 80.5	5.6 5.6	3.5 3.5	5.5 4.6
HKLR HY/2011/03 HKLR HY/2011/03	2024-11-01 2024-11-01	Mid-Ebb Mid-Ebb	Cloudy	SR3(N) SR4(N3)	11:35:45 12:30:57	2.2 1.0	Bottom Surface	3 1	2	27.90 27.93	8.01 7.99	27.18 27.20	80.3 79.5	5.6 5.5	3.6 3.6	5.2 5.9
HKLR HY/2011/03 HKLR HY/2011/03 HKLR HY/2011/03	2024-11-01 2024-11-01 2024-11-01	Mid-Ebb Mid-Ebb Mid-Ebb	Cloudy Cloudy Cloudy	SR4(N3) SR4(N3) SR4(N3)	12:31:27 12:30:38 12:31:09	1.0 2.7 2.7	Surface Bottom Bottom	3 3	2 1 2	28.00 27.82 27.83	7.99 7.99 7.99	27.21 27.22 27.24	78.8 78.6 78.7	5.5 5.5 5.5	3.6 3.6 3.5	4.9 4.5 4.8
HKLR HY/2011/03 HKLR HY/2011/03	2024-11-01 2024-11-01	Mid-Ebb Mid-Ebb	Fine Fine	SR5(N) SR5(N)	12:33:53 12:33:12	1.0	Surface Surface	1 1	1 2	28.12 28.09	8.13 8.13	27.51 27.56	95.0 94.2	6.8	2.6 2.6	4.4
HKLR HY/2011/03 HKLR HY/2011/03	2024-11-01 2024-11-01	Mid-Ebb Mid-Ebb	Fine Fine	SR5(N) SR5(N)	12:33:41 12:33:00	4.5 4.5	Middle Middle	2 2	2	27.97 27.97	8.10 8.11	28.31 28.31	91.3 91.1	6.5 6.5	2.8	3.8 4.6
HKLR HY/2011/03 HKLR HY/2011/03 HKLR HY/2011/03	2024-11-01 2024-11-01 2024-11-01	Mid-Ebb Mid-Ebb Mid-Ebb	Fine Fine Fine	SR5(N) SR5(N) SR10A(N)	12:33:30 12:32:48 13:34:49	7.9 7.9 1.0	Bottom Bottom Surface	3 3 1	1 2 1	27.94 27.94 28.11	8.10 8.11 8.13	28.45 28.45 28.12	91.5 91.1 93.8	6.5 6.5 6.6	3.2 3.2 2.3	3.7 3.2 3.8
HKLR HY/2011/03 HKLR HY/2011/03	2024-11-01 2024-11-01	Mid-Ebb Mid-Ebb	Fine Fine	SR10A(N) SR10A(N)	13:34:00 13:34:28	1.0 6.4	Surface Middle	1 2	2	28.12 27.98	8.13 8.11	28.14 28.95	94.1 89.7	6.7 6.3	2.3 2.6	3.9 5.0
HKLR HY/2011/03 HKLR HY/2011/03 HKLR HY/2011/03	2024-11-01 2024-11-01 2024-11-01	Mid-Ebb Mid-Ebb Mid-Ebb	Fine Fine Fine	SR10A(N) SR10A(N) SR10A(N)	13:33:45 13:33:34 13:34:17	6.4 11.8	Middle Bottom	3	2 1 2	27.97 27.98 28.00	8.11 8.12 8.11	28.96 28.98 28.94	90.7 90.7 90.1	6.4 6.4	2.6 2.7 2.7	5.6 5.8 5.5
HKLR HY/2011/03 HKLR HY/2011/03 HKLR HY/2011/03	2024-11-01 2024-11-01 2024-11-01	Mid-Ebb Mid-Ebb Mid-Ebb	Fine Fine Fine	SR10A(N) SR10B(N2) SR10B(N2)	13:34:17 13:46:38 13:47:21	11.8 1.0 1.0	Surface Surface	3 1 1	2 1 2	28.00 28.12 28.12	8.11 8.12 8.12	28.94 28.12 28.17	90.1 92.9 92.8	6.4 6.6 6.6	2.7 2.2 2.1	5.5 4.2 5.3
HKLR HY/2011/03 HKLR HY/2011/03	2024-11-01 2024-11-01	Mid-Ebb Mid-Ebb	Fine Fine	SR10B(N2) SR10B(N2)	13:47:09 13:46:27	3.7 3.7	Middle Middle	2 2	1 2	27.95 28.03	8.11 8.11	28.83 28.83	90.0 90.0	6.3 6.4	2.4 2.4	5.7 5.7
HKLR HY/2011/03 HKLR HY/2011/03 HKLR HY/2011/03	2024-11-01 2024-11-01 2024-11-01	Mid-Ebb Mid-Ebb Mid-Ebb	Fine Fine Fine	SR10B(N2) SR10B(N2) CS2(A)	13:46:17 13:46:52 11:40:37	6.4 6.4 1.0	Bottom Bottom Surface	3 3 1	1 2 1	28.01 28.04 27.94	8.11 8.10 8.12	28.91 28.87 27.63	89.9 89.8 97.4	6.3 6.3	2.7 2.7 2.5	5.0 5.9 5.0
HKLR HY/2011/03 HKLR HY/2011/03	2024-11-01 2024-11-01 2024-11-01	Mid-Ebb Mid-Ebb	Fine Fine	CS2(A) CS2(A)	11:41:12 11:41:00	1.0	Surface Middle	1 2	2	27.94 27.95 27.84	8.12 8.11	27.62 28.37	97.1 93.5	6.9	2.4 2.9	5.1 4.6
HKLR HY/2011/03 HKLR HY/2011/03	2024-11-01 2024-11-01	Mid-Ebb Mid-Ebb	Fine Fine	CS2(A) CS2(A)	11:40:25 11:40:51	3.3 5.5	Middle Bottom	2 3	2	27.82 27.83	8.11 8.10	28.37 28.51	93.6 93.4	6.7 6.7	3.0 3.4	6.1 4.0
HKLR HY/2011/03 HKLR HY/2011/03 HKLR HY/2011/03	2024-11-01 2024-11-01 2024-11-01	Mid-Ebb Mid-Ebb Mid-Ebb	Fine Cloudy Cloudy	CS2(A) CS(Mf)5 CS(Mf)5	11:40:14 13:24:06 13:24:48	5.5 1 1	Surface Surface	3 1 1	2 1 2	27.82 28.00 28.07	8.10 8.02 8.03	28.53 27.11 27.05	93.3 76.9 75.6	6.6 5.3 5.3	3.3 3.4 3.4	5.9 3.2 3.9
HKLR HY/2011/03 HKLR HY/2011/03	2024-11-01 2024-11-01 2024-11-01	Mid-Ebb Mid-Ebb	Cloudy	CS(Mf)5 CS(Mf)5	13:23:49 13:24:34	5.8	Middle Middle	2 2	1 2	27.78 27.79	8.02 8.02	27.33 27.32	76.2 74.6	5.3 5.2	3.5 3.6	5.1 4.5
HKLR HY/2011/03 HKLR HY/2011/03	2024-11-01 2024-11-01	Mid-Ebb Mid-Ebb	Cloudy	CS(Mf)5 CS(Mf)5	13:23:23 13:24:16	10.6 10.6	Bottom Bottom	3	2	27.80 27.82	8.02 8.02	27.35 27.33	75.1 74.3	5.2 5.2	3.6 3.6	5.2 4.4
HKLR HY/2011/03 HKLR HY/2011/03 HKLR HY/2011/03	2024-11-01 2024-11-01 2024-11-01	Mid-Flood Mid-Flood Mid-Flood	Sunny Sunny Sunny	ISS ISS ISS	07:11:45 07:12:31 07:11:25	1 1 4.2	Surface Surface Middle	1 1 2	1 2 1	28.22 28.30 28.02	8.01 8.02 8.01	27.03 27.00 27.30	78.4 78.6 77.4	5.5 5.5 5.4	3.5 3.5 3.4	5.5 4.7 4.9
HKLR HY/2011/03 HKLR HY/2011/03	2024-11-01 2024-11-01	Mid-Flood Mid-Flood	Sunny Sunny	ISS ISS	07:12:09 07:11:01	4.2 7.4	Middle Bottom	2 3	2	28.02 28.04	8.01 8.01	27.31 27.29	78.6 77.0	5.5 5.4	3.4 3.4	5.1 4.0
HKLR HY/2011/03 HKLR HY/2011/03 HKLR HY/2011/03	2024-11-01 2024-11-01 2024-11-01	Mid-Flood Mid-Flood Mid-Flood	Sunny	ISS IS(Mf)6 IS(Mf)6	07:11:59 06:59:39 07:00:02	7.4 1.0	Surface Surface	3 1 1	2 1 2	28.03 27.99	7.96 7.96	27.34 26.82 26.81	75.2 81.9	5.3	3.4 3.4	4.7 4.0 4.8
HKLR HY/2011/03 HKLR HY/2011/03 HKLR HY/2011/03	2024-11-01 2024-11-01 2024-11-01	Mid-Flood Mid-Flood	Sunny Sunny Sunny	IS(Mf)6 IS(Mf)6	06:59:26 06:59:52	1.0 2.0 2.0	Bottom Bottom	3 3	1 2	27.98 27.97 27.98	7.95 7.95	26.82 26.83	81.3 81.4 81.4	5.7 5.7 5.7	3.4 3.4 3.5	4.2 5.0
HKLR HY/2011/03 HKLR HY/2011/03	2024-11-01 2024-11-01	Mid-Flood Mid-Flood	Sunny Sunny	IS7	06:49:39 06:50:05	1.0 1.0	Surface Surface	1 1	1 2	28.25 28.00	8.01 8.01	26.96 26.95	82.4 81.8	5.7 5.7	3.5 3.5	4.1 4.2
HKLR HY/2011/03 HKLR HY/2011/03 HKLR HY/2011/03	2024-11-01 2024-11-01 2024-11-01	Mid-Flood Mid-Flood Mid-Flood	Sunny Sunny Sunny	IS7 IS7 IS8(N)	06:49:11 06:49:49 06:17:38	2 2 1	Bottom Bottom Surface	3 3 1	1 2 1	28.17 28.16 28.19	8.00 8.00	26.93 26.94 26.82	81.9 82.1 82.0	5.7 5.7 5.7	3.5 3.5 3.6	5.2 5.1 4.7
HKLR HY/2011/03 HKLR HY/2011/03	2024-11-01 2024-11-01	Mid-Flood Mid-Flood	Sunny	IS8(N) IS8(N)	06:18:08 06:17:22	1 2.8	Surface Bottom	1 3	2	28.21 28.19	8.00 7.99	26.83 26.81	81.5 81.8	5.7	3.4 3.6	5.1 4.4
HKLR HY/2011/03 HKLR HY/2011/03	2024-11-01 2024-11-01	Mid-Flood Mid-Flood	Sunny	IS8(N) IS(Mf)9	06:17:48 06:38:50	2.8	Bottom Surface	3	1	28.14 28.17	7.99 8.00	26.82 26.81	80.4 81.6	5.6 5.7	3.5 3.4	4.6 4.0
HKLR HY/2011/03 HKLR HY/2011/03 HKLR HY/2011/03	2024-11-01 2024-11-01 2024-11-01	Mid-Flood Mid-Flood Mid-Flood	Sunny Sunny Sunny	IS(Mf)9 IS(Mf)9 IS(Mf)9	06:39:13 06:38:26 06:39:02	1.0 2.6 2.6	Surface Bottom Bottom	3 3	1 2	28.08 28.11 28.01	7.99 7.99	26.82 26.82 26.81	82.3 81.8 82.1	5.7 5.7 5.7	3.4 3.6 3.6	4.7 5.4 5.4
HKLR HY/2011/03 HKLR HY/2011/03	2024-11-01 2024-11-01	Mid-Flood Mid-Flood	Fine Fine	IS10(N) IS10(N)	06:42:11 06:42:49	1.0 1.0	Surface Surface	1 1	1 2	27.93 27.96	8.13 8.13	27.64 27.65	94.4 94.9	6.7 6.8	2.3 2.3	5.1 5.0
HKLR HY/2011/03 HKLR HY/2011/03	2024-11-01 2024-11-01	Mid-Flood Mid-Flood	Fine Fine	IS10(N) IS10(N)	06:42:35	5.3	Middle Middle	2 2	2	27.87 27.87	8.11 8.11	28.49 28.48	91.0 91.1	6.5	2.7	4.6
HKLR HY/2011/03 HKLR HY/2011/03 HKLR HY/2011/03	2024-11-01 2024-11-01 2024-11-01	Mid-Flood Mid-Flood Mid-Flood	Fine Fine Sunny	IS10(N) IS10(N) SR3(N)	06:42:25 06:41:45 07:22:07	9.6 9.6 1.0	Bottom Bottom Surface	3 3 1	1 2 1	27.88 27.87 28.12	8.11 8.11 8.00	28.50 28.52 27.09	91.1 91.3 79.9	6.5 6.5 5.6	3.2 3.1 3.4	4.4 5.4 5.9
HKLR HY/2011/03 HKLR HY/2011/03	2024-11-01 2024-11-01	Mid-Flood Mid-Flood	Sunny	SR3(N) SR3(N)	07:22:42	1.0 2.0	Surface Bottom	3	1	28.11 28.09	8.00 7.99	27.12 27.13	80.4 79.7	5.6 5.5	3.5 3.4	4.8 5.8
HKLR HY/2011/03 HKLR HY/2011/03 HKLR HY/2011/03	2024-11-01 2024-11-01 2024-11-01	Mid-Flood Mid-Flood Mid-Flood	Sunny Sunny Sunny	SR3(N) SR4(N3) SR4(N3)	07:22:20 06:27:37 06:28:06	2.0 1.0 1.0	Surface Surface	3 1 1	2 1 2	28.06 28.20 28.19	8.00 8.03 8.03	27.14 26.82 26.82	80.2 81.7 81.9	5.6 5.7 5.7	3.4 3.5 3.5	5.0 4.7 5.3
HKLR HY/2011/03 HKLR HY/2011/03	2024-11-01 2024-11-01	Mid-Flood Mid-Flood	Sunny Sunny	SR4(N3) SR4(N3)	06:27:25 06:27:47	2.6 2.6	Bottom Bottom	3	1 2	28.07 28.12	8.02 8.03	26.81 26.81	81.3 82.0	5.7 5.7	3.5 3.5	4.3 4.7
HKLR HY/2011/03 HKLR HY/2011/03	2024-11-01 2024-11-01	Mid-Flood Mid-Flood	Fine Fine	SR5(N) SR5(N)	06:52:37 06:51:54	1.0	Surface Surface	1 1 2	2	27.96 27.96 27.89	8.13 8.13	27.69 27.68	93.0 93.1	6.6 6.6	2.4	4.5 4.0 4.4
HKLR HY/2011/03 HKLR HY/2011/03 HKLR HY/2011/03	2024-11-01 2024-11-01 2024-11-01	Mid-Flood Mid-Flood Mid-Flood	Fine Fine Fine	SR5(N) SR5(N) SR5(N)	06:51:42 06:52:22 06:51:29	4.4 4.4 7.8	Middle Middle Bottom	2 2 3	1 2 1	27.89 27.89 27.86	8.11 8.11 8.11	28.45 28.44 28.54	90.4 90.2 90.6	6.4 6.4 6.4	2.7 2.7 3.0	4.4 4.3 6.5
HKLR HY/2011/03 HKLR HY/2011/03	2024-11-01 2024-11-01	Mid-Flood Mid-Flood	Fine Fine	SR5(N) SR10A(N)	06:52:11 05:49:52	7.8 1.0	Bottom Surface	3	2	27.88 28.04	8.11 8.12	28.54 27.91	90.4 92.6	6.4 6.6	3.1 2.0	7.3 5.8
HKLR HY/2011/03 HKLR HY/2011/03 HKLR HY/2011/03	2024-11-01 2024-11-01 2024-11-01	Mid-Flood Mid-Flood Mid-Flood	Fine Fine Fine	SR10A(N) SR10A(N) SR10A(N)	05:49:10 05:49:35 05:48:54	1.0 6.4 6.4	Surface Middle Middle	2 2	2 1 2	28.06 27.92 27.92	8.12 8.10 8.10	27.83 28.73 28.72	92.6 89.1 89.8	6.6 6.3 6.4	2.0 2.2 2.2	6.2 5.4 5.2
HKLR HY/2011/03 HKLR HY/2011/03	2024-11-01 2024-11-01 2024-11-01	Mid-Flood Mid-Flood	Fine Fine	SR10A(N) SR10A(N)	05:48:44 05:49:25	11.8 11.8	Bottom Bottom	3 3	1 2	27.92 27.93 27.96	8.10 8.10	28.72 28.76 28.77	89.8 89.8 89.4	6.4	2.2 2.6 2.6	4.0 4.8
HKLR HY/2011/03 HKLR HY/2011/03	2024-11-01 2024-11-01	Mid-Flood Mid-Flood	Fine Fine	SR10B(N2) SR10B(N2)	05:39:46 05:39:03	1.0 1.0	Surface Surface	1	1 2	28.06 28.07	8.12 8.10	27.90 27.90	96.2 96.1	6.8 6.8	2.0 2.1	5.1 5.7
HKLR HY/2011/03 HKLR HY/2011/03 HKLR HY/2011/03	2024-11-01 2024-11-01 2024-11-01	Mid-Flood Mid-Flood Mid-Flood	Fine Fine Fine	SR10B(N2) SR10B(N2) SR10B(N2)	05:38:47 05:39:30 05:39:19	3.7 3.7 6.3	Middle Middle Bottom	2 2 3	1 2 1	27.95 27.97 27.95	8.08 8.10 8.09	28.62 28.57 28.73	92.3 91.1 90.3	6.5 6.5 6.4	2.3 2.3 2.6	5.6 4.7 4.3
HKLR HY/2011/03 HKLR HY/2011/03	2024-11-01 2024-11-01	Mid-Flood Mid-Flood	Fine Fine	SR10B(N2) SR10B(N2) CS2(A)	05:38:36 07:46:24	6.3 1.0	Bottom Surface	3	2	27.86 27.86	8.08 8.14	28.76 27.60	90.6 94.6	6.4 6.8	2.5 2.8	4.2 4.9
HKLR HY/2011/03 HKLR HY/2011/03	2024-11-01 2024-11-01	Mid-Flood Mid-Flood	Fine Fine	CS2(A) CS2(A)	07:45:45	1.0 3.3	Surface Middle	1 2	1	27.85 27.80	8.14 8.13	27.67 28.37	94.6 92.1	6.8	2.8 3.0	4.3 5.0
HKLR HY/2011/03 HKLR HY/2011/03 HKLR HY/2011/03	2024-11-01 2024-11-01 2024-11-01	Mid-Flood Mid-Flood Mid-Flood	Fine Fine Fine	CS2(A) CS2(A) CS2(A)	07:45:33 07:45:22 07:46:00	3.3 5.5 5.5	Middle Bottom Bottom	3 3	2 1 2	27.81 27.78 27.79	8.14 8.13 8.13	28.37 28.51 28.50	91.9 91.6 91.7	6.6 6.5 6.5	3.1 3.3 3.5	4.7 4.5 5.0
HKLR HY/2011/03 HKLR HY/2011/03	2024-11-01 2024-11-01	Mid-Flood Mid-Flood	Sunny Sunny	CS(Mf)5 CS(Mf)5	05:31:22 05:32:14	1.0 1.0	Surface Surface	1 1	1 2	28.20 28.21	8.02 7.99	27.00 26.97	78.8 80.3	5.5 5.6	3.5 3.5	4.8 3.9
HKLR HY/2011/03 HKLR HY/2011/03	2024-11-01 2024-11-01	Mid-Flood Mid-Flood	Sunny	CS(Mf)5 CS(Mf)5	05:31:05 05:31:51	5.9 5.9	Middle Middle	2 2	2	28.12 28.20	8.00 7.97	27.25 27.21	77.7 79.4	5.4 5.5	3.5 3.4	5.0 4.0
HKLR HY/2011/03 HKLR HY/2011/03 HKLR HY/2011/03	2024-11-01 2024-11-01 2024-11-04	Mid-Flood Mid-Flood Mid-Ebb	Sunny Sunny Fine	CS(Mf)5 CS(Mf)5 IS5	05:30:45 05:31:38 13:29:19	10.8 10.8 1.0	Bottom Bottom Surface	3 3 1	1 2 1	28.08 28.10 27.76	7.99 7.96 8.12	27.25 27.35 27.08	77.3 78.7 97.0	5.4 5.5 7.0	3.5 3.5 3.2	5.2 4.3 3.1
HKLR HY/2011/03	2024-11-04	Mid-Ebb	Fine	IS5	13:30:00	1.0	Surface	1	2	27.83	8.12	27.04	97.9	7.1	3.3	3.8

	orks Date (yyyy-mm-		Weather Condition	Station	Time	Depth, m	Level	Level_Code	Replicate	Temperature, °C	pН	Salinity, ppt	DO, %	DO, mg/L	Turbidity, NTU	SS, mg/L
HKLR HY/20	011/03 2024-11-04 011/03 2024-11-04 011/03 2024-11-04	Mid-Ebb Mid-Ebb Mid-Ebb	Fine Fine Fine	IS5 IS5 IS5	13:29:45 13:29:08 13:28:58	4.2 4.2 7.4	Middle Middle Bottom	2 2 3	1 2 1	27.58 27.55 27.53	8.09 8.08 8.08	27.43 27.41 27.71	92.0 91.7 91.4	6.7 6.6 6.6	3.7 3.7 3.8	3.8 3.5 4.7
HKLR HY/20 HKLR HY/20	011/03 2024-11-04 011/03 2024-11-04	Mid-Ebb Mid-Ebb	Fine Fine	IS5 IS(Mf)6	13:29:35 13:38:14	7.4 1.0	Bottom Surface	3	2	27.55 27.83	8.08 8.12	27.73 27.24	92.1 100.0	6.7 7.3	3.8 3.1	3.6 4.4
HKLR HY/20	011/03 2024-11-04 011/03 2024-11-04 011/03 2024-11-04	Mid-Ebb Mid-Ebb Mid-Ebb	Fine Fine Fine	IS(Mf)6 IS(Mf)6 IS(Mf)6	13:37:56 13:38:05 13:37:47	1.0 2.2 2.2	Surface Bottom Bottom	3 3	2 1 2	27.81 27.79 27.75	8.12 8.11 8.12	26.77 27.29 27.09	99.1 98.4 96.6	7.2 7.1 7.0	3.1 3.8 3.9	3.5 5.0 3.8
HKLR HY/20	011/03 2024-11-04 011/03 2024-11-04 011/03 2024-11-04	Mid-Ebb Mid-Ebb	Fine Fine	IS(MT)6 IS7	13:47:30 13:47:11	1.0 1.0	Surface Surface	1 1	1 2	27.75 27.83 27.82	8.12 8.13 8.13	27.08 27.23	100.1 99.4	7.3 7.2	2.9 3.2	3.8 3.1 4.7
HKLR HY/20 HKLR HY/20	011/03 2024-11-04 011/03 2024-11-04	Mid-Ebb Mid-Ebb	Fine Fine	IS7	13:47:04 13:47:19	2.3 2.3	Bottom Bottom	3	1 2	27.77 27.79	8.13 8.13	27.15 27.27	98.0 98.8	7.1 7.2	3.4 3.4	4.6 4.7
HKLR HY/20	011/03 2024-11-04 011/03 2024-11-04 011/03 2024-11-04	Mid-Ebb Mid-Ebb Mid-Fbb	Fine Fine Fine	IS8(N) IS8(N)	14:19:12 14:19:29 14:19:20	1.0	Surface Surface	1	2	27.81 27.81 27.79	8.10 8.11 8.09	26.79 26.79 26.86	97.3 98.3 97.5	7.1	3.3 3.2 3.6	3.2 4.5 3.5
HKLR HY/20	011/03 2024-11-04 011/03 2024-11-04 011/03 2024-11-04	Mid-Ebb Mid-Ebb	Fine Fine	IS8(N) IS8(N) IS(Mf)9	14:19:02 13:56:35	2.9 2.9 1.0	Bottom Bottom Surface	3 3 1	1 2 1	27.79 27.73 27.81	8.09 8.12	26.90 27.20	96.5 99.2	7.1 7.0 7.2	3.7 3.1	4.0
HKLR HY/20	011/03 2024-11-04 011/03 2024-11-04	Mid-Ebb Mid-Ebb	Fine Fine	IS(Mf)9 IS(Mf)9	13:56:15 13:56:24	1.0 2.5	Surface Bottom	1 3	2	27.81 27.78	8.12 8.12	27.21 27.16	98.3 98.4	7.1 7.1	3.2 3.5	4.2 3.5
HKLR HY/20	011/03 2024-11-04 011/03 2024-11-04 011/03 2024-11-04	Mid-Ebb Mid-Ebb Mid-Ebb	Fine Fine Fine	IS(Mf)9 IS10(N) IS10(N)	13:56:07 14:28:51 14:28:12	2.5 1.0 1.0	Surface Surface	3	1	27.74 27.73 27.72	8.11 8.09 8.09	27.28 27.72 27.66	97.8 90.9 90.3	7.1 6.5 6.4	3.3 3.0 3.1	4.3 4.6 4.0
HKLR HY/20	011/03 2024-11-04 011/03 2024-11-04	Mid-Ebb Mid-Ebb	Fine Fine	IS10(N) IS10(N)	14:28:00	5.3	Middle Middle	2 2	1 2	27.35 27.37	8.07 8.07	28.91 28.82	87.1 87.1	6.2	3.6 3.6	5.6 4.5
HKLR HY/20	011/03 2024-11-04 011/03 2024-11-04	Mid-Ebb Mid-Ebb	Fine Fine	IS10(N) IS10(N)	14:28:28 14:27:50	9.6 9.6	Bottom Bottom	3	1 2	27.45 27.39	8.07 8.07	28.90 28.91	86.4 86.3	6.2	3.7	5.2 3.8
HKLR HY/20	011/03 2024-11-04 011/03 2024-11-04 011/03 2024-11-04	Mid-Ebb Mid-Ebb Mid-Ebb	Fine Fine Fine	SR3(N) SR3(N) SR3(N)	13:15:28 13:15:46 13:15:35	1.0 1.0 2.3	Surface Surface Bottom	1 1 3	2	27.81 27.82 27.79	8.11 8.11 8.12	27.42 27.44 27.19	98.5 99.5 97.9	7.1 7.2 7.1	3.5 3.4 3.5	4.2 4.6 4.6
HKLR HY/20	011/03 2024-11-04 011/03 2024-11-04	Mid-Ebb Mid-Ebb	Fine Fine	SR3(N) SR4(N3)	13:15:20 14:10:30	2.3	Bottom Surface	3	2	27.74 27.79	8.10 8.11	27.51 26.81	95.9 98.1	6.8 7.1	3.7 3.1	5.2 4.8
HKLR HY/20	011/03 2024-11-04 011/03 2024-11-04	Mid-Ebb Mid-Ebb	Fine Fine Fine	SR4(N3) SR4(N3) SR4(N3)	14:10:14	1.0 2.8 2.8	Surface Bottom	3	1	27.80 27.79	8.10 8.10 8.09	27.12 26.88 27.24	97.7 97.1 95.9	7.1	3.3 3.5 3.5	4.1 4.3 5.6
HKLR HY/20	011/03 2024-11-04 011/03 2024-11-04 011/03 2024-11-04	Mid-Ebb Mid-Ebb Mid-Ebb	Fine Fine	SR5(N) SR5(N)	14:10:06 14:17:31 14:16:46	1.0 1.0	Surface Surface	3 1 1	2 1 2	27.28 27.72 27.63	8.10 8.10	27.24 27.36 27.22	95.9 92.0 91.1	6.9 6.5 6.5	3.5 3.2 3.2	3.4 4.4
HKLR HY/20 HKLR HY/20	011/03 2024-11-04 011/03 2024-11-04	Mid-Ebb Mid-Ebb	Fine Fine	SR5(N) SR5(N)	14:17:19 14:16:34	4.9 4.9	Middle Middle	2 2	1 2	27.39 27.39	8.07 8.08	28.60 28.42	87.6 87.2	6.2 6.2	3.5 3.4	4.1 4.4
HKLR HY/20	011/03 2024-11-04 011/03 2024-11-04 011/03 2024-11-04	Mid-Ebb Mid-Ebb Mid-Ebb	Fine Fine Fine	SR5(N) SR5(N) SR10A(N)	14:17:09 14:16:22 15:21:24	8.7 8.7 1.0	Bottom Bottom Surface	3 3	1 2 1	27.38 27.41 27.74	8.07 8.08 8.10	28.81 28.37 28.28	87.3 86.9 91.1	6.2 6.1 6.4	3.8 3.7 3.0	4.4 4.6 5.2
HKLR HY/20	011/03 2024-11-04 011/03 2024-11-04 011/03 2024-11-04	Mid-Ebb Mid-Ebb	Fine Fine	SRIOA(N) SRIOA(N)	15:21:24 15:20:34 15:20:18	1.0	Surface Surface Middle	1 1 2	2	27.74 27.73 27.35	8.10 8.10 8.08	28.28 28.15 29.47	90.8 86.4	6.4 6.1	3.0 3.4	4.3 3.5
HKLR HY/20 HKLR HY/20	011/03 2024-11-04 011/03 2024-11-04	Mid-Ebb Mid-Ebb	Fine Fine	SR10A(N) SR10A(N)	15:21:03 15:20:08	6.6 12.1	Middle Bottom	2	2	27.36 27.37	8.08 8.09	29.48 29.58	86.1 86.0	6.1 6.1	3.4 3.6	3.4 4.1
HKLR HY/20	011/03 2024-11-04 011/03 2024-11-04 011/03 2024-11-04	Mid-Ebb Mid-Ebb Mid-Ebb	Fine Fine Fine	SR10A(N) SR10B(N2) SR10B(N2)	15:20:50 15:30:46 15:31:28	12.1 1.0 1.0	Surface Surface	3 1 1	2 1 2	27.45 27.75 27.80	8.08 8.09 8.09	29.62 27.97 27.99	85.6 91.3 91.5	6.1 6.5 6.5	3.6 2.9 2.9	4.9 3.9 3.9
HKLR HY/20	011/03 2024-11-04 011/03 2024-11-04 011/03 2024-11-04	Mid-Ebb Mid-Ebb	Fine Fine	SR10B(N2) SR10B(N2)	15:30:35 15:31:15	3.7	Middle Middle	2 2	1 2	27.44 27.30	8.08 8.08	29.50 29.40	87.7 87.7	6.2	3.1 3.1	4.2 3.9
HKLR HY/20	011/03 2024-11-04 011/03 2024-11-04	Mid-Ebb Mid-Ebb	Fine Fine	SR10B(N2) SR10B(N2)	15:30:25 15:31:01	6.3	Bottom	3	2	27.45 27.48	8.08 8.07	29.67 29.43	87.0 86.8	6.2	3.4	4.7 3.5
HKLR HY/20	011/03 2024-11-04 011/03 2024-11-04 011/03 2024-11-04	Mid-Ebb Mid-Ebb Mid-Ebb	Fine Fine Fine	CS2(A) CS2(A) CS2(A)	13:29:15 13:28:32 13:29:02	1.0 1.0 3.4	Surface Surface Middle	1 1 2	1 2 1	27.75 27.70 27.34	8.10 8.10 8.08	28.16 27.83 29.34	94.5 94.4 88.6	6.7 6.7 6.3	2.9 3.0 3.3	5.0 4.0 4.8
HKLR HY/20 HKLR HY/20	011/03 2024-11-04 011/03 2024-11-04	Mid-Ebb Mid-Ebb	Fine Fine	CS2(A) CS2(A)	13:28:19 13:28:06	3.4 5.8	Middle Bottom	2 3	2	27.38 27.31	8.09 8.08	29.20 29.47	88.8 88.7	6.3	3.4 3.8	4.1 5.0
HKLR HY/20	011/03 2024-11-04 011/03 2024-11-04 011/03 2024-11-04	Mid-Ebb Mid-Ebb Mid-Ebb	Fine Fine Fine	CS2(A) CS(Mf)5	13:28:51 15:00:52 15:01:30	5.8 1 1	Surface Surface	3 1	1 2	27.35 27.79 27.78	8.08 8.11 8.11	29.43 26.91 26.91	89.2 92.7 93.5	6.4 6.7 6.8	3.8 2.8 2.6	4.7 4.7 4.5
HKLR HY/20	011/03 2024-11-04 011/03 2024-11-04 011/03 2024-11-04	Mid-Ebb Mid-Ebb	Fine Fine	CS(Mf)5 CS(Mf)5 CS(Mf)5	15:01:16 15:00:37	6.2	Middle Middle	2 2	1 2	27.31 27.31	8.04 8.04	27.91 27.92	86.7 86.9	6.3	3.1 3.0	4.5 5.0
HKLR HY/20	011/03 2024-11-04 011/03 2024-11-04	Mid-Ebb Mid-Ebb	Fine Fine	CS(Mf)5 CS(Mf)5	15:01:06 15:00:27	11.4 11.4	Bottom Bottom	3	1 2	27.33 27.31	8.05 8.04	27.61 27.91	85.9 85.9	6.2 6.2	3.3 3.3	4.0 3.5
HKLR HY/20	011/03 2024-11-04 011/03 2024-11-04 011/03 2024-11-04	Mid-Flood Mid-Flood Mid-Flood	Fine Fine Fine	ISS ISS	09:24:21 09:23:29 09:24:07	1 1 4.2	Surface Surface Middle	1 1 2	1 2 1	27.65 27.68 27.35	8.12 8.13 8.07	28.44 28.44 29.13	93.3 94.4 86.8	6.5 6.6 6.0	3.0 2.9 3.4	3.6 4.1 4.2
HKLR HY/20	011/03 2024-11-04 011/03 2024-11-04	Mid-Flood Mid-Flood	Fine Fine	ISS ISS	09:23:16 09:23:44	4.2 7.4	Middle Bottom	2 3	2	27.35 27.28	8.07 8.06	29.14 29.19	86.7 85.5	6.0	3.3 3.8	4.4 4.0
HKLR HY/20	011/03 2024-11-04 011/03 2024-11-04 011/03 2024-11-04	Mid-Flood Mid-Flood	Fine Fine Fine	IS5 IS(Mf)6	09:23:06 09:14:50 09:15:09	7.4 1.0 1.0	Bottom Surface	3	1	27.34 27.72 27.75	8.07 8.13 8.14	29.17 28.43 28.42	85.8 97.2 97.6	6.0 6.7 6.8	3.8 3.0 3.0	4.0 5.0 5.0
HKLR HY/20	011/03 2024-11-04 011/03 2024-11-04 011/03 2024-11-04	Mid-Flood Mid-Flood Mid-Flood	Fine Fine	IS(Mf)6 IS(Mf)6 IS(Mf)6	09:14:37 09:14:59	2.2	Surface Bottom Bottom	3 3	1 2	27.63 27.67	8.11 8.12	28.52 28.50	96.9 96.9	6.7	3.3 3.3	4.1 5.8
HKLR HY/20 HKLR HY/20	011/03 2024-11-04 011/03 2024-11-04	Mid-Flood Mid-Flood	Fine	IS7 IS7	09:05:38 09:05:22	1.0 1.0	Surface Surface	1 1	1 2	27.76 27.72	8.13 8.13	28.42 28.44	96.8 96.3	6.7 6.7	2.9 2.9	4.5 4.5
HKLR HY/20	011/03 2024-11-04 011/03 2024-11-04 011/03 2024-11-04	Mid-Flood Mid-Flood Mid-Flood	Fine Fine Fine	IS7 IS7 IS8(N)	09:05:30 09:05:14 08:30:27	2.3 2.3	Bottom Bottom Surface	3 3	2	27.69 27.65 27.74	8.11 8.10 8.11	28.49 28.50 28.40	96.2 95.8 96.0	6.7 6.7	3.4 3.4 3.1	3.8 4.3 3.0
HKLR HY/20	011/03 2024-11-04 011/03 2024-11-04 011/03 2024-11-04	Mid-Flood Mid-Flood	Fine Fine	IS8(N) IS8(N)	08:31:04 08:30:36	1 3.0	Surface Bottom	1 3	2	27.69 27.60	8.11 8.09	28.41 28.56	96.7 95.3	6.7	3.1 3.5	3.3 4.9
HKLR HY/20	011/03 2024-11-04 011/03 2024-11-04	Mid-Flood Mid-Flood	Fine Fine	IS8(N) IS(Mf)9	08:30:16 08:56:19	3.0 1.0	Bottom Surface	3	1	27.58 27.76	8.09 8.13	28.58 28.41	94.8 96.6	6.6	3.6 2.8	4.6 3.7
HKLR HY/20	011/03 2024-11-04 011/03 2024-11-04 011/03 2024-11-04	Mid-Flood Mid-Flood Mid-Flood	Fine Fine Fine	IS(Mf)9 IS(Mf)9 IS(Mf)9	08:56:05 08:56:10 08:55:54	1.0 2.5 2.5	Surface Bottom Bottom	3 3	1 2	27.73 27.69 27.60	8.13 8.10 8.10	28.42 28.51 28.53	96.0 95.6 94.8	6.7 6.6 6.6	3.0 3.6 3.6	3.2 3.7 4.2
HKLR HY/20 HKLR HY/20	011/03 2024-11-04 011/03 2024-11-04	Mid-Flood Mid-Flood	Fine	IS10(N) IS10(N)	09:00:46 09:01:31	1.0	Surface Surface	1 1	1 2	27.59 27.63	8.13 8.13	28.08 28.06	92.0 92.7	6.5 6.6	3.0 3.0	5.6 4.5
HKLR HY/20	011/03 2024-11-04 011/03 2024-11-04 011/03 2024-11-04	Mid-Flood Mid-Flood Mid-Flood		IS10(N) IS10(N) IS10(N)	09:01:12 09:00:29 09:01:00	5.4 5.4 9.7	Middle Middle Bottom	2 2 3	1 2 1	27.40 27.37 27.47	8.11 8.11 8.11	29.31 29.33 29.30	88.0 87.3 87.0	6.2 6.2 6.2	3.3 3.4 3.8	5.3 4.4 5.2
HKLR HY/20	011/03 2024-11-04 011/03 2024-11-04 011/03 2024-11-04	Mid-Flood Mid-Flood		IS10(N) SR3(N)	09:00:18 09:36:27	9.7	Bottom Surface	3	2	27.33 27.70	8.11 8.13	29.44 28.84	86.9 95.8	6.1	3.7 3.0	4.4 3.8
HKLR HY/20 HKLR HY/20	011/03 2024-11-04 011/03 2024-11-04	Mid-Flood Mid-Flood	Fine Fine	SR3(N) SR3(N)	09:36:12 09:36:20	1.0 2.3	Surface Bottom	3	2	27.69 27.67	8.13 8.12	28.85 28.89	94.7 94.7	6.6 6.6	3.2 3.5	3.9 4.2
HKLR HY/20	011/03 2024-11-04 011/03 2024-11-04 011/03 2024-11-04	Mid-Flood Mid-Flood Mid-Flood		SR3(N) SR4(N3) SR4(N3)	09:36:02 08:40:46 08:41:05	2.3 1.0 1.0	Surface Surface	3 1 1	2 1 2	27.61 27.67 27.73	8.11 8.11 8.11	28.91 28.41 28.40	93.2 95.7 95.3	6.5 6.7 6.6	3.7 2.7 2.7	4.5 4.4 4.6
HKLR HY/20 HKLR HY/20	011/03 2024-11-04 011/03 2024-11-04	Mid-Flood Mid-Flood	Fine Fine	SR4(N3) SR4(N3)	08:40:55 08:40:35	2.9 2.9	Bottom Bottom	3	1 2	27.60 27.55	8.08 8.09	28.58 28.61	94.8 95.1	6.6 6.6	3.1 3.0	3.4 3.4
HKLR HY/20	011/03 2024-11-04 011/03 2024-11-04 011/03 2024-11-04	Mid-Flood Mid-Flood Mid-Flood	Fine	SR5(N) SR5(N) SR5(N)	09:10:12 09:11:00 09:09:59	1.0 1.0 4.7	Surface Surface Middle	1 1 2	1 2 1	27.69 27.70 27.42	8.13 8.13 8.11	27.80 27.82 29.29	91.4 91.0 86.9	6.5 6.4 6.1	2.9 2.9 3.2	4.1 4.6 4.6
HKLR HY/20	011/03 2024-11-04 011/03 2024-11-04	Mid-Flood	Fine Fine	SR5(N) SR5(N) SR5(N)	09:10:45 09:10:33	4.7 8.3	Middle Bottom	2 2 3	2	27.41 27.35	8.11 8.11	29.28 29.46	86.5 86.9	6.1 6.1	3.2 3.6	3.9 6.0
HKLR HY/20	011/03 2024-11-04 011/03 2024-11-04	Mid-Flood Mid-Flood	Fine	SR5(N) SR10A(N)	09:09:46	8.3 1.0	Bottom Surface	3 1	1	27.35 27.66	8.11 8.12	29.45 28.28	87.3 90.3	6.2	3.6 2.9	4.6 4.1
HKLR HY/20	011/03 2024-11-04 011/03 2024-11-04 011/03 2024-11-04	Mid-Flood Mid-Flood Mid-Flood	Fine	SR10A(N) SR10A(N) SR10A(N)	08:02:57 08:02:38 08:03:24	1.0 6.6 6.6	Surface Middle Middle	2 2	2 1 2	27.68 27.36 27.37	8.11 8.09 8.10	28.16 29.57 29.57	90.7 86.8 85.9	6.4 6.1 6.1	2.9 3.1 3.1	4.1 4.4 3.3
HKLR HY/20 HKLR HY/20	011/03 2024-11-04 011/03 2024-11-04	Mid-Flood Mid-Flood	Fine Fine	SR10A(N) SR10A(N)	08:02:28 08:03:13	12.2 12.2	Bottom Bottom	3	1 2	27.37 27.41	8.09 8.10	29.63 29.63	85.9 86.0	6.1	3.5 3.4	4.6 5.0
HKLR HY/20	011/03 2024-11-04 011/03 2024-11-04 011/03 2024-11-04	Mid-Flood		SR10B(N2) SR10B(N2)	07:54:07 07:54:49 07:53:51	1.0 1.0 3.7	Surface Surface Middle	1	2	27.71 27.70 27.57	8.12 8.11 8.09	28.24 28.23 29.20	95.9 95.2 90.3	6.8 6.7	2.9 2.8 3.1	4.8 4.5 4.8
HKLR HY/20	011/03 2024-11-04 011/03 2024-11-04 011/03 2024-11-04	Mid-Flood Mid-Flood Mid-Flood	Fine	SR10B(N2) SR10B(N2) SR10B(N2)	07:53:51 07:54:34 07:53:38	3.7 3.7 6.3	Middle Middle Bottom	2 2 3	1 2 1	27.57 27.54 27.30	8.09 8.09 8.09	29.20 29.20 29.59	90.3 90.0 88.7	6.4 6.3 6.2	3.1 3.2 3.3	4.8 5.0 5.8
HKLR HY/20 HKLR HY/20	011/03 2024-11-04 011/03 2024-11-04	Mid-Flood Mid-Flood	Fine Fine	SR10B(N2) CS2(A)	07:54:23 10:06:02	6.3 1.0	Bottom Surface	3	2	27.50 27.63	8.11 8.11	29.46 27.77	88.8 92.4	6.2 6.6	3.5 3.2	4.7 5.0
HKLR HY/20	011/03 2024-11-04 011/03 2024-11-04 011/03 2024-11-04	Mid-Flood Mid-Flood Mid-Flood	Fine	CS2(A) CS2(A) CS2(A)	10:05:15 10:05:48 10:04:58	1.0 3.4 3.4	Surface Middle Middle	2	2 1 2	27.65 27.40 27.44	8.11 8.10 8.10	27.81 29.17 29.12	93.0 88.2 88.4	6.6 6.2 6.3	3.2 3.4 3.4	4.2 4.3 4.9
HKLR HY/20	011/03 2024-11-04 011/03 2024-11-04 011/03 2024-11-04	Mid-Flood Mid-Flood Mid-Flood		CS2(A) CS2(A) CS2(A)	10:04:58 10:05:35 10:04:44	5.7 5.7	Bottom Bottom	3 3	1 2	27.44 27.30 27.36	8.10 8.09 8.10	29.45 29.39	88.4 87.8 88.4	6.2 6.3	3.8 3.6	4.9 4.8
HKLR HY/20 HKLR HY/20	011/03 2024-11-04 011/03 2024-11-04	Mid-Flood Mid-Flood	Fine	CS(Mf)5 CS(Mf)5	07:49:49 07:50:34	1.0 1.0	Surface Surface	1	2	27.68 27.69	8.09 8.10	28.45 28.43	93.9 94.7	6.5 6.6	3.0 2.9	4.2 4.0
HKLR HY/20	011/03 2024-11-04 011/03 2024-11-04 011/03 2024-11-04	Mid-Flood Mid-Flood Mid-Flood	Fine Fine Fine	CS(Mf)5 CS(Mf)5 CS(Mf)5	07:50:19 07:49:35 07:49:24	6.2 6.2 11.4	Middle Middle Bottom	2 2 3	2	27.34 27.36 27.36	8.07 8.06 8.06	29.20 29.20 29.15	87.4 87.4 86.4	6.1 6.1 6.0	3.3 3.3 3.6	3.6 4.8 4.5
HKLR HY/20	011/03 2024-11-04 011/03 2024-11-04 011/03 2024-11-06	Mid-Flood Mid-Flood Mid-Ebb	Fine Fine	CS(Mf)5 IS5	07:50:06 15:07:53	11.4 11.4 1.0	Bottom Surface	3 1	2	27.36 27.57	8.07 8.10	29.15 29.20 27.99	86.1 94.4	6.0	3.6 3.1	3.8 3.6
HKLR HY/20 HKLR HY/20	011/03 2024-11-06 011/03 2024-11-06	Mid-Ebb Mid-Ebb	Fine Fine	ISS ISS	15:08:32 15:08:19	1.0 4.3	Surface Middle	1 2	1	27.57 27.39	8.09 8.05	28.02 28.37	92.6 88.4	6.3	3.0 3.3	3.1 3.7
HKLR HY/20	011/03 2024-11-06	Mid-Ebb	Fine	IS5	15:07:40	4.3	Middle	2	2	27.37	8.04	28.39	89.6	6.1	3.4	3.9

March   Marc	Project Works		Tide	Weather Condition	Station	Time	Depth, m	Level	Level_Code	Replicate	Temperature, °C	pH	Salinity, ppt		DO, mg/L	Turbidity, NTU	SS, mg/L
March   Marc	HKLR HY/2011,	03 2024-11-06															
Section   Company   Comp	HKLR HY/2011	03 2024-11-06	Mid-Ebb	Fine	IS(Mf)6	15:17:20	1.0	Surface	1	2	27.58	8.10	27.87	94.3	6.4	2.8	4.6
March   Marc	HKLR HY/2011,	03 2024-11-06	Mid-Ebb	Fine	IS7	15:27:04	1.0	Surface	1	1	27.64	8.12	27.94	97.8	6.7	2.7	5.2
1.	HKLR HY/2011,	03 2024-11-06	Mid-Ebb	Fine	IS7	15:26:41	2.3	Bottom	3	1	27.60	8.11	28.00	96.8	6.6	3.2	4.9
1.00	HKLR HY/2011	03 2024-11-06	Mid-Ebb	Fine	IS8(N)	15:59:56	1.0	Surface	1	1	27.57	8.09	27.90	96.5	6.6	2.8	4.2
March	HKLR HY/2011	03 2024-11-06	Mid-Ebb	Fine	IS8(N)	15:59:47	3.2	Bottom			27.55	8.07	28.02	94.8	6.5	2.9	4.9
March	HKLR HY/2011	03 2024-11-06	Mid-Ebb	Fine	IS(Mf)9	15:36:44	1.0	Surface	1	2	27.61	8.11	28.02	97.1	6.6	2.8	4.7
March   Marc	HKLR HY/2011,	03 2024-11-06	Mid-Ebb	Fine	IS(Mf)9	15:36:37	2.5	Bottom	3	2	27.57	8.09	28.09	97.2	6.6	2.9	3.4
March   Marc	HKLR HY/2011	03 2024-11-06	Mid-Ebb	Fine	IS10(N)	16:08:21	5.4	Middle			27.32	8.08	29.05	89.0	6.0	3.0	4.8
March   Marc	HKLR HY/2011,	03 2024-11-06	Mid-Ebb	Fine	IS10(N)	16:08:11	9.7	Bottom			27.40	8.09	28.97	87.3	5.9	3.3	4.3
15.00   15.0	HKLR HY/2011	03 2024-11-06	Mid-Ebb	Fine	SR3(N)	14:58:40	1.0	Surface	1	1	27.61	8.11	28.10	97.1	6.6	3.0	5.3
Section   Sect	HKLR HY/2011	03 2024-11-06	Mid-Ebb	Fine	SR3(N)	14:58:32	2.3	Bottom	3		27.55	8.08	28.20	95.2	6.4	3.3	4.9
March   Marc	HKLR HY/2011	03 2024-11-06	Mid-Ebb	Fine	SR4(N3)	15:50:28	1.0	Surface	1		27.59	8.10	27.99	96.7	6.6	2.8	4.0
Column	HKLR HY/2011,	03 2024-11-06	Mid-Ebb	Fine	SR4(N3)	15:50:20	2.8	Bottom	3	2	27.34	8.08	28.09	96.7	6.6	3.0	3.5 5.4
March   Marc	HKLR HY/2011	03 2024-11-06	Mid-Ebb	Fine	SR5(N)	15:55:28	4.7	Middle	2	1	27.33	8.08	28.83	87.8	5.9	3.0	4.0
March   Marc	HKLR HY/2011,	03 2024-11-06	Mid-Ebb	Fine	SR5(N)	15:55:16	8.4	Bottom	3	1	27.37	8.08	28.79	87.1	5.8	3.1	4.7
March   Marc	HKLR HY/2011, HKLR HY/2011,	703 2024-11-06 703 2024-11-06	Mid-Ebb Mid-Ebb	Fine Fine	SR10A(N) SR10A(N)	17:18:56 17:18:08	1.0 1.0	Surface Surface	1 1	1	27.63 27.62	8.14 8.14	28.54 28.49	92.0 90.0	6.2 6.1	2.6 2.6	4.4 4.5
100   100	HKLR HY/2011	03 2024-11-06	Mid-Ebb	Fine	SR10A(N)	17:17:49	7.0	Middle	2		27.32	8.08	29.34	87.9	5.9	2.8	4.0
Mar.	HKLR HY/2011	03 2024-11-06	Mid-Ebb	Fine	SR10A(N)	17:18:25	12.9	Bottom	3	2	27.38	8.08	29.41	86.9	5.8	3.0	4.8
Mary	HKLR HY/2011, HKLR HY/2011,	703 2024-11-06 703 2024-11-06	Mid-Ebb Mid-Ebb	Fine Fine	SR10B(N2) SR10B(N2)	17:28:32 17:28:18	1.0 3.8	Surface Middle	1 2	2	27.64 27.39	8.12 8.08	28.43 29.30	92.1 89.8	6.2 6.0	2.6 2.7	5.2 5.0
September   Sept	HKLR HY/2011	03 2024-11-06	Mid-Ebb	Fine	SR10B(N2)	17:28:43	6.6	Bottom	3	1	27.46	8.09	29.21	89.7	6.0	3.0	3.5
March   Marc	HKLR HY/2011,	03 2024-11-06 03 2024-11-06	Mid-Ebb	Fine Fine	CS2(A)	15:01:51	1.0 1.0	Surface	1	1	27.57 27.63	8.14 8.14	28.35 28.47	95.2 94.3	6.4	2.9 2.8	4.0 3.8
Sect   Composition   Section   Sect	HKLR HY/2011	03 2024-11-06	Mid-Ebb	Fine	CS2(A)	15:02:16	3.3	Middle	2	2	27.33	8.08	29.21	90.5	6.1	3.1	5.0
Columbia	HKLR HY/2011	03 2024-11-06	Mid-Ebb	Fine	CS2(A)	15:01:28	5.6	Bottom	3	2	27.32	8.09	29.27	90.3	6.1	3.2	3.8
March   Marc	HKLR HY/2011,	03 2024-11-06	Mid-Ebb	Fine	CS(Mf)5	16:41:41	1	Surface	1	2	27.59	8.11	27.91	90.3	6.2	2.8	4.2
	HKLR HY/2011	03 2024-11-06	Mid-Ebb	Fine	CS(Mf)5	16:41:16	12.1	Bottom	3	1	27.27	8.03	28.49	84.9	5.8	3.3	4.3
Section   Company   Comp	HKLR HY/2011	03 2024-11-06	Mid-Flood	Fine	IS5	11:02:30	1	Surface	1	1	27.47	8.10	28.61	88.2	5.9	2.9	4.0
MAIN   MATCH   MAIN	HKLR HY/2011	/03 2024-11-06	Mid-Flood	Fine	IS5	11:01:30	4.2	Middle	2	1	27.24	8.04	29.16	84.9	5.7	3.1	4.3
MAIN	HKLR HY/2011,	03 2024-11-06	Mid-Flood	Fine	IS5	11:01:17	7.4	Bottom			27.24	8.04	29.21	84.2	5.6	3.7	4.2
MAIN   MORROLLO   Marked   Fine   Morrough	HKLR HY/2011	/03 2024-11-06	Mid-Flood	Fine	IS(Mf)6	10:52:12	1.0	Surface		_	27.51	8.10	28.60	94.0	6.3	2.7	3.7
MACE   MITORIAN   20011-06   MALFARD   Fram.   97   MALFARD   100   10	HKLR HY/2011, HKLR HY/2011,	703 2024-11-06 703 2024-11-06	Mid-Flood Mid-Flood	Fine Fine	IS(Mf)6 IS7	10:43:54	2.2 1.0	Bottom Surface	3 1	2	27.45 27.56	8.07 8.11	28.72 28.55	94.2 95.3	6.3 6.4	2.8 2.6	2.8 2.9
MICH   MICH   2001-100   2001-100   404-1000   Free   6800   100565   1.0   50-100   1.0   50-	HKLR HY/2011,	03 2024-11-06	Mid-Flood	Fine	IS7	10:43:46	2.3	Bottom	3	1	27.53	8.09	28.59	95.3	6.4	2.9	4.0
MAIL   MYGNIGH   MAIL	HKLR HY/2011	03 2024-11-06	Mid-Flood	Fine	IS8(N)	10:10:23	1	Surface	1	1	27.53	8.09	28.51	92.9	6.2	2.7	4.8
MAIL   MYZNILES    2021-106   Me Flood   From   100/07   1031-43   1.0   50/62   1.0   2.0   1	HKLR HY/2011 HKLR HY/2011	703 2024-11-06 703 2024-11-06	Mid-Flood	Fine Fine	IS8(N)	10:09:46 10:10:05	3.0	Bottom	3	2	27.40 27.48	8.05 8.07	28.76 28.65	90.3 92.0	6.1	3.1 3.0	4.5 3.5
MAIL   MY/2011/03   2024-11-06   MAM-Proof   Free   5500/01   1024-01   10.0	HKLR HY/2011,	03 2024-11-06	Mid-Flood	Fine	IS(Mf)9	10:34:03	1.0	Surface	1	2	27.58	8.11	28.52	93.7	6.3	2.6	4.0
MAIR   MY/2011/00   2004-11-06   Mel-Flood   Free   05000   30,0357   5.3   Modele   2   1   27.30   4.00   29.34   87.0   5.3   2.9   5.3   4.0   4	HKLR HY/2011,	03 2024-11-06	Mid-Flood	Fine	IS(Mf)9	10:33:40	2.3	Bottom	3	2	27.41	8.07	28.75	91.0	6.1	2.9	4.2 5.2
MINIX   MY/2011/03   2024-1166   MA-Frood   Free   S1000   1028-60   9.6   Bottom   3   1   27.35   8.09   22.26   87.9   5.9   3.4   3.8   3.8   3.	HKLR HY/2011	03 2024-11-06	Mid-Flood	Fine	IS10(N)	10:28:57	5.3	Middle	1 2	2	27.33	8.09	29.24	87.0	5.9	2.9	5.3
MAIR   MY/7011/09   2024-1106   Mel-Flood   Free   \$58 00   1115-50   1.0   Serface   1   2   27.55   8.12   28.73   9.22   6.2   2.9   4.5	HKLR HY/2011	03 2024-11-06	Mid-Flood	Fine	IS10(N)	10:28:46	9.6	Bottom	3	1	27.35	8.09	29.26	87.9	5.9	3.4	3.8
MARIA   MY/2011/03   2024-11-06   Mol-Flood   Fine   SAR(N)   1135-80   7.3   8 enton   3   2   277-84   8.08   28.90   90.7   6.1   3.2   4.2   4.2   4.3   4.4   4.4   4.4   4.5   4.5   4.4   4.4   4.5   4.5   4.4   4.5	HKLR HY/2011, HKLR HY/2011,	703 2024-11-06 703 2024-11-06	Mid-Flood	Fine	SR3(N) SR3(N)	11:15:47	1.0 1.0	Surface Surface	1 1	1	27.50	8.10	28.80	91.6	6.1	3.0	4.2
MMRR   HY/2011/03   2024-11-06   Mid-Flood   Fine   Sak(N3)   30:19-32   3.1   Bettom   3   1   27.53   8.09   28.56   91.6   6.1   2.5   3.6   MMRR   HY/2011/03   2024-11-06   Mid-Flood   Fine   Sak(N3)   30:19-32   3.1   Bettom   3   1   27.48   8.05   28.79   91.5   6.1   2.7   4.2   MMRR   HY/2011/03   2024-11-06   Mid-Flood   Fine   Sak(N3)   30:19-32   3.1   Bettom   3   2   27.42   8.06   28.76   92.2   6.2   2.6   4.7   MMRR   HY/2011/03   2024-11-06   Mid-Flood   Fine   Sak(N3)   30:91-11   3.1   Bettom   3   2   27.42   8.06   28.76   92.2   6.2   2.6   4.7   MMRR   HY/2011/03   2024-11-06   Mid-Flood   Fine   Sak(N3)   30:93-11   3.1   Bettom   3   2   27.59   8.16   28.33   90.9   6.1   2.5   4.8   MMRR   HY/2011/03   2024-11-06   Mid-Flood   Fine   Sak(N3)   30:93-11   3.1   MMRR   HY/2011/03   2024-11-06   MMRR   HY/2011/03   MMRR   HY/2011/03   2024-11-06   MMRR	HKLR HY/2011,	03 2024-11-06	Mid-Flood	Fine	SR3(N)	11:15:40	2.3	Bottom	3	2	27.44	8.08	28.90	90.7	6.1	3.2	4.2
MRIR   HY/2011/03   2024-11-06   Mol-Flood   Fine   SSR(N)   1019-11   3.1   Bottom   3   2   27-22   8.06   28.76   92.2   6.2   2.6   4.7	HKLR HY/2011	03 2024-11-06	Mid-Flood	Fine	SR4(N3)	10:19:42	1.0	Surface	1		27.52	8.09	28.56	91.6	6.1	2.5	3.6
HAIR   HY/2011/03   2024-11-06   Mol-Flood   Fine   SSS(N)   10-203   4.7   Modele   2   1   27.33   8.09   29.33   87.0   5.8   2.8   3.9   HAIR   HY/2011/03   2024-11-06   Mol-Flood   Fine   SSS(N)   10-203   8.3   8.0   8.0   1.0   2.0   2.0   2.0   2.0   2.0   HAIR   HY/2011/03   2024-11-06   Mol-Flood   Fine   SSS(N)   10-39-03   8.3   8.0   8.0   3   1   27.28   8.09   29.35   8.5   8.3   3.1   4.6   HAIR   HY/2011/03   2024-11-06   Mol-Flood   Fine   SSS(N)   10-39-03   8.3   8.0   8.0   3   2   27.29   8.00   29.35   8.5   5.8   3.1   4.6   HAIR   HY/2011/03   2024-11-06   Mol-Flood   Fine   SSS(N)   10-39-03   1.0   Surface   1   1   27.56   8.15   28.25   20.0   6.0   2.4   4.5   HAIR   HY/2011/03   2024-11-06   Mol-Flood   Fine   SSS(N)   10-39-03   1.0   Surface   1   2   27.55   8.15   28.25   20.0   6.0   2.4   4.0   HAIR   HY/2011/03   2024-11-06   Mol-Flood   Fine   SSS(N)   10-39-03   1.0   Surface   1   2   27.55   8.15   28.25   20.0   6.0   2.4   4.0   HAIR   HY/2011/03   2024-11-06   Mol-Flood   Fine   SSS(N)   10-39-03   1.0   Surface   1   2   27.27   4.08   2.24   2	HKLR HY/2011 HKLR HY/2011	03 2024-11-06 03 2024-11-06	Mid-Flood Mid-Flood	Fine Fine	SR4(N3) SR5(N)	10:19:11 10:40:19	3.1 1.0	Bottom Surface	3 1	1	27.42 27.59	8.06 8.16	28.76 28.33	92.2 90.9	6.2 6.1	2.6 2.5	4.7 4.8
HMLR   HY/2011/03   2024-11-06   Mid-Flood   Fine   SSIQN   10.39:03   8.3   Bottom   3   1   27.28   8.09   29.35   88.6   8.3   3.1   4.6     HMLR   HY/2011/03   2024-11-06   Mid-Flood   Fine   SSIQN   0.93:501   1.0   Surface   1   1   27.56   8.15   28.46   90.2   6.1   2.5   3.7     HMLR   HY/2011/03   2024-11-06   Mid-Flood   Fine   SSIQAN   0.93:501   1.0   Surface   1   1   27.56   8.15   28.46   90.2   6.1   2.5   3.7     HMLR   HY/2011/03   2024-11-06   Mid-Flood   Fine   SSIQAN   0.93:501   1.0   Surface   1   2   27.56   8.15   28.46   90.2   6.1   2.5   3.7     HMLR   HY/2011/03   2024-11-06   Mid-Flood   Fine   SSIQAN   0.93:527   7.1   Middle   2   1   27.28   8.08   29.40   87.7   5.9   2.7   4.6     HMLR   HY/2011/03   2024-11-06   Mid-Flood   Fine   SSIQAN   0.93:42   7.1   Middle   2   2   27.27   8.08   29.41   87.6   5.9   2.8   5.1     HMLR   HY/2011/03   2024-11-06   Mid-Flood   Fine   SSIQAN   0.93:42   7.1   Middle   2   2   27.27   8.08   29.41   87.6   5.9   2.8   5.1     HMLR   HY/2011/03   2024-11-06   Mid-Flood   Fine   SSIQAN   0.93:42   1.1   2.0   8.00   8.00   2.2   2.0   8.00   3.0	HKLR HY/2011,	03 2024-11-06	Mid-Flood	Fine	SR5(N)	10:39:15	4.7	Middle	2	1	27.33	8.09	29.23	87.0	5.8	2.8	3.9
HHER HY/2011/03 2024-11-06 Mid-Flood Fine SRIQA(N) 0935-01 1.0 Surface 1 1 2 77.56 8.15 28.52 90.0 6.0 2.4 4.0 HHER HY/2011/03 2024-11-06 Mid-Flood Fine SRIQA(N) 0935-02 7.1 Middle 2 1 2 77.56 8.15 28.52 90.0 6.0 2.4 4.0 HHER HY/2011/03 2024-11-06 Mid-Flood Fine SRIQA(N) 0935-02 7.1 Middle 2 1 2 72.8 8.08 29.40 87.7 5.9 2.7 4.6 Mid-Flood Fine SRIQA(N) 0935-02 7.1 Middle 2 2 2 72.72 8.08 29.41 87.6 5.9 2.8 5.1 HHER HY/2011/03 2024-11-06 Mid-Flood Fine SRIQA(N) 0933-02 7.1 Middle 2 2 2 72.72 8.08 29.41 87.6 5.9 2.8 5.1 HHER HY/2011/03 2024-11-06 Mid-Flood Fine SRIQA(N) 0933-02 13.2 Bottom 3 1 27.28 8.08 29.42 85.3 5.7 3.3 4.0 HHER HY/2011/03 2024-11-06 Mid-Flood Fine SRIQA(N) 0933-02 13.2 Bottom 3 2 27.34 8.09 29.38 85.3 5.7 3.3 4.1 HHER HY/2011/03 2024-11-06 Mid-Flood Fine SRIQA(N) 0925-02 10.0 Surface 1 2 27.54 8.14 85.5 95.0 6.4 2.4 5.0 HHER HY/2011/03 2024-11-06 Mid-Flood Fine SRIQA(N) 0925-02 10.0 Surface 1 2 27.54 8.14 28.52 95.0 6.4 2.4 5.0 HHER HY/2011/03 2024-11-06 Mid-Flood Fine SRIQA(N) 0925-02 1.0 Surface 1 2 27.54 8.14 28.52 95.0 6.4 2.4 5.0 HHER HY/2011/03 2024-11-06 Mid-Flood Fine SRIQA(N) 0925-02 1.0 Surface 1 2 27.54 8.14 28.52 95.0 6.4 2.4 5.0 HHER HY/2011/03 2024-11-06 Mid-Flood Fine SRIQA(N) 0925-02 1.0 Surface 1 2 27.54 8.09 29.14 8.09 29.14 89.9 6.0 2.5 4.2 HHER HY/2011/03 2024-11-06 Mid-Flood Fine SRIQA(N) 0925-02 1.0 Surface 1 2 27.54 8.09 29.14 89.9 6.0 2.5 4.2 HHER HY/2011/03 2024-11-06 Mid-Flood Fine SRIQA(N) 0925-02 1.0 Surface 1 2 27.58 8.09 29.14 89.9 6.0 2.5 4.2 HHER HY/2011/03 2024-11-06 Mid-Flood Fine SRIQA(N) 0925-02 1.0 Surface 1 2 27.58 8.09 29.14 89.9 6.0 2.5 4.2 HHER HY/2011/03 2024-11-06 Mid-Flood Fine SRIQA(N) 0925-02 1.0 Surface 1 2 27.58 8.09 29.30 87.6 5.9 3.2 3.6 HHER HY/2011/03 2024-11-06 Mid-Flood Fine SRIQA(N) 0925-02 1.0 Surface 1 2 27.55 8.10 29.20 2.0 Surface 1 2 27.55 8.10 29.20 8.00 29.30 87.6 5.9 3.2 3.0 4.9 HHER HY/2011/03 2024-11-06 Mid-Flood Fine CSIAN 13.13 1.3 Surface 1 2 27.55 8.10 29.23 8.0 8.0 29.33 86.6 6.0 3.3 3.0 4.9 HHER HY/2011/03 2024-11-06 Mid-Fl	HKLR HY/2011, HKLR HY/2011,	703 2024-11-06 703 2024-11-06	Mid-Flood Mid-Flood	Fine Fine	SR5(N) SR5(N)	10:39:03 10:39:51	8.3 8.3	Bottom Bottom	3	1 2	27.28 27.29	8.09 8.09	29.35 29.35	86.0 85.8	5.8 5.8	3.1 3.2	4.6 4.5
HKIR HY/2011/03 2024-11-06 Md-Flood Fine SST0A(N) 09:34-22 7.1 Middle 2 2 2 27.278 8.08 29:41 87.6 5.9 2.8 5.1 MKIR HY/2011/03 2024-11-06 Md-Flood Fine SST0A(N) 09:34-22 1.2 8.00 8.00 9.23-2 85.3 5.7 3.3 4.0 MKIR HY/2011/03 2024-11-06 Md-Flood Fine SST0A(N) 09:35-16 1.2 80ttom 3 2 27.34 8.09 29:38 85.3 5.7 3.3 4.1 MKIR HY/2011/03 2024-11-06 Md-Flood Fine SST0A(N) 09:35-16 1.2 80ttom 3 2 27.34 8.09 29:38 85.3 5.7 3.3 4.1 MKIR HY/2011/03 2024-11-06 Md-Flood Fine SST0A(N) 09:35-16 1.2 80ttom 3 2 27.34 8.09 29:38 85.3 5.7 3.3 4.1 MKIR HY/2011/03 2024-11-06 Md-Flood Fine SST0A(N) 09:25-10 1.0 Surface 1 1 2 27.57 8.16 8.14 82.52 95.0 6.4 2.4 5.0 Md-HCA HY/2011/03 2024-11-06 Md-Flood Fine SST0A(N) 09:25-50 1.0 Surface 1 1 2 27.58 8.08 29:17 89.9 6.0 2.5 4.2 MKIR HY/2011/03 2024-11-06 Md-Flood Fine SST0A(N) 09:25-37 3.8 Middle 2 1 1 27.38 8.09 29:14 90:1 6.0 2.5 4.2 MKIR HY/2011/03 2024-11-06 Md-Flood Fine SST0A(N) 09:25-37 3.8 Middle 2 1 27.38 8.09 29:14 90:1 6.0 2.7 3.2 MKIR HY/2011/03 2024-11-06 Md-Flood Fine SST0A(N) 09:25-37 3.8 Middle 2 2 27.38 8.09 29:14 90:1 6.0 2.7 3.2 3.6 MKIR HY/2011/03 2024-11-06 Md-Flood Fine SST0A(N) 11:32-04 1.0 Surface 1 1 1 27.52 8.14 82.35 92.3 88.6 5.9 3.0 4.9 MKIR HY/2011/03 2024-11-06 Md-Flood Fine SST0A(N) 11:32-04 1.0 Surface 1 1 1 27.52 8.14 82.35 92.3 88.6 5.9 3.0 4.9 MKIR HY/2011/03 2024-11-06 Md-Flood Fine SST0A(N) 11:31:28 1.0 Surface 1 1 1 27.52 8.14 82.35 92.8 6.2 3.0 3.9 MKIR HY/2011/03 2024-11-06 Md-Flood Fine SST0A(N) 11:31:28 1.0 Surface 1 1 1 27.52 8.14 82.35 92.8 6.2 3.0 3.9 MKIR HY/2011/03 2024-11-06 Md-Flood Fine SST0A(N) 11:31:31 3.4 Middle 2 1 27.38 8.09 92:33 88.6 5.9 3.0 4.9 MKIR HY/2011/03 2024-11-06 Md-Flood Fine SST0A(N) 11:31:31 3.4 Middle 2 1 27.38 8.09 92:33 88.6 6.0 3.2 3.4 MKIR HY/2011/03 2024-11-06 Md-Flood Fine SST0A(N) 11:31:32 5.8 Bottom 3 1 27.33 8.09 92:34 8.9 8.6 6.0 3.2 3.4 MKIR HY/2011/03 2024-11-06 Md-Flood Fine SST0A(N) 11:31:32 5.8 Bottom 3 1 27.33 8.09 92:25 8.0 6.0 3.3 3.4 MKIR HY/2011/03 2024-11-06 Md-Flood Fine SST0A(N) 11:31:34 5.8 Bott	HKLR HY/2011, HKLR HY/2011,	03 2024-11-06 03 2024-11-06	Mid-Flood Mid-Flood	Fine	SR10A(N) SR10A(N)	09:35:47	1.0	Surface Surface	1	2	27.56	8.15	28.52	90.0	6.0	2.4	4.0
HKRR   HY/2011/03   2024-11-06   Mid-Flood   Fine   S\$108(N)  09:35:16   13.2   Bottom   3   2   27:34   8.09   29:38   85:3   5.7   3.3   4.1	HKLR HY/2011	03 2024-11-06	Mid-Flood	Fine	SR10A(N)	09:34:42	7.1	Middle	2	2	27.27	8.08	29.41	87.6	5.9	2.8	5.1
HKRR   HY/2011/03   2024-11-06   Mid-Flood   Fine   S\$108(NZ)   0925-55   1.0   Surface   1   2   275-84   8.14   28.52   95.0   6.4   2.4   5.0	HKLR HY/2011, HKLR HY/2011,	703 2024-11-06 703 2024-11-06	Mid-Flood Mid-Flood	Fine Fine	SR10A(N) SR10B(N2)	09:35:16 09:25:11	13.2 1.0	Bottom Surface	3 1	2	27.34 27.57	8.09 8.15	29.38 28.48	85.3 94.0	5.7 6.3	3.3 2.5	4.1 3.4
HKIR   HY/2011/03   2024-11-06   Mid-Flood   Fine   S\$108NR)   09:25:25   6.6   Bottom   3   1   27:38   8.09   29:33   87:6   5.9   3.2   3.6   HKIR   HY/2011/03   2024-11-06   Mid-Flood   Fine   C\$2 A    11:31:20   1.0   Surface   1   1   27:52   8.14   28:35   92:3   6.2   2.9   4.4   HKIR   HY/2011/03   2024-11-06   Mid-Flood   Fine   C\$2 A    11:31:20   1.0   Surface   1   2   27:55   8.14   28:35   92:3   6.2   2.9   4.4   HKIR   HY/2011/03   2024-11-06   Mid-Flood   Fine   C\$2 A    11:31:20   1.0   Surface   1   2   27:55   8.14   28:35   92:3   6.2   2.9   4.4   HKIR   HY/2011/03   2024-11-06   Mid-Flood   Fine   C\$2 A    11:31:31   3.4   Middle   2   1   27:38   8.10   29:08   89:8   6.2   3.0   3.9   HKIR   HY/2011/03   2024-11-06   Mid-Flood   Fine   C\$2 A    11:31:31   3.4   Middle   2   2   27:235   8.10   29:13   89:5   6.0   3.2   3.4   HKIR   HY/2011/03   2024-11-06   Mid-Flood   Fine   C\$2 A    11:30:59   5.8   Bottom   3   1   27:33   8.09   29:26   88:5   5.9   3.4   4.3   4.3   4.4	HKLR HY/2011	03 2024-11-06	Mid-Flood	Fine	SR10B(N2)	09:24:55	3.8	Middle	2	1	27.38	8.08	29.17	89.9	6.0	2.5	4.2
HKIR   HY/2011/03   2024-11-06   Mid-Flood   Fine   CS2 A    113:20   1.0   Surface   1   1   27:52   8.14   28.35   92:3   6.2   2.9   4.4	HKLR HY/2011	/03 2024-11-06	Mid-Flood	Fine	SR10B(N2)	09:25:25	6.6	Bottom	3	1	27.38	8.09	29.30	87.6	5.9	3.2	3.6
HKIR HY/2011/03 2024:11-06 Mid-Flood Fine CS2(A) 11:31:53 3.4 Middle 2 2 2 7:35 8.10 29:13 89.6 6.0 3.2 3.3 HKIR HY/2011/03 2024:11-06 Mid-Flood Fine CS2(A) 11:31:55 5.8 Bottom 3 1 27:33 8.09 29:26 89.5 5.9 34.4 4.3 HKIR HY/2011/03 2024:11-06 Mid-Flood Fine CS2(A) 11:31:42 5.8 Bottom 3 2 27:35 8.10 29:22 89.0 6.0 3.5 3.4 HKIR HY/2011/03 2024:11-06 Mid-Flood Fine CS(MIPS 09:228-8 1.1 1 27:57 8.12 28:44 89.2 6.0 2.6 3.3 HKIR HY/2011/03 2024:11-06 Mid-Flood Fine CS(MIPS 09:27:56 1.0 Surface 1 1 2 27:47 8.09 28:49 87.7 5.9 2.5 4.1 HKIR HY/2011/03 2024:11-06 Mid-Flood Fine CS(MIPS 09:27:56 1.0 Surface 1 2 27:47 8.09 28:49 87.7 5.9 2.5 4.1 HKIR HY/2011/03 2024:11-06 Mid-Flood Fine CS(MIPS 09:27:25 1.0 Surface 1 2 27:47 8.09 28:49 87.7 5.9 2.5 4.1 HKIR HY/2011/03 2024:11-06 Mid-Flood Fine CS(MIPS 09:27:24 1.0 Surface 1 2 27:47 8.09 28:49 87.7 5.9 2.5 4.1 HKIR HY/2011/03 2024:11-06 Mid-Flood Fine CS(MIPS 09:27:24 1.0 Surface 1 2 27:17 8.04 29:23 83.7 5.6 2.9 3.9 HKIR HY/2011/03 2024:11-06 Mid-Flood Fine CS(MIPS 09:27:24 1.0 Surface 1 2 27:17 8.04 29:23 83.7 5.6 2.9 3.9 HKIR HY/2011/03 2024:11-06 Mid-Flood Fine CS(MIPS 09:27:24 1.1 Surface 1 2 27:17 8.04 29:23 83.7 5.6 2.9 3.9 HKIR HY/2011/03 2024:11-06 Mid-Flood Fine CS(MIPS 09:27:24 1.1 Surface 1 1 2 27:27 8.01 29:29 83.8 5.5 3.2 3.8 HKIR HY/2011/03 2024:11-06 Mid-Flood Fine CS(MIPS 09:27:24 1.1 Surface 1 1 2 27:37 8.11 28:98 89.6 6.3 3.3 2.1 HKIR HY/2011/03 2024:11-06 Mid-Flood Fine CS(MIPS 09:28:15 11.9 Bottom 3 2 27:23 8.03 29:22 80.3 5.4 3.1 3.8 HKIR HY/2011/03 2024:11-08 Mid-Flood Fine CS 05:3007 1.0 Surface 1 1 2 27:37 8.11 28:98 99 91.2 6.3 3.2 2.8 HKIR HY/2011/03 2024:11-08 Mid-Flood Fine CS 05:3007 1.0 Surface 1 2 27:38 8.03 29:37 87.2 6.1 3.5 2.8 HKIR HY/2011/03 2024:11-08 Mid-Flood Fine CS 05:3007 1.0 Surface 1 2 27:38 8.03 29:37 89.9 91.2 6.3 3.2 2.8 HKIR HY/2011/03 2024:11-08 Mid-Flood Fine CS 05:3007 1.0 Surface 1 2 27:38 8.03 29:37 80.9 91.2 6.3 3.2 2.8 HKIR HY/2011/03 2024:11-08 Mid-Flood Fine CS 05:3007 1.0 Surface 1 2 27:38 8.03 2024:11-08 Mid-Flood	HKLR HY/2011 HKLR HY/2011	703 2024-11-06 703 2024-11-06	Mid-Flood Mid-Flood	Fine Fine	CS2(A) CS2(A)	11:32:04 11:31:28	1.0 1.0	Surface Surface	1	1 2	27.52 27.55	8.14 8.14	28.35 28.35	92.3 92.8	6.2 6.2	2.9 3.0	4.4 3.9
HKIR   HY/2011/03   2024-11-06   Mid-Flood   Fine   CS2(A)   11:31-42   5.8   Bottom   3   2   27:35   8.10   29:22   89:0   6.0   3.5   3.4     HKIR   HY/2011/03   2024-11-06   Mid-Flood   Fine   CS(MITS   99:2284   1.0   1   27:57   8.12   28:44   89:2   6.0   2.6   3.3     HKIR   HY/2011/03   2024-11-06   Mid-Flood   Fine   CS(MITS   99:229   6.1   5.5   6.1   2   27:47   8.09   28:49   87:7   5.9   2.5   4.1     HKIR   HY/2011/03   2024-11-06   Mid-Flood   Fine   CS(MITS   99:229   6.5   Middle   2   1   27:24   8.04   29:21   82.7   5.5   3.0   4.8     HKIR   HY/2011/03   2024-11-06   Mid-Flood   Fine   CS(MITS   99:27-22   6.5   Middle   2   2   27:17   8.04   29:23   83:7   5.6   2.9   3.9     HKIR   HY/2011/03   2024-11-06   Mid-Flood   Fine   CS(MITS   99:27-22   6.5   Middle   2   2   27:16   8.04   29:23   83:7   5.6   2.9   3.9     HKIR   HY/2011/03   2024-11-06   Mid-Flood   Fine   CS(MITS   99:27-22   1.19   80ttom   3   1   27:16   8.04   29:23   83:7   5.6   2.9   3.9     HKIR   HY/2011/03   2024-11-06   Mid-Flood   Fine   CS(MITS   99:2815   11:9   80ttom   3   2   27:23   8.03   29:32   80:3   5.4   3.1   3.8     HKIR   HY/2011/03   2024-11-06   Mid-Flood   Fine   CS(MITS   99:2815   11:9   80ttom   3   2   27:23   8.03   29:32   80:3   5.4   3.1   3.8     HKIR   HY/2011/03   2024-11-08   Mid-Flood   Fine   CS   05:3007   1.0   Surface   1   2   27:36   8.12   28:99   91:2   6.3   3.2   2.8     HKIR   HY/2011/03   2024-11-08   Mid-Flood   Fine   CS   05:3007   1.0   Surface   1   2   27:36   8.12   28:99   91:2   6.3   3.2   2.8     HKIR   HY/2011/03   2024-11-08   Mid-Flood   Fine   CS   05:3007   1.0   Surface   1   2   27:36   8.12   28:99   91:2   6.3   3.2   2.8     HKIR   HY/2011/03   2024-11-08   Mid-Flood   Fine   CS   05:3004   4.2   Middle   2   2   27:23   8.03   29:37   86:4   6.0   3.5   3.2     HKIR   HY/2011/03   2024-11-08   Mid-Flood   Fine   CS   05:3004   4.2   Middle   2   2   27:23   8.07   29:37   86:4   6.0   3.5   3.2	HKLR HY/2011	03 2024-11-06	Mid-Flood	Fine	CS2(A)	11:31:53	3.4	Middle	2	2	27.35	8.10	29.13	89.6	6.0	3.2	3.3
HKIR   HY/2011/03   2024-11-06   Mid-Flood   Fine   CSIMIS   0927-25   1.0   Surface   1   2   27.47   8.09   28.48   87.7   5.9   2.5   4.1	HKLR HY/2011	03 2024-11-06	Mid-Flood	Fine	CS2(A)	11:31:42	5.8	Bottom Surface	3	2	27.35	8.10	29.22	89.0	6.0	3.5	3.4
HKLR   HY/2011/03   2024-11-06   Mid-Flood   Fine   CSIMIS   09:27:32   11.9   Bottom   3   1   27.16   8.04   29:29   81.8   5.5   3.2   3.8   MIG-Flood   Fine   CSIMIS   09:27:32   11.9   Bottom   3   2   27:23   8.03   29:32   8.03   29:33   8.03   29:33   8.03   29:33   8.03   29:33   8.03   29:33   8.03   29:33   8.03   29:33   8.03   29:33   29:33   29:33   29:33   29:33   29:33   29:33   29:33   29:33   29:33   29	HKLR HY/2011, HKLR HY/2011,	703 2024-11-06 703 2024-11-06	Mid-Flood Mid-Flood	Fine Fine	CS(Mf)5 CS(Mf)5	09:27:56 09:28:29	1.0 6.5	Surface Middle	1 2	2	27.47 27.24	8.09 8.04	28.49 29.21	87.7 82.7	5.9 5.5	2.5 3.0	4.1 4.8
HKLR   HY/2011/03   2024-11-08   Mid-Ebb   Fine   ISS   05:3054   1.0   Surface   1   1   27.37   8.11   28.98   89.6   6.3   3.3   2.1     HKLR   HY/2011/03   2024-11-08   Mid-Ebb   Fine   ISS   05:30:7   1.0   Surface   1   2   27.36   8.12   28.99   99.12   6.3   3.2   2.8     HKLR   HY/2011/03   2024-11-08   Mid-Ebb   Fine   ISS   05:39:56   4.2   Middle   2   1   27.23   8.08   29.37   87.2   6.1   3.5   2.8     HKLR   HY/2011/03   2024-11-08   Mid-Ebb   Fine   ISS   05:30:41   4.2   Middle   2   2   27.23   8.07   29.37   86.4   6.0   3.5   3.2     HKLR   HY/2011/03   2024-11-08   Mid-Ebb   Fine   ISS   05:30:41   4.2   Middle   2   2   27.23   8.07   29.37   86.4   6.0   3.5   3.2     HKLR   HY/2011/03   2024-11-08   Mid-Ebb   Fine   ISS   05:30:32   7.4   Middle   2   2   27.23   8.07   29.37   86.4   6.0   3.5   3.2     HKLR   HY/2011/03   2024-11-08   Mid-Ebb   Fine   ISS   05:30:32   7.4   Middle   2   2   27.23   8.07   29.37   86.4   6.0   3.5   3.2     HKLR   HY/2011/03   2024-11-08   Mid-Ebb   Fine   ISS   05:30:23   7.4   Middle   2   2   27.23   8.07   29.37   86.4   6.0   3.5   3.2     HKLR   HY/2011/03   2024-11-08   Mid-Ebb   Fine   ISS   05:30:23   7.4   Middle   2   2   27.23   8.07   29.37   86.4   6.0   3.5   3.2     HKLR   HY/2011/03   2024-11-08   Mid-Ebb   Fine   ISS   05:30:23   7.4   Middle   2   2   27.23   8.07   29.37   86.4   6.0   3.5   3.2   MId-Ebb   Fine   ISS   05:30:23   7.4   Middle   2   2   27.23   8.07   29.37   86.4   6.0   3.5   3.2   MId-Ebb   Fine   ISS   05:30:23   7.4   MIddle   2   2   27.23   8.07   29.37   86.4   6.0   3.5   3.2   MId-Ebb   MId-E	HKLR HY/2011	03 2024-11-06	Mid-Flood	Fine	CS(Mf)5	09:27:32	11.9	Bottom	3	1	27.16	8.04	29.29	81.8	5.5	3.2	3.8
HKIR HY/2011/03 2024-11-08 Mid-Ebb Fine ISS 05:39-56 4.2 Middle 2 1 27:23 8.08 29:37 87:2 6.1 3.5 2.8 HKIR HY/2011/03 2024-11-08 Mid-Ebb Fine ISS 05:30-41 4.2 Middle 2 1 27:23 8.07 29:37 86:4 6.0 3.5 3.2 HKIR HY/2011/03 2024-11-08 Mid-Ebb Fine ISS 05:30:23 7.4 Bottom 3 1 27:20 8.07 29:34 86:2 6.0 3.9 1.9	HKLR HY/2011	/03 2024-11-08	Mid-Ebb	Fine	IS5	05:30:54	1.0	Surface	1	1	27.37	8.11	28.98	89.6	6.3	3.3	2.1
	HKLR HY/2011 HKLR HY/2011	/03 2024-11-08 /03 2024-11-08	Mid-Ebb Mid-Ebb	Fine Fine	ISS ISS	05:29:56 05:30:41	4.2 4.2	Middle Middle	2 2	1 2	27.23 27.23	8.08 8.07	29.37 29.37	87.2 86.4	6.1 6.0	3.5 3.5	2.8 3.2

Project Works	Date (yyyy-mm-dd)	Tide	Weather Condition	Station	Time	Depth, m	Level	Level_Code	Replicate	Temperature, °C	pH	Salinity, ppt	DO, %	DO, mg/L	Turbidity, NTU	SS, mg/L
HKLR HY/2011/03 HKLR HY/2011/03 HKLR HY/2011/03	2024-11-08 2024-11-08 2024-11-08	Mid-Ebb Mid-Ebb Mid-Ebb	Fine Fine Fine	IS(Mf)6 IS(Mf)6 IS(Mf)6	05:20:51 05:20:36 05:20:42	1.0 1.0 2.2	Surface Surface Bottom	1 1 3	1 2 1	27.42 27.40 27.39	8.12 8.12 8.11	28.91 28.93 28.99	94.5 93.9 93.8	6.6 6.5 6.5	3.1 3.1 3.3	2.4 2.8 2.1
HKLR HY/2011/03 HKLR HY/2011/03	2024-11-08 2024-11-08	Mid-Ebb Mid-Ebb	Fine Fine	IS(Mf)6 IS7	05:20:22 05:11:12	2.2	Bottom Surface	3	2	27.38 27.44	8.10 8.12	29.07 28.91	93.1 93.4	6.5	3.2 3.2	2.6 2.1
HKLR HY/2011/03 HKLR HY/2011/03	2024-11-08 2024-11-08	Mid-Ebb Mid-Ebb	Fine Fine	IS7 IS7	05:11:28 05:11:03	1.0 2.3	Surface Bottom	1 3	1	27.45 27.43	8.12 8.11	28.89 28.96	94.2 93.3	6.5 6.5	3.2 3.5	2.6 3.2
HKLR HY/2011/03 HKLR HY/2011/03 HKLR HY/2011/03	2024-11-08 2024-11-08 2024-11-08	Mid-Ebb Mid-Ebb Mid-Ebb	Fine Fine Fine	IS7 IS8(N) IS8(N)	05:11:19 04:39:16 04:38:47	2.3 1.0 1.0	Surface Surface	3 1	2 1 2	27.43 27.43 27.44	8.11 8.11 8.11	28.96 28.85 28.86	93.3 93.5 92.1	6.5 6.5 6.4	3.5 2.8 2.9	2.2 3.2 4.5
HKLR HY/2011/03 HKLR HY/2011/03	2024-11-08 2024-11-08	Mid-Ebb Mid-Ebb	Fine Fine	IS8(N) IS8(N)	04:38:55	3.0	Bottom Bottom	3 3	1 2	27.40 27.36	8.10 8.09	28.98 29.06	92.6	6.5	3.2 3.3	2.8
HKLR HY/2011/03 HKLR HY/2011/03	2024-11-08 2024-11-08	Mid-Ebb Mid-Ebb	Fine Fine	IS(Mf)9 IS(Mf)9	05:02:08 05:02:25	1.0	Surface Surface	1	1 2	27.42 27.45	8.12 8.12	28.92 28.90	92.9 94.2	6.5	2.9	2.1 3.8
HKLR HY/2011/03 HKLR HY/2011/03 HKLR HY/2011/03	2024-11-08 2024-11-08 2024-11-08	Mid-Ebb Mid-Ebb Mid-Ebb	Fine Fine Fine	IS(Mf)9 IS(Mf)9 IS10(N)	05:02:15 05:01:59 04:49:07	2.4 2.4 1.0	Bottom Bottom Surface	3 3 1	1 2 1	27.42 27.36 27.28	8.11 8.10 8.10	28.97 29.06 28.70	93.3 91.7 91.0	6.5 6.4 6.4	3.2 3.1 2.6	2.1 2.0 3.4
HKLR HY/2011/03 HKLR HY/2011/03	2024-11-08 2024-11-08	Mid-Ebb Mid-Ebb	Fine Fine	IS10(N) IS10(N)	04:49:46	1.0	Surface Middle	1 2	2	27.30 27.23	8.11 8.07	28.71 29.20	91.4 88.5	6.4	2.6 2.8	2.8
HKLR HY/2011/03 HKLR HY/2011/03	2024-11-08 2024-11-08	Mid-Ebb Mid-Ebb	Fine Fine	IS10(N) IS10(N)	04:48:55	5.4 9.7	Middle Bottom	3	1	27.21 27.24	8.07	29.20 29.21	88.4 88.4	6.2	3.0	4.6 3.2
HKLR HY/2011/03 HKLR HY/2011/03 HKLR HY/2011/03	2024-11-08 2024-11-08 2024-11-08	Mid-Ebb Mid-Ebb Mid-Ebb	Fine Fine Fine	IS10(N) SR3(N) SR3(N)	04:48:44 05:41:35 05:41:20	9.7 1.0 1.0	Surface Surface	3 1 1	1 2	27.21 27.41 27.39	8.07 8.12 8.11	29.25 29.01 29.06	89.2 92.3 91.2	6.2 6.4 6.4	3.4 3.1 3.2	3.3 2.6 3.4
HKLR HY/2011/03 HKLR HY/2011/03	2024-11-08 2024-11-08	Mid-Ebb Mid-Ebb	Fine Fine	SR3(N) SR3(N)	05:41:28 05:41:12	2.3	Bottom Bottom	3	1 2	27.40 27.36	8.11 8.10	29.10 29.15	91.4 90.6	6.4 6.3	3.3 3.3	1.6 2.0
HKLR HY/2011/03 HKLR HY/2011/03 HKLR HY/2011/03	2024-11-08 2024-11-08 2024-11-08	Mid-Ebb Mid-Ebb Mid-Ebb	Fine Fine Fine	SR4(N3) SR4(N3)	04:48:01 04:48:19 04:48:10	1.0	Surface Surface	1	2	27.40 27.42 27.36	8.11 8.11 8.09	28.88 28.89 29.05	93.1 92.9 92.7	6.5 6.5	2.7 2.7 2.9	3.3 2.3 2.0
HKLR HY/2011/03 HKLR HY/2011/03 HKLR HY/2011/03	2024-11-08 2024-11-08 2024-11-08	Mid-Ebb Mid-Ebb	Fine Fine	SR4(N3) SR4(N3) SR5(N)	04:48:10 04:47:49 05:00:22	3.0 3.0 1.0	Bottom Bottom Surface	3 3	2	27.36 27.38	8.09 8.11	29.05 29.05 28.70	92.7 92.7 89.8	6.5	2.8 2.5	3.1 3.0
HKLR HY/2011/03 HKLR HY/2011/03	2024-11-08 2024-11-08	Mid-Ebb Mid-Ebb	Fine Fine	SR5(N) SR5(N)	04:59:36 04:59:22	1.0 4.4	Surface Middle	1 2	2	27.38 27.24	8.11 8.07	28.69 29.21	90.0 87.6	6.3 6.1	2.6 2.9	3.7 2.9
HKLR HY/2011/03 HKLR HY/2011/03 HKLR HY/2011/03	2024-11-08 2024-11-08 2024-11-08	Mid-Ebb Mid-Ebb Mid-Ebb	Fine Fine Fine	SR5(N) SR5(N) SR5(N)	05:00:06 04:59:10 04:59:54	7.8 7.8	Middle Bottom Bottom	3 3	2 1 2	27.24 27.21 27.22	8.07 8.07	29.21 29.28 29.28	87.5 87.2 86.9	6.1 6.1 6.1	3.0 3.2 3.3	4.1 3.4 3.2
HKLR HY/2011/03 HKLR HY/2011/03	2024-11-08 2024-11-08	Mid-Ebb Mid-Ebb	Fine Fine	SR10A(N) SR10A(N)	03:56:44	1.0	Surface Surface	1 1	1 2	27.42 27.42	8.10 8.10	28.91 28.88	89.3 89.9	6.2	2.4 2.4	3.1 4.6
HKLR HY/2011/03 HKLR HY/2011/03	2024-11-08 2024-11-08	Mid-Ebb Mid-Ebb	Fine Fine	SR10A(N) SR10A(N)	03:56:27 03:55:45	6.8 6.8	Middle Middle	2 2	1 2	27.26 27.26	8.05 8.05	29.42 29.42	87.5 88.0	6.1 6.1	2.6 2.8	3.8 4.9
HKLR HY/2011/03 HKLR HY/2011/03 HKLR HY/2011/03	2024-11-08 2024-11-08 2024-11-08	Mid-Ebb Mid-Ebb Mid-Ebb	Fine Fine Fine	SR10A(N) SR10A(N) SR10B(N2)	03:55:35 03:56:16 03:45:35	12.5 12.5 1.0	Bottom Bottom Surface	3 3 1	1 2 1	27.27 27.30 27.42	8.05 8.06 8.10	29.44 29.42 28.89	86.8 86.3 93.0	6.0 6.0	3.2 3.2 2.5	3.5 3.6 3.5
HKLR HY/2011/03 HKLR HY/2011/03	2024-11-08 2024-11-08	Mid-Ebb Mid-Ebb	Fine Fine	SR10B(N2) SR10B(N2)	03:46:17 03:45:20	1.0 3.7	Surface Middle	1 2	2	27.40 27.31	8.10 8.06	28.91 29.29	93.3 89.9	6.5 6.2	2.4 2.6	4.0 3.8
HKLR HY/2011/03 HKLR HY/2011/03	2024-11-08 2024-11-08	Mid-Ebb Mid-Ebb	Fine Fine	SR10B(N2) SR10B(N2)	03:46:00	3.7 6.3	Middle Bottom	2 3	1	27.31 27.31	8.08 8.07	29.27 29.37	89.3 87.9	6.2 6.1	2.6 3.1	3.0 4.8
HKLR HY/2011/03 HKLR HY/2011/03 HKLR HY/2011/03	2024-11-08 2024-11-08 2024-11-08	Mid-Ebb Mid-Ebb Mid-Ebb	Fine Fine Fine	SR10B(N2) CS2(A) CS2(A)	03:45:10 05:50:19 05:49:41	6.3 1.0 1.0	Surface Surface	3 1 1	2 1 2	27.26 27.22 27.23	8.06 8.11 8.11	29.39 28.72 28.73	92.0 92.7	6.2 6.4 6.5	3.1 2.9 2.8	3.1 3.1 3.7
HKLR HY/2011/03 HKLR HY/2011/03	2024-11-08 2024-11-08	Mid-Ebb Mid-Ebb	Fine Fine	CS2(A) CS2(A)	05:49:28 05:50:08	3.4 3.4	Middle Middle	2 2	1 2	27.14 27.12	8.09 8.09	29.15 29.18	90.6 90.2	6.3 6.3	3.2 3.1	4.1 4.9
HKLR HY/2011/03 HKLR HY/2011/03	2024-11-08 2024-11-08 2024-11-08	Mid-Ebb Mid-Ebb	Fine Fine	CS2(A) CS2(A)	05:49:16	5.7	Bottom	3	2	27.11 27.12	8.09 8.09	29.27 29.25	89.6 89.9	6.3	3.4 3.6	4.8 3.6
HKLR HY/2011/03 HKLR HY/2011/03 HKLR HY/2011/03	2024-11-08 2024-11-08 2024-11-08	Mid-Ebb Mid-Ebb Mid-Ebb	Fine Fine Fine	CS(Mf)5 CS(Mf)5 CS(Mf)5	04:03:41 04:02:55 04:03:24	1 1 6.3	Surface Surface Middle	1 1 2	1 2 1	27.43 27.38 27.24	8.11 8.09 8.07	28.81 28.85 29.39	90.6 89.7 86.5	6.3 6.0	2.6 2.6 3.0	1.8 2.3 2.9
HKLR HY/2011/03 HKLR HY/2011/03	2024-11-08 2024-11-08	Mid-Ebb Mid-Ebb	Fine Fine	CS(Mf)5 CS(Mf)5	04:02:40 04:02:28	6.3 11.6	Middle Bottom	2 3	2	27.20 27.20	8.06 8.06	29.40 29.52	86.9 85.2	6.1	3.0 3.3	3.7 3.0
HKLR HY/2011/03 HKLR HY/2011/03 HKLR HY/2011/03	2024-11-08 2024-11-08 2024-11-08	Mid-Flood Mid-Flood	Fine Fine Fine	CS(Mf)5 IS5 IS5	04:03:12 16:04:52 16:05:29	11.6 1 1	Surface Surface	3 1 1	2 1 2	27.22 27.46 27.46	8.06 8.11 8.11	29.52 28.81 28.77	93.7 92.8	5.9 6.6 6.5	3.2 3.4 3.3	2.8 2.9 2.8
HKLR HY/2011/03 HKLR HY/2011/03	2024-11-08 2024-11-08	Mid-Flood Mid-Flood	Fine Fine	ISS ISS	16:05:16 16:04:41	4.3 4.3	Middle Middle	2 2	1 2	27.35 27.34	8.09	29.03 29.09	90.1 90.8	6.4	3.6 3.7	4.4 2.9
HKLR HY/2011/03 HKLR HY/2011/03	2024-11-08 2024-11-08	Mid-Flood Mid-Flood	Fine Fine	ISS ISS	16:05:07 16:04:30	7.5 7.5	Bottom Bottom	3	2	27.35 27.34	8.08 8.09	29.15 29.16	89.9 90.3	6.3 6.4	3.8 3.8	3.4 3.0
HKLR HY/2011/03 HKLR HY/2011/03 HKLR HY/2011/03	2024-11-08 2024-11-08 2024-11-08	Mid-Flood Mid-Flood Mid-Flood	Fine Fine Fine	IS(Mf)6 IS(Mf)6 IS(Mf)6	16:15:16 16:15:00 16:15:09	1.0 1.0 2.2	Surface Surface Bottom	1 1 3	2	27.48 27.46 27.47	8.12 8.13 8.12	28.74 28.65 28.78	96.5 95.0 95.2	6.8 6.7 6.7	3.2 3.2 3.5	2.8 2.5 3.7
HKLR HY/2011/03 HKLR HY/2011/03	2024-11-08 2024-11-08	Mid-Flood Mid-Flood	Fine Fine	IS(Mf)6 IS7	16:14:50 16:23:45	2.2 1.0	Bottom Surface	3	2	27.43 27.50	8.12 8.14	28.80 28.68	93.8 97.9	6.6 6.9	3.5 3.2	3.2 2.2
HKLR HY/2011/03 HKLR HY/2011/03 HKLR HY/2011/03	2024-11-08 2024-11-08 2024-11-08	Mid-Flood Mid-Flood Mid-Flood	Fine Fine Fine	IS7 IS7 IS7	16:23:27 16:23:18 16:23:35	1.0 2.3	Surface Bottom	1 3 3	2 1 2	27.49 27.47	8.13 8.14	28.72 28.72 28.74	97.1 96.3	6.8	3.3 3.5	4.7 2.4 4.0
HKLR HY/2011/03 HKLR HY/2011/03 HKLR HY/2011/03	2024-11-08 2024-11-08 2024-11-08	Mid-Flood Mid-Flood	Fine Fine	IS8(N) IS8(N)	16:56:00 16:56:18	2.3 1 1	Surface Surface	1 1	1 2	27.48 27.50 27.52	8.13 8.12 8.13	28.78 28.75	97.1 94.7 94.6	6.8 6.7 6.6	3.5 3.1 3.0	1.8
HKLR HY/2011/03 HKLR HY/2011/03	2024-11-08 2024-11-08	Mid-Flood Mid-Flood	Fine Fine	IS8(N) IS8(N)	16:56:09 16:55:50	3.1 3.1	Bottom Bottom	3	1 2	27.49 27.47	8.11 8.11	28.89 28.92	93.80 93.50	6.6 6.6	3.2 3.3	3.4 3.2
HKLR HY/2011/03 HKLR HY/2011/03 HKLR HY/2011/03	2024-11-08 2024-11-08 2024-11-08	Mid-Flood Mid-Flood Mid-Flood	Fine Fine Fine	IS(Mf)9 IS(Mf)9 IS(Mf)9	16:33:19 16:33:00 16:33:08	1.0 1.0 2.5	Surface Surface Bottom	1 1 3	1 2 1	27.51 27.49 27.50	8.14 8.14 8.14	28.82 28.82 28.88	96.50 95.80 95.70	6.8 6.7 6.7	3.0 3.1 3.3	4.1 2.8 3.8
HKLR HY/2011/03 HKLR HY/2011/03	2024-11-08 2024-11-08	Mid-Flood Mid-Flood	Fine Fine	IS(Mf)9 IS10(N)	16:32:51 16:59:10	2.5	Bottom Surface	3	2	27.47 27.45	8.14 8.09	28.92 28.57	95.40 90.40	6.7	3.3 2.6	6.4 4.1
HKLR HY/2011/03 HKLR HY/2011/03	2024-11-08 2024-11-08	Mid-Flood Mid-Flood	Fine Fine	IS10(N) IS10(N)	16:59:48 16:58:58	1.0 5.4	Surface Middle	1 2	1	27.45 27.30	8.09 8.06	28.59 29.06	91.00 88.70	6.3	2.6 3.1	3.1 3.4
HKLR HY/2011/03 HKLR HY/2011/03 HKLR HY/2011/03	2024-11-08 2024-11-08 2024-11-08	Mid-Flood Mid-Flood Mid-Flood	Fine Fine Fine	IS10(N) IS10(N) IS10(N)	16:59:35 16:58:48 16:59:25	5.4 9.7 9.7	Middle Bottom Bottom	3 3	1 2	27.30 27.34 27.34	8.06 8.06	29.03 29.03 29.05	88.70 88.00 88.20	6.2 6.1 6.1	3.0 3.2 3.3	4.9 2.9 3.5
HKLR HY/2011/03 HKLR HY/2011/03	2024-11-08 2024-11-08	Mid-Flood Mid-Flood	Fine Fine	SR3(N) SR3(N)	15:50:04 15:49:46	1.0 1.0	Surface Surface	1 1	1 2	27.52 27.50	8.13 8.12	28.76 28.70	97.40 95.40	6.8 6.7	3.3 3.3	2.9 3.7
HKLR HY/2011/03 HKLR HY/2011/03	2024-11-08 2024-11-08	Mid-Flood Mid-Flood	Fine Fine	SR3(N) SR3(N)	15:49:53 15:49:36	2.3	Bottom	3	2	27.49 27.46	8.12 8.11	28.69 28.77	95.00 93.80	6.5	3.5 3.6	2.7 4.3
HKLR HY/2011/03 HKLR HY/2011/03 HKLR HY/2011/03	2024-11-08 2024-11-08 2024-11-08	Mid-Flood Mid-Flood Mid-Flood	Fine Fine Fine	SR4(N3) SR4(N3) SR4(N3)	16:46:58 16:46:40 16:46:49	1.0 1.0 2.8	Surface Surface Bottom	1 1 3	1 2 1	27.47 27.47 27.47	8.13 8.13 8.11	28.70 28.78 28.81	95.30 95.10 94.90	6.7 6.7 6.7	3.0 3.1 3.3	3.4 3.5 2.0
HKLR HY/2011/03 HKLR HY/2011/03	2024-11-08 2024-11-08	Mid-Flood Mid-Flood	Fine Fine	SR4(N3) SR5(N)	16:46:31 16:49:29	2.8 1.0	Bottom Surface	3 1	2	27.34 27.44	8.11 8.09	28.91 28.53	94.60 92.10	6.6 6.4	3.3 2.7	2.8 4.1
HKLR HY/2011/03 HKLR HY/2011/03 HKLR HY/2011/03	2024-11-08 2024-11-08 2024-11-08	Mid-Flood Mid-Flood Mid-Flood	Fine Fine Fine	SR5(N) SR5(N) SR5(N)	16:48:49 16:48:37 16:49:17	1.0 4.5 4.5	Surface Middle Middle	1 2 2	2 1 2	27.40 27.29 27.30	8.09 8.06 8.05	28.52 28.93 28.97	90.40 88.50 89.30	6.3 6.2 6.2	2.8 3.1 3.1	5.4 4.6 3.5
HKLR HY/2011/03 HKLR HY/2011/03	2024-11-08 2024-11-08	Mid-Flood Mid-Flood	Fine Fine	SR5(N) SR5(N)	16:48:26 16:49:07	8.0 8.0	Bottom Bottom	3	1 2	27.31 27.30	8.06 8.05	28.93 29.05	88.00 88.70	6.1 6.2	3.4 3.3	3.0 2.3
HKLR HY/2011/03 HKLR HY/2011/03	2024-11-08 2024-11-08	Mid-Flood Mid-Flood	Fine Fine	SR10A(N) SR10A(N)	17:50:39 17:51:30	1.0	Surface Surface	1 1 2	2	27.52 27.53 27.34	8.10 8.10	28.99 29.01	90.60 91.00	6.3 6.3	2.8	4.1 2.4
HKLR HY/2011/03 HKLR HY/2011/03 HKLR HY/2011/03	2024-11-08 2024-11-08 2024-11-08	Mid-Flood Mid-Flood Mid-Flood	Fine Fine Fine	SR10A(N) SR10A(N) SR10A(N)	17:51:05 17:50:23 17:50:10	6.7 6.7 12.3	Middle Middle Bottom	2 2 3	1 2 1	27.34 27.32 27.33	8.06 8.06 8.07	29.50 29.53 29.56	87.30 88.80 87.80	6.1 6.2 6.1	3.0 2.9 3.1	2.8 2.8 2.6
HKLR HY/2011/03 HKLR HY/2011/03	2024-11-08 2024-11-08	Mid-Flood Mid-Flood	Fine Fine	SR10A(N) SR10B(N2)	17:50:54 18:01:38	12.3 1.0	Bottom Surface	3	2	27.38 27.53	8.06 8.10	29.53 28.99	87.50 91.30	6.1 6.3	3.1 2.5	3.5 3.0
HKLR HY/2011/03 HKLR HY/2011/03 HKLR HY/2011/03	2024-11-08 2024-11-08 2024-11-08	Mid-Flood Mid-Flood Mid-Flood	Fine Fine Fine	SR10B(N2) SR10B(N2) SR10B(N2)	18:00:55 18:01:26 18:00:42	1.0 3.7 3.7	Surface Middle Middle	1 2 2	2 1 2	27.52 27.34 27.38	8.09 8.06 8.07	28.99 29.46 29.47	91.20 88.90 88.70	6.3 6.2 6.2	2.6 2.7 2.7	2.6 4.6 3.9
HKLR HY/2011/03 HKLR HY/2011/03	2024-11-08 2024-11-08 2024-11-08	Mid-Flood Mid-Flood	Fine Fine	SR10B(N2) SR10B(N2) SR10B(N2)	18:00:42 18:01:06 18:00:32	6.4 6.4	Bottom Bottom	3 3	1 2	27.42 27.41	8.07 8.07	29.47 29.43 29.50	88.60 88.20	6.1 6.1	3.0 3.0	2.6 4.5
HKLR HY/2011/03 HKLR HY/2011/03	2024-11-08 2024-11-08	Mid-Flood Mid-Flood	Fine Fine	CS2(A) CS2(A)	15:55:53 15:56:28	1.0 1.0	Surface Surface	1	1 2	27.29 27.32	8.09 8.09	28.66 28.72	94.70 93.90	6.6 6.6	2.4 2.4	3.0 4.0
HKLR HY/2011/03 HKLR HY/2011/03 HKLR HY/2011/03	2024-11-08 2024-11-08 2024-11-08	Mid-Flood Mid-Flood Mid-Flood	Fine Fine Fine	CS2(A) CS2(A) CS2(A)	15:55:41 15:56:16 15:56:08	3.3 3.3 5.6	Middle Middle Bottom	2 2 3	1 2 1	27.15 27.16 27.17	8.05 8.06 8.06	29.16 29.19 29.23	91.70 91.10 90.80	6.4 6.4 6.4	3.3 3.2 3.5	2.8 2.5 3.3
HKLR HY/2011/03 HKLR HY/2011/03	2024-11-08 2024-11-08	Mid-Flood Mid-Flood	Fine Fine	CS2(A) CS(Mf)5	15:55:30 17:36:33	5.6 1.0	Bottom Surface	3	2	27.15 27.48	8.05 8.13	29.26 28.80	91.20 90.80	6.4 6.4	3.5 2.9	3.1 4.7
HKLR HY/2011/03 HKLR HY/2011/03	2024-11-08 2024-11-08	Mid-Flood Mid-Flood	Fine Fine	CS(Mf)5 CS(Mf)5	17:37:13 17:36:59	1.0 6.4	Surface Middle	1 2	1	27.49 27.27	8.13 8.07	28.81 29.38	90.90 88.00	6.4	2.8 3.2	3.1 2.9
HKLR HY/2011/03 HKLR HY/2011/03 HKLR HY/2011/03	2024-11-08 2024-11-08 2024-11-08	Mid-Flood Mid-Flood Mid-Flood	Fine Fine Fine	CS(Mf)5 CS(Mf)5 CS(Mf)5	17:36:17 17:36:48 17:36:07	6.4 11.8 11.8	Middle Bottom Bottom	3 3	2 1 2	27.25 27.26 27.23	8.07 8.08 8.07	29.41 29.27 29.45	88.20 87.10 86.80	6.2 6.1 6.1	3.3 3.5 3.5	3.3 1.8 2.4
HKLR HY/2011/03 HKLR HY/2011/03	2024-11-11 2024-11-11	Mid-Ebb Mid-Ebb	Fine Fine	ISS ISS	08:57:47 08:56:55	1.0 1.0	Surface Surface	1 1	1 2	27.04 27.03	8.04 8.05	29.64 29.65	86.20 87.00	6.0	2.9 2.9	5.5 4.3
HKLR HY/2011/03 HKLR HY/2011/03	2024-11-11 2024-11-11	Mid-Ebb Mid-Ebb	Fine Fine	ISS ISS	08:57:27 08:56:37	4.4 4.4	Middle Middle	2 2	2	26.72 26.71	8.01 8.01	30.27 30.31	82.60 82.70	5.8 5.8	3.4 3.5	4.3 3.9
HKLR HY/2011/03 HKLR HY/2011/03 HKLR HY/2011/03	2024-11-11 2024-11-11 2024-11-11	Mid-Ebb Mid-Ebb Mid-Ebb	Fine Fine Fine	ISS ISS IS(Mf)6	08:57:12 08:56:20 08:47:03	7.7 7.7 1.0	Bottom Bottom Surface	3 3 1	1 2 1	26.71 26.68 27.03	8.01 8.01 8.04	30.43 30.51 29.62	83.20 83.30 89.50	5.8 5.8 6.2	3.6 3.6 2.9	3.7 5.1 3.5
HKLR HY/2011/03	2024-11-11	Mid-Ebb	Fine	IS(Mf)6	08:46:45	1.0	Surface	1	2	27.00	8.04	29.66	89.20	6.2	3.0	4.3

Project HKLR	Works HY/2011/03	Date (yyyy-mm-dd) 2024-11-11	Tide Mid-Ebb	Weather Condition Fine	Station IS(Mf)6	Time 08:46:35	Depth, m 2.2	Level Bottom	Level_Code 3	Replicate 1	Temperature, °C 26.98	pH 8.03	Salinity, ppt 29.76	DO, % 88.80	DO, mg/L 6.2	Turbidity, NTU 3.1	SS, mg/L 4.0
HKLR HKLR HKLR	HY/2011/03 HY/2011/03 HY/2011/03	2024-11-11 2024-11-11 2024-11-11	Mid-Ebb Mid-Ebb Mid-Ebb	Fine Fine Fine	IS(Mf)6 IS7 IS7	08:46:52 08:37:26 08:37:07	2.2 1.0 1.0	Surface Surface	3 1 1	2 1 2	26.98 27.04 27.00	8.03 8.04 8.04	29.72 29.61 29.66	89.00 89.20 88.50	6.2 6.2 6.1	3.3 3.1 3.2	3.8 4.4 5.8
HKLR	HY/2011/03 HY/2011/03	2024-11-11 2024-11-11	Mid-Ebb Mid-Ebb	Fine Fine	IS7 IS7	08:37:16 08:36:59	2.2	Bottom Bottom	3 3	1 2	27.00 26.96	8.04 8.03	29.71 29.74	88.50 88.40	6.1 6.1	3.5 3.5	3.2 3.6
HKLR HKLR HKLR	HY/2011/03 HY/2011/03 HY/2011/03	2024-11-11 2024-11-11 2024-11-11	Mid-Ebb Mid-Ebb Mid-Ebb	Fine Fine Fine	IS8(N) IS8(N) IS8(N)	08:02:54 08:02:25 08:02:35	1.0 1.0 3.0	Surface Surface Bottom	1 1 3	1 2 1	27.01 26.97 26.88	8.04 8.04 8.03	29.62 29.66 29.99	88.00 87.10 87.00	6.1 6.1	3.0 3.2 3.4	4.2 3.6 6.6
HKLR HKLR	HY/2011/03 HY/2011/03	2024-11-11 2024-11-11 2024-11-11	Mid-Ebb Mid-Ebb	Fine Fine	IS8(N) IS(Mf)9	08:02:14 08:28:31	3.0 1.0	Bottom Surface	3	2	26.83 27.06	8.02 8.04	30.10 29.61	86.20 89.00	6.0	3.5 2.9	5.1 4.6
HKLR HKLR HKLR	HY/2011/03 HY/2011/03 HY/2011/03	2024-11-11 2024-11-11 2024-11-11	Mid-Ebb Mid-Ebb Mid-Ebb	Fine Fine Fine	IS(Mf)9 IS(Mf)9 IS(Mf)9	08:28:12 08:28:19 08:28:00	1.0 2.5 2.5	Surface Bottom Bottom	3 3	2 1 2	27.03 26.99 26.93	8.04 8.03 8.03	29.63 29.78 29.85	88.20 88.30 87.40	6.1 6.1	3.0 3.4 3.3	6.0 4.8 3.1
HKLR HKLR	HY/2011/03 HY/2011/03	2024-11-11 2024-11-11	Mid-Ebb Mid-Ebb	Fine Fine	IS10(N) IS10(N)	08:16:12 08:17:00	1.0 1.0	Surface Surface	1 1	1 2	27.17 27.17	8.04 8.04	28.79 28.81	90.00 89.90	6.2 6.2	2.7	4.0 4.6
HKLR HKLR HKLR	HY/2011/03 HY/2011/03 HY/2011/03	2024-11-11 2024-11-11 2024-11-11	Mid-Ebb Mid-Ebb Mid-Ebb	Fine Fine Fine	IS10(N) IS10(N) IS10(N)	08:16:41 08:15:53 08:15:41	5.3 5.3 9.6	Middle Middle Bottom	2 2 3	1 2 1	26.91 26.88 26.82	8.01 8.01 8.00	29.67 29.72 29.90	85.40 86.50 85.10	5.9 6.0 5.9	3.1 3.1 3.3	4.1 5.3 6.9
HKLR HKLR	HY/2011/03 HY/2011/03	2024-11-11 2024-11-11	Mid-Ebb Mid-Ebb	Fine Fine	IS10(N) SR3(N)	08:16:29 09:12:52	9.6 1.0	Bottom Surface	3 1	2	26.92 27.04	8.01 8.04	29.70 29.69	84.50 87.80	5.8 6.1	3.4 2.8	5.0 4.9
HKLR HKLR HKLR	HY/2011/03 HY/2011/03 HY/2011/03	2024-11-11 2024-11-11 2024-11-11	Mid-Ebb Mid-Ebb Mid-Ebb	Fine Fine Fine	SR3(N) SR3(N) SR3(N)	09:13:10 09:12:59 09:12:40	1.0 2.3 2.3	Surface Bottom Bottom	3 3	2 1 2	27.06 27.02 26.95	8.04 8.04 8.03	29.67 29.73 29.80	88.60 88.00 87.20	6.2 6.1 6.1	2.7 3.0 3.1	6.1 5.1 5.7
HKLR HKLR	HY/2011/03 HY/2011/03	2024-11-11 2024-11-11	Mid-Ebb Mid-Ebb	Fine Fine	SR4(N3) SR4(N3)	08:16:29 08:16:06	1.0 1.0	Surface Surface	1 1	1 2	27.01 26.97	8.04 8.04	29.63 29.66	87.60 87.50	6.1 6.1	2.9 2.9	4.5 4.3
HKLR HKLR HKLR	HY/2011/03 HY/2011/03	2024-11-11 2024-11-11 2024-11-11	Mid-Ebb Mid-Ebb Mid-Ebb	Fine Fine Fine	SR4(N3) SR4(N3)	08:16:17 08:15:54 08:27:17	3.1 3.1 1.0	Bottom Bottom Surface	3 3 1	1 2 1	26.84 26.83 27.09	8.02 8.02 8.03	30.09 30.06 29.01	87.00 87.00 87.20	6.1 6.0 6.0	3.1 3.0 2.9	4.9 5.7 4.0
HKLR HKLR	HY/2011/03 HY/2011/03 HY/2011/03	2024-11-11 2024-11-11 2024-11-11	Mid-Ebb Mid-Ebb	Fine Fine	SR5(N) SR5(N) SR5(N)	08:26:27 08:26:10	1.0	Surface Middle	1 2	2	27.15 26.94	8.04 8.01	28.89 29.58	88.20 85.50	6.1 5.9	3.0 3.2	4.7 5.7
HKLR HKLR HKLR	HY/2011/03 HY/2011/03	2024-11-11 2024-11-11 2024-11-11	Mid-Ebb Mid-Ebb Mid-Ebb	Fine Fine Fine	SR5(N) SR5(N) SR5(N)	08:27:03 08:25:59 08:26:49	4.7 8.4 8.4	Middle Bottom Bottom	3 3	2 1 2	26.95 26.93 26.94	8.01 8.01 8.00	29.56 29.62 29.61	85.20 85.80 85.60	5.9 5.9 5.9	3.3 3.2 3.3	4.3 4.9 3.3
HKLR HKLR	HY/2011/03 HY/2011/03 HY/2011/03	2024-11-11 2024-11-11 2024-11-11	Mid-Ebb Mid-Ebb	Fine Fine	SR10A(N) SR10A(N)	07:24:48 07:23:55	1.0	Surface Surface	1 1	1 2	27.19 27.23	8.03 8.03	28.94 28.85	87.20 88.40	6.0	2.6 2.7	3.1 2.7
HKLR	HY/2011/03 HY/2011/03	2024-11-11 2024-11-11	Mid-Ebb Mid-Ebb	Fine Fine	SR10A(N) SR10A(N)	07:24:27	7.0	Middle Middle	2	2	26.79 26.76	7.99 7.98	30.17 30.24	83.90 84.70	5.8 5.9	2.9	4.4 5.3
HKLR HKLR HKLR	HY/2011/03 HY/2011/03 HY/2011/03	2024-11-11 2024-11-11 2024-11-11	Mid-Ebb Mid-Ebb Mid-Ebb	Fine Fine Fine	SR10A(N) SR10A(N) SR10B(N2)	07:23:20 07:24:14 07:13:13	13.0 13.0 1.0	Bottom Bottom Surface	3 3 1	1 2 1	26.76 26.78 27.22	7.98 7.99 8.02	30.38 30.35 28.85	82.30 82.10 90.10	5.7 5.7 6.2	3.2 3.3 2.7	4.0 5.0 3.8
HKLR HKLR	HY/2011/03 HY/2011/03 HY/2011/03	2024-11-11 2024-11-11	Mid-Ebb Mid-Ebb	Fine Fine	SR10B(N2) SR10B(N2)	07:13:56 07:13:40	1.0 3.8	Surface Middle	1 2	2	27.18 26.95	8.02 8.00	28.96 29.67	90.00 87.70	6.2 6.0	2.8 3.1	4.4 5.5
HKLR HKLR HKLR	HY/2011/03 HY/2011/03 HY/2011/03	2024-11-11 2024-11-11 2024-11-11	Mid-Ebb Mid-Ebb Mid-Ebb	Fine Fine Fine	SR10B(N2) SR10B(N2) SR10B(N2)	07:12:56 07:12:40 07:13:24	3.8 6.5 6.5	Middle Bottom Bottom	2 3 3	2 1 2	26.94 26.76 26.99	7.98 7.96 7.99	29.71 30.36 30.15	87.10 85.30 85.10	6.0 5.9 5.9	3.0 3.4 3.3	3.8 4.5 4.5
HKLR	HY/2011/03 HY/2011/03	2024-11-11 2024-11-11	Mid-Ebb Mid-Ebb	Fine Fine	CS2(A) CS2(A)	09:15:35 09:14:59	1.0	Surface Surface	1	2	27.05 27.08	8.03 8.04	28.94 28.89	89.50 89.70	6.2	3.2 3.0	5.0
HKLR HKLR HKLR	HY/2011/03 HY/2011/03 HY/2011/03	2024-11-11 2024-11-11 2024-11-11	Mid-Ebb Mid-Ebb Mid-Ebb	Fine Fine Fine	CS2(A) CS2(A) CS2(A)	09:15:23 09:14:45 09:14:31	3.5 3.5 5.9	Middle Middle Bottom	2 2 3	1 2 1	26.93 26.92 26.90	8.02 8.02 8.02	29.43 29.42 29.52	88.30 88.00 86.80	6.1 6.1 6.0	3.2 3.2 3.2	4.0 5.0 5.7
HKLR HKLR HKLR	HY/2011/03 HY/2011/03	2024-11-11 2024-11-11 2024-11-11	Mid-Ebb Mid-Ebb Mid-Ebb	Fine Fine Fine	CS2(A) CS(Mf)5 CS(Mf)5	09:15:14 07:23:08 07:24:17	5.9 1	Bottom Surface Surface	3 1	2 1 2	26.96 26.96 27.02	8.02 8.03 8.04	29.43 29.59 29.58	87.40 88.60 89.00	6.0 6.2 6.2	3.4 2.8 2.7	4.7 5.4 4.1
HKLR HKLR	HY/2011/03 HY/2011/03 HY/2011/03	2024-11-11 2024-11-11 2024-11-11	Mid-Ebb Mid-Ebb Mid-Ebb	Fine Fine	CS(Mf)5 CS(Mf)5 CS(Mf)5	07:22:42 07:23:52	6.3 6.3	Middle Middle	2 2	1 2	26.55 26.58	8.04 8.00 8.01	30.79 30.80	85.00 85.30	5.9 5.9	3.0 3.0	4.1 4.6 4.1
HKLR HKLR	HY/2011/03 HY/2011/03	2024-11-11 2024-11-11	Mid-Ebb Mid-Ebb	Fine Fine	CS(Mf)5 CS(Mf)5	07:22:30 07:23:39	11.6 11.6	Bottom Bottom	3	2	26.54 26.57	8.00 8.00	30.88 30.88	80.60 80.70	5.6 5.6	3.2 3.2	4.2 4.5
HKLR HKLR HKLR	HY/2011/03 HY/2011/03 HY/2011/03	2024-11-11 2024-11-11 2024-11-11	Mid-Flood Mid-Flood Mid-Flood	Fine Fine Fine	IS5 IS5 IS5	15:00:04 15:00:40 15:00:28	1 1 4.5	Surface Surface Middle	1 1 2	1 2 1	27.01 26.97 26.80	8.03 8.03 8.02	29.62 29.64 30.04	87.60 86.60 84.80	6.1 6.1 5.9	3.1 3.1 3.5	4.0 4.1 5.8
HKLR HKLR	HY/2011/03 HY/2011/03	2024-11-11 2024-11-11	Mid-Flood Mid-Flood	Fine Fine	ISS ISS	14:59:52 15:00:19	4.5 7.9	Middle Bottom	2	1	26.80 26.83	8.01 8.01	30.04 30.17	85.40 85.10	6.0	3.5 3.6	4.9 4.9
HKLR HKLR HKLR	HY/2011/03 HY/2011/03 HY/2011/03	2024-11-11 2024-11-11 2024-11-11	Mid-Flood Mid-Flood Mid-Flood	Fine Fine Fine	IS5 IS(Mf)6 IS(Mf)6	14:59:41 15:10:32 15:10:14	7.9 1.0 1.0	Surface Surface	3 1 1	2 1 2	26.80 27.05 27.01	8.02 8.04 8.05	30.24 29.57 29.54	86.00 90.10 89.10	6.0 6.3 6.2	3.6 3.1 3.2	4.2 4.8 5.9
HKLR	HY/2011/03 HY/2011/03	2024-11-11 2024-11-11	Mid-Flood Mid-Flood	Fine Fine	IS(Mf)6 IS(Mf)6	15:10:23 15:10:06	2.2	Bottom Bottom	3	2	27.03 26.99	8.04 8.04	29.59 29.65	89.30 88.50	6.2	3.4 3.5	6.6 4.8
HKLR HKLR HKLR	HY/2011/03 HY/2011/03 HY/2011/03	2024-11-11 2024-11-11 2024-11-11	Mid-Flood Mid-Flood Mid-Flood	Fine Fine Fine	IS7 IS7 IS7	15:19:16 15:18:57 15:19:05	1.0 1.0 2.3	Surface Surface Bottom	1 1 3	1 2 1	27.06 27.04 27.03	8.05 8.05 8.04	29.52 29.55 29.57	90.90 90.60 90.50	6.3 6.3	3.0 3.0 3.2	5.6 4.4 5.6
HKLR	HY/2011/03 HY/2011/03	2024-11-11 2024-11-11	Mid-Flood Mid-Flood	Fine Fine	IS7 IS8(N)	15:18:49 15:52:38	2.3	Bottom Surface	3 1	2 1	27.03 27.08	8.05 8.05	29.55 29.55	90.20 89.40	6.3 6.2	3.2 2.7	3.8 4.8
HKLR HKLR HKLR	HY/2011/03 HY/2011/03 HY/2011/03	2024-11-11 2024-11-11 2024-11-11	Mid-Flood Mid-Flood Mid-Flood	Fine Fine Fine	IS8(N) IS8(N) IS8(N)	15:52:19 15:52:29 15:52:10	2.9 2.9	Surface Bottom Bottom	3 3	2 1 2	27.06 27.06 27.03	8.04 8.04 8.03	29.57 29.62 29.66	89.40 89.00 88.80	6.2 6.2 6.2	2.8 2.9 3.0	3.5 4.8 5.0
HKLR	HY/2011/03 HY/2011/03	2024-11-11 2024-11-11	Mid-Flood Mid-Flood	Fine Fine	IS(Mf)9 IS(Mf)9	15:29:09 15:29:43	1.0	Surface Surface	1	2	27.03 27.07	8.05 8.05	29.60 29.58 29.63	89.80 90.40	6.3	3.0 2.9	3.9 4.0
HKLR HKLR HKLR	HY/2011/03 HY/2011/03 HY/2011/03	2024-11-11 2024-11-11 2024-11-11	Mid-Flood Mid-Flood Mid-Flood	Fine Fine Fine	IS(Mf)9 IS(Mf)9 IS10(N)	15:29:22 15:29:00 16:00:50	2.6 2.6 1.0	Bottom Bottom Surface	3 3 1	1 2 1	27.04 27.03 27.16	8.05 8.05 8.03	29.66 28.93	89.70 89.70 88.90	6.3 6.3	3.3 3.1 2.9	4.7 5.5 4.3
HKLR HKLR	HY/2011/03 HY/2011/03	2024-11-11 2024-11-11	Mid-Flood Mid-Flood	Fine Fine	IS10(N) IS10(N)	15:59:17 15:58:58	1.0 5.5 5.5	Surface Middle	2 2	2	27.22 27.06	8.03 8.00	28.83 29.27	89.80 87.00	6.2 6.0	2.9 3.1 2.9	3.0 3.8 3.8
HKLR HKLR HKLR	HY/2011/03 HY/2011/03 HY/2011/03	2024-11-11 2024-11-11 2024-11-11	Mid-Flood Mid-Flood Mid-Flood	Fine Fine Fine	IS10(N) IS10(N) IS10(N)	16:00:34 16:00:20 15:58:45	9.9 9.9	Middle Bottom Bottom	3 3	2 1 2	26.99 26.91 27.07	8.00 8.00	29.59 29.73 29.25	86.50 86.30 87.00	6.0 6.0	3.4 3.3	5.2 4.3
HKLR HKLR HKLR	HY/2011/03 HY/2011/03 HY/2011/03	2024-11-11 2024-11-11 2024-11-11	Mid-Flood Mid-Flood Mid-Flood	Fine Fine Fine	SR3(N) SR3(N) SR3(N)	14:47:16 14:46:54 14:47:04	1.0 1.0 2.3	Surface Surface Bottom	1 1 3	1 2 1	27.09 27.06 27.02	8.05 8.04 8.04	29.55 29.53 29.55	90.80 89.90 89.30	6.3 6.2	3.1 3.1 3.1	4.4 4.3 4.4
HKLR	HY/2011/03 HY/2011/03 HY/2011/03	2024-11-11 2024-11-11 2024-11-11	Mid-Flood Mid-Flood	Fine Fine	SR3(N) SR4(N3)	14:46:44 15:40:29	2.3 1.0	Bottom Surface	3	2	27.02 27.02 27.04	8.04 8.05	29.58 29.54	89.10 89.50	6.2	3.2 2.7	4.4
HKLR	HY/2011/03 HY/2011/03	2024-11-11 2024-11-11	Mid-Flood Mid-Flood	Fine Fine	SR4(N3) SR4(N3)	15:40:10 15:40:20	1.0 2.9	Surface Bottom	3	1	27.02 27.03	8.04 8.03	29.59 29.60	89.40 89.20	6.2 6.2	2.8	4.9
HKLR HKLR HKLR	HY/2011/03 HY/2011/03 HY/2011/03	2024-11-11 2024-11-11 2024-11-11	Mid-Flood Mid-Flood Mid-Flood	Fine Fine Fine	SR4(N3) SR5(N) SR5(N)	15:40:01 15:51:08 15:50:26	2.9 1.0 1.0	Surface Surface	3 1 1	2 1 2	26.93 27.19 27.17	8.03 8.02 8.03	29.70 28.79 28.78	89.10 90.00 88.90	6.2 6.2 6.1	2.9 2.8 2.9	3.3 3.6 4.6
HKLR HKLR HKLR	HY/2011/03 HY/2011/03 HY/2011/03	2024-11-11 2024-11-11 2024-11-11	Mid-Flood Mid-Flood Mid-Flood	Fine Fine Fine	SR5(N) SR5(N) SR5(N)	15:50:10 15:50:54 15:50:43	4.8 4.8 8.5	Middle Middle Bottom	2 2 3	1 2 1	27.04 27.05 27.06	8.00 8.00 8.00	29.22 29.22 29.27	87.00 87.50 87.70	6.0 6.0 6.1	3.0 2.9 3.5	5.1 6.3 4.6
HKLR HKLR	HY/2011/03 HY/2011/03	2024-11-11 2024-11-11	Mid-Flood Mid-Flood	Fine Fine	SR5(N) SR10A(N)	15:50:00 16:48:56	8.5 1.0	Bottom Surface	3	2	27.05 27.22	8.00 8.03	29.21 29.12	87.10 88.60	6.0 6.1	3.6 2.7	5.5 5.4
HKLR HKLR HKLR	HY/2011/03 HY/2011/03 HY/2011/03	2024-11-11 2024-11-11 2024-11-11	Mid-Flood Mid-Flood Mid-Flood	Fine Fine Fine	SR10A(N) SR10A(N) SR10A(N)	16:50:01 16:48:31 16:49:32	1.0 6.9 6.9	Surface Middle Middle	1 2 2	2 1 2	27.19 26.64 26.69	8.03 8.00 8.00	29.20 30.96 30.83	88.20 83.80 82.50	6.1 5.8 5.7	2.7 2.8 2.8	6.6 4.6 3.8
HKLR HKLR	HY/2011/03 HY/2011/03	2024-11-11 2024-11-11	Mid-Flood Mid-Flood	Fine Fine	SR10A(N) SR10A(N)	16:49:15 16:48:19	12.7 12.7	Bottom Bottom	3	1 2	26.68 26.66	8.00 8.00	31.09 31.20	83.60 84.50	5.8 5.8	3.1 3.0	6.9 5.7
HKLR HKLR HKLR	HY/2011/03 HY/2011/03 HY/2011/03	2024-11-11 2024-11-11 2024-11-11	Mid-Flood Mid-Flood Mid-Flood	Fine Fine Fine	SR10B(N2) SR10B(N2) SR10B(N2)	16:59:34 16:58:45 16:58:29	1.0 1.0 3.7	Surface Surface Middle	1 1 2	1 2 1	27.18 27.14 26.88	8.03 8.03 8.01	29.18 29.32 30.21	88.10 87.70 85.00	6.1 6.0 5.9	2.5 2.6 2.7	4.5 4.0 6.3
HKLR HKLR	HY/2011/03 HY/2011/03	2024-11-11 2024-11-11	Mid-Flood Mid-Flood	Fine Fine	SR10B(N2) SR10B(N2)	16:59:17 16:58:17	3.7 6.4	Middle Bottom	2 3	2	26.89 26.82	8.00 8.01	30.10 30.56	85.40 85.20	5.9 5.9	2.7 3.1	5.1 5.6
HKLR HKLR HKLR	HY/2011/03 HY/2011/03 HY/2011/03	2024-11-11 2024-11-11 2024-11-11	Mid-Flood Mid-Flood Mid-Flood	Fine Fine Fine	SR10B(N2) CS2(A) CS2(A)	16:59:00 14:59:07 14:59:46	6.4 1.0 1.0	Surface Surface	3 1 1	2 1 2	26.91 27.08 27.12	8.01 8.02 8.03	30.33 28.88 28.89	85.60 91.00 90.40	5.9 6.3 6.3	3.0 2.7 2.6	4.6 6.0 4.7
HKLR HKLR	HY/2011/03 HY/2011/03	2024-11-11 2024-11-11	Mid-Flood Mid-Flood	Fine Fine	CS2(A) CS2(A)	14:58:55 14:59:34	3.5 3.5	Middle Middle	2 2	1 2	26.95 26.96	8.00 8.00	29.35 29.37	89.10 88.30	6.2 6.1	3.3 3.2	5.1 5.2
HKLR HKLR HKLR	HY/2011/03 HY/2011/03 HY/2011/03	2024-11-11 2024-11-11 2024-11-11	Mid-Flood Mid-Flood Mid-Flood	Fine Fine Fine	CS2(A) CS2(A) CS(Mf)5	14:59:24 14:58:43 16:33:18	6.0 6.0 1.0	Bottom Bottom Surface	3 3 1	1 2 1	26.98 26.96 27.05	8.00 8.00 8.04	29.39 29.41 29.58	87.90 88.30 86.40	6.1 6.1 6.0	3.7 3.6 2.8	4.2 5.2 4.0
HKLR HKLR	HY/2011/03 HY/2011/03	2024-11-11 2024-11-11	Mid-Flood Mid-Flood	Fine Fine	CS(Mf)5 CS(Mf)5	16:34:04 16:33:46	1.0 6.3	Surface Middle	1 2	2	27.06 26.77	8.05 8.00	29.59 30.21	86.50 84.10	6.0 5.9	2.8 3.0	4.3 4.7
HKLR HKLR HKLR	HY/2011/03 HY/2011/03 HY/2011/03	2024-11-11 2024-11-11 2024-11-11	Mid-Flood Mid-Flood Mid-Flood	Fine Fine Fine	CS(Mf)5 CS(Mf)5 CS(Mf)5	16:33:36 16:32:51	6.3 11.5 11.5	Middle Bottom Bottom	2 3 3	2 1 2	26.77 26.78 26.76	8.00 8.01 8.00	30.20 30.14 30.23	84.40 83.10 83.10	5.9 5.8 5.8	3.0 3.3 3.2	4.6 5.0 4.4
HKLR HKLR	HY/2011/03 HY/2011/03	2024-11-13 2024-11-13	Mid-Ebb Mid-Ebb	Fine Fine	ISS ISS	10:54:52 10:53:56	1.0 1.0	Surface Surface	1 1	1 2	26.97 26.98	8.09 8.10	29.64 29.64	92.30 94.10	6.3 6.4	3.0 2.9	6.2 5.3
HKLR HKLR HKLR	HY/2011/03 HY/2011/03 HY/2011/03	2024-11-13 2024-11-13 2024-11-13	Mid-Ebb Mid-Ebb Mid-Ebb	Fine Fine Fine	ISS ISS	10:53:41 10:54:37 10:54:12	4.3 4.3 7.6	Middle Middle Bottom	2 2 3	1 2 1	26.63 26.62 26.56	8.06 8.05 8.05	30.19 30.18 30.31	89.50 89.50 89.20	6.1 6.1 6.1	3.3 3.3 3.5	3.4 4.0 4.6
HKLR HKLR	HY/2011/03 HY/2011/03	2024-11-13 2024-11-13	Mid-Ebb Mid-Ebb	Fine Fine	IS5 IS(Mf)6	10:53:26 10:44:33	7.6 1.0	Bottom Surface	3	2	26.61 27.04	8.06 8.10	30.33 29.62	89.60 96.50	6.1 6.6	3.5 2.8	6.2 3.5
HKLR	HY/2011/03 HY/2011/03	2024-11-13 2024-11-13	Mid-Ebb Mid-Ebb Mid-Ebb	Fine Fine	IS(Mf)6 IS(Mf)6 IS(Mf)6	10:44:15 10:44:01 10:44:23	1.0 2.2 2.2	Surface Bottom	3	2 1 2	27.01 26.96	8.10 8.09 8.09	29.65 29.79 29.75	96.30 96.00 96.10	6.6 6.6	2.8 3.0 3.2	5.3 4.2 4.1
HKLR	HY/2011/03	2024-11-13	rviia-Ebb	Fine	15(Mf)6	10:44:23	2.2	Bottom	3	L 2	26.97	8.09	29./5	96.10	6.6	3.2	4.1

Project Works	Date (yyyy-mm-dd)	Tide	Weather Condition	Station	Time	Depth, m	Level	Level_Code	Replicate	Temperature, °C	pH	Salinity, ppt	DO, %	DO, mg/L	Turbidity, NTU	SS, mg/L
HKLR HY/2011/03 HKLR HY/2011/03 HKLR HY/2011/03	2024-11-13 2024-11-13 2024-11-13	Mid-Ebb Mid-Ebb Mid-Ebb	Fine Fine Fine	IS7 IS7 IS7	10:34:55 10:34:38 10:34:46	1.0 1.0 2.3	Surface Surface Bottom	1 1 3	1 2 1	27.05 27.00 26.99	8.10 8.10 8.10	29.61 29.67 29.74	96.10 95.60 95.60	6.6 6.5 6.5	2.8 2.9 3.3	3.9 3.5 5.6
HKLR HY/2011/03 HKLR HY/2011/03	2024-11-13 2024-11-13 2024-11-13	Mid-Ebb Mid-Ebb	Fine Fine	IS7 IS8(N)	10:34:30 10:01:50	2.3	Bottom Surface	3	2	26.95 26.98	8.09 8.10	29.77 29.62	95.70 95.90	6.5	3.3 2.9	4.1 4.4
HKLR HY/2011/03 HKLR HY/2011/03	2024-11-13 2024-11-13	Mid-Ebb Mid-Ebb	Fine Fine	IS8(N) IS8(N)	10:00:08 10:00:17	1.0 3.0	Surface Bottom	1 3	1	27.00 26.88	8.10 8.09	29.62 29.95	94.90 94.70	6.5 6.5	2.9 3.2	4.6 5.9
HKLR HY/2011/03 HKLR HY/2011/03 HKLR HY/2011/03	2024-11-13 2024-11-13 2024-11-13	Mid-Ebb Mid-Ebb Mid-Ebb	Fine Fine Fine	IS8(N) IS(Mf)9 IS(Mf)9	09:59:56 10:25:36 10:25:19	3.0 1.0 1.0	Surface Surface	3 1	2 1 2	26.84 27.06 27.03	8.09 8.10 8.10	30.02 29.60 29.62	93.40 95.80 95.20	6.4 6.5 6.5	3.2 2.7 2.9	4.4 5.6 4.2
HKLR HY/2011/03 HKLR HY/2011/03	2024-11-13 2024-11-13	Mid-Ebb Mid-Ebb	Fine Fine	IS(Mf)9 IS(Mf)9	10:25:26 10:25:08	2.5	Bottom Bottom	3 3	1 2	27.00 26.92	8.09 8.10	29.78 29.80	94.80 93.90	6.5	3.3 3.2	4.7
HKLR HY/2011/03 HKLR HY/2011/03	2024-11-13 2024-11-13	Mid-Ebb Mid-Ebb	Fine Fine	IS10(N) IS10(N)	10:08:38 10:09:22	1.0	Surface Surface	1	1 2	27.00 27.04	8.11 8.11	29.13 29.11	95.20 95.20	6.5 6.5	2.7	5.9 4.5
HKLR HY/2011/03 HKLR HY/2011/03 HKLR HY/2011/03	2024-11-13 2024-11-13 2024-11-13	Mid-Ebb Mid-Ebb Mid-Ebb	Fine Fine Fine	IS10(N) IS10(N) IS10(N)	10:09:04 10:08:21 10:08:10	5.4 5.4 9.7	Middle Middle Bottom	2 2 3	1 2 1	26.79 26.77 26.75	8.09 8.09 8.09	29.67 29.69 29.79	91.70 92.40 91.90	6.3 6.3	3.1 3.1 3.3	4.3 4.6 4.4
HKLR HY/2011/03 HKLR HY/2011/03	2024-11-13 2024-11-13	Mid-Ebb Mid-Ebb	Fine Fine	IS10(N) SR3(N)	10:08:54 11:07:23	9.7	Bottom Surface	3	2	26.81 27.00	8.09 8.09	29.67 29.67	91.60 93.70	6.3	3.3 3.1	3.4 3.1
HKLR HY/2011/03 HKLR HY/2011/03	2024-11-13 2024-11-13	Mid-Ebb Mid-Ebb	Fine Fine	SR3(N) SR3(N)	11:07:40 11:07:30	1.0 2.3	Surface Bottom	3	2	27.03 26.98	8.10 8.09	29.65 29.76	94.60 93.40	6.5	2.9 3.2	4.9 3.6
HKLR HY/2011/03 HKLR HY/2011/03 HKLR HY/2011/03	2024-11-13 2024-11-13 2024-11-13	Mid-Ebb Mid-Ebb Mid-Ebb	Fine Fine Fine	SR3(N) SR4(N3) SR4(N3)	11:07:13 10:12:53 10:12:31	2.3 1.0 1.0	Surface Surface	3 1 1	1 2	26.90 27.01 26.95	8.08 8.10 8.10	29.81 29.61 29.62	92.40 94.70 94.70	6.3 6.5 6.5	3.2 2.7 2.6	3.2 4.3 3.1
HKLR HY/2011/03 HKLR HY/2011/03	2024-11-13 2024-11-13	Mid-Ebb Mid-Ebb	Fine Fine	SR4(N3) SR4(N3)	10:12:42 10:12:21	3.0	Bottom Bottom	3 3	1 2	26.86 26.83	8.08 8.09	29.98 30.00	94.10 94.50	6.4 6.5	2.9 2.9	4.1 3.1
HKLR HY/2011/03 HKLR HY/2011/03 HKLR HY/2011/03	2024-11-13 2024-11-13	Mid-Ebb Mid-Ebb	Fine Fine Fine	SR5(N) SR5(N)	10:19:14 10:18:28 10:18:59	1.0 1.0 4.8	Surface Surface Middle	1	2	26.97 27.00 26.84	8.11 8.11 8.10	29.22 29.16 29.57	93.30 93.70 91.70	6.4 6.4	2.9 2.9 3.1	3.7 4.7 3.7
HKLR HY/2011/03 HKLR HY/2011/03 HKLR HY/2011/03	2024-11-13 2024-11-13 2024-11-13	Mid-Ebb Mid-Ebb Mid-Ebb	Fine Fine	SR5(N) SR5(N) SR5(N)	10:18:14 10:18:03	4.8 8.6	Middle Middle Bottom	2 2 3	2	26.82 26.81	8.10 8.10	29.59 29.63	91.70 91.90 92.30	6.3	3.1 3.2	4.8 4.3
HKLR HY/2011/03 HKLR HY/2011/03	2024-11-13 2024-11-13	Mid-Ebb Mid-Ebb	Fine Fine	SR5(N) SR10A(N)	10:18:48 09:19:26	8.6 1.0	Bottom Surface	3	2	26.82 27.10	8.09 8.11	29.62 29.26	92.10 93.20	6.3 6.4	3.3 2.5	5.4 4.2
HKLR HY/2011/03 HKLR HY/2011/03 HKLR HY/2011/03	2024-11-13 2024-11-13 2024-11-13	Mid-Ebb Mid-Ebb Mid-Ebb	Fine Fine Fine	SR10A(N) SR10A(N) SR10A(N)	09:18:37 09:19:07 09:18:18	1.0 6.8 6.8	Surface Middle Middle	2 2	2 1 2	27.13 26.78 26.77	8.10 8.08 8.07	29.21 30.00 30.04	93.30 90.30 90.70	6.4 6.2 6.2	2.6 2.8 2.8	5.0 5.0 5.5
HKLR HY/2011/03 HKLR HY/2011/03	2024-11-13 2024-11-13 2024-11-13	Mid-Ebb Mid-Ebb	Fine Fine	SRIOA(N) SRIOA(N)	09:18:05 09:18:55	12.6 12.6	Bottom Bottom	3 3	1 2	26.77 26.78	8.08 8.08	30.11 30.09	89.80 89.80	6.2 6.1	3.1 3.1	5.9 5.7
HKLR HY/2011/03 HKLR HY/2011/03	2024-11-13 2024-11-13	Mid-Ebb Mid-Ebb	Fine Fine	SR10B(N2) SR10B(N2)	09:08:40 09:07:57	1.0 1.0	Surface Surface	1	1 2	27.12 27.15	8.10 8.09	29.26 29.20	96.40 96.70	6.6 6.6	2.6 2.6	4.4 3.7
HKLR HY/2011/03 HKLR HY/2011/03 HKLR HY/2011/03	2024-11-13 2024-11-13 2024-11-13	Mid-Ebb Mid-Ebb Mid-Ebb	Fine Fine Fine	SR10B(N2) SR10B(N2) SR10B(N2)	09:07:38 09:08:24 09:07:24	3.8 3.8 6.6	Middle Middle Bottom	2 2 3	1 2 1	26.88 26.91 26.76	8.07 8.08 8.06	29.72 29.67 30.11	93.60 93.50 91.70	6.4 6.4 6.3	2.9 2.9 3.2	4.7 5.6 5.5
HKLR HY/2011/03 HKLR HY/2011/03	2024-11-13 2024-11-13	Mid-Ebb Mid-Ebb	Fine Fine	SR10B(N2) CS2(A)	09:08:09 11:07:55	6.6 1.0	Bottom Surface	3	2	26.91 26.94	8.08 8.11	29.96 29.19	91.50 94.40	6.3 6.5	3.1 3.1	4.2 4.0
HKLR HY/2011/03 HKLR HY/2011/03	2024-11-13 2024-11-13	Mid-Ebb Mid-Ebb	Fine Fine	CS2(A) CS2(A)	11:07:10 11:07:43	1.0 3.4	Surface Middle	2	1	26.96 26.84	8.12 8.10	29.17 29.48	94.50 93.20	6.5 6.4	2.9 3.1	4.4 3.3
HKLR HY/2011/03 HKLR HY/2011/03 HKLR HY/2011/03	2024-11-13 2024-11-13 2024-11-13	Mid-Ebb Mid-Ebb Mid-Ebb	Fine Fine Fine	CS2(A) CS2(A) CS2(A)	11:06:57 11:07:26 11:06:43	3.4 5.7 5.7	Middle Bottom Bottom	3 3	2 1 2	26.83 26.82 26.78	8.10 8.11 8.11	29.48 29.55 29.59	93.10 92.90 92.50	6.4 6.4	3.2 3.4 3.2	3.8 4.4 4.0
HKLR HY/2011/03 HKLR HY/2011/03	2024-11-13 2024-11-13	Mid-Ebb Mid-Ebb	Fine Fine	CS(Mf)5 CS(Mf)5	09:20:10 09:21:06	1	Surface Surface	1 1	1 2	26.95 27.00	8.08 8.09	29.69 29.66	94.00 94.60	6.4 6.4	2.6 2.5	4.2 3.9
HKLR HY/2011/03 HKLR HY/2011/03 HKLR HY/2011/03	2024-11-13 2024-11-13 2024-11-13	Mid-Ebb Mid-Ebb	Fine Fine	CS(Mf)5 CS(Mf)5	09:20:46	6.3	Middle Middle	2 2	2	26.60 26.60	8.07 8.06	30.50 30.49	91.10 91.50	6.2	2.8	3.5 4.8
HKLR HY/2011/03 HKLR HY/2011/03 HKLR HY/2011/03	2024-11-13 2024-11-13 2024-11-15	Mid-Ebb Mid-Ebb Mid-Ebb	Fine Fine Fine	CS(Mf)5 CS(Mf)5 IS5	09:19:38 09:20:33 11:27:24	11.5 11.5 1	Bottom Bottom Surface	3 3 1	1 2 1	26.60 26.58 27.05	8.06 8.06 8.04	30.56 30.57 28.13	88.50 88.70 94.90	6.1 6.1 6.5	3.1 3.1 2.2	3.7 3.8 2.9
HKLR HY/2011/03 HKLR HY/2011/03	2024-11-15 2024-11-15	Mid-Ebb Mid-Ebb	Fine Fine	ISS ISS	11:27:59 11:27:46	1 4.3	Surface Middle	1 2	2	27.09 26.87	8.04 8.03	28.11 29.34	94.90 92.70	6.5 6.4	2.2 2.6	3.1 2.9
HKLR HY/2011/03 HKLR HY/2011/03 HKLR HY/2011/03	2024-11-15 2024-11-15 2024-11-15	Mid-Ebb Mid-Ebb Mid-Ebb	Fine Fine Fine	ISS ISS ISS	11:27:12 11:27:03 11:27:36	7.6 7.6	Middle Bottom Bottom	3 3	2 1 2	26.85 26.84 26.87	8.02 8.02 8.02	29.45 29.64 29.59	91.90 90.50 91.90	6.3 6.2 6.3	2.6 2.7 2.8	2.4 2.5 2.2
HKLR HY/2011/03 HKLR HY/2011/03	2024-11-15 2024-11-15 2024-11-15	Mid-Ebb Mid-Ebb	Fine Fine	IS(Mf)6 IS(Mf)6	11:36:54 11:36:37	1.0	Surface Surface	1 1	1 2	27.10 27.07	8.05 8.06	28.24 28.22	97.00 96.00	6.7	2.2	2.9
HKLR HY/2011/03 HKLR HY/2011/03	2024-11-15 2024-11-15	Mid-Ebb Mid-Ebb	Fine Fine	IS(Mf)6 IS(Mf)6	11:36:45 11:36:27	2.2	Bottom Bottom	3	2	27.06 27.00	8.05 8.06	28.38 28.41	95.50 94.50	6.6 6.5	2.5 2.5	2.4
HKLR HY/2011/03 HKLR HY/2011/03 HKLR HY/2011/03	2024-11-15 2024-11-15 2024-11-15	Mid-Ebb Mid-Ebb Mid-Ebb	Fine Fine Fine	IS7 IS7 IS7	11:46:06 11:45:49 11:45:56	1.0 1.0 2.3	Surface Surface Bottom	1 1 3	2	27.10 27.07 27.05	8.05 8.05 8.05	28.22 28.24 28.34	96.70 96.40 96.20	6.7 6.7 6.6	2.0 2.2 2.3	2.5 2.1 2.4
HKLR HY/2011/03 HKLR HY/2011/03	2024-11-15 2024-11-15	Mid-Ebb Mid-Ebb	Fine Fine	IS7 IS8(N)	11:45:41 12:19:52	2.3	Bottom Surface	3	2	27.04 27.05	8.05 8.04	28.39 28.22	96.10 94.30	6.6 6.5	2.3 2.3	2.0 2.5
HKLR HY/2011/03 HKLR HY/2011/03 HKLR HY/2011/03	2024-11-15 2024-11-15 2024-11-15	Mid-Ebb Mid-Ebb Mid-Ebb	Fine Fine Fine	IS8(N) IS8(N) IS8(N)	12:20:10 12:20:01 12:19:43	2.9	Surface Bottom	1 3 3	2 1 2	27.07 27.04	8.05 8.04	28.20 28.39 28.55	94.90 94.20 93.60	6.5 6.5	2.3	2.7
HKLR HY/2011/03 HKLR HY/2011/03 HKLR HY/2011/03	2024-11-15 2024-11-15 2024-11-15	Mid-Ebb Mid-Ebb	Fine Fine	IS(Mf)9 IS(Mf)9	11:56:05 11:55:43	2.9 1.0 1.0	Surface Surface	1 1	1 2	26.93 27.13 27.12	8.03 8.05 8.05	28.22 28.22	96.80 96.30	6.5 6.7 6.6	2.6 2.0 2.0	2.4 2.7 2.5
HKLR HY/2011/03 HKLR HY/2011/03	2024-11-15 2024-11-15	Mid-Ebb Mid-Ebb	Fine Fine	IS(Mf)9 IS(Mf)9	11:55:53 11:55:34	2.5 2.5	Bottom Bottom	3	1 2	27.09 27.05	8.05 8.05	28.36 28.38	96.20 96.10	6.6 6.6	2.4 2.3	2.2 2.6
HKLR HY/2011/03 HKLR HY/2011/03 HKLR HY/2011/03	2024-11-15 2024-11-15 2024-11-15	Mid-Ebb Mid-Ebb Mid-Ebb	Fine Fine Fine	IS10(N) IS10(N) IS10(N)	12:16:55 12:16:04 12:15:48	1.0 1.0 5.3	Surface Surface Middle	1 1 2	1 2 1	26.89 26.88 26.72	8.04 8.04 8.02	27.83 27.82 28.96	89.70 89.50 88.10	6.2 6.2 6.1	2.4 2.5 2.8	2.6 2.6 3.0
HKLR HY/2011/03 HKLR HY/2011/03	2024-11-15 2024-11-15	Mid-Ebb Mid-Ebb	Fine Fine	IS10(N) IS10(N)	12:16:39 12:15:37	5.3 9.5	Middle Bottom	2 3	2	26.70 26.71	8.02 8.01	29.03 29.02	88.20 88.50	6.1	2.7	2.8
HKLR HY/2011/03 HKLR HY/2011/03	2024-11-15 2024-11-15	Mid-Ebb Mid-Ebb	Fine Fine	IS10(N) SR3(N)	12:16:30 11:16:05	9.5	Bottom Surface	3	1	26.69 27.13	8.02 8.06	29.14 28.08	88.10 97.50	6.1	3.0 2.4	2.6
HKLR HY/2011/03 HKLR HY/2011/03 HKLR HY/2011/03	2024-11-15 2024-11-15 2024-11-15	Mid-Ebb Mid-Ebb Mid-Ebb	Fine Fine Fine	SR3(N) SR3(N) SR3(N)	11:15:47 11:15:54 11:15:36	1.0 2.3 2.3	Surface Bottom Bottom	3 3	1 2	27.12 27.10 27.08	8.06 8.05 8.06	28.06 28.13 28.18	96.50 96.00 95.10	6.7 6.6 6.5	2.3 2.4 2.6	2.3 2.0 2.6
HKLR HY/2011/03 HKLR HY/2011/03	2024-11-15 2024-11-15	Mid-Ebb Mid-Ebb	Fine Fine	SR4(N3) SR4(N3)	12:09:24 12:09:08	1.0 1.0	Surface Surface	1 1	1 2	27.06 27.07	8.05 8.04	28.19 28.20	94.50 94.20	6.5 6.5	2.4 2.5	2.6 2.5
HKLR HY/2011/03 HKLR HY/2011/03	2024-11-15 2024-11-15	Mid-Ebb Mid-Ebb	Fine Fine	SR4(N3) SR4(N3)	12:09:17	2.8	Bottom	3	2	27.03 26.94	8.03 8.03	28.39 28.44	93.90	6.5	2.7	2.5 2.5
HKLR HY/2011/03 HKLR HY/2011/03 HKLR HY/2011/03	2024-11-15 2024-11-15 2024-11-15	Mid-Ebb Mid-Ebb Mid-Ebb	Fine Fine Fine	SR5(N) SR5(N) SR5(N)	12:07:23 12:06:44 12:07:11	1.0 1.0 4.6	Surface Surface Middle	1 1 2	1 2 1	26.89 26.86 26.73	8.04 8.04 8.02	27.75 27.83 28.77	90.30 90.00 88.60	6.3 6.3 6.1	2.5 2.5 2.8	2.9 2.6 2.8
HKLR HY/2011/03 HKLR HY/2011/03	2024-11-15 2024-11-15	Mid-Ebb Mid-Ebb	Fine Fine	SR5(N) SR5(N)	12:06:31 12:06:58	4.6 8.2	Middle Bottom	3	1	26.72 26.72	8.02 8.02	28.75 29.13	88.60 89.00	6.1 6.2	2.8 3.1	2.6 2.0
HKLR HY/2011/03 HKLR HY/2011/03 HKLR HY/2011/03	2024-11-15 2024-11-15 2024-11-15	Mid-Ebb Mid-Ebb Mid-Ebb	Fine Fine Fine	SR5(N) SR10A(N) SR10A(N)	12:06:20 13:08:09 13:07:20	8.2 1.0 1.0	Surface Surface	3 1 1	2 1 2	26.70 26.84 26.85	8.02 8.05 8.05	29.11 28.53 28.47	89.00 90.90 90.60	6.2 6.3 6.3	3.2 2.1 2.1	2.0 2.3 2.3
HKLR HY/2011/03 HKLR HY/2011/03	2024-11-15 2024-11-15	Mid-Ebb Mid-Ebb	Fine Fine	SR10A(N) SR10A(N)	13:07:02 13:07:49	6.6 6.6	Middle Middle	2 2	1 2	26.59 26.61	8.03 8.03	29.81 29.77	88.40 87.80	6.1 6.0	2.3 2.3	2.8 2.3
HKLR HY/2011/03 HKLR HY/2011/03 HKLR HY/2011/03	2024-11-15 2024-11-15 2024-11-15	Mid-Ebb Mid-Ebb Mid-Ebb	Fine Fine Fine	SR10A(N) SR10A(N) SR10B(N2)	13:06:50 13:07:37 13:18:29	12.2 12.2 1.0	Bottom Bottom Surface	3 3 1	1 2 1	26.60 26.63 26.84	8.04 8.03 8.04	29.93 29.84 28.59	88.80 88.40 90.10	6.1 6.1 6.2	2.8 2.7 2.0	1.9 1.9 2.4
HKLR HY/2011/03 HKLR HY/2011/03 HKLR HY/2011/03	2024-11-15 2024-11-15	Mid-Ebb Mid-Ebb Mid-Ebb	Fine Fine Fine	SR10B(N2) SR10B(N2) SR10B(N2)	13:18:29 13:19:07 13:18:16	1.0 1.0 3.7	Surface Surface Middle	1 1 2	2	26.84 26.85 26.70	8.04 8.04 8.03	28.59 28.58 29.31	90.10 90.20 88.80	6.2 6.2 6.1	2.0 2.0 2.1	2.5 2.1
HKLR HY/2011/03 HKLR HY/2011/03	2024-11-15 2024-11-15	Mid-Ebb Mid-Ebb	Fine Fine	SR10B(N2) SR10B(N2)	13:18:54 13:18:05	3.7 6.3	Middle Bottom	2	2	26.70 26.68	8.03 8.03	29.28 29.61	88.80 89.00	6.1 6.1	2.2 2.6	2.6 2.5
HKLR HY/2011/03 HKLR HY/2011/03 HKLR HY/2011/03	2024-11-15 2024-11-15 2024-11-15	Mid-Ebb Mid-Ebb Mid-Ebb	Fine Fine Fine	SR10B(N2) CS2(A) CS2(A)	13:18:40 11:13:44 11:14:17	6.3 1.0 1.0	Surface Surface	3 1 1	2 1 2	26.70 26.81 26.83	8.03 8.05 8.05	29.52 27.84 27.84	89.10 93.50 93.40	6.1 6.5 6.5	2.6 2.2 2.1	2.6 2.5 2.7
HKLR HY/2011/03 HKLR HY/2011/03	2024-11-15 2024-11-15 2024-11-15	Mid-Ebb Mid-Ebb	Fine Fine	CS2(A) CS2(A)	11:14:17 11:14:05 11:13:33	3.4	Middle Middle	2 2	1 2	26.71 26.69	8.03 8.04	28.70 28.68	90.80 91.40	6.3	2.6 2.7	2.7
HKLR HY/2011/03 HKLR HY/2011/03	2024-11-15 2024-11-15	Mid-Ebb Mid-Ebb	Fine Fine	CS2(A) CS2(A)	11:13:57 11:13:22	5.7 5.7	Bottom Bottom	3	1 2	26.71 26.68	8.03 8.04	28.87 28.89	90.90 90.80	6.3 6.3	3.0 2.9	2.7 2.9
HKLR HY/2011/03 HKLR HY/2011/03 HKLR HY/2011/03	2024-11-15 2024-11-15 2024-11-15	Mid-Ebb Mid-Ebb Mid-Ebb	Fine Fine Fine	CS(Mf)5 CS(Mf)5 CS(Mf)5	13:00:59 13:01:40 13:01:25	1.0 1.0 6.3	Surface Surface Middle	1 1 2	1 2 1	27.01 27.01 26.57	8.05 8.05 7.99	28.20 28.25 29.93	91.00 91.40 87.30	6.3 6.3	2.0 1.9 2.2	2.2 2.6 2.5
HKLR HY/2011/03 HKLR HY/2011/03	2024-11-15 2024-11-15	Mid-Ebb Mid-Ebb	Fine Fine	CS(Mf)5 CS(Mf)5	13:00:44 13:01:15	6.3 11.5	Middle Bottom	2 3	2	26.57 26.52	8.00 7.99	29.92 29.86	87.30 85.50	6.0 5.9	2.1 2.5	2.5
HKLR HY/2011/03 HKLR HY/2011/03	2024-11-15 2024-11-15	Mid-Ebb Mid-Flood	Fine Fine Fine	CS(Mf)5 IS5	13:00:33 06:47:53 06:47:04	11.5 1.0	Surface Surface	3 1 1	2 1 2	26.47 26.93	7.99 8.04	30.38 28.34	85.10 91.50	5.9 6.3	2.4	2.2 2.5 2.8
HKLR HY/2011/03 HKLR HY/2011/03 HKLR HY/2011/03	2024-11-15 2024-11-15 2024-11-15	Mid-Flood Mid-Flood Mid-Flood	Fine Fine Fine	ISS ISS	06:47:04 06:46:51 06:47:39	1.0 4.3 4.3	Middle Middle	2 2	1 2	26.94 26.62 26.61	8.06 8.01 8.00	28.34 29.75 29.74	92.30 88.00 88.00	6.3 6.0 6.0	2.3 2.7 2.7	2.8 2.8 2.8
HKLR HY/2011/03 HKLR HY/2011/03	2024-11-15 2024-11-15	Mid-Flood Mid-Flood	Fine Fine	ISS ISS	06:47:19 06:46:39	7.5 7.5	Bottom Bottom	3 3	1 2	26.57 26.58	8.00 8.01	30.04 30.07	86.20 86.50	5.9 5.9	2.9 2.9	2.7
HKLR HY/2011/03 HKLR HY/2011/03	2024-11-15 2024-11-15	Mid-Flood Mid-Flood	Fine Fine	IS(Mf)6 IS(Mf)6	06:37:25 06:37:39	1.0 1.0	Surface Surface	1	2	26.96 26.98	8.04 8.04	28.19 28.21	93.60 93.80	6.4 6.4	2.1 2.1	2.5 2.8
HKLR HY/2011/03 HKLR HY/2011/03 HKLR HY/2011/03	2024-11-15 2024-11-15 2024-11-15	Mid-Flood Mid-Flood Mid-Flood	Fine Fine Fine	IS(Mf)6 IS(Mf)6 IS7	06:37:14 06:37:31 06:27:41	2.2 2.2 1.0	Bottom Bottom Surface	3 3 1	1 2 1	26.91 26.93 26.94	8.04 8.04 8.04	28.49 28.44 28.22	93.40 93.50 93.00	6.4 6.4	2.3 2.4 2.1	3.1 2.9 3.4
HKLR HY/2011/03	2024-11-15	Mid-Flood	Fine	IS7	06:27:58	1.0	Surface	1	2	26.98	8.04	28.19	93.40	6.4	2.1	2.8

Project HKLR	Works HY/2011/03	Date (yyyy-mm-dd) 2024-11-15	Tide Mid-Flood	Weather Condition Fine	Station IS7	Time 06:27:48	Depth, m 2.3	Level Bottom	Level_Code 3	Replicate 1	Temperature, °C 26.93	<b>pH</b> 8.04	Salinity, ppt 28.42	<b>DO,</b> % 92.90	DO, mg/L 6.4	Turbidity, NTU 2.5	SS, mg/L 3.0
HKLR HKLR HKLR	HY/2011/03 HY/2011/03 HY/2011/03	2024-11-15 2024-11-15 2024-11-15	Mid-Flood Mid-Flood Mid-Flood	Fine Fine Fine	IS7 IS8(N) IS8(N)	06:27:33 05:54:42 05:53:33	2.3 1.0 1.0	Surface Surface	3 1 1	2 1 2	26.90 26.93 26.94	8.03 8.04 8.04	28.45 28.09 28.08	93.20 92.60 92.20	6.4 6.4 6.3	2.5 2.2 2.3	2.8 2.1 3.2
HKLR HKLR	HY/2011/03 HY/2011/03	2024-11-15 2024-11-15	Mid-Flood Mid-Flood	Fine Fine	IS8(N) IS8(N)	05:53:42 05:53:20	3.0	Bottom Bottom	3 3	1 2	26.86 26.81	8.03 8.03	28.52 28.61	91.80 91.10	6.3	2.5	2.8
HKLR HKLR HKLR	HY/2011/03 HY/2011/03 HY/2011/03	2024-11-15 2024-11-15 2024-11-15	Mid-Flood Mid-Flood Mid-Flood	Fine Fine Fine	IS(Mf)9 IS(Mf)9 IS(Mf)9	06:18:19 06:18:03 06:18:10	1.0 1.0 2.5	Surface Surface Bottom	1 1 3	1 2 1	27.00 26.98 26.95	8.05 8.05 8.04	28.09 28.09 28.41	93.30 92.90 92.50	6.4 6.4 6.3	2.0 2.1 2.5	2.8 3.1 3.1
HKLR	HY/2011/03 HY/2011/03	2024-11-15 2024-11-15 2024-11-15	Mid-Flood Mid-Flood	Fine Fine	IS(Mf)9 IS10(N)	06:17:52 06:06:21	2.5	Bottom Surface	3	2	26.89 26.82	8.05 8.05	28.45 28.27	91.90 90.90	6.3	2.4	3.3 2.9
HKLR HKLR HKLR	HY/2011/03 HY/2011/03 HY/2011/03	2024-11-15 2024-11-15 2024-11-15	Mid-Flood Mid-Flood Mid-Flood	Fine Fine Fine	IS10(N) IS10(N) IS10(N)	06:07:04 06:06:47 06:06:05	1.0 5.3 5.3	Surface Middle Middle	2 2	2 1 2	26.85 26.65 26.65	8.05 8.03 8.03	28.23 29.61 29.60	91.10 88.20 88.30	6.3 6.1 6.1	2.4 2.5 2.5	2.9 3.1 3.3
HKLR HKLR	HY/2011/03 HY/2011/03	2024-11-15 2024-11-15	Mid-Flood Mid-Flood	Fine Fine	IS10(N) IS10(N)	06:06:38 06:05:56	9.6 9.6	Bottom Bottom	3 3	1 2	26.66 26.63	8.03 8.03	29.68 29.72	88.20 88.00	6.1 6.1	3.0 2.9	3.3 3.1
HKLR HKLR HKLR	HY/2011/03 HY/2011/03 HY/2011/03	2024-11-15 2024-11-15 2024-11-15	Mid-Flood Mid-Flood Mid-Flood	Fine Fine Fine	SR3(N) SR3(N) SR3(N)	06:59:52 07:00:09 07:00:00	1.0 1.0 2.3	Surface Surface Bottom	1 1 3	1 2 1	26.98 27.00 26.96	8.05 8.05 8.05	28.31 28.29 28.48	92.10 92.90 91.90	6.3 6.4 6.3	2.4 2.3 2.6	3.2 3.0 3.2
HKLR	HY/2011/03 HY/2011/03	2024-11-15 2024-11-15 2024-11-15	Mid-Flood Mid-Flood	Fine Fine	SR3(N) SR4(N3)	06:59:42 06:04:44	2.3 1.0	Bottom Surface	3	2	26.89 26.95	8.04 8.03	28.54 28.08	91.90 91.10 91.60	6.3	2.6 2.1	3.4 3.3
HKLR HKLR HKLR	HY/2011/03 HY/2011/03	2024-11-15 2024-11-15	Mid-Flood Mid-Flood Mid-Flood	Fine Fine Fine	SR4(N3) SR4(N3) SR4(N3)	06:04:24	1.0 2.9 2.9	Surface Bottom Bottom	3 3	1 2	26.90 26.85 26.82	8.03 8.01	28.07 28.51 28.53	91.80 91.10	6.3	2.0 2.2 2.3	3.2 3.0 3.2
HKLR HKLR	HY/2011/03 HY/2011/03 HY/2011/03	2024-11-15 2024-11-15 2024-11-15	Mid-Flood Mid-Flood	Fine Fine	SR5(N) SR5(N)	06:04:14 06:16:30 06:15:46	1.0	Surface Surface	1 1	1 2	26.79 26.83	8.02 8.05 8.05	28.31 28.39	91.70 89.70 89.90	6.3 6.2 6.3	2.3 2.2	2.6 3.1
HKLR HKLR HKLR	HY/2011/03 HY/2011/03	2024-11-15 2024-11-15 2024-11-15	Mid-Flood Mid-Flood	Fine Fine Fine	SR5(N) SR5(N)	06:16:15 06:15:33 06:15:21	4.7 4.7 8.3	Middle Middle	2 2	2	26.69 26.68 26.65	8.04 8.04 8.03	29.46 29.47 29.68	88.20 88.20 88.60	6.1 6.1	2.6 2.6 2.8	2.8 3.0 3.6
HKLR HKLR	HY/2011/03 HY/2011/03 HY/2011/03	2024-11-15 2024-11-15 2024-11-15	Mid-Flood Mid-Flood Mid-Flood	Fine Fine	SR5(N) SR5(N) SR10A(N)	06:16:04 05:14:55	8.3 1.0	Bottom Bottom Surface	3 3 1	1 2 1	26.67 26.89	8.03 8.05	29.67 28.42	88.70 89.70	6.1	3.0 1.9	2.9 2.9
HKLR	HY/2011/03 HY/2011/03	2024-11-15 2024-11-15	Mid-Flood Mid-Flood	Fine Fine	SR10A(N) SR10A(N)	05:14:10 05:13:53	1.0 6.6	Surface Middle	2	1	26.91 26.64	8.05 8.02	28.44 29.86 29.87	89.90 88.00 87.50	6.2	2.0 2.2 2.2	2.6 2.5 2.9
HKLR HKLR HKLR	HY/2011/03 HY/2011/03 HY/2011/03	2024-11-15 2024-11-15 2024-11-15	Mid-Flood Mid-Flood Mid-Flood	Fine Fine Fine	SR10A(N) SR10A(N) SR10A(N)	05:14:37 05:13:41 05:14:26	6.6 12.2 12.2	Middle Bottom Bottom	3 3	2 1 2	26.64 26.65 26.67	8.02 8.02 8.02	29.87 29.98 29.99	87.60 87.60	6.0 6.0	2.7	2.9 2.4 2.7
HKLR HKLR	HY/2011/03 HY/2011/03	2024-11-15 2024-11-15	Mid-Flood Mid-Flood	Fine Fine	SR10B(N2) SR10B(N2)	05:04:20 05:03:39	1.0	Surface Surface	1	2	26.89 26.90	8.04 8.03	28.37 28.37	93.80 94.20	6.5	2.0	2.8
HKLR HKLR	HY/2011/03 HY/2011/03 HY/2011/03	2024-11-15 2024-11-15 2024-11-15	Mid-Flood Mid-Flood Mid-Flood	Fine Fine Fine	SR10B(N2) SR10B(N2) SR10B(N2)	05:03:23 05:04:06 05:03:10	3.7 3.7 6.4	Middle Middle Bottom	2 2 3	1 2 1	26.72 26.74 26.64	8.02 8.03 8.01	29.47 29.41 29.88	90.80 90.50 89.10	6.3 6.2 6.2	2.3 2.3 2.6	2.6 2.4 2.6
HKLR HKLR	HY/2011/03 HY/2011/03	2024-11-15 2024-11-15	Mid-Flood Mid-Flood	Fine Fine	SR10B(N2) CS2(A)	05:03:52 07:07:17	6.4 1.0	Bottom Surface	3	2	26.73 26.79	8.02 8.05	29.78 28.40	89.00 90.90	6.2 6.3	2.6 2.7	2.7
HKLR HKLR HKLR	HY/2011/03 HY/2011/03 HY/2011/03	2024-11-15 2024-11-15 2024-11-15	Mid-Flood Mid-Flood Mid-Flood	Fine Fine Fine	CS2(A) CS2(A) CS2(A)	07:06:37 07:07:04 07:06:25	1.0 3.3 3.3	Surface Middle Middle	1 2 2	2 1 2	26.79 26.69 26.69	8.06 8.04 8.04	28.28 29.20 29.22	90.90 89.90 89.80	6.3 6.2 6.2	2.6 2.8 2.9	3.0 2.8 2.6
HKLR HKLR	HY/2011/03 HY/2011/03	2024-11-15 2024-11-15	Mid-Flood Mid-Flood	Fine Fine	CS2(A) CS2(A)	07:06:51 07:06:12	5.6 5.6	Bottom Bottom	3	2	26.68 26.64	8.04 8.04	29.46 29.51	89.70 89.50	6.2	3.1 3.0	2.7 2.8
HKLR HKLR HKLR	HY/2011/03 HY/2011/03 HY/2011/03	2024-11-15 2024-11-15 2024-11-15	Mid-Flood Mid-Flood Mid-Flood	Fine Fine Fine	CS(Mf)5 CS(Mf)5 CS(Mf)5	05:12:58 05:13:49 05:13:31	1 1 6.2	Surface Surface Middle	1 1 2	1 2 1	26.89 26.92 26.56	8.06 8.03 8.04	28.12 28.09 29.99	91.30 92.00 88.20	6.3 6.3	1.8 1.7 1.9	3.4 3.5 2.8
HKLR HKLR	HY/2011/03 HY/2011/03	2024-11-15 2024-11-15	Mid-Flood Mid-Flood	Fine Fine	CS(Mf)5 CS(Mf)5	05:12:40 05:12:28	6.2 11.4	Middle Bottom	2 3	2	26.54 26.53	8.04 8.03	29.96 30.36	88.70 85.60	6.1 5.9	2.0	3.0 2.3
HKLR HKLR HKLR	HY/2011/03 HY/2011/03 HY/2011/03	2024-11-15 2024-11-18 2024-11-18	Mid-Flood Mid-Ebb Mid-Ebb	Fine Cloudy Cloudy	CS(Mf)5 IS5 IS5	05:13:18 13:33:37 13:34:14	11.4 1	Surface Surface	3 1 1	2 1 2	26.52 26.63 26.68	8.04 8.08 8.08	30.33 28.69 28.68	94.90 95.30	5.8 6.6 6.6	2.3 2.5 2.6	2.9 6.4 5.7
HKLR HKLR	HY/2011/03 HY/2011/03	2024-11-18 2024-11-18	Mid-Ebb Mid-Ebb	Cloudy	ISS ISS	13:33:59 13:33:24	4.3 4.3	Middle Middle	2 2	1 2	26.46 26.44	8.06 8.05	29.44 29.51	93.60 93.00	6.5 6.5	3.0 3.0	6.6 5.5
HKLR HKLR HKLR	HY/2011/03 HY/2011/03 HY/2011/03	2024-11-18 2024-11-18 2024-11-18	Mid-Ebb Mid-Ebb Mid-Ebb	Cloudy Cloudy Cloudy	IS5 IS5 IS(Mf)6	13:33:15 13:33:50 13:43:45	7.5 7.5 1.0	Bottom Bottom Surface	3 3	2	26.43 26.47 26.67	8.05 8.05 8.08	29.64 29.60 28.73	92.00 92.90 97.10	6.4 6.5 6.8	3.0 3.1 2.5	5.2 5.0 6.6
HKLR HKLR	HY/2011/03 HY/2011/03	2024-11-18 2024-11-18	Mid-Ebb Mid-Ebb	Cloudy	IS(Mf)6 IS(Mf)6	13:43:26 13:43:35	1.0 2.2	Surface Bottom	1 3	2	26.65 26.63	8.09 8.08	28.68 28.86	96.00 95.40	6.7 6.6	2.5 2.9	5.3 5.4
HKLR HKLR HKLR	HY/2011/03 HY/2011/03 HY/2011/03	2024-11-18 2024-11-18 2024-11-18	Mid-Ebb Mid-Ebb Mid-Ebb	Cloudy Cloudy Cloudy	IS(Mf)6 IS7 IS7	13:43:16 13:52:58 13:52:40	2.2 1.0 1.0	Surface Surface	3 1 1	2 1 2	26.57 26.67 26.65	8.09 8.09 8.08	28.86 28.71 28.74	93.90 97.50 96.90	6.6 6.8 6.8	2.9 2.5 2.7	4.6 6.5 6.9
HKLR HKLR	HY/2011/03 HY/2011/03	2024-11-18 2024-11-18	Mid-Ebb Mid-Ebb	Cloudy	IS7	13:52:48 13:52:32	2.3 2.3	Bottom Bottom	3	1 2	26.62 26.60	8.09 8.09	28.85 28.89	96.70 96.40	6.7 6.7	2.8 2.8	5.0 6.5
HKLR HKLR HKLR	HY/2011/03 HY/2011/03 HY/2011/03	2024-11-18 2024-11-18 2024-11-18	Mid-Ebb Mid-Ebb Mid-Ebb	Cloudy Cloudy Cloudy	IS8(N) IS8(N) IS8(N)	14:27:48 14:28:06 14:27:56	1 1 3.0	Surface Surface Bottom	1 1 3	1 2 1	26.63 26.65 26.61	8.07 8.08 8.07	28.68 28.67 28.84	95.00 95.70 94.90	6.6 6.7 6.6	2.7 2.7 3.0	4.7 6.0 4.8
HKLR HKLR	HY/2011/03 HY/2011/03	2024-11-18 2024-11-18	Mid-Ebb Mid-Ebb	Cloudy	IS8(N) IS(Mf)9	14:27:39 14:05:01	3.0 1.0	Bottom Surface	3	1	26.52 26.68	8.06 8.08	28.95 28.73	94.20 97.10	6.6	3.0 2.5	6.3 5.2
HKLR HKLR HKLR	HY/2011/03 HY/2011/03 HY/2011/03	2024-11-18 2024-11-18 2024-11-18	Mid-Ebb Mid-Ebb Mid-Ebb	Cloudy Cloudy Cloudy	IS(Mf)9 IS(Mf)9 IS(Mf)9	14:04:40 14:04:50 14:04:32	1.0 2.6 2.6	Surface Bottom Bottom	3 3	2 1 2	26.67 26.63 26.59	8.08 8.08 8.08	28.72 28.88 28.90	96.50 96.50 96.10	6.7 6.7	2.5 2.8 2.7	5.4 5.8 5.9
HKLR HKLR	HY/2011/03 HY/2011/03	2024-11-18 2024-11-18	Mid-Ebb Mid-Ebb	Cloudy	IS10(N) IS10(N)	14:35:21 14:36:07	1.0 1.0	Surface Surface	1	1 2	26.47 26.50	8.10 8.10	28.34 28.34	89.00 89.40	6.2	2.5 2.4	5.9 7.2
HKLR HKLR HKLR	HY/2011/03 HY/2011/03 HY/2011/03	2024-11-18 2024-11-18 2024-11-18	Mid-Ebb Mid-Ebb Mid-Ebb	Cloudy Cloudy Cloudy	IS10(N) IS10(N) IS10(N)	14:35:52 14:35:08 14:34:57	5.3 5.3 9.5	Middle Middle Bottom	2 2 3	1 2 1	26.25 26.26 26.25	8.07 8.08 8.07	29.28 29.25 29.34	88.10 88.00 88.10	6.1 6.1 6.1	2.7 2.8 2.9	7.8 5.9 5.6
HKLR HKLR	HY/2011/03 HY/2011/03	2024-11-18 2024-11-18	Mid-Ebb Mid-Ebb	Cloudy	IS10(N) SR3(N)	14:35:43 13:21:58	9.5	Bottom Surface	3	1	26.25 26.70	8.07 8.09	29.39 28.65	87.60 97.70	6.1	3.0 2.8	5.2 6.3
HKLR HKLR HKLR	HY/2011/03 HY/2011/03 HY/2011/03	2024-11-18 2024-11-18 2024-11-18	Mid-Ebb Mid-Ebb Mid-Ebb	Cloudy Cloudy Cloudy	SR3(N) SR3(N) SR3(N)	13:21:40 13:21:48 13:21:30	1.0 2.3 2.3	Surface Bottom Bottom	3 3	2 1 2	26.70 26.66 26.64	8.09 8.08 8.09	28.62 28.68 28.72	96.60 96.10 94.90	6.7 6.7 6.6	2.7 2.8 3.0	5.9 6.1 5.8
HKLR HKLR	HY/2011/03 HY/2011/03	2024-11-18 2024-11-18	Mid-Ebb Mid-Ebb	Cloudy	SR4(N3) SR4(N3)	14:17:47 14:17:31	1.0 1.0	Surface Surface	1	2	26.64 26.66	8.08 8.07	28.68 28.68	95.40 94.80	6.7	2.7 2.8	4.5 4.5
HKLR HKLR HKLR	HY/2011/03 HY/2011/03 HY/2011/03	2024-11-18 2024-11-18 2024-11-18	Mid-Ebb Mid-Ebb Mid-Ebb	Cloudy Cloudy Cloudy	SR4(N3) SR4(N3) SR5(N)	14:17:40 14:17:21 14:26:28	2.8 2.8 1.0	Bottom Bottom Surface	3 3 1	1 2 1	26.61 26.56 26.49	8.07 8.06 8.11	28.85 28.89 28.31	94.60 93.70 90.50	6.6 6.5 6.3	2.9 2.9 2.5	4.8 6.1 5.4
HKLR	HY/2011/03 HY/2011/03	2024-11-18 2024-11-18	Mid-Ebb Mid-Ebb	Cloudy	SR5(N) SR5(N)	14:25:48	1.0 4.6	Surface Middle	1 2	1	26.46 26.29	8.11 8.08	28.35 29.09	90.00 88.30	6.3	2.5 2.8	6.5 5.5
HKLR HKLR	HY/2011/03 HY/2011/03 HY/2011/03	2024-11-18 2024-11-18 2024-11-18	Mid-Ebb Mid-Ebb Mid-Ebb	Cloudy Cloudy Cloudy	SR5(N) SR5(N) SR5(N)	14:25:35 14:26:03 14:25:24	4.6 8.1 8.1	Middle Bottom Bottom	2 3 3	2 1 2	26.28 26.25 26.23	8.08 8.08 8.08	29.09 29.40 29.39	88.10 88.40 88.20	6.2 6.2	2.8 3.2 3.2	6.6 6.3 5.6
HKLR HKLR	HY/2011/03 HY/2011/03	2024-11-18 2024-11-18	Mid-Ebb Mid-Ebb	Cloudy	SR10A(N) SR10A(N)	15:24:00 15:23:11	1.0 1.0	Surface Surface Middle	1 1 2	1 2 1	26.41 26.44	8.12 8.12	29.04 28.99	90.40 90.40	6.3 6.3	2.1 2.1	5.3 4.8 5.7
HKLR HKLR HKLR	HY/2011/03 HY/2011/03 HY/2011/03	2024-11-18 2024-11-18 2024-11-18	Mid-Ebb Mid-Ebb Mid-Ebb	Cloudy Cloudy Cloudy	SR10A(N) SR10A(N) SR10A(N)	15:23:39 15:22:54 15:22:42	6.8 6.8 12.5	Middle Middle Bottom	2 2 3	1 2 1	26.20 26.19 26.20	8.09 8.09 8.10	29.91 29.94 30.01	87.90 88.50 88.70	6.1 6.2 6.2	2.4 2.4 2.7	5.7 5.7
HKLR	HY/2011/03 HY/2011/03	2024-11-18 2024-11-18	Mid-Ebb Mid-Ebb	Cloudy Cloudy	SR10A(N) SR10B(N2)	15:23:27 15:32:41 15:33:19	12.5	Bottom Surface	3 1	1	26.23 26.43	8.09 8.11	29.95 29.08	88.30 89.40	6.1 6.2	2.7 2.0	5.9 2.4
HKLR HKLR HKLR	HY/2011/03 HY/2011/03 HY/2011/03	2024-11-18 2024-11-18 2024-11-18	Mid-Ebb Mid-Ebb Mid-Ebb	Cloudy Cloudy Cloudy	SR10B(N2) SR10B(N2) SR10B(N2)	15:33:19 15:33:05 15:32:29	1.0 3.9 3.9	Surface Middle Middle	1 2 2	2 1 2	26.44 26.29 26.29	8.11 8.09 8.09	29.08 29.56 29.58	89.60 88.30 88.40	6.2 6.1 6.1	2.0 2.2 2.2	4.8 6.1 5.4
HKLR HKLR	HY/2011/03 HY/2011/03	2024-11-18 2024-11-18	Mid-Ebb Mid-Ebb	Cloudy	SR10B(N2) SR10B(N2)	15:32:17 15:32:52	6.7 6.7	Bottom Bottom	3	1 2	26.25 26.29	8.09 8.09	29.82 29.74	88.10 88.10	6.1 6.1	2.5 2.5	5.3 3.6
HKLR HKLR HKLR	HY/2011/03 HY/2011/03 HY/2011/03	2024-11-18 2024-11-18 2024-11-18	Mid-Ebb Mid-Ebb Mid-Ebb	Cloudy Cloudy Cloudy	CS2(A) CS2(A) CS2(A)	13:33:59 13:34:32 13:34:20	1.0 1.0 3.3	Surface Surface Middle	1 1 2	1 2 1	26.36 26.38 26.25	8.11 8.12 8.09	28.41 28.40 29.06	93.70 93.50 91.10	6.6 6.6 6.4	2.3 2.2 2.7	5.2 5.5 6.4
HKLR HKLR	HY/2011/03 HY/2011/03	2024-11-18 2024-11-18	Mid-Ebb Mid-Ebb	Cloudy	CS2(A) CS2(A)	13:33:48 13:33:36	3.3 5.6	Middle Bottom	2 3	2	26.22 26.20	8.10 8.09	29.04 29.28	91.30 90.80	6.4 6.4	2.8 3.0	5.2 5.3
HKLR HKLR	HY/2011/03 HY/2011/03 HY/2011/03	2024-11-18 2024-11-18 2024-11-18	Mid-Ebb Mid-Ebb Mid-Ebb	Cloudy Cloudy Cloudy	CS2(A) CS(Mf)5 CS(Mf)5	13:34:11 15:11:54 15:12:35	5.6 1.0 1.0	Surface Surface	3 1 1	2 1 2	26.22 26.60 26.59	8.09 8.07 8.08	29.26 28.73 28.75	91.20 90.20 90.60	6.4 6.3 6.3	3.0 2.2 2.1	5.0 5.5 4.4
HKLR HKLR	HY/2011/03 HY/2011/03	2024-11-18 2024-11-18	Mid-Ebb Mid-Ebb	Cloudy	CS(Mf)5 CS(Mf)5	15:12:20 15:11:39	6.3 6.3	Middle Middle	2	1 2	26.06 26.06	8.01 8.02	29.97 29.97	87.10 87.00	6.1 6.1	2.4 2.4	6.1 4.8
HKLR HKLR HKLR	HY/2011/03 HY/2011/03 HY/2011/03	2024-11-18 2024-11-18 2024-11-18	Mid-Ebb Mid-Ebb Mid-Flood	Cloudy Cloudy Cloudy	CS(Mf)5 CS(Mf)5 IS5	15:12:10 15:11:29 10:00:54	11.5 11.5 1.0	Bottom Bottom Surface	3 3 1	1 2 1	26.04 26.00 26.47	8.01 8.01 8.07	29.46 30.18 28.80	85.80 85.50 90.80	6.0 6.0 6.3	2.7 2.6 2.7	6.7 5.2 5.7
HKLR HKLR	HY/2011/03 HY/2011/03	2024-11-18 2024-11-18	Mid-Flood Mid-Flood	Cloudy	ISS ISS	10:00:06 09:59:52	1.0 4.2	Surface Middle	1 2	2	26.49 26.16	8.09 8.03	28.80 29.71	91.70 88.10	6.4 6.1	2.6 2.9	4.0
HKLR HKLR HKLR	HY/2011/03 HY/2011/03 HY/2011/03	2024-11-18 2024-11-18 2024-11-18	Mid-Flood Mid-Flood Mid-Flood	Cloudy Cloudy Cloudy	ISS ISS	10:00:41 10:00:20 09:59:41	7.4 7.4	Middle Bottom Bottom	3 3	2 1 2	26.15 26.09 26.15	8.03 8.02 8.03	29.70 29.91 29.92	88.20 86.70 86.80	6.1 6.0 6.0	3.0 3.1 3.2	6.1 6.6 5.6
HKLR HKLR	HY/2011/03 HY/2011/03	2024-11-18 2024-11-18	Mid-Flood Mid-Flood	Cloudy	IS(Mf)6 IS(Mf)6	09:50:21 09:50:37	1.0 1.0	Surface Surface	1 1	1 2	26.53 26.55	8.08 8.08	28.74 28.74	94.20 94.50	6.5 6.5	2.5 2.5	5.3 5.2
HKLR HKLR HKLR	HY/2011/03 HY/2011/03 HY/2011/03	2024-11-18 2024-11-18 2024-11-18	Mid-Flood Mid-Flood Mid-Flood	Cloudy Cloudy Cloudy	IS(Mf)6 IS(Mf)6 IS7	09:50:04 09:50:27 09:39:42	2.2 2.2 1.0	Bottom Bottom Surface	3 3 1	1 2 1	26.48 26.50 26.51	8.08 8.08 8.08	28.95 28.91 28.76	93.80 94.10 93.60	6.5 6.5	2.7 2.8 2.5	4.8 5.7 4.7
HKLR HKLR	HY/2011/03 HY/2011/03	2024-11-18 2024-11-18	Mid-Flood Mid-Flood	Cloudy	IS7	09:39:59 09:39:50	1.0 2.2	Surface Bottom	1 3	2	26.56 26.50	8.08 8.08	28.71 28.88	94.10 93.60	6.5 6.5	2.5 3.0	5.8 3.8
HKLR	HY/2011/03	2024-11-18	Mid-Flood	Cloudy	IS7	09:39:34	2.2	Bottom	3	2	26.47	8.07	28.92	93.50	6.5	2.9	4.5

The column   Column	Project	Works	Date (yyyy-mm-dd)	Tide	Weather Condition	Station	Time	Depth, m	Level	Level_Code	Replicate	Temperature, °C	pH	Salinity, ppt	DO, %	DO, mg/L	Turbidity, NTU	SS, mg/L
The column   Column	HKLR	HY/2011/03	2024-11-18 2024-11-18	Mid-Flood	Cloudy	IS8(N)	09:08:51	1.0	Surface				8.08	28.64 28.65	93.30	6.5	2.5	6.2
Text	HKLR	HY/2011/03	2024-11-18	Mid-Flood	Cloudy	IS8(N)	09:07:48	3.0	Bottom	3	2	26.40	8.07	29.04	91.40	6.4	2.9	6.0
March   Marc	HKLR	HY/2011/03	2024-11-18	Mid-Flood	Cloudy	IS(Mf)9	09:31:14	1.0	Surface	1	2	26.58	8.08	28.66	93.90	6.5	2.3	5.0
The column   Column		HY/2011/03	2024-11-18	Mid-Flood	Cloudy	IS(Mf)9	09:30:48	2.5	Bottom			26.47	8.08		92.10	6.4		5.3
March   Marc	HKLR	HY/2011/03	2024-11-18	Mid-Flood	Fine	IS10(N)	09:09:27	5.3	Middle	2	1	26.23	8.08	29.62	88.50	6.2	2.6	4.7
Section   Sect	HKLR	HY/2011/03	2024-11-18	Mid-Flood	Fine	IS10(N)	09:09:17	9.5	Bottom	3	1	26.25	8.08	29.70	88.30	6.2	3.0	5.5
Columb	HKLR	HY/2011/03	2024-11-18	Mid-Flood	Cloudy	SR3(N)	10:13:08	1.0	Surface			26.53	8.08	28.79	92.00	6.4	2.8	4.3
Columb	HKLR	HY/2011/03	2024-11-18	Mid-Flood	Cloudy	SR3(N)	10:12:58	2.3	Bottom	3	2	26.44	8.07	28.97	90.60	6.3	3.1	4.9
Section   Sect	HKLR	HY/2011/03	2024-11-18	Mid-Flood	Cloudy	SR4(N3)	09:16:46	1.0	Surface	1	2	26.48	8.07	28.64	92.50	6.4	2.3	5.6
Section   Sect	HKLR	HY/2011/03	2024-11-18	Mid-Flood	Cloudy	SR4(N3)	09:16:36	2.8	Bottom	3	2	26.40	8.06	29.01	92.30	6.4	2.6	6.3
Mail	HKLR	HY/2011/03	2024-11-18	Mid-Flood	Fine	SR5(N)	09:18:22	1.0	Surface		2	26.40	8.11	28.79	89.30	6.3	2.4	5.4
March   Marc	HKLR	HY/2011/03	2024-11-18	Mid-Flood	Fine	SR5(N)	09:17:57	8.1	Bottom	3	1	26.22	8.08	29.73	88.10	6.1	2.9	7.9
Mail	HKLR	HY/2011/03	2024-11-18	Mid-Flood	Fine	SR10A(N)	08:21:30	1.0	Surface	1	1	26.47	8.10	28.89	88.80	6.2	1.9	6.0
March   Marc	HKLR	HY/2011/03	2024-11-18	Mid-Flood	Fine	SR10A(N)	08:20:29	6.5	Middle	2	1	26.25	8.07	29.86	87.60	6.1	2.2	6.3
March   Marc	HKLR	HY/2011/03	2024-11-18	Mid-Flood	Fine	SR10A(N)	08:21:03	12.0	Bottom	3	2	26.29	8.07	29.97	87.10	6.1 6.1	2.6	4.9
March   Marc	HKLR	HY/2011/03	2024-11-18	Mid-Flood	Fine	SR10B(N2)	08:11:22	1.0	Surface	1	2	26.49	8.09	28.86	93.10	6.5	2.0	5.4
March   Marc	HKLR	HY/2011/03	2024-11-18	Mid-Flood	Fine	SR10B(N2)	08:11:48	3.6	Middle	2	2	26.33	8.08	29.51	89.40	6.2	2.3	5.9
March   Marc	HKLR HKLR	HY/2011/03 HY/2011/03	2024-11-18 2024-11-18	Mid-Flood Mid-Flood	Fine Fine	SR10B(N2) CS2(A)	08:10:52 10:12:36	6.2 1.0	Bottom Surface	3	2	26.25 26.33	8.06 8.11	29.89 28.79	88.70 90.70	6.2 6.4	2.5 2.7	7.6 6.9
March   Marc	HKLR	HY/2011/03	2024-11-18	Mid-Flood	Fine	CS2(A)	10:12:23	3.3	Middle	2	1	26.24	8.10	29.32	89.80	6.3	2.8	6.4
Month   Mont	HKLR	HY/2011/03	2024-11-18	Mid-Flood	Fine	CS2(A)	10:12:12	5.5	Bottom	3	1	26.22	8.10	29.56	89.50	6.3	3.2	7.2
March   Marc	HKLR HKLR	HY/2011/03 HY/2011/03	2024-11-18 2024-11-18	Mid-Flood Mid-Flood	Cloudy	CS(Mf)5 CS(Mf)5	08:14:52 08:15:41	1	Surface Surface	1	1 2	26.47 26.49	8.07 8.06	28.73 28.68	91.20 91.80	6.3 6.3	2.2	6.5 7.0
Miles   Mile	HKLR	HY/2011/03	2024-11-18	Mid-Flood	Cloudy	CS(Mf)5	08:14:36	6.2	Middle	2	2	26.14	8.05	29.89	89.10	6.2	2.4	6.0
Miles   Mile	HKLR	HY/2011/03	2024-11-18	Mid-Flood	Cloudy	CS(Mf)5	08:15:11	11.3	Bottom	3	2	26.11	8.05	30.09	86.90	6.0	2.6	5.9
MARIE   MYSTELLED   2024-1-30   Mod-16   Normy   63   62-26   7.4   Selection   3   1   2.066   3.01   2.52   8.02   6.1   3.2   4.5   4.6   4.0   4	HKLR	HY/2011/03	2024-11-20	Mid-Ebb	Rainy	IS5	04:24:49	1	Surface	1	2	26.42	8.08	27.83	94.00	6.6	2.7	4.1
MAIN   MYSSILD   MASS   MASS   MASS   MAIN   MAIN	HKLR	HY/2011/03	2024-11-20	Mid-Ebb	Rainy	IS5	04:25:04	7.4	Bottom	3	1	26.06	8.01	29.52	86.20	6.1	3.2	4.7
MIGR   MYSSILD   MAG   MAG   MAG   May   MAG	HKLR	HY/2011/03	2024-11-20	Mid-Ebb	Rainy	IS(Mf)6	04:14:59	1.0	Surface	1	1	26.46	8.07	27.80	96.10	6.7	2.6	2.9
MIGR   MY/0511/03   2020-11-30   Mode See   Rany   67   0694-31   1.0   Serice   3   2   2.6.4   8.67   27.781   69.50   6.7   2.6   6.0   1.7   6.0   6.1   1.0   6.0   1.7   6.0   6.0   6.0   1.7   6.0	HKLR	HY/2011/03	2024-11-20	Mid-Ebb	Rainy	IS(Mf)6	04:14:26	2.2	Bottom	3	1	26.40	8.06	27.96	95.40	6.7	2.8	3.4
MAIL   MY0201203   2028-11-20   Mel-606   Ramy   67   66-02-3   1.3   1.5	HKLR	HY/2011/03	2024-11-20	Mid-Ebb	Rainy	IS7	04:04:32	1.0	Surface			26.43	8.07	27.81	95.20	6.7	2.6	4.0
MAIL   MYGOLLON   2024-11-30   Mel6-20   Rawy   SSIN)   0.33-206   1   Series   1   2   26-42   6.06   27-74   5.00   6.4   2.3   4.3   1.4	HKLR	HY/2011/03	2024-11-20	Mid-Ebb	Rainy	IS7	04:04:24	2.3	Bottom	3	2	26.39	8.06	27.94	95.10	6.6	2.9	3.8
MAIL   MY/0011/03   2004-11-30   Mod-100   Enloy   (SMMP)   0154-62   1.0   Surface   1   1   26.07   20.77   95.10   6.6   2.5   1.3	HKLR	HY/2011/03	2024-11-20	Mid-Ebb	Rainy	IS8(N)	03:32:06	1	Surface			26.42	8.06	27.74 28.02	95.80 94.50	6.7 6.6	2.6 2.8	3.6 4.3
MARIA   11/7/2013/03   2004-11-20   Mod-Edb   Rany   (5(MP)   0.54-50   2.5   Bottom   3   1   2.6-44   8.6.6   27.92   94.70   6.6   2.9   1.3	HKLR	HY/2011/03	2024-11-20	Mid-Ebb	Rainy	IS(Mf)9	03:54:42	1.0	Surface		_	26.47	8.07	27.75	95.10	6.6	2.5	3.7
MRKB   HY/2011/03   2024-11-20   Mod-bib   Ramy   S150(N)   0.144-01   1.0   Surface   1   1   26.47   8.09   28.15   8.80   6.2   2.3   3.47	HKLR	HY/2011/03	2024-11-20	Mid-Ebb	Rainy	IS(Mf)9	03:54:50	2.5	Bottom			26.44	8.06	27.92	94.70	6.6	2.9	3.3
MRIGR   MY/2011/03   2024-11-20   Mel-6120   Rainy   615(0)N   0.34435   5.4   Mel-6120   7.7   8   8   8   8   7   8   8   8   8	HKLR	HY/2011/03	2024-11-20	Mid-Ebb	Rainy	IS10(N)	03:44:08	1.0	Surface	1	1	26.47	8.09	28.15	88.40	6.2	2.1	4.9
HRIR   HY/7011/03   2024-11-20   Mole Bo   Rainy   S150N0   0343-03   9.7   Bettom   3   2   2,600   8.06   29.47   85.10   5.9   3.6   3.4	HKLR	HY/2011/03	2024-11-20	Mid-Ebb	Rainy	IS10(N)	03:43:53	5.4	Middle	2	2	26.23	8.06	29.23	85.70	6.0	3.1	3.9
MKIR   MY/0211/03   2024-13-0   Mid-Ebb   Rainy   SR(N)   04/36-05   2.3   Bottom   3   1   26.42   8.07   28.79   93.40   6.5   3.1   2.0   MKIR   MY/0211/03   2024-13-0   Mid-Ebb   Rainy   SR(N)   04/36-05   2.3   Bottom   3   2   26.37   8.06   28.82   92.50   6.5   3.1   3.0   MKIR   MY/0211/03   2024-13-0   Mid-Ebb   Rainy   SR(N)   04/36-05   2.3   Bottom   3   2   26.37   8.06   28.82   92.50   6.5   3.1   3.0   MKIR   MY/0211/03   2024-13-0   Mid-Ebb   Rainy   SR(N)   03/42-13   1.0   Surface   1   1   26.46   8.06   27.77   94.40   6.6   2.4   4.1   MKIR   MY/0211/03   2024-13-0   Mid-Ebb   Rainy   SR(N)   03/42-13   1.0   Surface   1   2   26.41   8.06   27.74   94.40   6.6   2.4   4.1   MKIR   MY/0211/03   2024-13-0   Mid-Ebb   Rainy   SR(N)   03/42-13   1.0   Surface   1   2   26.41   8.06   27.74   94.40   6.6   2.4   2.7   MKIR   MY/0211/03   2024-13-0   Mid-Ebb   Rainy   SR(N)   03/42-13   2.8   Bottom   3   1   26.35   8.04   28.00   94.00   6.6   2.4   2.7   MKIR   MY/0211/03   2024-13-0   Mid-Ebb   Rainy   SR(N)   03/41-14   2.8   Bottom   3   2   2.8   3.3   8.05   28.04   94.30   6.6   2.5   3.5   MKIR   MY/0211/03   2024-13-0   Mid-Ebb   Rainy   SR(N)   03/41-14   2.8   Bottom   3   2   2.8   2.3   2	HKLR	HY/2011/03	2024-11-20	Mid-Ebb	Rainy	IS10(N)	03:43:43	9.7	Bottom	3	2	26.20	8.06	29.47	85.10	5.9	3.6	3.4
HMLR   HY/2011/03   2024-11-20   Mid-5tb   Rainy   SRA[N3]   0334-13   1.0   Surface   1   1   26.66   8.06   27.75   94.40   6.6   2.4   4.1	HKLR	HY/2011/03	2024-11-20	Mid-Ebb	Rainy Rainy	SR3(N)	04:36:34	1.0	Surface	1	2	26.46	8.07	28.66 28.79	94.50 93.40	6.6	2.7	3.4 2.0
HIGH   HY/D11/03   2024-11-20   Mid-Ebb   Rainy   SAR(NS)   03:42:03   2.8   Bottom   3   1   75:56   8.04   23:00   94:00   6.6   2.6   3.9   3.9	HKLR	HY/2011/03	2024-11-20	Mid-Ebb	Rainy	SR4(N3)	03:42:13	1.0	Surface			26.46	8.06	27.75	94.40	6.6	2.4	4.1
HIGH   HY/2011/03   2024-11-20   Mid-E-bb   Rainry   SBS[N]   05:52-59   1.0   Surface   1   1   26:67   8.09   28:23   87:10   6.1   2.2   3.2	HKLR	HY/2011/03	2024-11-20	Mid-Ebb	Rainy	SR4(N3)	03:42:03	2.8	Bottom	3	1 2	26.36	8.04	28.00	94.00	6.6	2.6	3.5
HKLR   HY/2011/03   2024-11-20   Mid-Ebb   Rainy   SFS(N)   03:52-37   4.6   Middle   2   2   26:56   8.06   29:13   8.540   6.0   3.1   2.4		HY/2011/03 HY/2011/03	2024-11-20 2024-11-20	Mid-Ebb	Rainy	SR5(N)	03:52:59	1.0	Surface	1	1	26.47	8.09		87.10	6.1	2.2 2.3	3.2
HKLR   HY/2011/03   2024-11-20   Mid=Ebb   Rainy   SS(N)  05:5319   8.1   Bottom   3   2   26:20   8.05   29:50   85:10   5.9   3.8   2.4	HKLR	HY/2011/03	2024-11-20	Mid-Ebb	Rainy	SR5(N)	03:52:47	4.6	Middle	2	2	26.26	8.06	29.13	85.40	6.0	3.1	2.4
HKIR   HY/2011/03   2024-11-20   Mid-Ebb   Rainy   SB10MN   02:540-6   1.0   Surface   1   2   2:554   8.08   8:832   87.10   6.1   2.2   3.2     HKIR   HY/2011/03   2024-11-20   Mid-Ebb   Rainy   SB10MN   02:543-6   6.0   Middle   2   2   2:520   8.05   29:58   84.50   5.9   2.1   2.3     HKIR   HY/2011/03   2024-11-20   Mid-Ebb   Rainy   SB10MN   02:543-2   6.6   Middle   2   2   2:520   8.05   29:58   84.50   5.9   2.0   3.4     HKIR   HY/2011/03   2024-11-20   Mid-Ebb   Rainy   SB10MN   02:543-2   1.2   Bottom   3   1   2:522   8.05   29:78   84.50   5.9   3.1   2.7     HKIR   HY/2011/03   2024-11-20   Mid-Ebb   Rainy   SB10MN   02:542-2   1.2   Bottom   3   2   2:528   8.05   29:78   84.50   5.9   3.1   3.1     HKIR   HY/2011/03   2024-11-20   Mid-Ebb   Rainy   SB10MN   02:542-2   1.2   Bottom   3   2   2:528   8.05   29:78   84.50   5.9   3.1   3.1     HKIR   HY/2011/03   2024-11-20   Mid-Ebb   Rainy   SB10MN   02:542-2   1.0   Surface   1   1   2:555   8.08   2:533   90:40   6.3   1.8   3.4     HKIR   HY/2011/03   2024-11-20   Mid-Ebb   Rainy   SB10MN   02:542-2   1.0   Surface   1   2   2:550   8.07   2:836   90:50   6.3   1.8   3.4     HKIR   HY/2011/03   2024-11-20   Mid-Ebb   Rainy   SB10MN   02:442-6   3.7   Middle   2   1   2:532   8.06   29:13   87:20   6.1   2.2   2.2     HKIR   HY/2011/03   2024-11-20   Mid-Ebb   Rainy   SR10MN   02:442-6   3.7   Middle   2   2   2:533   8.06   29:13   87:20   6.1   2.2	HKLR	HY/2011/03	2024-11-20	Mid-Ebb	Rainy	SR5(N)	03:53:17	8.1	Bottom	3	2	26.20	8.05	29.50	85.10	5.9	3.8	2.4
HKUR HY/2011/03 2024-11-20 Mid-Ebb Rainy SNDA/N) 0.253.88 12.2 Bottom 3 1 26.22 8.05 29.78 84.50 5.9 31. 2.7 Mid-HV/2011/03 2024-11-20 Mid-Ebb Rainy SNDA/N 0.254.21 12.2 Bottom 3 2 26.28 8.05 29.82 84.70 5.9 31. 31. 31. 31. 31. 31. 31. 31. 31. 31.	HKLR	HY/2011/03 HY/2011/03	2024-11-20 2024-11-20	Mid-Ebb Mid-Ebb	Rainy Rainy	SR10A(N) SR10A(N)	02:54:06 02:53:50	1.0 6.6	Surface Middle	1 2	2	26.54 26.21	8.08 8.05	29.58	87.10 85.20	6.1 5.9	2.2 2.1	3.2 2.3
HKUR   HY/2011/03   2024-11-20   Molé-Ebb   Rainy   SRI00RN2   02-46-12   1.0   Surface   1   1   25-55   8.08   28-33   90.40   6.3   1.8   3.4	HKLR	HY/2011/03	2024-11-20	Mid-Ebb	Rainy	SR10A(N)	02:53:38	12.2	Bottom	3	1	26.22	8.05	29.78	84.50	5.9	3.1	2.7
HKLR   HY/2011/03   2024-11-20   Mid-Ebb   Rainy   SR10(N)2   02:46:26   3.7   Middle   2   1   26:32   8.06   29:13   87.80   6.1   2.3   2.4	HKLR	HY/2011/03	2024-11-20	Mid-Ebb	Rainy	SR10B(N2)	02:45:22	1.0	Surface	1	1	26.55	8.08	28.33	90.40	6.3	1.8	3.4
HKLR   HY/D11/03   2024-11-20   MIGE-Bb   Rainy   S810(RN2)   02:441-8   6.3   Bottom   3   2   25:23   8.05   29:57   88:20   6.0   2.7   4.4	HKLR HKLR	HY/2011/03 HY/2011/03	2024-11-20 2024-11-20	Mid-Ebb Mid-Ebb	Rainy Rainy	SR10B(N2) SR10B(N2)	02:44:26 02:45:07	3.7 3.7	Middle Middle	2 2	1 2	26.32 26.33	8.06 8.06	29.13 29.03	87.80 86.60	6.1 6.0	2.3 2.3	2.4 3.2
HKIR   HY/2011/03   2024-11-20   Mid-E-bb   Rainy   CS2 A    04:45:66   1.0   Surface   1   2   25:61   8.09   28:23   88:50   6.2   2.4   3.3   1.0	HKLR	HY/2011/03	2024-11-20	Mid-Ebb	Rainy	SR10B(N2)	02:44:14	6.3	Bottom	3	2	26.23	8.05	29.57	86.20	6.0	2.7	4.4
HKLR   HY/2011/03   2024-11-20   Mid-Ebb   Rainy   CS2[A]   0445:53   3.3   Middle   2   2   26:26   8.08   28:81   87:30   6.1   3.0   3.3   3.3   Middle   2   2   26:26   8.08   28:81   87:30   6.1   3.0   3.3   3.3   Middle   2   2   26:26   8.08   28:81   87:30   6.1   3.0   3.3   3.3   Middle   2   2   26:26   8.06   29:37   86:50   6.0   3.6   3.2   2.0   4.0	HKLR	HY/2011/03	2024-11-20	Mid-Ebb	Rainy	CS2(A)	04:45:46	1.0	Surface	1	2	26.41	8.09	28.23	88.50	6.2	2.4	3.3
HKLR   HY/2011/03   2024-11-20   Molé-Ebb   Rainy   CSMM75   02:515-6   1.0   Surface   1   26:42   8.05   27:84   93:70   6.6   2.4   3.1   1.7   1.0   1	HKLR	HY/2011/03	2024-11-20	Mid-Ebb	Rainy Rainy	CS2(A)	04:45:59	5.6	Bottom	3	1	26.24	8.07	29.31	86.50	6.0	3.6	3.2
HKLR HY/2011/03 2024-11-20 Mid-Ebb Rainy CS/Mfj5 02:52:24 6.2 Middle 2 1 26:12 8.03 29:54 88:40 6.2 2.6 2.8 HKLR HY/2011/03 2024-11-20 Mid-Ebb Rainy CS/Mf5 02:51:39 6.2 Middle 2 2 2 26:13 8.02 29:54 88:80 6.2 2.7 3.6	HKLR	HY/2011/03	2024-11-20	Mid-Ebb	Rainy	CS(Mf)5	02:51:54	1.0	Surface	1	1	26.42	8.05	27.84	93.70	6.6	2.4	3.1
	HKLR	HY/2011/03 HY/2011/03	2024-11-20	Mid-Ebb Mid-Ebb	Rainy Rainy	CS(Mf)5 CS(Mf)5	02:52:24	6.2	Middle	2 2	1	26.12 26.13	8.03 8.02	29.54 29.54	88.40 88.80	6.2 6.2	2.6 2.7	2.8 3.6
HKLR HY/2011/03 2024-11-20 Mid-Ebb Rainy CS(Mf)5 02:52:12 11.4 Bottom 3 2 26:11 8.02 29:67 86:90 6:1 2.9 3.0	HKLR HKLR	HY/2011/03 HY/2011/03	2024-11-20 2024-11-20	Mid-Ebb Mid-Ebb	Rainy Rainy	CS(Mf)5 CS(Mf)5	02:51:28 02:52:12	11.4 11.4	Bottom Bottom			26.12 26.11	8.02 8.02	29.68 29.67	87.00 86.90	6.1 6.1	2.9 2.9	2.7 3.0
HKLR HY/2011/03 2024-11-20 Mid-Flood Rainy IS5 14:595-9 1.0 Surface 1 1 25:53 8.06 27.78 96:10 6.8 2.7 3.6 HKLR HY/2011/03 2024-11-20 Mid-Flood Rainy IS5 15:0037 1.0 Surface 1 2 26:57 8.06 27.77 96:40 6.8 2.8 3.2 HKLR HY/2011/03 2024-11-20 Mid-Flood Rainy IS5 15:00:22 4.2 Middle 2 1 26:36 8.04 29:19 92.00 6.5 3.1 3.4 Signature 1 2 2 2 2 2 2 2 2 2 2 2 2 2 2 2 2 2 2	HKLR	HY/2011/03	2024-11-20	Mid-Flood	Rainy	IS5	15:00:37	1.0	Surface	1	2	26.57	8.06	27.77	96.40	6.8	2.8	3.2
Mich   H1/2011/03   2024-11-20   Mid-Flood   Rainy   ISS   15/00/22   4.2   Middle   2   2   26.35   8.03   29.23   91.00   6.5   3.1   3.5   1.5	HKLR	HY/2011/03	2024-11-20	Mid-Flood	Rainy	IS5	14:59:46	4.2	Middle	2	2	26.35	8.03	29.23	91.70	6.5	3.1	3.5
$ \begin{array}{cccccccccccccccccccccccccccccccccccc$	HKLR	HY/2011/03 HY/2011/03	2024-11-20	Mid-Flood	Rainy Rainy	IS(Mf)6	15:09:01	1.0	Surface	1	1	26.57	8.06	27.79	99.20	7.0	2.7	3.3
HKLR HY/2011/03 2024-11-20 Mid-Flood Rainy IS(Mf)6 15:08:42 1.0 Surface 1 2 25:55 8.07 27:76 98:10 7.0 2.7 4.2 HKLR HY/2011/03 2024-11-20 Mid-Flood Rainy IS(Mf)6 15:08:51 2.1 Bottom 3 1 26:53 8.06 27:89 97:40 6.9 3.1 3.2 HKLR HY/2011/03 2024-11-20 Mid-Flood Rainy IS(Mf)6 15:08:52 2.1 Bottom 3 2 25:49 8.07 27:89 96:00 6.8 3.2 3.2	HKLR	HY/2011/03	2024-11-20	Mid-Flood	Rainy	IS(Mf)6	15:08:51	2.1	Bottom	3	1	26.53	8.06	27.89	97.40	6.9	3.1	3.2
HKLR HY/2011/03 2024-11-20 Mid-Flood Rainy ISMH 157 1520-56 1.0 Surface 1 2 26.59 8.07 27.79 98.00 6.8 3.2 3.2 HKLR HY/2011/03 2024-11-20 Mid-Flood Rainy IS7 1520-56 1.0 Surface 1 1 26.57 8.07 27.79 98.00 7.0 2.6 3.3 HKLR HY/2011/03 2024-11-20 Mid-Flood Rainy IS7 1520-56 1.0 Surface 1 2 26.56 8.07 27.79 98.00 7.0 2.7 3.0	HKLR	HY/2011/03	2024-11-20	Mid-Flood	Rainy	IS7	15:21:13	1.0	Surface	1	1	26.57	8.07	27.79	98.90	7.0	2.6	3.3
HKLR HY/2011/03 2024-11-20 Mid-Flood Rainy IS7 15:21:03 2.2 Bottom 3 1 26:53 8.07 27.89 98:10 7.0 2.9 3.2 HKLR HY/2011/03 2024-11-20 Mid-Flood Rainy IS7 15:20:47 2.2 Bottom 3 2 26:51 8.07 27.92 97.80 6.9 2.9 3.8	HKLR HKLR	HY/2011/03 HY/2011/03	2024-11-20 2024-11-20	Mid-Flood Mid-Flood	Rainy Rainy	IS7 IS7	15:21:03 15:20:47	2.2 2.2	Bottom Bottom	3	1 2	26.53 26.51	8.07 8.07	27.89 27.92	98.10 97.80	7.0 6.9	2.9 2.9	3.2 3.8
HKLR HY/2011/03 2024-11-20 Mid-Flood Rainy BS(N) 1553:11 1.0 Surface 1 1 26:55 8.05 27.78 96:30 6.8 2.8 3.1 HKLR HY/2011/03 2024-11-20 Mid-Flood Rainy BS(N) 1553:29 1.0 Surface 1 2 26:57 8.06 27.76 96:90 6.9 2.8 3.8					Rainy Rainy													

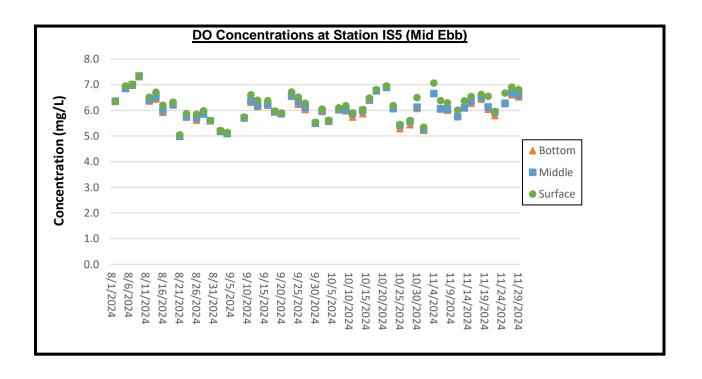
Project Works	Date (yyyy-mm-dd)	Tide	Weather Condition	Station	Time	Depth, m	Level	Level_Code	Replicate	Temperature, °C	pН	Salinity, ppt	DO, %	DO, mg/L	Turbidity, NTU	SS, mg/L
HKLR HY/2011/03 HKLR HY/2011/03 HKLR HY/2011/03	2024-11-20 2024-11-20	Mid-Flood Mid-Flood	Rainy Rainy	IS8(N)	15:53:19 15:53:01	2.8	Bottom	3	2	26.53 26.46	8.04 8.04	27.90 27.98	96.20 95.50	6.8	3.1 3.1	3.5 3.2
HKLR HY/2011/03 HKLR HY/2011/03 HKLR HY/2011/03	2024-11-20 2024-11-20 2024-11-20	Mid-Flood Mid-Flood Mid-Flood	Rainy Rainy Rainy	IS(Mf)9 IS(Mf)9 IS(Mf)9	15:30:23 15:30:03 15:30:12	1.0 1.0 2.5	Surface Surface Bottom	1 1 3	1 2 1	26.58 26.57 26.53	8.06 8.06 8.06	27.81 27.80 27.94	98.30 97.80 97.70	7.0 6.9 6.9	2.7 2.7 2.9	2.8 2.2 2.2
HKLR HY/2011/03 HKLR HY/2011/03	2024-11-20 2024-11-20 2024-11-20	Mid-Flood Mid-Flood	Rainy Rainy	IS(Mf)9 IS10(N)	15:29:54 16:02:57	2.5 1.0	Bottom Surface	3	2	26.50 26.52	8.06 8.08	27.94 27.86	97.40 86.60	6.9	2.9	3.7
HKLR HY/2011/03 HKLR HY/2011/03	2024-11-20 2024-11-20	Mid-Flood Mid-Flood	Rainy Rainy	IS10(N) IS10(N)	16:03:41 16:02:44	1.0 5.4	Surface Middle	1 2	2	26.56 26.22	8.08 8.06	27.86 29.07	87.60 85.40	6.1 5.9	2.9 3.2	2.8
HKLR HY/2011/03 HKLR HY/2011/03	2024-11-20 2024-11-20	Mid-Flood Mid-Flood	Rainy Rainy	IS10(N) IS10(N)	16:03:24 16:03:16	5.4 9.7	Middle Bottom	3	1	26.21 26.21	8.05 8.05	29.09 29.27	85.80 84.60	6.0 5.9	3.4	2.0
HKLR HY/2011/03 HKLR HY/2011/03 HKLR HY/2011/03	2024-11-20 2024-11-20 2024-11-20	Mid-Flood Mid-Flood Mid-Flood	Rainy Rainy Rainy	IS10(N) SR3(N) SR3(N)	16:02:34 14:47:11 14:46:53	9.7 1.0 1.0	Surface Surface	3 1 1	2 1 2	26.22 26.58 26.58	8.05 8.06 8.06	29.19 28.61 28.58	85.10 99.00 97.80	5.9 7.0 6.9	3.9 2.9 2.9	3.2 2.9 3.7
HKLR HY/2011/03 HKLR HY/2011/03	2024-11-20 2024-11-20	Mid-Flood Mid-Flood	Rainy	SR3(N) SR3(N)	14:47:02 14:46:44	2.2	Bottom Bottom	3 3	1 2	26.55 26.53	8.06 8.06	28.64 28.67	97.30 96.20	6.9	3.0 3.1	2.6
HKLR HY/2011/03 HKLR HY/2011/03	2024-11-20 2024-11-20	Mid-Flood Mid-Flood	Rainy Rainy	SR4(N3) SR4(N3)	15:43:43 15:43:27	1.0	Surface Surface	1	1 2	26.55 26.56	8.06 8.05	27.77 27.77	96.60 96.10	6.9 6.8	2.7 2.7	3.1 2.5
HKLR HY/2011/03 HKLR HY/2011/03 HKLR HY/2011/03	2024-11-20 2024-11-20 2024-11-20	Mid-Flood Mid-Flood Mid-Flood	Rainy Rainy	SR4(N3) SR4(N3)	15:43:35 15:43:17 15:53:36	2.7	Bottom Bottom Surface	3 3 1	1 2 1	26.52 26.29 26.53	8.05 8.04 8.09	27.91 27.93 27.84	95.80 95.00 88.20	6.8	2.9 2.9 2.7	2.4 2.2 3.8
HKLR HY/2011/03 HKLR HY/2011/03 HKLR HY/2011/03	2024-11-20 2024-11-20 2024-11-20	Mid-Flood Mid-Flood	Rainy Rainy Rainy	SR5(N) SR5(N) SR5(N)	15:52:56 15:53:23	1.0 1.0 4.6	Surface Middle	1 2	2	26.51 26.26	8.09 8.09	27.84 27.87 28.89	87.90 85.80	6.2 6.1 6.0	2.7	3.5 2.7
HKLR HY/2011/03 HKLR HY/2011/03	2024-11-20 2024-11-20	Mid-Flood Mid-Flood	Rainy Rainy	SR5(N) SR5(N)	15:52:43 15:53:11	4.6 8.1	Middle Bottom	2	2	26.24 26.19	8.06 8.06	28.88 29.32	85.30 85.70	5.9	3.3 3.5	2.8
HKLR HY/2011/03 HKLR HY/2011/03	2024-11-20 2024-11-20	Mid-Flood Mid-Flood	Rainy Rainy	SR5(N) SR10A(N)	15:52:32 16:59:41	8.1 1.0	Bottom Surface	3	2	26.16 26.46	8.06 8.11	29.32 28.91	85.10 88.40	5.9 6.1	3.6 1.9	3.2 2.9
HKLR HY/2011/03 HKLR HY/2011/03 HKLR HY/2011/03	2024-11-20 2024-11-20 2024-11-20	Mid-Flood Mid-Flood	Rainy Rainy Rainy	SR10A(N) SR10A(N) SR10A(N)	17:00:27 17:00:08 16:59:25	1.0 6.8 6.8	Surface Middle Middle	2 2	2 1 2	26.42 26.22 26.18	8.10 8.08 8.08	28.97 29.66 29.80	88.60 86.50 86.80	6.2 6.0 6.0	2.0 2.5 2.4	3.2 2.1 2.6
HKLR HY/2011/03 HKLR HY/2011/03	2024-11-20 2024-11-20	Mid-Flood Mid-Flood	Rainy	SR10A(N) SR10A(N)	16:59:13 16:59:57	12.5 12.5	Bottom	3	1 2	26.18 26.25	8.09	29.87 29.66	87.00 86.80	6.0	2.9	2.4
HKLR HY/2011/03 HKLR HY/2011/03	2024-11-20 2024-11-20	Mid-Flood Mid-Flood	Rainy Rainy	SR10B(N2) SR10B(N2)	17:09:53 17:10:31	1.0 1.0	Surface Surface	1	1 2	26.46 26.47	8.09 8.09	28.95 28.96	88.30 88.60	6.1 6.1	1.9 1.9	2.9 3.4
HKLR HY/2011/03 HKLR HY/2011/03 HKLR HY/2011/03	2024-11-20 2024-11-20 2024-11-20	Mid-Flood Mid-Flood Mid-Flood	Rainy Rainy Rainy	SR10B(N2) SR10B(N2) SR10B(N2)	17:10:16 17:09:40 17:09:29	3.8	Middle	2 2	2	26.32 26.33 26.27	8.08 8.08 8.07	29.34 29.33 29.56	87.20 87.30 86.90	6.0 6.0	2.2 2.2 2.8	3.3 3.0 2.1
HKLR HY/2011/03 HKLR HY/2011/03 HKLR HY/2011/03	2024-11-20 2024-11-20 2024-11-20	Mid-Flood Mid-Flood	Rainy Rainy Rainy	SR10B(N2) SR10B(N2) CS2(A)	17:10:04 14:50:58	6.5 6.5 1.0	Bottom Bottom Surface	3 3 1	1 2 1	26.27 26.31 26.42	8.07 8.09	29.56 29.51 27.95	87.10 91.40	6.0	2.8 2.9 2.1	2.4
HKLR HY/2011/03 HKLR HY/2011/03	2024-11-20 2024-11-20	Mid-Flood Mid-Flood	Rainy Rainy	CS2(A) CS2(A)	14:51:31 14:51:19	1.0 3.4	Surface Middle	1 2	2	26.43 26.25	8.11 8.08	27.94 28.77	91.60 89.30	6.4 6.2	1.9 3.2	2.5 3.3
HKLR HY/2011/03 HKLR HY/2011/03	2024-11-20 2024-11-20	Mid-Flood Mid-Flood	Rainy Rainy	CS2(A) CS2(A)	14:50:47 14:50:36	3.4 5.7	Middle Bottom	3	1	26.21 26.19	8.08 8.07	28.80 29.10	89.10 88.50	6.2	3.4 3.9	4.8 3.2
HKLR HY/2011/03 HKLR HY/2011/03 HKLR HY/2011/03	2024-11-20 2024-11-20 2024-11-20	Mid-Flood Mid-Flood Mid-Flood	Rainy Rainy Rainy	CS2(A) CS(Mf)5 CS(Mf)5	14:51:10 16:34:16 16:34:56	5.7 1 1	Surface Surface	3 1 1	2 1 2	26.22 26.56 26.55	8.08 8.06 8.06	29.08 27.90 27.91	92.00 92.40	6.2 6.5 6.5	3.7 2.3 2.3	2.6 3.1 2.3
HKLR HY/2011/03 HKLR HY/2011/03	2024-11-20 2024-11-20	Mid-Flood Mid-Flood	Rainy Rainy	CS(Mf)5 CS(Mf)5	16:34:41 16:34:00	6.2 6.2	Middle Middle	2 2	1 2	26.09 26.09	7.99 8.00	29.72 29.73	86.70 86.60	6.1 6.1	2.6	3.5
HKLR HY/2011/03 HKLR HY/2011/03	2024-11-20 2024-11-20	Mid-Flood Mid-Flood	Rainy Rainy	CS(Mf)5 CS(Mf)5	16:34:31 16:33:50	11.4	Bottom Bottom	3	2	26.09 26.06	8.00 8.00	29.25 29.85	85.60 85.50	6.0	2.8	2.9
HKLR HY/2011/03 HKLR HY/2011/03 HKLR HY/2011/03	2024-11-22 2024-11-22 2024-11-22	Mid-Ebb Mid-Ebb Mid-Ebb	Cloudy Cloudy Cloudy	ISS ISS ISS	05:40:34 05:41:20 05:40:14	1 1 4.3	Surface Surface Middle	1 1 2	1 2 1	26.87 26.79 26.59	8.02 8.03 8.04	27.86 27.89 28.17	83.30 83.10 83.30	6.0 6.0	3.1 3.2 3.5	3.8 4.1 4.3
HKLR HY/2011/03 HKLR HY/2011/03	2024-11-22 2024-11-22	Mid-Ebb Mid-Ebb	Cloudy	ISS ISS	05:40:58 05:39:50	4.3 7.6	Middle Bottom	2 3	2	26.59 26.60	8.02	28.16 28.20	82.10 79.90	5.9	3.5 3.6	3.7
HKLR HY/2011/03 HKLR HY/2011/03	2024-11-22 2024-11-22	Mid-Ebb Mid-Ebb	Cloudy	ISS IS(Mf)6	05:40:45 05:28:28	7.6 1.0	Bottom Surface	3 1	2	26.61 26.76	8.03 8.03	28.15 27.68	81.70 86.70	5.9 6.2	3.5 3.2	5.2 4.0
HKLR HY/2011/03 HKLR HY/2011/03 HKLR HY/2011/03	2024-11-22 2024-11-22 2024-11-22	Mid-Ebb Mid-Ebb Mid-Ebb	Cloudy Cloudy Cloudy	IS(Mf)6 IS(Mf)6 IS(Mf)6	05:28:52 05:28:15 05:28:41	1.0 2.0 2.0	Surface Bottom Bottom	3 3	1 2	26.78 26.76 26.71	8.03 8.03 8.03	27.69 27.67 27.68	86.20 86.50 85.10	6.2 6.2 6.1	3.2 3.2 3.3	4.4 3.9 4.4
HKLR HY/2011/03 HKLR HY/2011/03	2024-11-22 2024-11-22	Mid-Ebb Mid-Ebb	Cloudy	IS7 IS7	05:18:28 05:18:58	1.0	Surface Surface	1 1	1 2	26.56 26.55	7.98 7.98	27.81 27.67	86.60 86.00	6.2	3.1 3.1	4.3
HKLR HY/2011/03 HKLR HY/2011/03	2024-11-22 2024-11-22	Mid-Ebb Mid-Ebb	Cloudy	IS7	05:18:03 05:18:38	2	Bottom Bottom	3	1 2	26.54 26.55	7.97 7.97	27.80 27.69	86.10 86.10	6.2	3.1 3.1	5.3 4.0
HKLR HY/2011/03 HKLR HY/2011/03 HKLR HY/2011/03	2024-11-22 2024-11-22 2024-11-22	Mid-Ebb Mid-Ebb Mid-Ebb	Cloudy Cloudy Cloudy	IS8(N) IS8(N) IS8(N)	04:46:27 04:46:57 04:46:11	1 1 2.9	Surface Surface Bottom	1 1 3	1 2 1	26.77 26.76 26.64	8.03 8.03 8.02	27.68 27.68 27.67	86.40 86.60 86.00	6.2 6.2	3.4 3.4 3.4	4.9 5.0 5.0
HKLR HY/2011/03 HKLR HY/2011/03	2024-11-22 2024-11-22	Mid-Ebb Mid-Ebb	Cloudy	IS8(N) IS(Mf)9	04:46:38 05:07:38	2.9	Bottom Surface	3 1	2	26.69 26.82	8.02 8.03	27.67 27.68	86.70 87.10	6.2 6.2	3.3 3.2	4.2 4.6
HKLR HY/2011/03 HKLR HY/2011/03	2024-11-22 2024-11-22	Mid-Ebb Mid-Ebb	Cloudy	IS(Mf)9 IS(Mf)9	05:08:02 05:07:15	1.0 2.5	Surface Bottom	3	2	26.57 26.74	8.03 8.02	27.82 27.67	86.50 86.60	6.2	3.3	4.8 5.7
HKLR HY/2011/03 HKLR HY/2011/03 HKLR HY/2011/03	2024-11-22 2024-11-22 2024-11-22	Mid-Ebb Mid-Ebb Mid-Ebb	Cloudy Cloudy Cloudy	IS(Mf)9 IS10(N) IS10(N)	05:07:51 04:54:59 04:55:41	2.5 1.0 1.0	Surface Surface	3 1 1	1 2	26.73 26.75 26.77	8.02 8.11 8.11	27.79 26.40 26.44	92.70 92.80	6.2 6.6 6.6	3.2 2.4 2.5	5.6 3.9 3.7
HKLR HY/2011/03 HKLR HY/2011/03	2024-11-22 2024-11-22	Mid-Ebb Mid-Ebb	Cloudy	IS10(N) IS10(N)	04:55:25 04:54:43	5.4	Middle Middle	2 2	1 2	26.58 26.59	8.08	29.12 29.08	84.10 84.20	5.9	3.1 3.0	3.6 4.2
HKLR HY/2011/03 HKLR HY/2011/03	2024-11-22 2024-11-22	Mid-Ebb Mid-Ebb	Cloudy	IS10(N) IS10(N)	04:55:15	9.8	Bottom Bottom	3	2	26.59 26.58	8.08	29.21 29.24	84.00 83.90	5.9 5.9 6.0	3.2 3.0 3.2	5.0 4.8
HKLR HY/2011/03 HKLR HY/2011/03 HKLR HY/2011/03	2024-11-22 2024-11-22 2024-11-22	Mid-Ebb Mid-Ebb Mid-Ebb	Cloudy Cloudy Cloudy	SR3(N) SR3(N) SR3(N)	05:50:56 05:51:35 05:50:21	1.0 1.0 2.0	Surface Surface Bottom	1 1 3	1 2 1	26.41 26.51 26.43	8.03 8.03 8.02	27.99 27.97 28.02	84.50 85.00 85.20	6.1 6.1	3.2 3.2 3.2	6.7 6.2 7.0
HKLR HY/2011/03 HKLR HY/2011/03	2024-11-22 2024-11-22	Mid-Ebb Mid-Ebb	Cloudy	SR3(N) SR4(N3)	05:51:09 04:56:25	2.0	Bottom Surface	3 1	2	26.49 26.74	8.03 8.06	28.04 27.68	85.00 86.30	6.1	3.2 3.2	6.4
HKLR HY/2011/03 HKLR HY/2011/03	2024-11-22 2024-11-22	Mid-Ebb Mid-Ebb	Cloudy	SR4(N3) SR4(N3)	04:56:55	1.0 2.6	Surface Bottom	3	2	26.65 26.68	8.06 8.05	27.68 27.68	87.00 86.50	6.2	3.3 3.2	5.5 5.4
HKLR HY/2011/03 HKLR HY/2011/03 HKLR HY/2011/03	2024-11-22 2024-11-22 2024-11-22	Mid-Ebb Mid-Ebb Mid-Ebb	Cloudy Cloudy Cloudy	SR4(N3) SR5(N) SR5(N)	04:56:36 05:04:51 05:04:09	2.6 1.0 1.0	Surface Surface	3 1 1	1 2	26.58 26.73 26.75	8.06 8.10 8.10	27.68 26.47 26.42	91.40 91.50	6.2 6.5 6.5	3.3 2.5 2.4	5.4 4.6 5.5
HKLR HY/2011/03 HKLR HY/2011/03	2024-11-22 2024-11-22	Mid-Ebb Mid-Ebb	Cloudy	SR5(N) SR5(N)	05:04:38 05:03:56	4.6 4.6	Middle Middle	2	1 2	26.61 26.61	8.07 8.08	29.00 29.00	83.30 83.70	5.9 5.9	3.0 3.0	4.8 4.7
HKLR HY/2011/03 HKLR HY/2011/03	2024-11-22 2024-11-22	Mid-Ebb Mid-Ebb	Cloudy	SR5(N) SR5(N)	05:03:42 05:04:27	8.2 8.2	Bottom Bottom	3	2	26.56 26.59	8.07 8.07	29.28 29.25	83.70 83.50	5.9 5.9	2.9 3.1	5.7 5.1
HKLR HY/2011/03 HKLR HY/2011/03 HKLR HY/2011/03	2024-11-22 2024-11-22 2024-11-22	Mid-Ebb Mid-Ebb Mid-Ebb	Cloudy Cloudy Cloudy	SR10A(N) SR10A(N) SR10A(N)	04:04:23 04:03:39 04:03:21	1.0 1.0 6.6	Surface Surface Middle	1 1 2	1 2 1	26.81 26.82 26.56	8.11 8.10 8.08	26.63 26.40 29.42	90.80 91.10 83.00	6.4 6.4 5.8	1.9 2.0 2.0	5.2 4.1 5.4
HKLR HY/2011/03 HKLR HY/2011/03	2024-11-22 2024-11-22	Mid-Ebb Mid-Ebb	Cloudy	SR10A(N) SR10A(N)	04:04:06 04:03:11	6.6 12.1	Middle Bottom	2 3	2	26.56 26.58	8.08 8.08	29.42 29.59	82.40 82.70	5.8 5.8	2.0 2.7	4.7 5.0
HKLR HY/2011/03 HKLR HY/2011/03	2024-11-22 2024-11-22	Mid-Ebb Mid-Ebb	Cloudy	SR10A(N) SR10B(N2)	04:03:55	12.1	Surface Surface	3	1	26.63 26.82	8.08 8.10	29.64 26.70	82.70 94.90	5.8 6.7	2.7	6.5 5.3
HKLR HY/2011/03 HKLR HY/2011/03 HKLR HY/2011/03	2024-11-22 2024-11-22 2024-11-22	Mid-Ebb Mid-Ebb Mid-Ebb	Cloudy Cloudy Cloudy	SR10B(N2) SR10B(N2) SR10B(N2)	03:53:55 03:53:38 03:54:21	1.0 3.7 3.7	Surface Middle Middle	2 2	2 1 2	26.80 26.65 26.66	8.10 8.08 8.09	26.72 29.15 29.06	95.30 85.70 84.40	6.7 6.0 6.0	2.1 2.2 2.2	5.9 6.2 5.0
HKLR HY/2011/03 HKLR HY/2011/03	2024-11-22 2024-11-22	Mid-Ebb Mid-Ebb	Cloudy	SR10B(N2) SR10B(N2)	03:53:26 03:54:10	6.3 6.3	Bottom Bottom	3	1 2	26.39 26.64	8.07 8.08	29.50 29.47	84.20 83.90	5.9 5.9	2.5 2.6	5.1 4.7
HKLR HY/2011/03 HKLR HY/2011/03	2024-11-22 2024-11-22	Mid-Ebb Mid-Ebb	Cloudy	CS2(A) CS2(A)	05:55:48 05:55:13	1.0	Surface Surface	1	2	26.71 26.69	8.11 8.12	26.21 26.38	93.20 92.80	6.6	2.8	5.6 5.8
HKLR HY/2011/03 HKLR HY/2011/03 HKLR HY/2011/03	2024-11-22 2024-11-22 2024-11-22	Mid-Ebb Mid-Ebb Mid-Ebb	Cloudy Cloudy Cloudy	CS2(A) CS2(A)	05:55:36 05:55:02 05:55:26	3.3 3.3 5.6	Middle Middle Bottom	2 2 3	1 2 1	26.60 26.60 26.59	8.10 8.11 8.10	28.82 28.78 29.15	85.30 84.80 84.00	6.0 6.0 5.9	3.0 3.0 3.0	4.8 4.9 6.3
HKLR HY/2011/03 HKLR HY/2011/03 HKLR HY/2011/03	2024-11-22 2024-11-22	Mid-Ebb Mid-Ebb	Cloudy	CS2(A) CS2(A) CS(Mf)5	05:55:26 05:54:49 04:00:11	5.6 5.6	Bottom Bottom Surface	3 1	2	26.59 26.54 26.78	8.10 8.05	29.19 27.83	83.90 85.00	5.9 5.9 6.1	3.1 3.3	6.2 6.4
HKLR HY/2011/03 HKLR HY/2011/03	2024-11-22 2024-11-22	Mid-Ebb Mid-Ebb	Cloudy	CS(Mf)5 CS(Mf)5	04:01:03	1.0 6.0	Surface Middle	1 2	1	26.77 26.77	8.02 8.03	27.86 28.07	83.50 84.10	6.0	3.4 3.4	5.4 5.9
HKLR HY/2011/03 HKLR HY/2011/03 HKLR HY/2011/03	2024-11-22 2024-11-22 2024-11-22	Mid-Ebb Mid-Ebb Mid-Ebb	Cloudy Cloudy Cloudy	CS(Mf)5 CS(Mf)5 CS(Mf)5	04:00:41 03:59:32 04:00:27	6.0 11.0 11.0	Middle Bottom Bottom	3 3	2 1 2	26.69 26.67 26.65	8.00 8.02 7.99	28.11 28.21 28.11	82.40 83.40 82.00	5.9 6.0 5.9	3.4 3.4 3.5	7.0 6.2 7.2
HKLR HY/2011/03 HKLR HY/2011/03	2024-11-22 2024-11-22	Mid-Flood Mid-Flood	Cloudy	ISS ISS	16:19:55 16:20:36	1.0 1.0	Surface Surface	1	1 2	26.62 26.54	8.04 8.05	27.97 27.97	80.70 82.60	5.8 5.9	3.2 3.2	7.7 7.8
HKLR HY/2011/03 HKLR HY/2011/03	2024-11-22 2024-11-22	Mid-Flood Mid-Flood	Cloudy Cloudy	ISS ISS	16:19:42 16:20:16	4.3 4.3	Middle Middle	2 2	1 2	26.57 26.69	8.05 8.04	28.19 28.31	80.30 80.70	5.7 5.8	3.2 3.2	7.2 6.4
HKLR HY/2011/03 HKLR HY/2011/03 HKLR HY/2011/03	2024-11-22 2024-11-22 2024-11-22	Mid-Flood Mid-Flood Mid-Flood	Cloudy Cloudy Cloudy	ISS ISS IS(Mf)6	16:19:24 16:20:04 16:28:57	7.6 7.6 1.0	Bottom Bottom Surface	3 3 1	1 2 1	26.61 26.66 26.70	8.04 8.05 8.05	28.30 27.87 27.97	79.50 80.00 84.80	5.7 5.7 6.0	3.2 3.3 3.3	6.6 7.5 6.8
HKLR HY/2011/03 HKLR HY/2011/03 HKLR HY/2011/03	2024-11-22 2024-11-22 2024-11-22	Mid-Flood Mid-Flood	Cloudy Cloudy	IS(Mf)6 IS(Mf)6	16:28:57 16:29:20 16:28:44	1.0 1.0 2.2	Surface Surface Bottom	1 1 3	2	26.67 26.47	8.05 8.05	28.00 28.05	84.80 84.00 84.60	6.0	3.3 3.3 3.3	7.9 7.9
HKLR HY/2011/03 HKLR HY/2011/03	2024-11-22 2024-11-22	Mid-Flood Mid-Flood	Cloudy Cloudy	IS(Mf)6 IS7	16:29:07 16:39:13	2.2 1.0	Bottom Surface	3	2	26.74 26.54	8.05 8.05	28.02 27.99	84.30 84.50	6.0 6.0	3.4 3.2	7.1 9.2
HKLR HY/2011/03 HKLR HY/2011/03 HKLR HY/2011/03	2024-11-22 2024-11-22 2024-11-22	Mid-Flood Mid-Flood Mid-Flood	Cloudy Cloudy Cloudy	IS7 IS7 IS7	16:39:29 16:38:56 16:39:20	1.0 2.0 2.0	Surface Bottom Bottom	3 3	2 1 2	26.61 26.43 26.44	8.03 8.05 8.03	27.95 28.01 28.00	84.00 83.60 83.80	6.0 6.0	3.2 3.2 3.2	9.9 6.7 6.7
HKLR HY/2011/03 HKLR HY/2011/03 HKLR HY/2011/03	2024-11-22 2024-11-22 2024-11-22	Mid-Flood Mid-Flood Mid-Flood	Cloudy Cloudy Cloudy	IS8(N) IS8(N)	16:39:20 17:10:55 17:11:19	1.0 1.0	Surface Surface	1 1	1 2	26.44 26.66 26.64	8.03 8.03 8.02	28.00 28.07 27.96	83.80 84.10 83.70	6.0 6.0	3.2 3.2	6.0 6.1
HKLR HY/2011/03 HKLR HY/2011/03	2024-11-22 2024-11-22	Mid-Flood Mid-Flood	Cloudy	IS8(N) IS8(N)	17:10:39 17:11:05	2.9	Bottom Bottom	3	1 2	26.64 26.61	8.02 8.04	28.10 28.02	83.70 84.10	6.0	3.2 3.2	6.9 5.7

Project Wo			Tide	Weather Condition	Station	Time	Depth, m	Level	Level_Code	Replicate	Temperature, °C	pH	Salinity, ppt	DO, %	DO, mg/L	Turbidity, NTU	SS, mg/L
HKLR HY/20 HKLR HY/20 HKLR HY/20	011/03 2024-1	1-22 M	1id-Flood 1id-Flood 1id-Flood	Cloudy Cloudy Cloudy	IS(Mf)9 IS(Mf)9 IS(Mf)9	16:48:19 16:48:56 16:48:04	1.0 1.0 2.6	Surface Surface Bottom	1 1 3	1 2 1	26.64 26.64 26.50	8.03 8.04 8.03	27.99 28.00 28.06	84.20 83.50 83.30	6.0 6.0 5.9	3.2 3.3 3.2	7.0 5.7 6.9
HKLR HY/20 HKLR HY/20	011/03 2024-1	1-22 M	1id-Flood 1id-Flood	Cloudy	IS(Mf)9 IS10(N)	16:48:26 17:06:00	2.6 1.0	Bottom Surface	3	2	26.54 26.95	8.03 8.10	28.02 26.57	83.40 93.10	5.9	3.3 2.7	5.6 6.8
HKLR HY/20 HKLR HY/20	011/03 2024-1	1-22 M	1id-Flood 1id-Flood	Cloudy	IS10(N) IS10(N)	17:05:16 17:05:44	1.0 5.3	Surface Middle	1 2	2	26.91 26.59	8.10 8.08	26.58 28.87	92.40 84.70	6.5	2.8 3.1	6.8 7.7
HKLR HY/20 HKLR HY/20 HKLR HY/20	011/03 2024-1	1-22 M	1id-Flood 1id-Flood 1id-Flood	Cloudy Cloudy Cloudy	IS10(N) IS10(N) IS10(N)	17:05:03 17:05:35 17:04:52	5.3 9.6 9.6	Middle Bottom Bottom	3	2 1 2	26.59 26.60 26.61	8.08 8.08	28.83 29.04 28.99	84.50 84.00 84.40	6.0 5.9 6.0	3.0 3.3 3.4	8.1 6.8 5.4
HKLR HY/20 HKLR HY/20	011/03 2024-1	1-22 M	1id-Flood 1id-Flood	Cloudy Cloudy	SR3(N) SR3(N)	16:07:49 16:08:17	1.0	Surface Surface	1 1	1 2	26.71 26.70	8.03 8.03	27.95 27.98	84.60 85.10	6.1	3.4	6.3 5.6
HKLR HY/20 HKLR HY/20	011/03 2024-1	1-22 M	1id-Flood 1id-Flood	Cloudy	SR3(N) SR3(N)	16:07:30 16:08:03	2.1 2.1	Bottom Bottom	3	2	26.68 26.65	8.03 8.04	27.99 28.00	84.40 84.90	6.0	3.4	6.4
HKLR HY/20 HKLR HY/20 HKLR HY/20	011/03 2024-1	1-22 M	1id-Flood 1id-Flood 1id-Flood	Cloudy Cloudy Cloudy	SR4(N3) SR4(N3) SR4(N3)	17:02:24 17:02:57 17:02:05	1.0 1.0 2.8	Surface Surface Bottom	1 1 3	1 2 1	26.67 26.66 26.64	8.05 8.01 8.04	28.06 27.96 28.08	83.90 84.30 83.20	6.0 6.0 5.9	3.2 3.1 3.1	6.4 7.9 6.4
HKLR HY/20 HKLR HY/20	011/03 2024-1	1-22 M	1id-Flood 1id-Flood	Cloudy	SR4(N3) SR5(N)	17:02:36 16:56:44	2.8	Bottom Surface	3	2	26.61 26.91	8.02 8.11	27.96 26.10	84.00 93.50	6.0	3.2 2.8	5.6 5.3
HKLR HY/20 HKLR HY/20	011/03 2024-1	1-22 M	1id-Flood 1id-Flood	Cloudy Cloudy	SR5(N) SR5(N)	16:56:01 16:56:31	1.0 4.6	Surface Middle	1 2	2	26.85 26.63	8.12 8.09	26.23 28.69	92.90 84.50	6.6 6.0	2.8 3.1	5.9 5.5
HKLR HY/20 HKLR HY/20 HKLR HY/20	011/03 2024-1	1-22 M	1id-Flood 1id-Flood 1id-Flood	Cloudy Cloudy Cloudy	SR5(N) SR5(N) SR5(N)	16:55:49 16:56:18 16:55:38	4.6 8.1 8.1	Middle Bottom Bottom	3 3	2 1 2	26.62 26.60 26.58	8.09 8.08 8.09	28.70 29.09 29.10	83.90 84.50 83.70	5.9 6.0 5.9	3.2 3.2 3.3	5.8 5.2 6.6
HKLR HY/20 HKLR HY/20	011/03 2024-1	1-22 M	1id-Flood 1id-Flood	Cloudy	SR10A(N) SR10A(N)	17:53:33 17:52:47	1.0	Surface Surface	1 1	1 2	26.75 26.79	8.11 8.13	27.00 27.09	92.50 92.50	6.5	1.9 1.9	5.9 5.4
HKLR HY/20 HKLR HY/20	011/03 2024-1	1-22 M	1id-Flood 1id-Flood	Cloudy	SR10A(N) SR10A(N)	17:53:15 17:52:29	6.6	Middle Middle	2	2	26.57 26.55	8.10 8.11	29.65 29.73	83.90 84.20	5.9 5.9	2.4	7.2
HKLR HY/20 HKLR HY/20 HKLR HY/20	011/03 2024-1	1-22 M	1id-Flood 1id-Flood 1id-Flood	Cloudy Cloudy Cloudy	SR10A(N) SR10A(N) SR10B(N2)	17:52:17 17:53:03 18:04:53	12.2 12.2 1.0	Bottom Bottom Surface	3 3 1	2	26.55 26.59 26.78	8.11 8.10 8.11	29.79 29.67 26.86	84.30 84.20 91.80	5.9 5.9 6.4	2.7 2.8 1.9	4.6 6.1 6.7
HKLR HY/20 HKLR HY/20	011/03 2024-1	1-22 M	1id-Flood 1id-Flood	Cloudy	SR10B(N2) SR10B(N2)	18:05:32 18:05:18	1.0	Surface Middle	1 2	2	26.79 26.66	8.11 8.09	27.06 29.34	92.20 84.40	6.5 5.9	1.9	5.9 5.5
HKLR HY/20 HKLR HY/20	011/03 2024-1	1-22 M	1id-Flood 1id-Flood	Cloudy	SR10B(N2) SR10B(N2)	18:04:41 18:04:30	3.7 6.3	Middle Bottom	2	2	26.67 26.62	8.10 8.09	29.35 29.56	84.50 84.20	5.9 5.9	2.3	7.1 5.7
HKLR HY/20 HKLR HY/20 HKLR HY/20	011/03 2024-1	1-22 M	1id-Flood 1id-Flood 1id-Flood	Cloudy Cloudy Cloudy	SR10B(N2) CS2(A) CS2(A)	18:05:05 16:03:41 16:03:07	6.3 1.0 1.0	Surface Surface	3 1	1 2	26.66 26.80 26.76	8.09 8.13 8.11	29.50 26.37 26.38	96.30 95.90	5.9 6.8 6.8	2.8 2.4 2.5	7.9 6.0 5.5
HKLR HY/20 HKLR HY/20	011/03 2024-1 011/03 2024-1	1-22 M 1-22 M	1id-Flood 1id-Flood	Cloudy Cloudy	CS2(A) CS2(A)	16:02:55 16:03:30	3.3 3.3	Middle Middle	2 2	1 2	26.58 26.61	8.11 8.11	28.78 28.76	86.80 87.30	6.1 6.2	3.3 3.2	6.0 7.6
HKLR HY/20 HKLR HY/20	011/03 2024-1	1-22 M	1id-Flood 1id-Flood	Cloudy	CS2(A) CS2(A)	16:02:44 16:03:20	5.6 5.6	Bottom Bottom	3 3	2	26.57 26.59	8.10 8.10	29.11 29.09	85.60 86.30	6.1 6.1	3.6 3.6	7.7 5.9
HKLR HY/20 HKLR HY/20 HKLR HY/20	011/03 2024-1	1-22 M	1id-Flood 1id-Flood	Cloudy Cloudy Cloudy	CS(Mf)5 CS(Mf)5 CS(Mf)5	17:55:03 17:55:47 17:54:44	1 1 5.9	Surface Surface Middle	1 1 2	1 2 1	26.68 26.61 26.40	8.06 8.07 8.06	27.91 27.97 28.18	80.30 81.60 79.30	5.7 5.8 5.7	3.2 3.2 3.3	5.6 5.5 8.2
HKLR HY/20 HKLR HY/20	011/03 2024-1 011/03 2024-1	1-22 M 1-22 M	1id-Flood 1id-Flood	Cloudy	CS(Mf)5 CS(Mf)5	17:55:31 17:54:20	5.9 10.8	Middle Bottom	2 3	2	26.39 26.43	8.06 8.06	28.19 28.19	80.90 79.00	5.8 5.7	3.3 3.3	9.9 6.0
HKLR HY/20 HKLR HY/20	011/03 2024-1	1-22 M 1-25 N	Mid-Flood Mid-Ebb	Cloudy Fine	CS(Mf)5 IS5	17:55:13 08:39:01	10.8	Surface Surface	3 1	1 2	26.41 26.29	8.06 8.10	28.21 27.44	79.80 95.40	5.7 6.7	3.3 2.5	4.7 4.3
HKLR HY/20 HKLR HY/20 HKLR HY/20	011/03 2024-1	1-25 N	Mid-Ebb Mid-Ebb Mid-Ebb	Fine Fine Fine	ISS ISS ISS	08:39:41 08:39:27 08:38:45	5.4 5.4	Surface Middle Middle	2 2	2 1 2	26.31 26.16 26.16	8.10 8.07 8.07	27.46 29.04 29.03	95.20 89.90 90.30	6.7 6.3 6.3	2.6 3.1 3.0	3.1 3.0 3.8
HKLR HY/20 HKLR HY/20	011/03 2024-1 011/03 2024-1	1-25 N 1-25 N	Mid-Ebb Mid-Ebb	Fine Fine	IS5 IS5	08:39:15 08:38:34	9.8 9.8	Bottom Bottom	3	1 2	26.19 26.18	8.07 8.08	29.11 29.16	89.90 89.90	6.3 6.3	3.3 3.2	3.6 3.2
HKLR HY/20 HKLR HY/20 HKLR HY/20	011/03 2024-1	1-25 N	Mid-Ebb Mid-Ebb Mid-Ebb	Fine Fine Fine	IS(Mf)6 IS(Mf)6 IS(Mf)6	08:50:20 08:49:36	1.0	Surface	1 1 3	1 2 1	26.28 26.29 26.18	8.09 8.09 8.06	27.47 27.46 28.95	93.90 94.00	6.6	2.6 2.6 3.0	4.9 3.8 5.2
HKLR HY/20 HKLR HY/20 HKLR HY/20	011/03 2024-1	1-25 N	Mid-Ebb Mid-Ebb	Fine Fine	IS(Mf)6 IS7	08:50:05 08:49:22 08:49:55	4.7 4.7 1.0	Bottom Bottom Surface	3	2	26.18 26.18	8.07 8.06	28.95 29.13	89.10 89.40 89.40	6.2 6.2	3.0 3.3	4.5 4.2
HKLR HY/20 HKLR HY/20	011/03 2024-1	1-25 N	Mid-Ebb Mid-Ebb	Fine Fine	IS7 IS7	08:49:10 07:48:52	1.0	Surface Bottom	1 3	2	26.17 26.36	8.06 8.09	29.16 27.66	89.50 93.60	6.2 6.5	3.1 2.1	4.8 3.0
HKLR HY/20 HKLR HY/20 HKLR HY/20	011/03 2024-1	1-25 N	Mid-Ebb Mid-Ebb Mid-Ebb	Fine Fine Fine	IS7 IS8(N) IS8(N)	07:48:07 07:47:49 07:48:33	1 1 1	Surface Surface	3 1 1	1 2	26.36 26.16 26.15	8.08 8.06 8.06	27.57 29.23 29.22	93.60 88.60 88.00	6.5 6.2 6.1	2.2 2.3 2.3	3.1 3.9 2.6
HKLR HY/20 HKLR HY/20	011/03 2024-1	1-25 N	Mid-Ebb Mid-Ebb	Fine Fine	IS8(N) IS8(N)	07:48:33 07:48:23	12.0 12.0	Bottom Bottom	3	1 2	26.20 26.23	8.06 8.06	29.42 29.48	88.30 88.20	6.1	2.9 2.9	3.9 3.0
HKLR HY/20 HKLR HY/20	011/03 2024-1	1-25 N	Mid-Ebb Mid-Ebb	Fine Fine	IS(Mf)9 IS(Mf)9	07:36:43 07:36:02	1.0	Surface Surface	1 1	2	26.37 26.36	8.08 8.07	27.72 27.69	97.50 97.80	6.8 6.8	2.3 2.3	4.4 2.9
HKLR HY/20 HKLR HY/20 HKLR HY/20	011/03 2024-1	1-25 N	Mid-Ebb Mid-Ebb Mid-Ebb	Fine Fine Fine	IS(Mf)9 IS(Mf)9 IS10(N)	07:35:45 07:36:28 07:36:17	3.8 3.8 1.0	Bottom Bottom Surface	3 3 1	1 2 1	26.24 26.25 26.25	8.05 8.06 8.05	29.08 29.03 29.36	91.40 90.10 89.70	6.4 6.3 6.2	2.5 2.5 2.8	2.3 2.1 7.6
HKLR HY/20 HKLR HY/20	011/03 2024-1	1-25 N	Mid-Ebb Mid-Ebb	Fine Fine	IS10(N) IS10(N)	07:35:32 09:51:46	1.0	Surface Middle	1 2	2	26.10 26.27	8.04 8.10	29.39 27.32	89.80 95.30	6.2	2.8	9.1 7.8
HKLR HY/20	011/03 2024-1	1-25 N	Mid-Ebb Mid-Ebb	Fine Fine	IS10(N) IS10(N)	09:51:10 09:51:33	3.4	Middle Bottom	3	1	26.26 26.19	8.11 8.09	27.42 28.80	95.10 90.80	6.6	2.9 3.1	9.4 8.0
HKLR HY/20 HKLR HY/20 HKLR HY/20	011/03 2024-1	1-25 N	Mid-Ebb Mid-Ebb Mid-Ebb	Fine Fine Fine	IS10(N) SR3(N) SR3(N)	09:50:58 09:51:23 09:50:44	3.4 1.0 1.0	Surface Surface	3 1 1	1 2	26.19 26.20 26.16	8.10 8.08 8.09	28.78 29.05 29.09	90.20 89.80 89.60	6.3 6.3	3.2 3.3 3.3	7.8 2.7 4.0
HKLR HY/20 HKLR HY/20	011/03 2024-1 011/03 2024-1	1-25 N 1-25 N	Mid-Ebb Mid-Ebb	Fine Fine	SR3(N) SR3(N)	15:37:21 15:38:07	1.0	Bottom Bottom	3	1 2	26.41 26.43	8.09 8.09	27.39 27.38	94.90 95.50	6.6 6.7	2.9 2.8	3.8
HKLR HY/20 HKLR HY/20 HKLR HY/20	011/03 2024-1	1-25 N	Mid-Ebb Mid-Ebb Mid-Ebb	Fine Fine Fine	SR4(N3) SR4(N3) SR4(N3)	15:37:09 15:37:50 15:37:41	1.0 1.0 9.5	Surface Surface Bottom	1 1 3	1 2 1	26.20 26.20 26.23	8.07 8.07 8.07	28.82 28.86 29.00	90.40 90.50 89.80	6.3 6.3	3.1 3.1 3.3	3.4 2.6 3.6
HKLR HY/20 HKLR HY/20	011/03 2024-1	1-25 N	Mid-Ebb Mid-Ebb	Fine Fine	SR4(N3) SR5(N)	15:36:58 15:28:36	9.5 9.5	Bottom Surface	3	2	26.23 26.23 26.42	8.07 8.10	28.97 27.19	90.20 95.90	6.3	3.3 2.9	2.2 7.0
HKLR HY/20 HKLR HY/20	011/03 2024-1 011/03 2024-1	1-25 N 1-25 N	Mid-Ebb Mid-Ebb	Fine Fine	SR5(N) SR5(N)	15:27:55 15:28:22	1.0 4.7	Surface Middle	1 2	2	26.38 26.24	8.10 8.08	27.26 28.71	95.30 90.40	6.7 6.3	2.8 3.1	7.0 7.6
HKLR HY/20 HKLR HY/20 HKLR HY/20		1-25 N	Mid-Ebb Mid-Ebb Mid-Ebb	Fine Fine Fine	SR5(N) SR5(N) SR5(N)	15:27:42 15:28:11 15:27:30	4.7 8.3 8.3	Middle Bottom Bottom	3 3	2 1 2	26.22 26.23 26.21	8.08 8.07 8.08	28.72 29.02 29.04	89.90 90.40 89.80	6.3 6.2	3.2 3.4 3.4	5.9 7.7 7.2
HKLR HY/20 HKLR HY/20	011/03 2024-1	1-25 N	Mid-Ebb Mid-Ebb	Fine Fine	SR10A(N) SR10A(N)	16:30:31 16:29:45	1.0	Surface Surface	1 1	1 2	26.32 26.34	8.10 8.11	27.93 27.96	95.20 95.10	6.6	2.1 2.1	6.3 7.0
HKLR HY/20 HKLR HY/20	011/03 2024-1 011/03 2024-1	1-25 N 1-25 N	Mid-Ebb Mid-Ebb	Fine Fine	SR10A(N) SR10A(N)	16:29:28 16:30:14	6.5 6.5	Middle Middle	2 2	1 2	26.15 26.16	8.09 8.09	29.63 29.58	89.70 89.30	6.2 6.2	2.6 2.6	7.5 7.1
HKLR HY/20 HKLR HY/20 HKLR HY/20		1-25 N	Mid-Ebb Mid-Ebb Mid-Ebb	Fine Fine Fine	SR10A(N) SR10A(N) SR10B(N2)	16:29:16 16:30:02 16:42:21	12.0 12.0 1.0	Bottom Bottom Surface	3 3	2	26.16 26.18 26.35	8.10 8.09 8.10	29.68 29.60 27.89	89.60 89.50 93.80	6.2 6.2 6.5	2.8 2.8 2.1	7.1 8.1 7.1
HKLR HY/20 HKLR HY/20	011/03 2024-1 011/03 2024-1	1-25 N 1-25 N	Mid-Ebb Mid-Ebb	Fine Fine	SR10B(N2) SR10B(N2)	16:42:59 16:42:46	1.0 3.8	Surface Middle	1 2	2	26.35 26.25	8.10 8.08	27.99 29.23	94.20 89.70	6.5 6.2	2.1 2.4	7.0 8.7
HKLR HY/20 HKLR HY/20	011/03 2024-1 011/03 2024-1	1-25 N	Mid-Ebb Mid-Ebb	Fine Fine	SR10B(N2) SR10B(N2)	16:42:09 16:41:58	3.8 6.5	Middle Bottom	2 3	1	26.26 26.22	8.09 8.08	29.25 29.48	89.60 89.40	6.2 6.2	2.5 2.8	8.0 8.7
HKLR HY/20 HKLR HY/20 HKLR HY/20	011/03 2024-1	1-25 N	Mid-Ebb Mid-Ebb Mid-Ebb	Fine Fine Fine	SR10B(N2) CS2(A) CS2(A)	16:42:34 14:31:04 14:30:30	6.5 1.0 1.0	Surface Surface	3 1 1	2 1 2	26.25 26.36 26.32	8.08 8.11 8.10	29.42 27.37 27.41	98.20 97.90	6.2 6.9 6.8	2.8 2.6 2.7	5.9 6.4
HKLR HY/20 HKLR HY/20	011/03 2024-1 011/03 2024-1	1-25 N 1-25 N	Mid-Ebb Mid-Ebb	Fine Fine	CS2(A) CS2(A)	14:30:53 14:30:18	3.3 3.3	Middle Middle	2 2	1 2	26.22 26.20	8.09 8.10	28.79 28.80	92.50 92.20	6.5 6.4	3.1 3.2	7.5 7.6
HKLR HY/20 HKLR HY/20 HKLR HY/20	011/03 2024-1	1-25 N	Mid-Ebb Mid-Ebb Mid-Ebb	Fine Fine Fine	CS2(A) CS2(A) CS(Mf)5	14:30:07 14:30:43 09:26:03	5.6 5.6 1.0	Bottom Bottom Surface	3 3 1	1 2 1	26.20 26.22 26.16	8.09 8.09 8.06	29.09 29.06 28.24	91.10 91.70 94.10	6.4 6.4 6.6	3.5 3.5 2.8	8.2 6.0 3.1
HKLR HY/20 HKLR HY/20 HKLR HY/20	011/03 2024-1	1-25 N	Mid-Ebb Mid-Ebb Mid-Ebb	Fine Fine Fine	CS(Mf)5 CS(Mf)5 CS(Mf)5	09:26:03 09:25:17 09:25:02	1.0 1.0 4.2	Surface Surface Middle	1 1 2	1 2 1	26.16 26.17 25.97	8.07 8.03	28.24 28.23 29.10	94.10 95.30 90.50	6.6 6.3	2.8 2.7 3.0	2.4
HKLR HY/20 HKLR HY/20	011/03 2024-1 011/03 2024-1	1-25 N 1-25 N	Mid-Ebb Mid-Ebb	Fine Fine	CS(Mf)5 CS(Mf)5	09:25:48 09:25:32	4.2 7.4	Middle Bottom	2	2	25.97 25.94	8.03 8.02	29.10 29.23	90.80 89.80	6.3 6.2	2.9 3.2	3.3 4.1
HKLR HY/20 HKLR HY/20 HKLR HY/20	011/03 2024-1	1-25 M	Mid-Ebb Mid-Flood Mid-Flood	Fine Fine Fine	CS(Mf)5 IS5 IS5	09:24:51 09:16:17 09:16:00	7.4 1.0 1.0	Surface Surface	3 1 1	2 1 2	25.96 26.20 26.19	8.03 8.07 8.07	29.24 28.21 28.21	89.70 97.00 96.80	6.2 6.7 6.7	3.2 2.6 2.6	5.3 2.6 3.6
HKLR HY/20 HKLR HY/20	011/03 2024-1	1-25 M	1id-Flood 1id-Flood 1id-Flood	Fine Fine	ISS ISS	09:16:08 09:15:43	1.0 1.0	Middle Middle	2 2	1 2	26.19 26.17 26.16	8.07 8.07 8.06	28.21 28.31 28.33	96.50 96.50	6.7	2.6 2.9 2.8	3.5 3.3 2.9
HKLR HY/20 HKLR HY/20	011/03 2024-1 011/03 2024-1	1-25 M 1-25 M	1id-Flood 1id-Flood	Fine Fine	IS5 IS5	09:06:17 09:06:01	1.0 1.0	Bottom Bottom	3	1 2	26.21 26.17	8.07 8.07	28.20 28.23	96.60 96.30	6.7 6.7	2.6 2.6	3.4 2.5
HKLR HY/20 HKLR HY/20 HKLR HY/20	011/03 2024-1	1-25 M	1id-Flood 1id-Flood	Fine Fine Fine	IS(Mf)6 IS(Mf)6 IS(Mf)6	09:06:08 09:05:52 08:33:49	1.0 1.0 1.0	Surface Surface Bottom	1 1 3	1 2 1	26.17 26.14 26.17	8.06 8.06	28.29 28.33 28.19	96.30 96.20 96.20	6.7 6.7	2.9 2.9 2.6	2.6 2.7 4.2
HKLR HY/20 HKLR HY/20 HKLR HY/20	011/03 2024-1	1-25 M	1id-Flood 1id-Flood 1id-Flood	Fine Fine Fine	IS(Mt)6 IS(Mf)6 IS7	08:33:49 08:34:25 08:33:58	1.0 1.0	Bottom Bottom Surface	3 3 1	1 2 1	26.17 26.16 26.12	8.06 8.06 8.05	28.19 28.19 28.41	96.20 97.00 95.80	6.7 6.7	2.6 2.6 2.8	4.2 3.8 4.9
HKLR HY/20 HKLR HY/20	011/03 2024-1 011/03 2024-1	1-25 M 1-25 M	1id-Flood 1id-Flood	Fine Fine	IS7	08:33:38 08:56:32	1.0 1.0	Surface Bottom	1 3	2	26.10 26.19	8.05 8.07	28.44 28.19	95.10 96.40	6.6 6.7	2.9 2.5	3.6 4.3
HKLR HY/20 HKLR HY/20 HKLR HY/20	011/03 2024-1	1-25 M	1id-Flood 1id-Flood 1id-Flood	Fine Fine Fine	IS7 IS8(N) IS8(N)	08:56:14 08:56:22 08:56:05	1.0 1.0 1.0	Surface Surface	3 1 1	2 1 2	26.19 26.16 26.13	8.07 8.06 8.06	28.20 28.32 28.32	96.20 95.70 95.40	6.7 6.6 6.6	2.5 2.9 2.9	3.2 3.8 4.1
HKLR HY/20 HKLR HY/20	011/03 2024-1	1-25 M	1id-Flood 1id-Flood 1id-Flood	Fine Fine Fine	IS8(N) IS8(N) IS8(N)	08:56:05 09:38:12 09:38:28	1.0 1.0 1.0	Bottom Bottom	3 3	1 2	26.13 26.19 26.20	8.06 8.07 8.07	28.63 28.62	95.40 94.90 95.60	6.6 6.6	2.8 2.7	3.0 4.6
HKLR HY/20		1-25 M	1id-Flood 1id-Flood	Fine Fine	IS(Mf)9 IS(Mf)9	09:38:19 09:38:02	1.0	Surface Surface	1	1 2	26.17 26.14	8.07 8.06	28.71 28.74	94.70 93.90	6.6 6.5	3.1 3.1	4.1

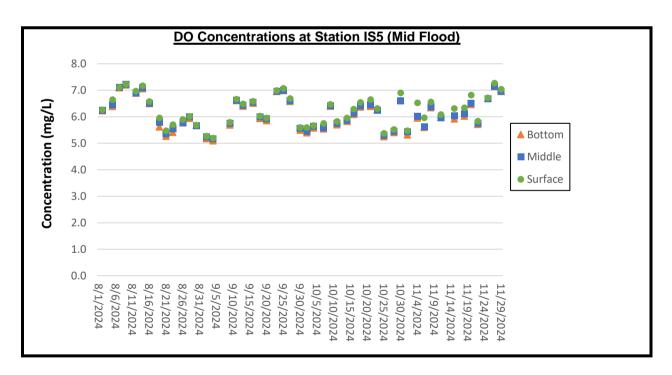
Project HKLR	Works HY/2011/03	Date (yyyy-mm-dd) 2024-11-25	Tide Mid-Flood	Weather Condition	Station IS(Mf)9	Time 08:43:04	Depth, m	Level Bottom	Level_Code 3	Replicate 1	Temperature, °C 26.19	рН 8.06	Salinity, ppt 28.20	DO, % 95.50	DO, mg/L 6.6	Turbidity, NTU	SS, mg/L 3.2
HKLR	HY/2011/03 HY/2011/03 HY/2011/03	2024-11-25 2024-11-25 2024-11-25	Mid-Flood Mid-Flood	Fine Fine	IS(Mf)9 IS10(N)	08:42:44 08:42:54	1.0	Bottom Surface	3 1	2	26.19 26.16 26.12	8.06 8.05	28.19 28.40	95.70 95.30	6.7	2.4 2.4 2.6	2.6 6.9
HKLR HKLR	HY/2011/03 HY/2011/03	2024-11-25 2024-11-25	Mid-Flood Mid-Flood	Fine Fine	IS10(N) IS10(N)	08:42:32 07:50:11	1.0 3.6	Surface Middle	1 2	2	26.09 26.17	8.05 8.05	28.44 28.28	95.50 96.20	6.6	2.6 2.5	8.4 6.9
HKLR HKLR HKLR	HY/2011/03 HY/2011/03 HY/2011/03	2024-11-25 2024-11-25 2024-11-25	Mid-Flood Mid-Flood Mid-Flood	Fine Fine Fine	IS10(N) IS10(N) IS10(N)	07:50:59 07:50:40 07:49:54	3.6 6.2 6.2	Middle Bottom Bottom	3 3	1 2	26.18 25.93 25.95	8.05 8.03 8.02	28.25 29.31 29.30	96.50 92.20 92.60	6.7 6.4 6.4	2.4 2.7 2.8	6.4 8.4 8.0
HKLR	HY/2011/03 HY/2011/03	2024-11-25 2024-11-25 2024-11-25	Mid-Flood Mid-Flood	Fine Fine	SR3(N) SR3(N)	07:49:44 07:50:29	1.0	Surface Surface	1 1	1 2	25.95 25.94	8.02 8.03	29.38 29.38	90.90	6.3	3.0 3.0	6.4 7.7
HKLR HKLR	HY/2011/03 HY/2011/03	2024-11-25 2024-11-25	Mid-Flood Mid-Flood	Fine Fine	SR3(N) SR3(N)	14:49:00 14:49:36	1.0 1.0	Bottom Bottom	3	1 2	26.23 26.25	8.06 8.05	28.20 28.20	96.60 96.80	6.8 6.8	2.8 2.8	2.1
HKLR HKLR HKLR	HY/2011/03 HY/2011/03	2024-11-25 2024-11-25	Mid-Flood Mid-Flood	Fine Fine Fine	SR4(N3) SR4(N3)	14:48:48 14:49:24 14:48:40	1.0	Surface Surface	1	2	26.09 26.10 26.08	8.03 8.03 8.03	29.02 28.99 29.11	94.00 94.20 93.60	6.6 6.6	3.1 3.1 3.2	7.5 6.6 4.8
HKLR	HY/2011/03 HY/2011/03 HY/2011/03	2024-11-25 2024-11-25 2024-11-25	Mid-Flood Mid-Flood Mid-Flood	Fine Fine	SR4(N3) SR4(N3) SR5(N)	14:49:13 15:00:57	7.4 7.4 1.0	Bottom Bottom Surface	3 3 1	2	26.12 26.26	8.03 8.05	29.06 28.20	93.80 99.70	6.6 7.0	3.2 2.7	3.7 9.9
HKLR HKLR	HY/2011/03 HY/2011/03	2024-11-25 2024-11-25	Mid-Flood Mid-Flood	Fine Fine	SR5(N) SR5(N)	15:00:39 15:00:48	1.0 1.0	Surface Middle	1 2	2	26.25 26.23	8.06 8.06	28.18 28.28	98.80 98.10	6.9 6.9	2.8 3.1	8.7 8.2
HKLR HKLR HKLR	HY/2011/03 HY/2011/03 HY/2011/03	2024-11-25 2024-11-25 2024-11-25	Mid-Flood Mid-Flood Mid-Flood	Fine Fine Fine	SR5(N) SR5(N) SR5(N)	15:00:30 15:11:20 15:11:03	1.0 1.0 1.0	Middle Bottom Bottom	3 3	2 1 2	26.20 26.27 26.26	8.06 8.06 8.06	28.28 28.20 28.22	97.10 99.10 98.90	6.8 6.9 6.9	3.2 2.6 2.7	7.8 6.6 8.0
HKLR	HY/2011/03 HY/2011/03 HY/2011/03	2024-11-25 2024-11-25 2024-11-25	Mid-Flood Mid-Flood	Fine Fine	SR10A(N) SR10A(N)	15:11:10 15:10:55	1.0	Surface Surface	1 1	1 2	26.23 26.21	8.06 8.06	28.28 28.30	98.60 98.50	6.9	2.9	8.0 9.7
HKLR HKLR	HY/2011/03 HY/2011/03	2024-11-25 2024-11-25	Mid-Flood Mid-Flood	Fine Fine	SR10A(N) SR10A(N)	15:43:54 15:44:13	2.0	Middle Middle	2 2	1 2	26.24 26.26	8.04 8.05	28.19 28.17	97.10 97.60	6.8 6.8	2.8 2.7	9.2 8.8
HKLR HKLR HKLR	HY/2011/03 HY/2011/03 HY/2011/03	2024-11-25 2024-11-25 2024-11-25	Mid-Flood Mid-Flood Mid-Flood	Fine Fine Fine	SR10A(N) SR10A(N) SR10B(N2)	15:44:03 15:43:44 15:19:55	2.9 2.9 1.0	Bottom Bottom Surface	3 3 1	2	26.23 26.18 26.27	8.04 8.03 8.06	28.28 28.34 28.21	97.10 96.50 98.70	6.8 6.8	3.0 3.0 2.7	8.7 8.0 8.1
HKLR HKLR	HY/2011/03 HY/2011/03	2024-11-25 2024-11-25	Mid-Flood Mid-Flood	Fine Fine	SR10B(N2) SR10B(N2)	15:19:34 15:19:44	1.0	Surface Middle	1 2	2	26.26 26.23	8.05 8.05	28.21 28.32	98.40 98.30	6.9	2.8	7.6 9.8
HKLR HKLR	HY/2011/03 HY/2011/03	2024-11-25 2024-11-25	Mid-Flood Mid-Flood	Fine Fine	SR10B(N2) SR10B(N2)	15:19:26 14:33:57	1.0	Middle Bottom	2	2	26.21 26.26	8.05 8.06	28.31 28.59	98.20 99.30	6.9 7.0	2.9 2.9	8.3 8.2
HKLR HKLR HKLR	HY/2011/03 HY/2011/03 HY/2011/03	2024-11-25 2024-11-25 2024-11-25	Mid-Flood Mid-Flood Mid-Flood	Fine Fine Fine	SR10B(N2) CS2(A) CS2(A)	14:33:39 14:33:47 14:33:30	1.0 1.0 1.0	Surface Surface	3 1	1 2	26.27 26.24 26.25	8.06 8.06 8.05	28.58 28.62 28.64	98.50 98.00 97.40	6.9 6.9 6.8	2.9 3.0 3.1	9.0 13.5 7.4
HKLR HKLR	HY/2011/03 HY/2011/03	2024-11-25 2024-11-25	Mid-Flood Mid-Flood	Fine Fine	CS2(A) CS2(A)	15:35:12 15:34:56	1.9 1.9	Middle Middle	2 2	1 2	26.25 26.25	8.05 8.04	28.20 28.19	97.20 96.80	6.8 6.8	2.6 2.7	7.0 7.2
HKLR	HY/2011/03 HY/2011/03	2024-11-25 2024-11-25	Mid-Flood Mid-Flood	Fine Fine	CS2(A) CS2(A)	15:35:05 15:34:46	2.8	Bottom	3	2	26.23 26.10	8.04 8.03	28.30 28.31	96.60 96.10	6.8	2.9	8.1 8.5
HKLR HKLR HKLR	HY/2011/03 HY/2011/03 HY/2011/03	2024-11-25 2024-11-25 2024-11-25	Mid-Flood Mid-Flood Mid-Flood	Fine Fine Fine	CS(Mf)5 CS(Mf)5 CS(Mf)5	16:27:13 16:26:32 16:26:17	1 1 6.3	Surface Surface Middle	1 1 2	1 2 1	26.26 26.27 25.94	8.06 8.05 8.00	28.33 28.32 29.45	93.70 93.40 89.90	6.5 6.5	2.4 2.4 2.7	4.0 3.5 3.8
HKLR HKLR	HY/2011/03 HY/2011/03	2024-11-25 2024-11-25	Mid-Flood Mid-Flood	Fine Fine	CS(Mf)5 CS(Mf)5	16:26:58 16:26:48	6.3 11.5	Middle Bottom	2	2	25.94 25.95	7.99 8.00	29.44 29.01	89.80 88.90	6.3 6.2	2.6 2.8	4.3 6.1
HKLR HKLR HKLR	HY/2011/03 HY/2011/03 HY/2011/03	2024-11-25 2024-11-27 2024-11-27	Mid-Flood Mid-Ebb Mid-Ebb	Fine Fine Fine	CS(Mf)5 ISS ISS	16:26:06 11:04:07 11:03:25	11.5 1 1	Surface Surface	3 1 1	2 1 2	25.93 26.03 26.04	8.00 8.10 8.11	29.50 28.56 28.56	89.00 95.80 96.80	6.2 6.9 6.9	2.8 2.4 2.3	7.8 1.4 1.9
HKLR HKLR	HY/2011/03 HY/2011/03 HY/2011/03	2024-11-27 2024-11-27 2024-11-27	Mid-Ebb Mid-Ebb Mid-Ebb	Fine Fine Fine	ISS ISS	11:03:25 11:03:11 11:03:53	4.2 4.2	Middle Middle	2 2	1 2	26.04 25.86 25.86	8.11 8.06 8.06	28.56 29.16 29.15	96.80 92.90 93.40	6.9 6.7	2.3 2.6 2.5	1.9 1.6 2.2
HKLR HKLR	HY/2011/03 HY/2011/03	2024-11-27 2024-11-27	Mid-Ebb Mid-Ebb	Fine Fine	ISS ISS	11:03:40 11:03:02	7.4 7.4	Bottom Bottom	3	2	25.83 25.85	8.06 8.06	29.23 29.24	92.20 91.70	6.6 6.6	2.7 2.7	3.1 3.8
HKLR HKLR HKLR	HY/2011/03 HY/2011/03 HY/2011/03	2024-11-27 2024-11-27 2024-11-27	Mid-Ebb Mid-Ebb Mid-Ebb	Fine Fine Fine	IS(Mf)6 IS(Mf)6 IS(Mf)6	10:53:01 10:52:43 10:52:30	1.0 1.0 2.3	Surface Surface Bottom	1 1 3	2	26.06 26.05 26.02	8.11 8.11 8.09	28.54 28.54 28.65	98.40 97.80 97.60	7.0 7.0 7.0	2.2 2.2 2.5	2.2 2.7 2.7
HKLR	HY/2011/03 HY/2011/03	2024-11-27 2024-11-27 2024-11-27	Mid-Ebb Mid-Ebb	Fine Fine	IS(Mf)6 IS7	10:52:52 10:42:34	2.3	Bottom Surface	3	2	26.03 26.06	8.10 8.10	28.62 28.54	97.50 97.80	7.0	2.5 2.2	2.3 1.6
HKLR HKLR	HY/2011/03 HY/2011/03	2024-11-27 2024-11-27	Mid-Ebb Mid-Ebb	Fine Fine	IS7 IS7	10:42:18 10:42:26	1.0 2.3	Surface Bottom	3	1	26.05 26.03	8.11 8.09	28.54 28.61	97.40 97.40	7.0 7.0	2.2	2.3 2.3
HKLR HKLR HKLR	HY/2011/03 HY/2011/03 HY/2011/03	2024-11-27 2024-11-27 2024-11-27	Mid-Ebb Mid-Ebb Mid-Ebb	Fine Fine Fine	IS7 IS8(N) IS8(N)	10:42:09 10:09:32 10:09:59	2.3 1 1	Surface Surface	3 1 1	2 1 2	26.01 26.04 26.03	8.09 8.08 8.08	28.65 28.52 28.52	97.00 97.50 98.30	7.0 7.0 7.1	2.4 2.1 2.1	1.7 4.1 5.6
HKLR	HY/2011/03 HY/2011/03	2024-11-27 2024-11-27	Mid-Ebb Mid-Ebb	Fine Fine	IS8(N) IS8(N)	10:09:40 10:09:22	3.0	Bottom Bottom	3 3	1 2	25.99 25.97	8.06 8.07	28.71 28.74	96.80 96.70	6.9	2.2	2.4
HKLR	HY/2011/03 HY/2011/03	2024-11-27 2024-11-27	Mid-Ebb Mid-Ebb	Fine Fine	IS(Mf)9 IS(Mf)9	10:33:30	1.0	Surface Surface	1	2	26.06 26.06	8.10 8.10	28.52 28.54	97.60 97.30	7.0	2.2	3.0 2.5
HKLR HKLR HKLR	HY/2011/03 HY/2011/03 HY/2011/03	2024-11-27 2024-11-27 2024-11-27	Mid-Ebb Mid-Ebb Mid-Ebb	Fine Fine Fine	IS(Mf)9 IS(Mf)9 IS10(N)	10:33:20 10:33:03 10:23:44	2.5 2.5 1.0	Bottom Bottom Surface	3 3 1	1 2 1	26.02 25.98 26.33	8.08 8.08 8.09	28.66 28.67 28.17	97.00 96.70 94.30	7.0 6.9 6.6	2.5 2.5 2.5	2.0 2.5 2.1
HKLR HKLR	HY/2011/03 HY/2011/03	2024-11-27 2024-11-27	Mid-Ebb Mid-Ebb	Fine Fine	IS10(N) IS10(N)	10:24:25 10:24:10	1.0 5.4	Surface Middle	1 2	2	26.34 26.19	8.10 8.07	28.20 29.17	94.40 90.90	6.6 6.3	2.5 2.9	3.4 2.4
HKLR HKLR HKLR	HY/2011/03 HY/2011/03 HY/2011/03	2024-11-27 2024-11-27 2024-11-27	Mid-Ebb Mid-Ebb Mid-Ebb	Fine Fine Fine	IS10(N) IS10(N) IS10(N)	10:23:29 10:23:59 10:23:19	5.4 9.7 9.7	Middle Bottom Bottom	3 3	2 1 2	26.20 26.22 26.21	8.07 8.07 8.08	29.15 29.23 29.25	91.00 90.80 90.80	6.4 6.3 6.3	2.9 3.2 3.2	2.4 2.9 3.2
HKLR	HY/2011/03 HY/2011/03	2024-11-27 2024-11-27 2024-11-27	Mid-Ebb Mid-Ebb	Fine Fine	SR3(N) SR3(N)	11:16:07 11:15:52	1.0	Surface Surface	1 1	1 2	26.05 26.04	8.11 8.11	28.74 28.75	97.10 96.00	7.0	2.2	3.1
HKLR HKLR	HY/2011/03 HY/2011/03	2024-11-27 2024-11-27	Mid-Ebb Mid-Ebb	Fine Fine	SR3(N) SR3(N)	11:15:59 11:15:42	2.2	Bottom Bottom	3	1 2	26.03 26.00	8.11 8.10	28.81 28.84	96.20 95.20	6.9 6.8	2.8 2.8	1.7 1.5
HKLR HKLR HKLR	HY/2011/03 HY/2011/03 HY/2011/03	2024-11-27 2024-11-27 2024-11-27	Mid-Ebb Mid-Ebb Mid-Ebb	Fine Fine Fine	SR4(N3) SR4(N3) SR4(N3)	10:19:45 10:20:05 10:19:55	1.0 1.0 2.8	Surface Surface Bottom	1 1 3	2	26.04 26.06 25.98	8.08 8.08 8.06	28.53 28.52 28.72	97.20 96.80 96.50	7.0 6.9 6.9	2.0 1.9 2.2	2.4 2.0 2.8
HKLR HKLR	HY/2011/03 HY/2011/03	2024-11-27 2024-11-27	Mid-Ebb Mid-Ebb	Fine Fine	SR4(N3) SR5(N)	10:19:34 10:33:53	2.8	Bottom Surface	3	2	25.95 26.31	8.06 8.09	28.76 28.20	96.70 93.10	6.9	2.1 2.5	2.4 3.8
HKLR	HY/2011/03 HY/2011/03	2024-11-27 2024-11-27 2024-11-27	Mid-Ebb Mid-Ebb	Fine Fine	SR5(N) SR5(N)	10:33:07	4.7	Surface Middle	2	1	26.32 26.21	8.09 8.07	28.20 29.09	93.00	6.5	2.5	2.6
HKLR HKLR HKLR	HY/2011/03 HY/2011/03 HY/2011/03	2024-11-27 2024-11-27 2024-11-27	Mid-Ebb Mid-Ebb Mid-Ebb	Fine Fine Fine	SR5(N) SR5(N) SR5(N)	10:32:54 10:32:42 10:33:26	4.7 8.4 8.4	Middle Bottom Bottom	3 3	1 2	26.22 26.19 26.20	8.07 8.07 8.06	29.08 29.27 29.24	90.30 90.40 90.30	6.3 6.3	2.8 3.0 3.1	2.2 1.7 2.7
HKLR HKLR	HY/2011/03 HY/2011/03	2024-11-27 2024-11-27	Mid-Ebb Mid-Ebb	Fine Fine	SR10A(N) SR10A(N)	09:31:23 09:30:40	1.0	Surface Surface	1	1 2	26.39 26.40	8.08 8.07	28.41 28.36	92.20 92.30	6.4 6.4	2.0 2.1	2.1 1.9
HKLR HKLR HKLR	HY/2011/03 HY/2011/03	2024-11-27 2024-11-27 2024-11-27	Mid-Ebb Mid-Ebb Mid-Ebb	Fine Fine Fine	SR10A(N) SR10A(N)	09:30:22 09:31:06 09:30:55	6.6 6.6 12.2	Middle	2 2 3	2	26.21 26.20 26.26	8.05 8.05	29.43 29.43 29.59	89.30 88.80 89.10	6.2	2.2 2.2 2.7	3.3 2.3 2.1
HKLR HKLR	HY/2011/03 HY/2011/03 HY/2011/03	2024-11-27 2024-11-27 2024-11-27	Mid-Ebb Mid-Ebb	Fine Fine	SR10A(N) SR10A(N) SR10B(N2)	09:30:55 09:30:12 09:22:04	12.2 12.2 1.0	Bottom Bottom Surface	3 1	2	26.26 26.24 26.41	8.05 8.05 8.07	29.59 29.55 28.42	89.30 97.00	6.2 6.2 6.8	2.7 2.7 2.1	2.1 2.7 2.0
HKLR HKLR	HY/2011/03 HY/2011/03	2024-11-27 2024-11-27	Mid-Ebb Mid-Ebb	Fine Fine	SR10B(N2) SR10B(N2)	09:21:23	1.0 3.7	Surface Middle	1 2	1	26.41 26.29	8.06 8.04	28.40 29.22	96.60 92.30	6.7	2.1 2.4	2.2 1.9
HKLR HKLR HKLR	HY/2011/03 HY/2011/03 HY/2011/03	2024-11-27 2024-11-27 2024-11-27	Mid-Ebb Mid-Ebb Mid-Ebb	Fine Fine Fine	SR10B(N2) SR10B(N2) SR10B(N2)	09:21:50 09:21:38 09:20:53	3.7 6.4 6.4	Middle Bottom Bottom	3 3	2 1 2	26.28 25.99	8.05 8.05 8.03	29.19 29.45 29.45	91.00 90.70 90.60	6.3 6.3	2.3 2.6 2.6	2.4 3.3 2.2
HKLR HKLR	HY/2011/03 HY/2011/03	2024-11-27 2024-11-27	Mid-Ebb Mid-Ebb	Fine Fine	CS2(A) CS2(A)	11:31:42 11:31:07	1.0 1.0	Surface Surface	1	1 2	26.31 26.30	8.10 8.11	28.12 28.17	94.40 94.40	6.6 6.6	2.7 2.7	2.0 1.9
HKLR HKLR	HY/2011/03 HY/2011/03	2024-11-27 2024-11-27	Mid-Ebb Mid-Ebb	Fine Fine	CS2(A) CS2(A)	11:31:30	3.4 3.4	Middle Middle	2 2	2	26.23 26.24	8.09 8.10	28.96 28.93	91.70 91.40	6.4 6.4	2.9 2.9	1.5
HKLR HKLR HKLR	HY/2011/03 HY/2011/03 HY/2011/03	2024-11-27 2024-11-27 2024-11-27	Mid-Ebb Mid-Ebb Mid-Ebb	Fine Fine Fine	CS2(A) CS2(A) CS(Mf)5	11:31:20 11:30:41 09:28:05	5.7 5.7 1.0	Bottom Bottom Surface	3 3 1	1 2 1	26.23 26.20 26.05	8.09 8.09 8.07	29.17 29.18 28.57	91.10 91.00 97.50	6.4 6.4 7.0	3.2 3.1 2.2	2.4 2.1 2.5
HKLR HKLR	HY/2011/03 HY/2011/03	2024-11-27 2024-11-27	Mid-Ebb Mid-Ebb	Fine Fine	CS(Mf)5 CS(Mf)5	09:28:51 09:27:50	1.0 6.1	Surface Middle	2	2	26.05 25.84	8.08 8.04	28.57 29.28	97.70 94.90	7.0 6.8	2.1	2.2
HKLR HKLR HKLR	HY/2011/03 HY/2011/03 HY/2011/03	2024-11-27 2024-11-27 2024-11-27	Mid-Ebb Mid-Ebb Mid-Ebb	Fine Fine Fine	CS(Mf)5 CS(Mf)5 CS(Mf)5	09:28:34 09:28:22 09:27:40	6.1 11.2 11.2	Middle Bottom Bottom	3 3	2 1 2	25.83 25.86 25.85	8.05 8.05 8.03	29.29 29.30 29.24	94.70 93.40 94.00	6.8 6.7 6.8	2.4 2.6 2.4	2.0 3.2 2.3
HKLR HKLR	HY/2011/03 HY/2011/03 HY/2011/03	2024-11-27 2024-11-27 2024-11-27	Mid-Ebb Mid-Flood Mid-Flood	Fine Fine Fine	ISS ISS	09:27:40 15:29:57 15:30:33	11.2 1.0 1.0	Surface Surface	1 1	1 2	25.85 26.10 26.11	8.03 8.09 8.08	29.24 28.54 28.53	94.00 98.30 98.70	7.3 7.3	2.4 2.5 2.5	3.2 3.2
HKLR HKLR	HY/2011/03 HY/2011/03	2024-11-27 2024-11-27	Mid-Flood Mid-Flood	Fine Fine	ISS ISS	15:30:20 15:29:44	4.2 4.2	Middle Middle	2 2	1 2	25.98 25.97	8.06 8.06	29.05 29.07	97.10 96.80	7.2 7.1	2.8 2.8	2.1 3.0
HKLR HKLR HKLR	HY/2011/03 HY/2011/03 HY/2011/03	2024-11-27 2024-11-27 2024-11-27	Mid-Flood Mid-Flood Mid-Flood	Fine Fine Fine	ISS ISS IS(Mf)6	15:29:36 15:30:10 15:39:57	7.3 7.3 1.0	Bottom Bottom Surface	3 3 1	1 2 1	25.96 25.98 26.16	8.05 8.06 8.08	29.13 29.11 28.53	96.40 96.90 101.80	7.1 7.2 7.5	2.8 2.9 2.8	1.8 1.8 2.0
HKLR HKLR	HY/2011/03 HY/2011/03 HY/2011/03	2024-11-27 2024-11-27 2024-11-27	Mid-Flood Mid-Flood	Fine Fine	IS(Mf)6 IS(Mf)6	15:39:57 15:39:38 15:39:48	1.0 1.0 2.2	Surface Surface Bottom	1 1 3	2	26.16 26.14	8.09 8.09	28.53 28.51 28.57	100.90 100.40	7.4 7.4	2.8 2.8 3.3	2.8 2.1
HKLR HKLR	HY/2011/03 HY/2011/03	2024-11-27 2024-11-27	Mid-Flood Mid-Flood	Fine Fine	IS(Mf)6 IS7	15:39:28 15:49:32	1.0	Bottom Surface	3	2 1	26.12 26.17	8.09 8.09	28.57 28.55	99.20 101.50	7.3 7.5	3.4 2.1	2.2 1.7
HKLR HKLR HKLR	HY/2011/03 HY/2011/03 HY/2011/03	2024-11-27 2024-11-27 2024-11-27	Mid-Flood Mid-Flood Mid-Flood	Fine Fine Fine	IS7 IS7 IS7	15:49:15 15:49:22 15:49:06	1.0 2.3 2.3	Surface Bottom Bottom	3 3	2 1 2	26.16 26.15 26.12	8.10 8.10 8.10	28.56 28.59 28.61	100.90 100.40 99.80	7.4 7.4 7.4	2.2 2.4 2.5	2.6 3.9 2.2
HKLR HKLR	HY/2011/03 HY/2011/03 HY/2011/03	2024-11-27 2024-11-27 2024-11-27	Mid-Flood Mid-Flood	Fine Fine	IS8(N) IS8(N)	16:23:42 16:24:01	1.0 1.0	Surface Surface	1 1	1 2	26.12 26.17 26.19	8.06 8.07	28.51 28.51	98.50 99.10	7.4 7.3 7.3	2.5 2.5 2.3	1.9 2.1
HKLR HKLR	HY/2011/03 HY/2011/03	2024-11-27 2024-11-27	Mid-Flood Mid-Flood	Fine Fine	IS8(N) IS8(N)	16:23:52 16:23:33	2.8 2.8	Bottom Bottom	3	2	26.15 26.12	8.05 8.05	28.57 28.60	98.50 97.90	7.3 7.2	2.7 2.8	1.9 1.7
HKLR HKLR HKLR	HY/2011/03 HY/2011/03 HY/2011/03	2024-11-27 2024-11-27 2024-11-27	Mid-Flood Mid-Flood Mid-Flood	Fine Fine Fine	IS(Mf)9 IS(Mf)9 IS(Mf)9	15:59:59 15:59:40 15:59:48	1.0 1.0 2.5	Surface Surface Bottom	1 1 3	1 2 1	26.16 26.16 26.14	8.09 8.09 8.09	28.56 28.56 28.61	100.80 100.20 100.10	7.4 7.4 7.4	2.6 2.6 2.8	1.9 2.0 2.4
HKLR	HY/2011/03 HY/2011/03	2024-11-27	Mid-Flood Mid-Flood	Fine	IS(Mf)9	15:59:48	2.5	Bottom	3	2	26.14	8.08	28.61	99.80	7.4	2.8	2.4

Project Works	Date (yyyy-mm-dd)	Tide	Weather Condition	Station	Time	Depth, m	Level	Level_Code	Replicate	Temperature, °C	pH	Salinity, ppt	DO, %	DO, mg/L	Turbidity, NTU	SS, mg/L
HKLR HY/2011/0 HKLR HY/2011/0 HKLR HY/2011/0	3 2024-11-27	Mid-Flood Mid-Flood Mid-Flood	Fine Fine Fine	IS10(N) IS10(N) IS10(N)	16:35:44 16:34:59 16:35:28	1.0 1.0 5.3	Surface Surface Middle	1 1	1 2 1	26.48 26.46 26.24	8.08 8.09 8.07	27.98 27.99 29.07	94.20 93.60 91.10	6.6 6.5 6.4	2.6 2.7 2.9	2.4 3.5 2.7
HKLR HY/2011/0 HKLR HY/2011/0	3 2024-11-27	Mid-Flood Mid-Flood	Fine Fine	IS10(N) IS10(N)	16:34:47 16:34:36	5.3 9.5	Middle Bottom	2 3	2	26.23 26.25	8.07 8.07	29.06 29.17	91.00 91.00	6.4	2.9	2.4
HKLR HY/2011/0 HKLR HY/2011/0	3 2024-11-27	Mid-Flood Mid-Flood	Fine Fine	IS10(N) SR3(N)	16:35:18 15:15:32	9.5 1.0	Bottom Surface	3 1	1	26.26 26.12	8.07 8.08	29.17 28.72	90.70 100.30	6.3 7.4	3.1 2.7	1.6
HKLR HY/2011/0 HKLR HY/2011/0 HKLR HY/2011/0	3 2024-11-27	Mid-Flood Mid-Flood Mid-Flood	Fine Fine Fine	SR3(N) SR3(N) SR3(N)	15:15:14 15:15:06 15:15:21	1.0 2.3 2.3	Surface Bottom Bottom	3 3	2 1 2	26.12 26.10 26.10	8.08 8.07 8.08	28.72 28.77 28.75	99.50 98.00 99.00	7.3 7.1 7.3	2.7 2.8 2.7	1.1 3.1 2.2
HKLR HY/2011/0 HKLR HY/2011/0	3 2024-11-27	Mid-Flood Mid-Flood	Fine Fine	SR4(N3) SR4(N3)	16:14:11 16:13:56	1.0	Surface Surface	1 1	1 2	26.17 26.17	8.07 8.06	28.52 28.52	99.00 98.50	7.3 7.3	2.0	1.9
HKLR HY/2011/0	3 2024-11-27	Mid-Flood Mid-Flood	Fine Fine	SR4(N3) SR4(N3)	16:14:05 16:13:47	2.8 2.8	Bottom Bottom	3	1 2	26.16 25.67	8.06 8.05	28.58 28.60	98.20 97.40	7.2 7.2	2.3 2.4	2.2 5.0
HKLR HY/2011/0 HKLR HY/2011/0 HKLR HY/2011/0	3 2024-11-27	Mid-Flood Mid-Flood Mid-Flood	Fine Fine Fine	SR5(N) SR5(N) SR5(N)	16:24:54 16:24:12 16:24:40	1.0 1.0 4.7	Surface Surface Middle	1 1 2	1 2 1	26.47 26.44 26.27	8.09 8.09 8.08	27.89 27.92 28.96	95.00 94.40 91.00	6.7 6.6 6.4	2.6 2.5 2.7	2.0 2.8 2.0
HKLR HY/2011/0 HKLR HY/2011/0	3 2024-11-27	Mid-Flood Mid-Flood	Fine Fine	SR5(N) SR5(N)	16:24:00 16:24:28	4.7	Middle Bottom	2 3	2	26.26 26.25	8.08 8.07	28.96 29.22	90.80 91.10	6.3	2.8	5.7
HKLR HY/2011/0 HKLR HY/2011/0	3 2024-11-27	Mid-Flood Mid-Flood	Fine Fine	SR5(N) SR10A(N)	16:23:48 17:29:40	8.3 1.0	Bottom Surface	3	2	26.23 26.37	8.08 8.09	29.22 28.80	90.80 94.40	6.3	3.1 2.0	3.2 3.9
HKLR HY/2011/0 HKLR HY/2011/0 HKLR HY/2011/0	3 2024-11-27	Mid-Flood Mid-Flood Mid-Flood	Fine Fine Fine	SR10A(N) SR10A(N) SR10A(N)	17:28:55 17:28:37 17:29:24	1.0 6.6 6.6	Surface Middle Middle	2 2	2 1 2	26.40 26.20 26.21	8.10 8.09 8.08	28.80 29.89 29.85	94.30 90.50 90.10	6.6 6.3 6.3	2.0 2.4 2.4	5.3 2.0 2.9
HKLR HY/2011/0	3 2024-11-27	Mid-Flood Mid-Flood	Fine Fine	SR10A(N) SR10A(N)	17:28:25 17:29:12	12.1 12.1	Bottom Bottom	3 3	1 2	26.21 26.23	8.10 8.09	29.92 29.86	90.40	6.3	2.6 2.6	2.2
HKLR HY/2011/0 HKLR HY/2011/0 HKLR HY/2011/0	3 2024-11-27	Mid-Flood Mid-Flood	Fine Fine Fine	SR10B(N2) SR10B(N2)	17:40:42 17:41:20 17:40:29	1.0	Surface Surface Middle	1 1 2	2	26.40 26.39 26.29	8.09 8.09 8.09	28.80 28.87 29.61	92.70 93.00 90.30	6.4 6.5 6.3	2.0 2.0 2.3	1.9 2.4 4.1
HKLR HY/2011/0 HKLR HY/2011/0 HKLR HY/2011/0	3 2024-11-27	Mid-Flood Mid-Flood Mid-Flood	Fine Fine	SR10B(N2) SR10B(N2) SR10B(N2)	17:41:08 17:40:19	3.7 3.7 6.3	Middle Bottom	2 2	2	26.28 26.25	8.08 8.08	29.60 29.78	90.30 90.10	6.3	2.3 2.3 2.5	5.6 2.3
HKLR HY/2011/0 HKLR HY/2011/0	3 2024-11-27 3 2024-11-27	Mid-Flood Mid-Flood	Fine Fine	SR10B(N2) CS2(A)	17:40:55 15:27:40	6.3 1.0	Bottom Surface	3	2	26.28 26.41	8.08 8.11	29.75 28.04	90.10 97.40	6.2 6.8	2.5 2.4	3.6 2.6
HKLR HY/2011/0 HKLR HY/2011/0 HKLR HY/2011/0	3 2024-11-27	Mid-Flood Mid-Flood Mid-Flood	Fine Fine Fine	CS2(A) CS2(A) CS2(A)	15:27:08 15:27:29 15:26:55	1.0 3.4 3.4	Surface Middle Middle	2 2	2 1 2	26.38 26.26 26.24	8.10 8.09 8.10	28.13 29.12 29.10	97.60 93.50 93.40	6.8 6.5 6.5	2.5 2.8 2.9	2.8 1.7 2.0
HKLR HY/2011/0 HKLR HY/2011/0	3 2024-11-27	Mid-Flood Mid-Flood	Fine Fine	CS2(A) CS2(A)	15:26:44 15:27:20	5.7	Bottom	3 3	1 2	26.22 26.25	8.10 8.09	29.37 29.34	92.60 93.20	6.5	3.2 3.2	2.5 2.5
HKLR HY/2011/0	3 2024-11-27 3 2024-11-27	Mid-Flood Mid-Flood	Fine Fine	CS(Mf)5 CS(Mf)5	17:06:19 17:05:41	1	Surface Surface	1	1 2	26.20 26.20	8.10 8.08	28.72 28.72	95.20 94.90	7.0 7.0	2.2 2.1	1.7 3.1
HKLR HY/2011/0 HKLR HY/2011/0 HKLR HY/2011/0	3 2024-11-27	Mid-Flood Mid-Flood Mid-Flood	Fine Fine Fine	CS(Mf)5 CS(Mf)5 CS(Mf)5	17:06:05 17:05:27 17:05:56	6.3 6.3 11.5	Middle Middle Bottom	2 2 3	1 2 1	25.93 25.94 25.95	8.02 8.02 8.03	29.50 29.51 29.25	92.50 92.90 92.00	6.8 6.8	2.3 2.3 2.4	3.3 4.0 2.6
HKLR HY/2011/0	3 2024-11-27 3 2024-11-29	Mid-Flood Mid-Ebb	Fine Fine	CS(Mf)5 IS5	17:05:17 12:13:33	11.5 1	Bottom Surface	3 3 1	2	25.94 25.78	8.02 8.09	29.52 29.53	92.10 95.10	6.8 6.8	2.4 2.7	3.1 1.9
HKLR HY/2011/0 HKLR HY/2011/0	3 2024-11-29 3 2024-11-29	Mid-Ebb Mid-Ebb	Fine Fine	ISS ISS	12:12:48	4.2	Surface Middle	2	1	25.80 25.63	8.10 8.07	29.53 29.99	96.50 92.60	6.9 6.6	2.7 2.9	1.8 1.9
HKLR HY/2011/0 HKLR HY/2011/0 HKLR HY/2011/0	3 2024-11-29	Mid-Ebb Mid-Ebb Mid-Ebb	Fine Fine Fine	ISS ISS	12:13:20 12:13:03 12:12:25	7.4 7.4	Middle Bottom Bottom	3 3	2 1 2	25.62 25.58 25.62	8.06 8.06 8.06	29.99 30.07 30.07	93.10 92.10 91.80	6.6 6.6 6.5	2.9 3.1 3.1	2.1 2.0 1.9
HKLR HY/2011/0 HKLR HY/2011/0	3 2024-11-29 3 2024-11-29	Mid-Ebb Mid-Ebb	Fine Fine	IS(Mf)6 IS(Mf)6	12:03:42 12:03:24	1.0 1.0	Surface Surface	1	1 2	25.82 25.82	8.10 8.10	29.52 29.53	97.20 96.80	6.9 6.9	2.6 2.6	1.9 2.1
HKLR HY/2011/0 HKLR HY/2011/0 HKLR HY/2011/0	3 2024-11-29	Mid-Ebb Mid-Ebb	Fine Fine	IS(Mf)6 IS(Mf)6	12:03:11	2.3	Bottom	3	2	25.79 25.80	8.09 8.10	29.63 29.60	96.70 96.50	6.8	2.9 2.9	2.0 1.8
HKLR HY/2011/0 HKLR HY/2011/0 HKLR HY/2011/0	3 2024-11-29	Mid-Ebb Mid-Ebb Mid-Ebb	Fine Fine Fine	IS7 IS7 IS7	11:54:35 11:54:20 11:54:27	1.0 1.0 2.3	Surface Surface Bottom	1 1 3	1 2 1	25.82 25.81 25.79	8.10 8.10 8.09	29.52 29.53 29.59	96.80 96.50 96.50	6.9 6.8 6.8	2.5 2.5 2.8	1.7 1.9 2.2
HKLR HY/2011/0	3 2024-11-29 3 2024-11-29	Mid-Ebb Mid-Ebb	Fine Fine	IS7 IS8(N)	11:54:11 11:20:44	2.3	Bottom Surface	3	2	25.78 25.81	8.09 8.08	29.62 29.51	96.30 97.00	6.8 6.9	2.7 2.5	2.0 1.9
HKLR HY/2011/0 HKLR HY/2011/0 HKLR HY/2011/0	3 2024-11-29	Mid-Ebb Mid-Ebb Mid-Ebb	Fine Fine Fine	IS8(N) IS8(N) IS8(N)	11:21:25 11:20:51 11:20:34	3.0 3.0	Surface Bottom Bottom	3 3	2 1 2	25.79 25.76 25.75	8.08 8.07 8.08	29.52 29.72 29.74	98.00 96.40 95.90	7.0 6.8 6.8	2.5 2.7 2.8	2.0 1.5 1.6
HKLR HY/2011/0 HKLR HY/2011/0	3 2024-11-29	Mid-Ebb Mid-Ebb	Fine Fine	IS(Mf)9 IS(Mf)9	11:45:12 11:44:56	1.0	Surface Surface	1 1	1 2	25.83 25.83	8.10 8.10	29.50 29.52	96.60 96.40	6.9	2.5 2.5	1.8
HKLR HY/2011/0 HKLR HY/2011/0	3 2024-11-29	Mid-Ebb Mid-Ebb	Fine Fine	IS(Mf)9 IS(Mf)9	11:45:02 11:44:46	2.5 2.5	Bottom Bottom	3	2	25.80 25.76	8.08 8.08	29.63 29.63	96.00 95.70	6.8	2.9 2.9	2.3 1.9
HKLR HY/2011/0 HKLR HY/2011/0 HKLR HY/2011/0	3 2024-11-29	Mid-Ebb Mid-Ebb Mid-Ebb	Fine Fine Fine	IS10(N) IS10(N) IS10(N)	11:36:27 11:37:08 11:36:52	1.0 1.0 5.4	Surface Surface Middle	1 1 2	2	25.74 25.75 25.66	8.08 8.09 8.06	29.29 29.32 29.97	94.70 94.90 92.00	6.8 6.8 6.6	2.6 2.6 3.0	1.7 2.3 2.2
HKLR HY/2011/0	3 2024-11-29 3 2024-11-29	Mid-Ebb Mid-Ebb	Fine Fine	IS10(N) IS10(N)	11:36:12 11:36:41	5.4 9.8	Middle Bottom	2 3	2	25.66 25.68	8.07 8.06	29.95 30.01	92.20 92.00	6.6 6.6	3.0 3.3	1.7 2.1
HKLR HY/2011/0	3 2024-11-29	Mid-Ebb Mid-Ebb Mid-Ebb	Fine Fine	IS10(N) SR3(N)	11:36:02 12:25:48	9.8	Bottom Surface	3	1	25.67 25.80	8.07 8.10	30.02 29.62	92.00 95.00	6.6	3.3 2.8	1.9
HKLR HY/2011/0 HKLR HY/2011/0 HKLR HY/2011/0	3 2024-11-29	Mid-Ebb Mid-Ebb	Fine Fine Fine	SR3(N) SR3(N) SR3(N)	12:26:03 12:25:55 12:25:39	1.0 2.3 2.3	Surface Bottom Bottom	3 3	2 1 2	25.81 25.79 25.76	8.10 8.10 8.09	29.61 29.69 29.71	95.90 95.00 94.10	6.8 6.7	2.7 3.1 3.2	1.9 1.7 1.5
HKLR HY/2011/0	3 2024-11-29 3 2024-11-29	Mid-Ebb Mid-Ebb	Fine Fine	SR4(N3) SR4(N3)	11:30:00 11:29:40	1.0 1.0	Surface Surface	1 1	1 2	25.82 25.79	8.08 8.08	29.52 29.52	96.00 96.30	6.8 6.8	2.3 2.3	1.5 1.6
HKLR HY/2011/0 HKLR HY/2011/0 HKLR HY/2011/0	3 2024-11-29	Mid-Ebb Mid-Ebb Mid-Ebb	Fine Fine Fine	SR4(N3) SR4(N3) SR5(N)	11:29:50 11:29:28 11:47:59	2.9 2.9 1.0	Bottom Bottom Surface	3 3 1	1 2 1	25.75 25.73 25.73	8.06 8.07 8.08	29.71 29.75 29.34	95.80 96.10 92.80	6.8 6.8 6.6	2.6 2.5 2.7	1.6 1.6 2.0
HKLR HY/2011/0 HKLR HY/2011/0	3 2024-11-29	Mid-Ebb Mid-Ebb	Fine Fine	SR5(N) SR5(N)	11:47:15 11:47:44	1.0	Surface Middle	1 2	2	25.74 25.67	8.08 8.06	29.34 29.92	92.90 91.10	6.7	2.6 2.9	1.8
HKLR HY/2011/0 HKLR HY/2011/0	3 2024-11-29	Mid-Ebb Mid-Ebb	Fine Fine	SR5(N) SR5(N)	11:47:03 11:47:34	4.6 8.2	Middle Bottom	2 3	2	25.68 25.67	8.06 8.05	29.92 30.04	91.30 91.20	6.5 6.5	3.0 3.3	1.8 1.8
HKLR HY/2011/0 HKLR HY/2011/0 HKLR HY/2011/0	3 2024-11-29	Mid-Ebb Mid-Ebb Mid-Ebb	Fine Fine Fine	SR5(N) SR10A(N) SR10A(N)	11:46:51 10:41:37 10:40:54	8.2 1.0 1.0	Surface Surface	3 1 1	1 2	25.65 25.82 25.84	8.06 8.06	30.06 29.64 29.61	91.50 92.00 92.30	6.5 6.6 6.6	3.2 2.2 2.3	2.0 2.1 1.7
HKLR HY/2011/0	3 2024-11-29	Mid-Ebb Mid-Ebb	Fine Fine	SR10A(N) SR10A(N)	10:40:36 10:41:21	6.5	Middle Middle	2 2	1 2	25.71 25.70	8.04 8.04	30.29 30.29	90.30 89.70	6.4	2.4 2.4	1.8
HKLR HY/2011/0	3 2024-11-29	Mid-Ebb Mid-Ebb	Fine Fine	SR10A(N) SR10A(N)	10:41:10	12.0	Bottom	3	2	25.74 25.72	8.04 8.04	30.39 30.37	90.10	6.4	2.8	1.8
HKLR HY/2011/0 HKLR HY/2011/0 HKLR HY/2011/0	3 2024-11-29	Mid-Ebb Mid-Ebb Mid-Ebb	Fine Fine Fine	SR10B(N2) SR10B(N2) SR10B(N2)	10:30:35 10:29:55 10:29:38	1.0 1.0 3.7	Surface Surface Middle	1 1 2	1 2 1	25.85 25.85 25.76	8.05 8.04 8.03	29.64 29.63 30.14	96.80 96.80 93.40	6.9 6.9 6.7	2.4 2.4 2.6	1.1 1.6 1.2
HKLR HY/2011/0 HKLR HY/2011/0	3 2024-11-29 3 2024-11-29	Mid-Ebb Mid-Ebb	Fine Fine	SR10B(N2) SR10B(N2)	10:30:21 10:29:26	3.7 6.4	Middle Bottom	2 3	2	25.77 25.60	8.04 8.02	30.08 30.32	91.80 91.50	6.5 6.5	2.6 2.8	1.8 1.9
HKLR HY/2011/0 HKLR HY/2011/0 HKLR HY/2011/0	3 2024-11-29	Mid-Ebb Mid-Ebb Mid-Ebb	Fine Fine Fine	SR10B(N2) CS2(A) CS2(A)	10:30:10 12:40:04 12:39:28	6.4 1.0 1.0	Surface Surface	3 1 1	2 1 2	25.75 25.70 25.70	8.04 8.09 8.10	30.31 29.28 29.32	91.40 94.40 94.30	6.5 6.8 6.8	2.8 2.9 2.9	1.9 2.2 1.9
HKLR HY/2011/0 HKLR HY/2011/0	3 2024-11-29 3 2024-11-29	Mid-Ebb Mid-Ebb	Fine Fine	CS2(A) CS2(A)	12:39:52 12:39:16	3.3 3.3	Middle Middle	2 2	1 2	25.65 25.66	8.09 8.10	29.81 29.80	92.60 92.20	6.6 6.6	3.1 3.2	1.8
HKLR HY/2011/0 HKLR HY/2011/0	3 2024-11-29 3 2024-11-29	Mid-Ebb Mid-Ebb	Fine Fine	CS2(A) CS2(A)	12:39:41	5.6 5.6	Bottom Bottom	3 3 1	2	25.65 25.64 25.82	8.09 8.09	30.00 30.00	91.80 91.90	6.6 6.6	3.6 3.4	1.9 1.8
HKLR HY/2011/0 HKLR HY/2011/0 HKLR HY/2011/0	3 2024-11-29	Mid-Ebb Mid-Ebb Mid-Ebb	Fine Fine Fine	CS(Mf)5 CS(Mf)5 CS(Mf)5	10:39:03 10:39:48 10:38:48	1.0 1.0 6.2	Surface Surface Middle	1 2	1 2 1	25.82 25.83 25.65	8.07 8.07 8.04	29.63 29.62 30.15	96.70 96.80 94.80	6.9 6.9 6.7	2.6 2.4 2.8	1.6 1.8 1.7
HKLR HY/2011/0	3 2024-11-29 3 2024-11-29	Mid-Ebb Mid-Ebb	Fine Fine	CS(Mf)5 CS(Mf)5	10:39:31 10:38:38	6.2 11.4	Middle Bottom	2	2	25.64 25.66	8.05 8.04	30.16 30.15	94.30 93.80	6.7 6.7	2.8 2.9	1.6 1.2
HKLR HY/2011/0 HKLR HY/2011/0 HKLR HY/2011/0	3 2024-11-29	Mid-Flood Mid-Flood	Fine Fine Fine	CS(Mf)5 IS5 IS5	10:39:19 16:04:38 16:05:15	11.4 1.0 1.0	Surface Surface	3 1 1	2 1 2	25.64 25.95 25.96	8.05 8.08 8.07	30.19 29.33 29.32	93.30 97.40 97.70	7.0 7.1	3.0 2.8 2.9	1.5 2.6 1.6
HKLR HY/2011/0 HKLR HY/2011/0	3 2024-11-29	Mid-Flood Mid-Flood	Fine Fine	ISS ISS	16:04:25 16:05:02	4.2 4.2	Middle Middle	2 2	1 2	25.96 25.82 25.82	8.06 8.06	29.75 29.74	96.30 96.40	7.0 7.0	3.2 3.2	1.6
HKLR HY/2011/0 HKLR HY/2011/0	3 2024-11-29 3 2024-11-29	Mid-Flood Mid-Flood	Fine Fine	ISS ISS	16:04:17 16:04:52	7.4 7.4	Bottom Bottom	3	1 2	25.81 25.82	8.05 8.06	29.80 29.78	96.00 96.20	6.9 7.0	3.2 3.3	1.7
HKLR HY/2011/0 HKLR HY/2011/0 HKLR HY/2011/0	3 2024-11-29	Mid-Flood Mid-Flood Mid-Flood	Fine Fine Fine	IS(Mf)6 IS(Mf)6 IS(Mf)6	16:14:37 16:14:19 16:14:28	1.0 1.0 2.2	Surface Surface Bottom	1 1 3	1 2 1	25.98 25.98 25.96	8.08 8.08 8.08	29.32 29.30 29.39	100.70 99.80 99.00	7.3 7.2 7.2	3.0 2.9 3.4	1.7 2.5 1.4
HKLR HY/2011/0	3 2024-11-29 3 2024-11-29	Mid-Flood Mid-Flood	Fine Fine	IS(Mf)6 IS7	16:14:09 16:24:09	2.2 1.0	Bottom Surface	3 1	2	25.93 25.99	8.09 8.08	29.39 29.34	97.90 99.70	7.1 7.2	3.5 2.5	1.6 1.6
HKLR HY/2011/0 HKLR HY/2011/0	3 2024-11-29 3 2024-11-29	Mid-Flood Mid-Flood	Fine Fine Fine	IS7 IS7 IS7	16:23:52 16:23:59	1.0 2.3	Surface Bottom	1 3 3	2 1 2	25.98 25.96 25.93	8.09 8.09	29.35 29.41	99.40 99.00	7.2 7.1	2.7 2.9 2.9	1.4 1.0 1.7
HKLR HY/2011/0 HKLR HY/2011/0 HKLR HY/2011/0	3 2024-11-29	Mid-Flood Mid-Flood Mid-Flood	Fine Fine Fine	IS8(N) IS8(N)	16:23:44 16:57:08 16:57:26	2.3 1.0 1.0	Surface Surface	1 1	1 2	25.93 25.99 26.00	8.09 8.06 8.07	29.44 29.31 29.29	98.70 97.40 97.90	7.1 7.0 7.1	2.9 2.9 2.7	1.7 1.0 1.5
HKLR HY/2011/0	3 2024-11-29 3 2024-11-29	Mid-Flood Mid-Flood	Fine Fine	IS8(N) IS8(N)	16:57:17 16:56:58	2.9 2.9	Bottom Bottom	3 3	1 2	25.96 25.93	8.05 8.05	29.39 29.43	97.40 96.90	7.0 7.0	3.1 3.2	1.3 1.5
HKLR HY/2011/0 HKLR HY/2011/0 HKLR HY/2011/0	3 2024-11-29	Mid-Flood Mid-Flood Mid-Flood	Fine Fine Fine	IS(Mf)9 IS(Mf)9 IS(Mf)9	16:34:29 16:34:10 16:34:19	1.0 1.0 2.5	Surface Surface Bottom	1 1 3	1 2 1	25.98 25.98 25.95	8.08 8.08 8.08	29.34 29.34 29.45	99.10 98.80 98.70	7.2 7.1 7.1	2.8 2.9 3.1	1.4 1.0 1.6
HKLR HY/2011/0 HKLR HY/2011/0	3 2024-11-29	Mid-Flood Mid-Flood Mid-Flood	Fine Fine	IS(Mf)9 IS(Mf)9 IS10(N)	16:34:19 16:34:01 17:03:09	2.5 2.5 1.0	Bottom Bottom Surface	3 3	2	25.95 25.93 25.93	8.08 8.07 8.07	29.45 29.44 29.06	98.50 94.10	7.1 7.1 6.7	3.1 3.0 2.9	1.5 1.7 1.7
HKLR HY/2011/0		Mid-Flood	Fine	IS10(N)	17:02:28	1.0	Surface	1	2	25.91	8.08	29.08	93.60	6.7	3.0	2.0

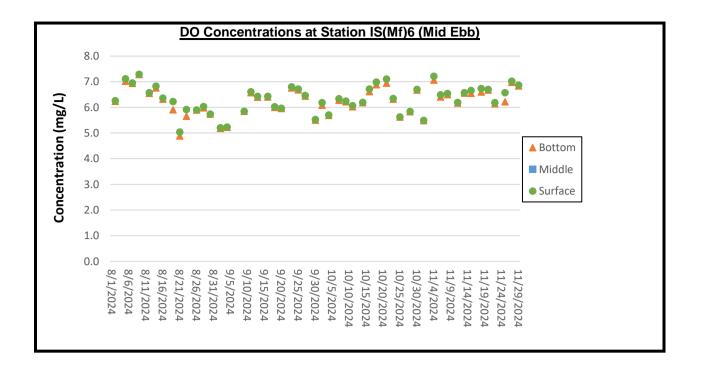
Project	Works	Date (yyyy-mm-dd)	Tide	Weather Condition	Station	Time	Depth, m	Level	Level Code	Replicate	Temperature, °C	pН	Salinity, ppt	DO, %	DO, mg/L	Turbidity, NTU	SS, mg/L
HKLR	HY/2011/03	2024-11-29	Mid-Flood	Fine	IS10(N)	17:02:54	5.3	Middle	2	1	25.72	8.06	29.88	92.10	6.6	3.2	1.2
HKLR	HY/2011/03	2024-11-29	Mid-Flood	Fine	IS10(N)	17:02:16	5.3	Middle	2	2	25.71	8.07	29.87	92.00	6.6	3.2	1.8
HKLR	HY/2011/03	2024-11-29	Mid-Flood	Fine	IS10(N)	17:02:45	9.6	Bottom	3	1	25.74	8.06	29.97	91.80	6.5	3.4	1.7
HKLR	HY/2011/03	2024-11-29	Mid-Flood	Fine	IS10(N)	17:02:06	9.6	Bottom	3	2	25.72	8.06	29.98	92.10	6.6	3.3	1.8
HKLR	HY/2011/03	2024-11-29	Mid-Flood	Fine	SR3(N)	15:50:05	1.0	Surface	1	1	25.96	8.07	29.42	99.70	7.2	3.0	1.5
HKLR	HY/2011/03	2024-11-29	Mid-Flood	Fine	SR3(N)	15:49:48	1.0	Surface	1	2	25.96	8.07	29.41	98.70	7.1	3.0	1.9
HKLR	HY/2011/03	2024-11-29	Mid-Flood	Fine	SR3(N)	15:49:38	2.3	Bottom	3	1	25.93	8.07	29.48	97.20	7.0	3.2	1.8
HKLR	HY/2011/03	2024-11-29	Mid-Flood	Fine	SR3(N)	15:49:54	2.3	Bottom	3	2	25.94	8.07	29.46	98.10	7.1	3.1	2.1
HKLR	HY/2011/03	2024-11-29	Mid-Flood	Fine	SR4(N3)	16:48:05	1.0	Surface	1	1	25.98	8.06	29.33	97.50	7.0	2.5	1.3
HKLR	HY/2011/03	2024-11-29	Mid-Flood	Fine	SR4(N3)	16:47:48	1.0	Surface	1	2	25.99	8.06	29.31	97.20	7.0	2.6	1.4
HKLR	HY/2011/03	2024-11-29	Mid-Flood	Fine	SR4(N3)	16:47:58	2.8	Bottom	3	1	25.96	8.05	29.42	96.80	7.0	2.8	1.4
HKLR	HY/2011/03	2024-11-29	Mid-Flood	Fine	SR4(N3)	16:47:39	2.8	Bottom	3	2	25.72	8.05	29.42	96.30	6.9	2.9	1.2
HKLR	HY/2011/03	2024-11-29	Mid-Flood	Fine	SR5(N)	16:51:38	1.0	Surface	1	1	25.91	8.08	29.04	94.80	6.8	2.7	1.6
HKLR	HY/2011/03	2024-11-29	Mid-Flood	Fine	SR5(N)	16:50:57	1.0	Surface	1	2	25.87	8.09	29.07	94.20	6.7	2.7	1.6
HKLR	HY/2011/03	2024-11-29	Mid-Flood	Fine	SR5(N)	16:51:26	4.6	Middle	2	1	25.74	8.07	29.78	92.10	6.6	2.8	1.2
HKLR	HY/2011/03	2024-11-29	Mid-Flood	Fine	SR5(N)	16:50:45	4.6	Middle	2	2	25.74	8.08	29.78	91.80	6.6	2.9	1.4
HKLR	HY/2011/03	2024-11-29	Mid-Flood	Fine	SR5(N)	16:50:34	8.2	Bottom	3	1	25.71	8.08	30.03	91.70	6.5	3.3	1.1
HKLR	HY/2011/03	2024-11-29	Mid-Flood	Fine	SR5(N)	16:51:14	8.2	Bottom	3	2	25.72	8.06	30.04	92.10	6.6	3.4	1.8
HKLR	HY/2011/03	2024-11-29	Mid-Flood	Fine	SR10A(N)	17:51:27	1.0	Surface	1	1	25.83	8.08	29.99	94.30	6.7	2.4	1.6
HKLR	HY/2011/03	2024-11-29	Mid-Flood	Fine	SR10A(N)	17:50:40	1.0	Surface	1	2	25.86	8.09	29.98	94.30	6.7	2.4	1.6
HKLR	HY/2011/03	2024-11-29	Mid-Flood	Fine	SR10A(N)	17:50:22	6.5	Middle	2	1	25.71	8.09	30.67	91.60	6.5	2.8	1.3
HKLR	HY/2011/03	2024-11-29	Mid-Flood	Fine	SR10A(N)	17:51:08	6.5	Middle	2	2	25.71	8.07	30.65	90.90	6.4	2.8	1.9
HKLR	HY/2011/03	2024-11-29	Mid-Flood	Fine	SR10A(N)	17:50:11	11.9	Bottom	3	1	25.72	8.09	30.69	91.40	6.5	2.9	1.8
HKLR	HY/2011/03	2024-11-29	Mid-Flood	Fine	SR10A(N)	17:50:57	11.9	Bottom	3	2	25.73	8.08	30.65	91.10	6.5	2.9	2.0
HKLR	HY/2011/03	2024-11-29	Mid-Flood	Fine	SR10B(N2)	18:00:55	1.0	Surface	1	1	25.85	8.08	30.00	92.50	6.6	2.3	2.0
HKLR	HY/2011/03	2024-11-29	Mid-Flood	Fine	SR10B(N2)	18:01:32	1.0	Surface	1	2	25.85	8.08	30.05	92.60	6.6	2.3	1.1
HKLR	HY/2011/03	2024-11-29	Mid-Flood	Fine	SR10B(N2)	18:00:43	3.7	Middle	2	1	25.77	8.08	30.47	91.00	6.5	2.7	1.6
HKLR	HY/2011/03	2024-11-29	Mid-Flood	Fine	SR10B(N2)	18:01:20	3.7	Middle	2	2	25.77	8.07	30.47	91.00	6.5	2.7	1.8
HKLR	HY/2011/03	2024-11-29	Mid-Flood	Fine	SR10B(N2)	18:00:33	6.4	Bottom	3	1	25.74	8.07	30.60	90.90	6.4	2.9	1.9
HKLR	HY/2011/03	2024-11-29	Mid-Flood	Fine	SR10B(N2)	18:01:08	6.4	Bottom	3	2	25.77	8.07	30.56	90.80	6.4	2.9	1.8
HKLR	HY/2011/03	2024-11-29	Mid-Flood	Fine	CS2(A)	15:52:49	1.0	Surface	1	1	25.77	8.08	29.27	97.70	7.0	2.7	1.6
HKLR	HY/2011/03	2024-11-29	Mid-Flood	Fine	CS2(A)	15:53:22	1.0	Surface	1	2	25.79	8.09	29.19	97.30	7.0	2.6	2.0
HKLR	HY/2011/03	2024-11-29	Mid-Flood	Fine	CS2(A)	15:52:39	3.4	Middle	2	1	25.66	8.08	29.93	94.40	6.8	3.0	2.3
HKLR	HY/2011/03	2024-11-29	Mid-Flood	Fine	CS2(A)	15:53:12	3.4	Middle	2	2	25.68	8.08	29.94	94.50	6.8	2.9	2.0
HKLR	HY/2011/03	2024-11-29	Mid-Flood	Fine	CS2(A)	15:52:28	5.7	Bottom	3	1	25.65	8.08	30.18	93.60	6.7	3.3	1.4
HKLR	HY/2011/03	2024-11-29	Mid-Flood	Fine	CS2(A)	15:53:02	5.7	Bottom	3	2	25.66	8.07	30.16	94.10	6.7	3.4	2.1
HKLR	HY/2011/03	2024-11-29	Mid-Flood	Fine	CS(Mf)5	17:43:27	1	Surface	1	1	26.02	8.08	29.55	94.40	6.8	2.5	2.0
HKLR	HY/2011/03	2024-11-29	Mid-Flood	Fine	CS(Mf)5	17:42:49	1	Surface	1	2	26.02	8.07	29.55	93.90	6.8	2.5	1.6
HKLR	HY/2011/03	2024-11-29	Mid-Flood	Fine	CS(Mf)5	17:42:34	6.3	Middle	2	1	25.74	8.02	30.25	91.90	6.6	2.7	1.5
HKLR	HY/2011/03	2024-11-29	Mid-Flood	Fine	CS(Mf)5	17:43:13	6.3	Middle	2	2	25.73	8.02	30.25	91.90	6.6	2.7	2.0
HKLR	HY/2011/03	2024-11-29	Mid-Flood	Fine	CS(Mf)5	17:43:04	11.6	Bottom	3	1	25.74	8.02	29.71	91.40	6.6	2.9	1.4
HKLR	HY/2011/03	2024-11-29	Mid-Flood	Fine	CS(Mf)5	17:42:24	11.6	Bottom	3	2	25.73	8.02	30.26	91.40	6.6	2.9	1.6



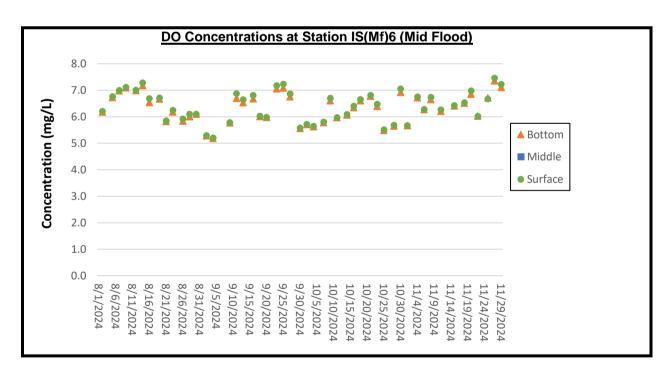
1. No. 8 Storm Signal was in force on 6 September 2024, the water quality monitoring was cancelled due to safety reasons and no subsitute monitoring to be conducted.



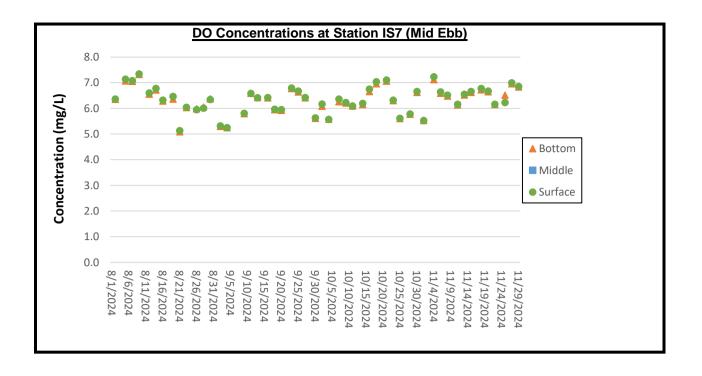
- 1. No. 8 Storm Signal was in force on 6 September 2024, the water quality monitoring was cancelled due to safety reasons and no subsitute monitoring to be conducted.
- 2. No. 3 Strong Wind Signal was issued at 14:40 on 13 November 2024, the water quality montoring for mid-flood tide (17:00) was cancelled due to safety reasons and no substitute monitoring to be conducted.



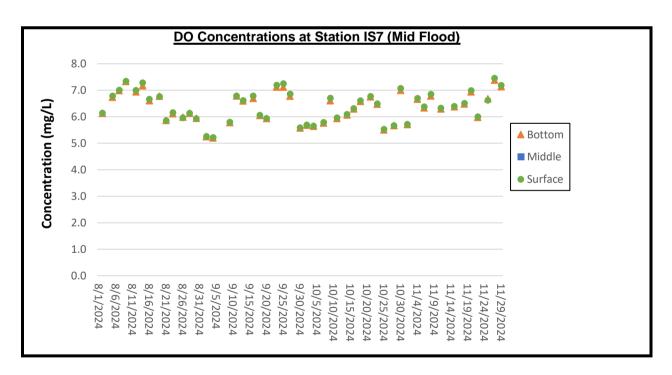
1. No. 8 Storm Signal was in force on 6 September 2024, the water quality monitoring was cancelled due to safety reasons and no substitute monitoring to be conducted.



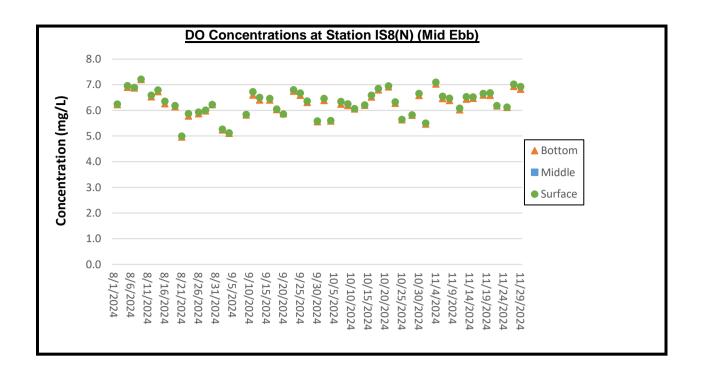
- 1. No. 8 Storm Signal was in force on 6 September 2024, the water quality monitoring was cancelled due to safety reasons and no subsitute monitoring to be conducted.
- 2. No. 3 Strong Wind Signal was issued at 14:40 on 13 November 2024, the water quality montoring for mid-flood tide (17:00) was cancelled due to safety reasons and no substitute monitoring to be conducted.



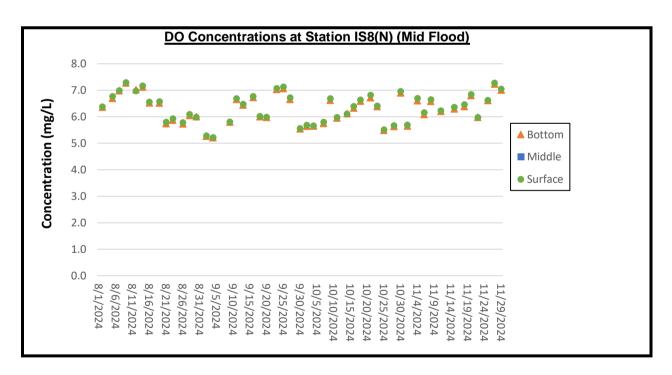
1. No. 8 Storm Signal was in force on 6 September 2024, the water quality monitoring was cancelled due to safety reasons and no subsitute monitoring to be conducted.



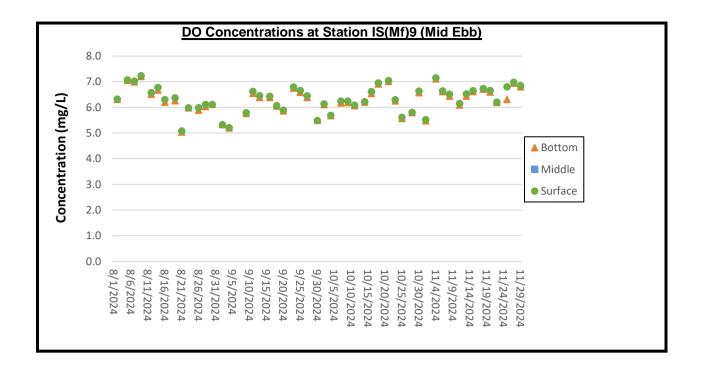
- 1. No. 8 Storm Signal was in force on 6 September 2024, the water quality monitoring was cancelled due to safety reasons and no subsitute monitoring to be conducted.
- 2. No. 3 Strong Wind Signal was issued at 14:40 on 13 November 2024, the water quality montoring for mid-flood tide (17:00) was cancelled due to safety reasons and no substitute monitoring to be conducted.



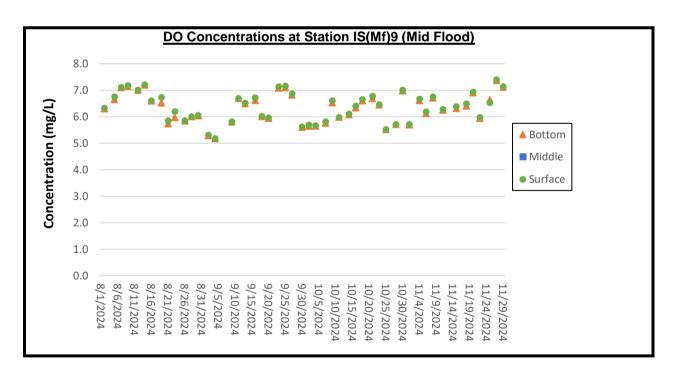
1. No. 8 Storm Signal was in force on 6 September 2024, the water quality monitoring was cancelled due to safety reasons and no subsitute monitoring to be conducted.



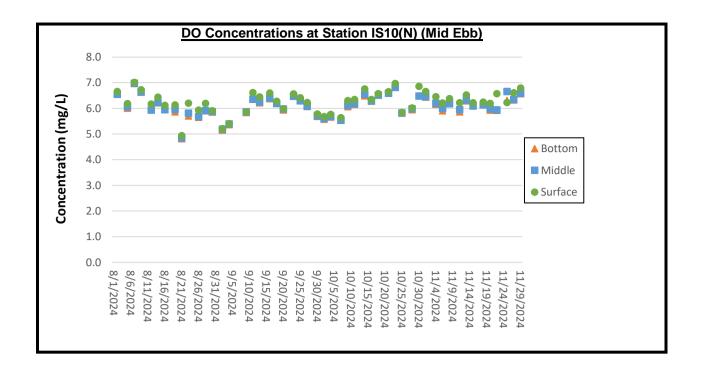
- 1. No. 8 Storm Signal was in force on 6 September 2024, the water quality monitoring was cancelled due to safety reasons and no subsitute monitoring to be conducted.
- 2. No. 3 Strong Wind Signal was issued at 14:40 on 13 November 2024, the water quality montoring for mid-flood tide (17:00) was cancelled due to safety reasons and no substitute monitoring to be conducted.



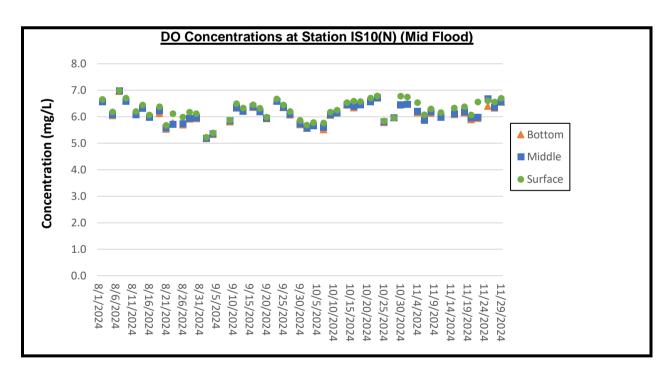
1. No. 8 Storm Signal was in force on 6 September 2024, the water quality monitoring was cancelled due to safety reasons and no substitute monitoring to be conducted.



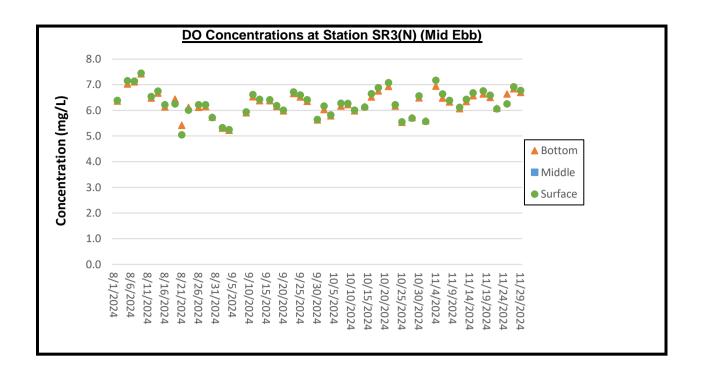
- 1. No. 8 Storm Signal was in force on 6 September 2024, the water quality monitoring was cancelled due to safety reasons and no subsitute monitoring to be conducted.
- 2. No. 3 Strong Wind Signal was issued at 14:40 on 13 November 2024, the water quality montoring for mid-flood tide (17:00) was cancelled due to safety reasons and no substitute monitoring to be conducted.



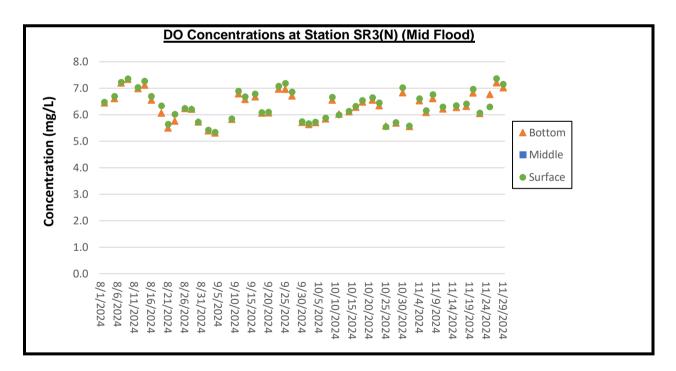
1. No. 8 Storm Signal was in force on 6 September 2024, the water quality monitoring was cancelled due to safety reasons and no subsitute monitoring to be conducted.



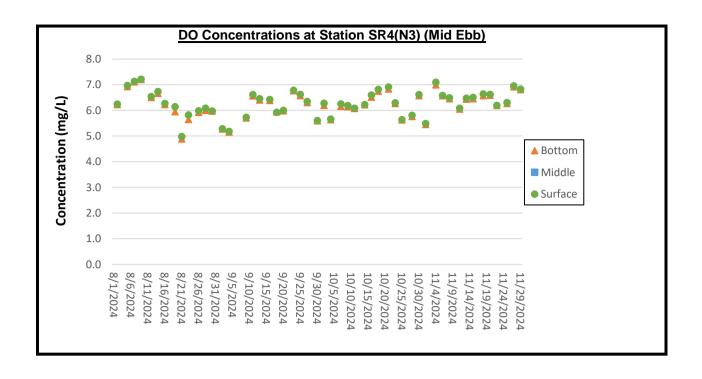
- 1. No. 8 Storm Signal was in force on 6 September 2024, the water quality monitoring was cancelled due to safety reasons and no substitute monitoring to be conducted.
- 2. No. 3 Strong Wind Signal was issued at 14:40 on 13 November 2024, the water quality montoring for mid-flood tide (17:00) was cancelled due to safety reasons and no substitute monitoring to be conducted.



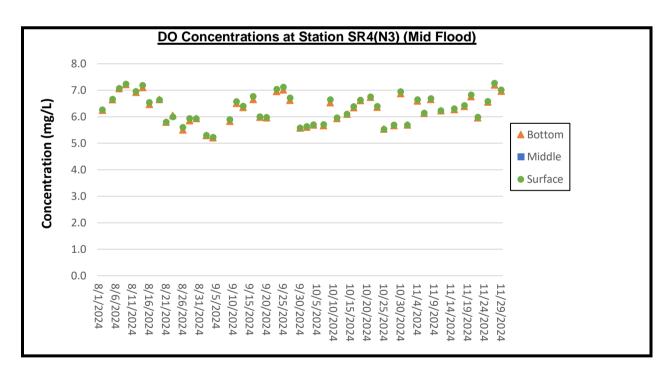
1. No. 8 Storm Signal was in force on 6 September 2024, the water quality monitoring was cancelled due to safety reasons and no substitute monitoring to be conducted.



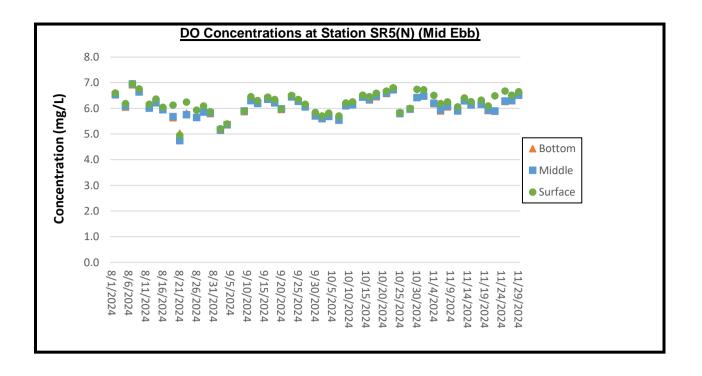
- 1. No. 8 Storm Signal was in force on 6 September 2024, the water quality monitoring was cancelled due to safety reasons and no subsitute monitoring to be conducted.
- 2. No. 3 Strong Wind Signal was issued at 14:40 on 13 November 2024, the water quality montoring for mid-flood tide (17:00) was cancelled due to safety reasons and no substitute monitoring to be conducted.



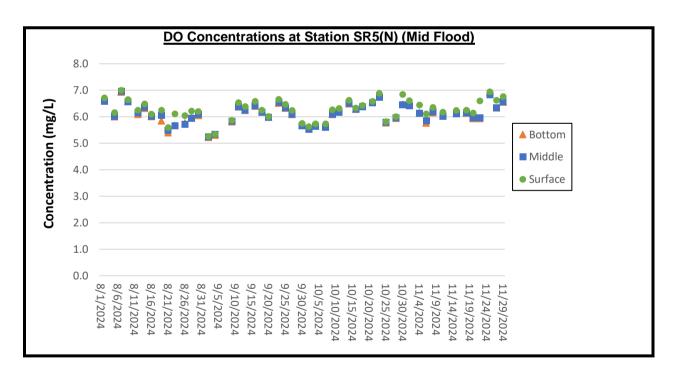
1. No. 8 Storm Signal was in force on 6 September 2024, the water quality monitoring was cancelled due to safety reasons and no substitute monitoring to be conducted.



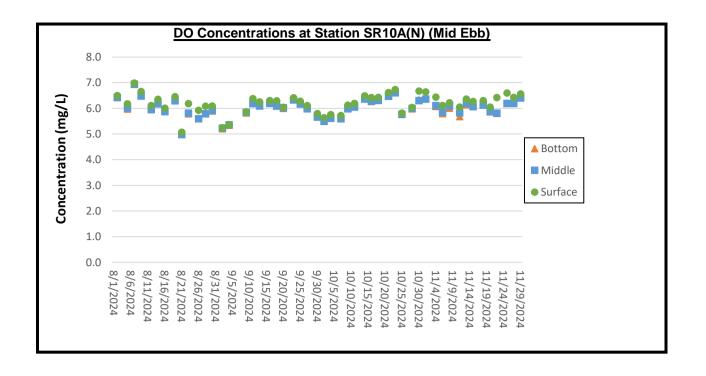
- 1. No. 8 Storm Signal was in force on 6 September 2024, the water quality monitoring was cancelled due to safety reasons and no subsitute monitoring to be conducted.
- 2. No. 3 Strong Wind Signal was issued at 14:40 on 13 November 2024, the water quality montoring for mid-flood tide (17:00) was cancelled due to safety reasons and no substitute monitoring to be conducted.



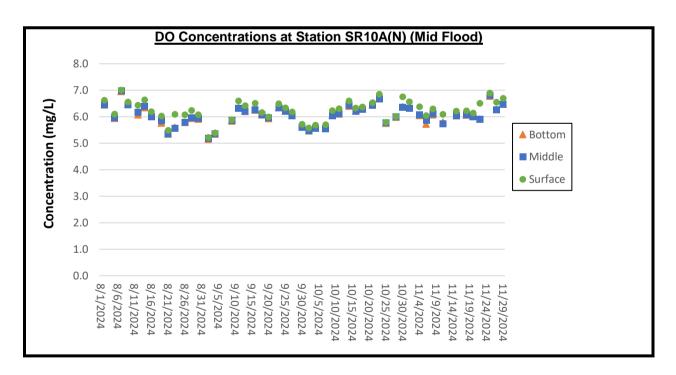
1. No. 8 Storm Signal was in force on 6 September 2024, the water quality monitoring was cancelled due to safety reasons and no subsitute monitoring to be conducted.



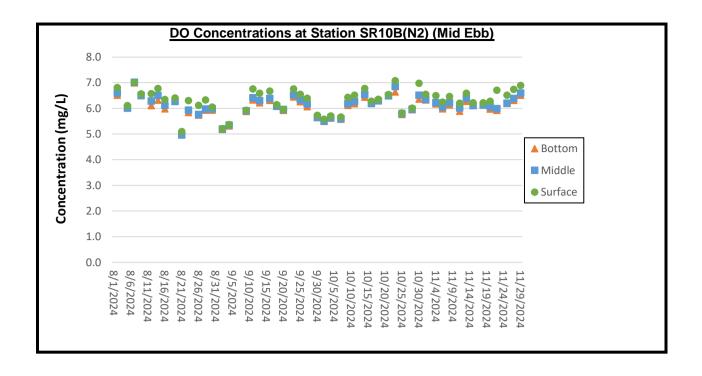
- 1. No. 8 Storm Signal was in force on 6 September 2024, the water quality monitoring was cancelled due to safety reasons and no subsitute monitoring to be conducted.
- 2. No. 3 Strong Wind Signal was issued at 14:40 on 13 November 2024, the water quality montoring for mid-flood tide (17:00) was cancelled due to safety reasons and no substitute monitoring to be conducted.



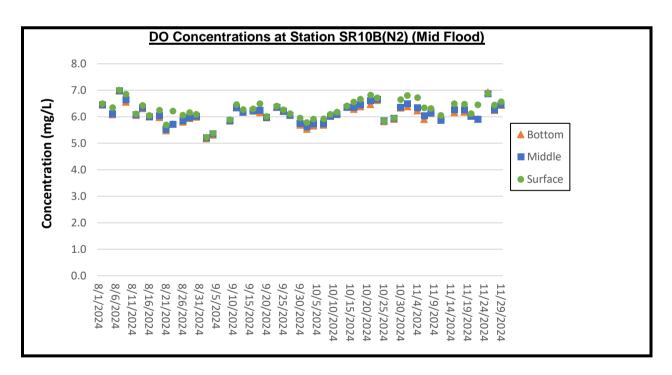
1. No. 8 Storm Signal was in force on 6 September 2024, the water quality monitoring was cancelled due to safety reasons and no subsitute monitoring to be conducted.



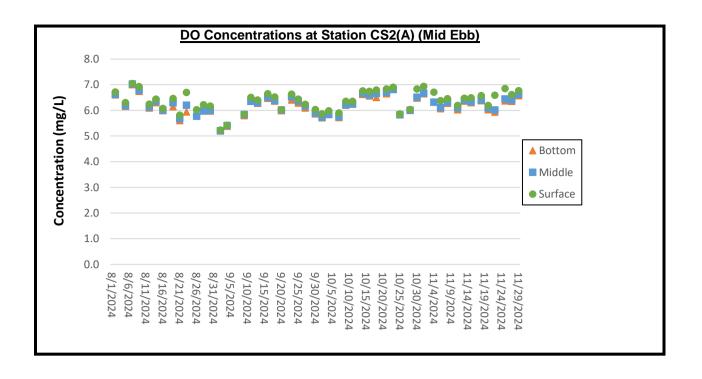
- 1. No. 8 Storm Signal was in force on 6 September 2024, the water quality monitoring was cancelled due to safety reasons and no subsitute monitoring to be conducted.
- 2. No. 3 Strong Wind Signal was issued at 14:40 on 13 November 2024, the water quality montoring for mid-flood tide (17:00) was cancelled due to safety reasons and no substitute monitoring to be conducted.



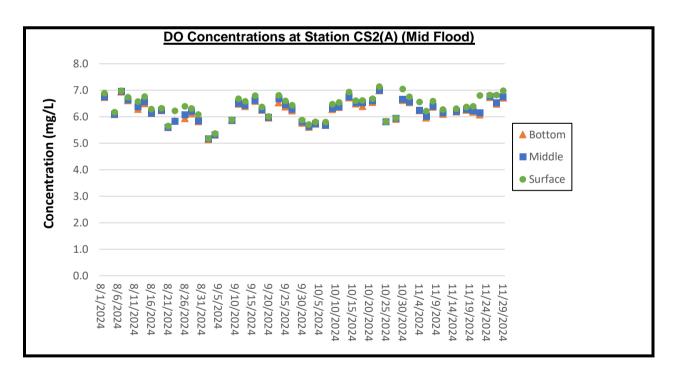
1. No. 8 Storm Signal was in force on 6 September 2024, the water quality monitoring was cancelled due to safety reasons and no subsitute monitoring to be conducted.



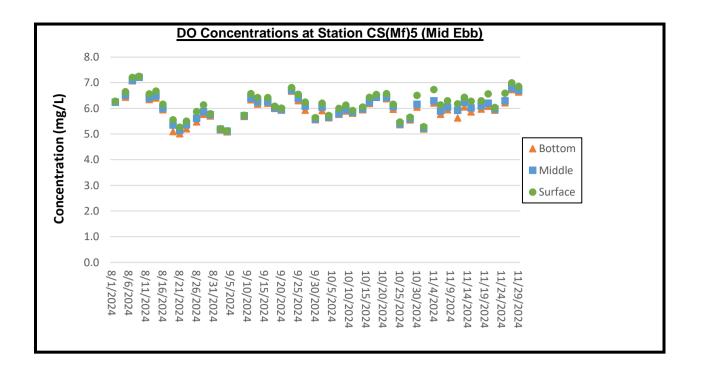
- 1. No. 8 Storm Signal was in force on 6 September 2024, the water quality monitoring was cancelled due to safety reasons and no subsitute monitoring to be conducted.
- 2. No. 3 Strong Wind Signal was issued at 14:40 on 13 November 2024, the water quality montoring for mid-flood tide (17:00) was cancelled due to safety reasons and no substitute monitoring to be conducted.



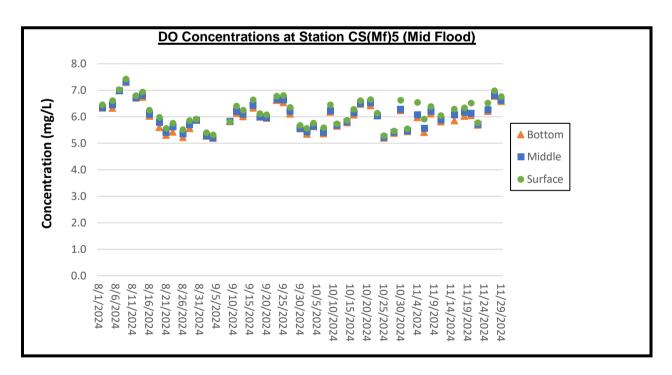
1. No. 8 Storm Signal was in force on 6 September 2024, the water quality monitoring was cancelled due to safety reasons and no subsitute monitoring to be conducted.



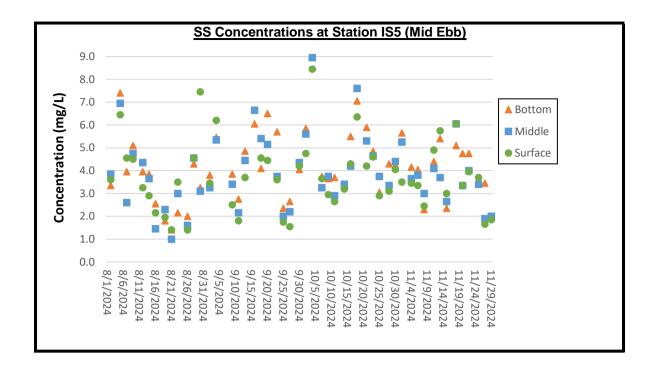
- 1. No. 8 Storm Signal was in force on 6 September 2024, the water quality monitoring was cancelled due to safety reasons and no subsitute monitoring to be conducted.
- 2. No. 3 Strong Wind Signal was issued at 14:40 on 13 November 2024, the water quality montoring for mid-flood tide (17:00) was cancelled due to safety reasons and no substitute monitoring to be conducted.



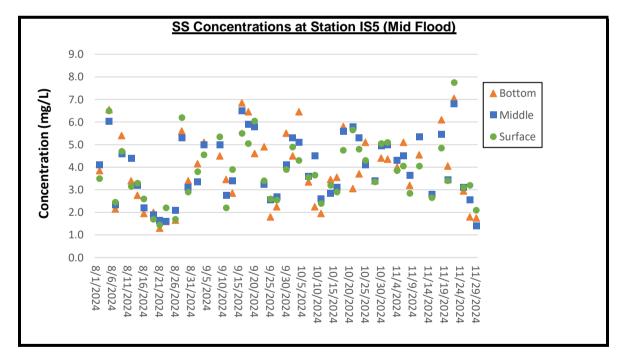
1. No. 8 Storm Signal was in force on 6 September 2024, the water quality monitoring was cancelled due to safety reasons and no subsitute monitoring to be conducted.



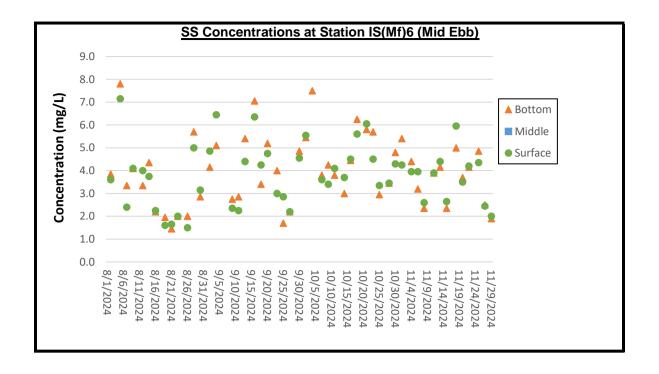
- 1. No. 8 Storm Signal was in force on 6 September 2024, the water quality monitoring was cancelled due to safety reasons and no subsitute monitoring to be conducted.
- 2. No. 3 Strong Wind Signal was issued at 14:40 on 13 November 2024, the water quality montoring for mid-flood tide (17:00) was cancelled due to safety reasons and no substitute monitoring to be conducted.



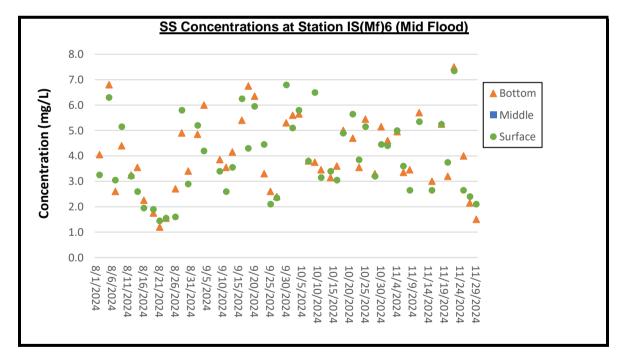
1. No. 8 Storm Signal was in force on 6 September 2024, the water quality monitoring was cancelled due to safety reasons and no subsitute monitoring to be conducted.



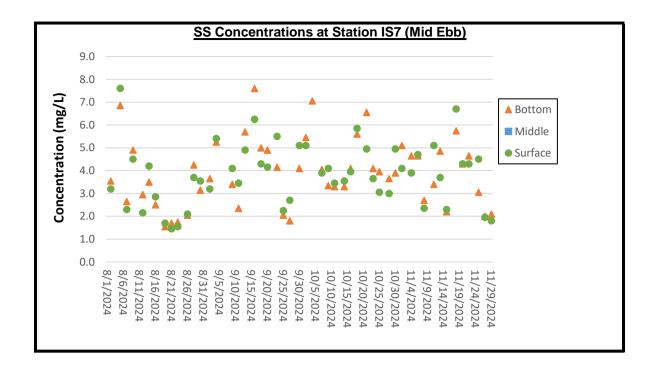
- 1. No. 8 Storm Signal was in force on 6 September 2024, the water quality monitoring was cancelled due to safety reasons and no subsitute monitoring to be conducted.
- 2. No. 3 Strong Wind Signal was issued at 14:40 on 13 November 2024, the water quality montoring for mid-flood tide (17:00) was cancelled due to safety reasons and no substitute monitoring to be conducted.



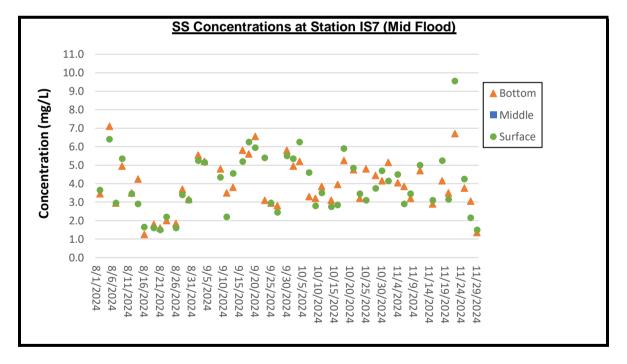
1. No. 8 Storm Signal was in force on 6 September 2024, the water quality monitoring was cancelled due to safety reasons and no subsitute monitoring to be conducted.



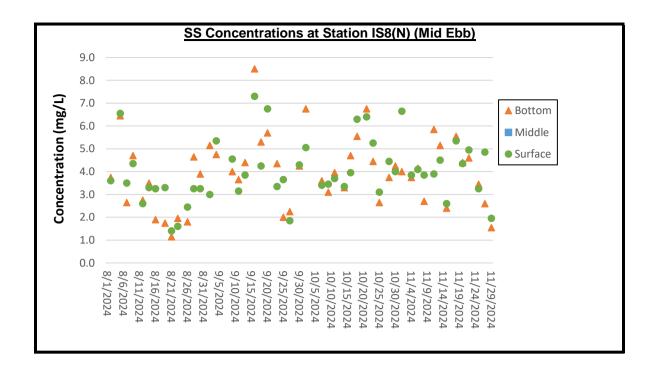
- 1. No. 8 Storm Signal was in force on 6 September 2024, the water quality monitoring was cancelled due to safety reasons and no subsitute monitoring to be conducted.
- 2. No. 3 Strong Wind Signal was issued at 14:40 on 13 November 2024, the water quality montoring for mid-flood tide (17:00) was cancelled due to safety reasons and no substitute monitoring to be conducted.



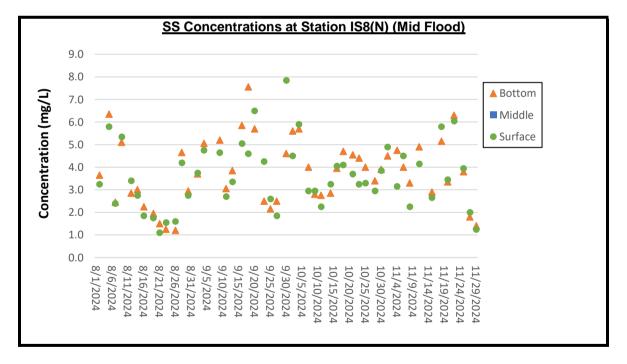
1. No. 8 Storm Signal was in force on 6 September 2024, the water quality monitoring was cancelled due to safety reasons and no subsitute monitoring to be conducted.



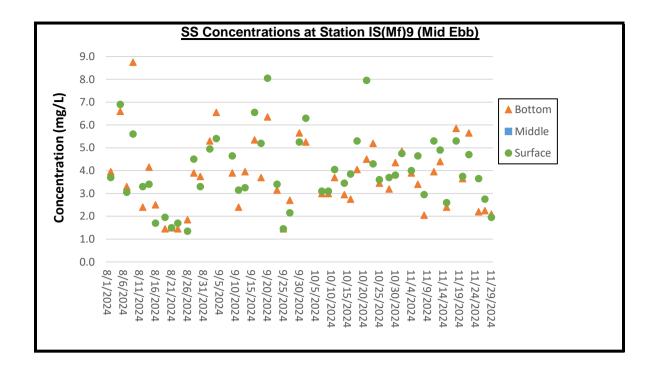
- 1. No. 8 Storm Signal was in force on 6 September 2024, the water quality monitoring was cancelled due to safety reasons and no subsitute monitoring to be conducted.
- 2. No. 3 Strong Wind Signal was issued at 14:40 on 13 November 2024, the water quality montoring for mid-flood tide (17:00) was cancelled due to safety reasons and no substitute monitoring to be conducted.



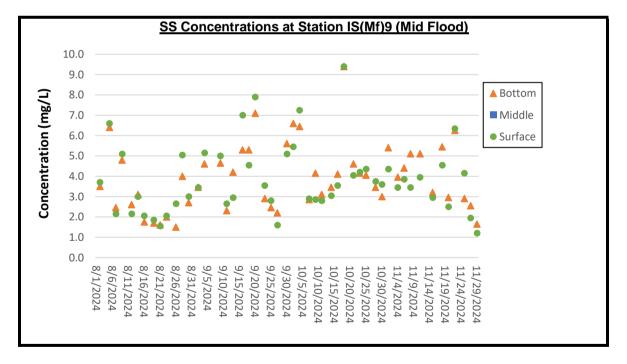
1. No. 8 Storm Signal was in force on 6 September 2024, the water quality monitoring was cancelled due to safety reasons and no subsitute monitoring to be conducted.



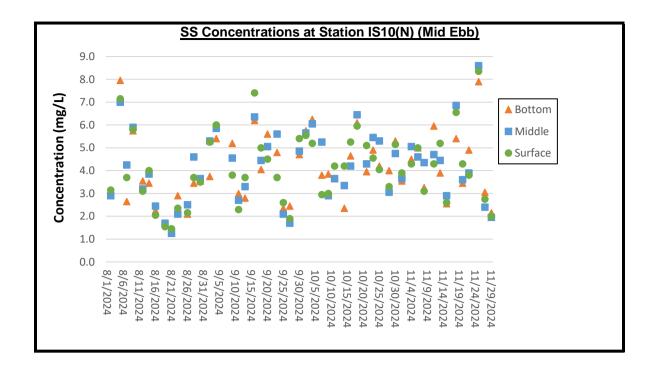
- 1. No. 8 Storm Signal was in force on 6 September 2024, the water quality monitoring was cancelled due to safety reasons and no subsitute monitoring to be conducted.
- 2. No. 3 Strong Wind Signal was issued at 14:40 on 13 November 2024, the water quality montoring for mid-flood tide (17:00) was cancelled due to safety reasons and no substitute monitoring to be conducted.



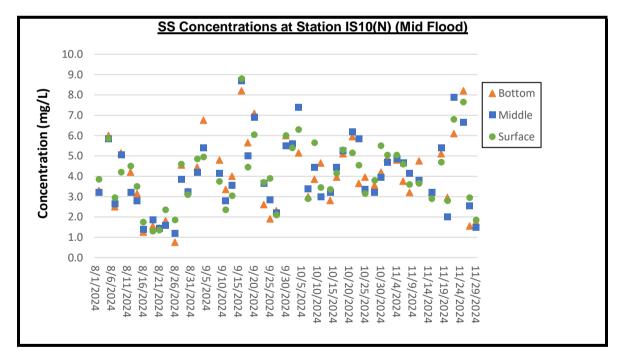
1. No. 8 Storm Signal was in force on 6 September 2024, the water quality monitoring was cancelled due to safety reasons and no subsitute monitoring to be conducted.



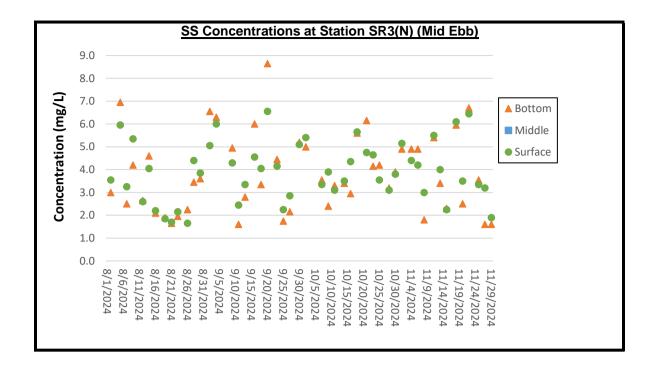
- 1. No. 8 Storm Signal was in force on 6 September 2024, the water quality monitoring was cancelled due to safety reasons and no subsitute monitoring to be conducted.
- 2. No. 3 Strong Wind Signal was issued at 14:40 on 13 November 2024, the water quality montoring for mid-flood tide (17:00) was cancelled due to safety reasons and no substitute monitoring to be conducted.



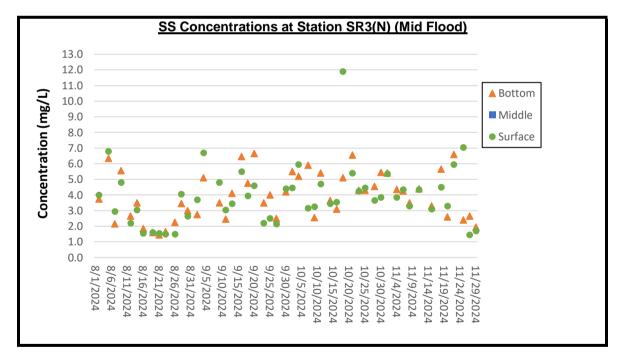
1. No. 8 Storm Signal was in force on 6 September 2024, the water quality monitoring was cancelled due to safety reasons and no subsitute monitoring to be conducted.



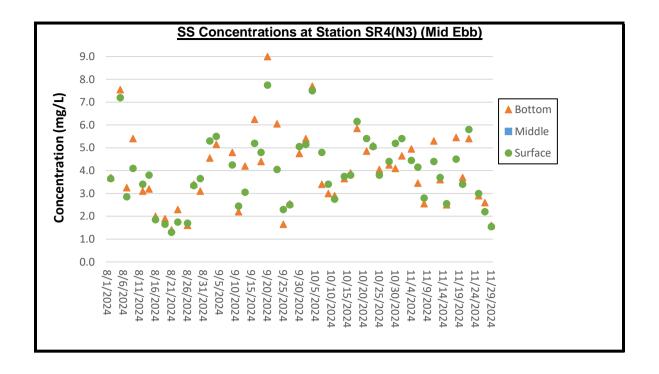
- 1. No. 8 Storm Signal was in force on 6 September 2024, the water quality monitoring was cancelled due to safety reasons and no subsitute monitoring to be conducted.
- 2. No. 3 Strong Wind Signal was issued at 14:40 on 13 November 2024, the water quality montoring for mid-flood tide (17:00) was cancelled due to safety reasons and no substitute monitoring to be conducted.



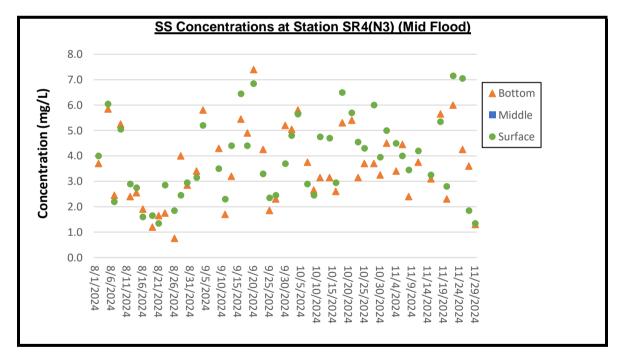
1. No. 8 Storm Signal was in force on 6 September 2024, the water quality monitoring was cancelled due to safety reasons and no subsitute monitoring to be conducted.



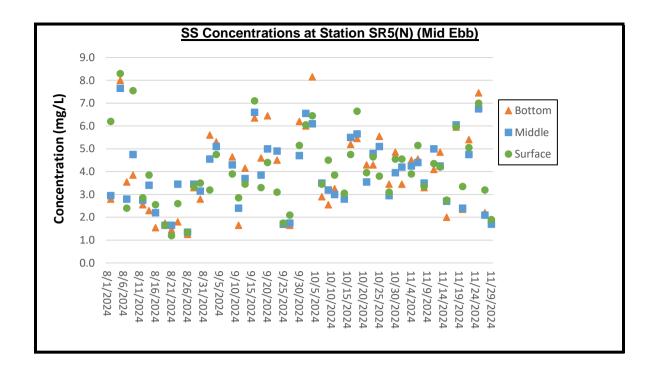
- 1. No. 8 Storm Signal was in force on 6 September 2024, the water quality monitoring was cancelled due to safety reasons and no subsitute monitoring to be conducted.
- 2. No. 3 Strong Wind Signal was issued at 14:40 on 13 November 2024, the water quality montoring for mid-flood tide (17:00) was cancelled due to safety reasons and no substitute monitoring to be conducted.



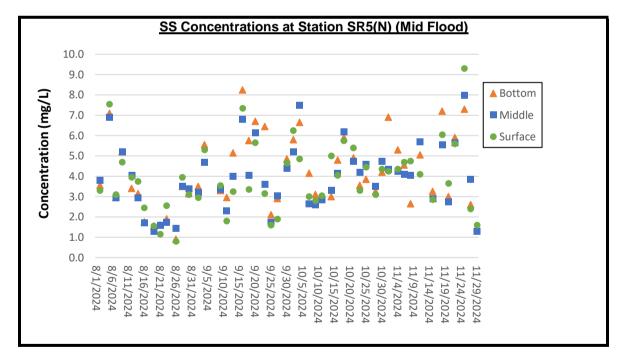
1. No. 8 Storm Signal was in force on 6 September 2024, the water quality monitoring was cancelled due to safety reasons and no subsitute monitoring to be conducted.



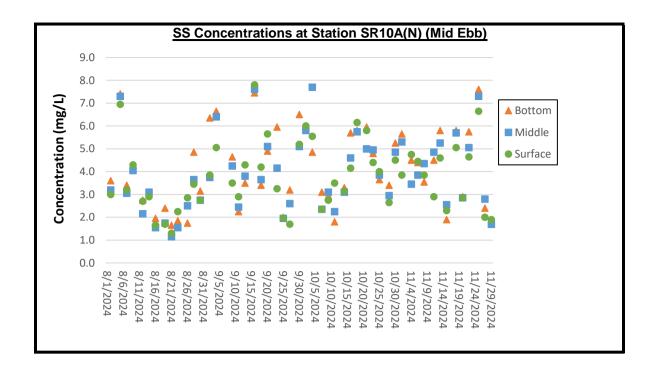
- 1. No. 8 Storm Signal was in force on 6 September 2024, the water quality monitoring was cancelled due to safety reasons and no subsitute monitoring to be conducted.
- 2. No. 3 Strong Wind Signal was issued at 14:40 on 13 November 2024, the water quality montoring for mid-flood tide (17:00) was cancelled due to safety reasons and no substitute monitoring to be conducted.



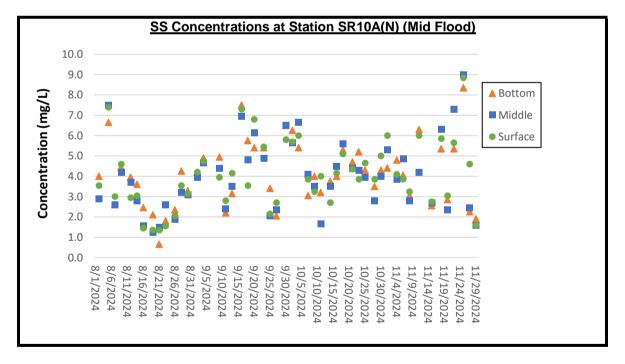
1. No. 8 Storm Signal was in force on 6 September 2024, the water quality monitoring was cancelled due to safety reasons and no subsitute monitoring to be conducted.



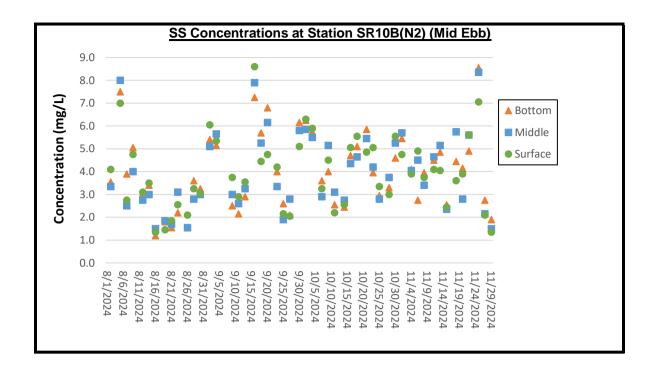
- 1. No. 8 Storm Signal was in force on 6 September 2024, the water quality monitoring was cancelled due to safety reasons and no subsitute monitoring to be conducted.
- 2. No. 3 Strong Wind Signal was issued at 14:40 on 13 November 2024, the water quality montoring for mid-flood tide (17:00) was cancelled due to safety reasons and no substitute monitoring to be conducted.



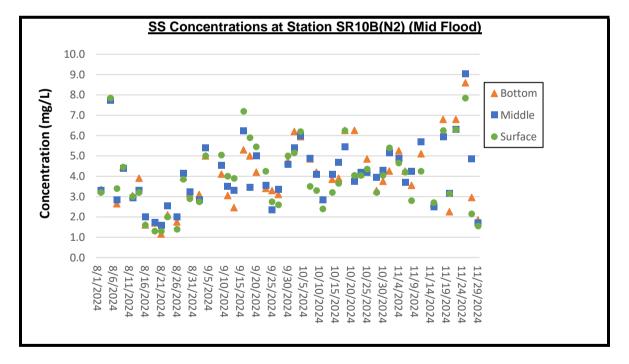
1. No. 8 Storm Signal was in force on 6 September 2024, the water quality monitoring was cancelled due to safety reasons and no subsitute monitoring to be conducted.



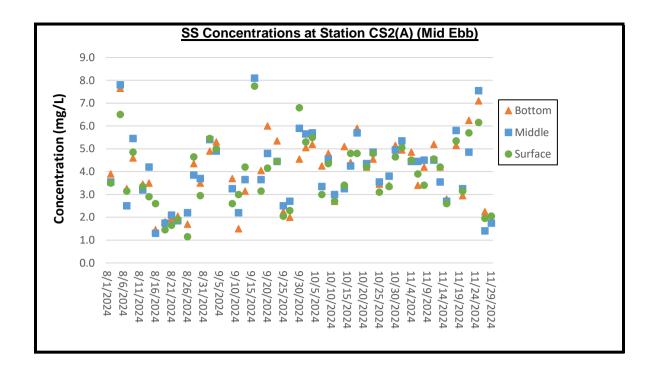
- 1. No. 8 Storm Signal was in force on 6 September 2024, the water quality monitoring was cancelled due to safety reasons and no subsitute monitoring to be conducted.
- 2. No. 3 Strong Wind Signal was issued at 14:40 on 13 November 2024, the water quality montoring for mid-flood tide (17:00) was cancelled due to safety reasons and no substitute monitoring to be conducted.



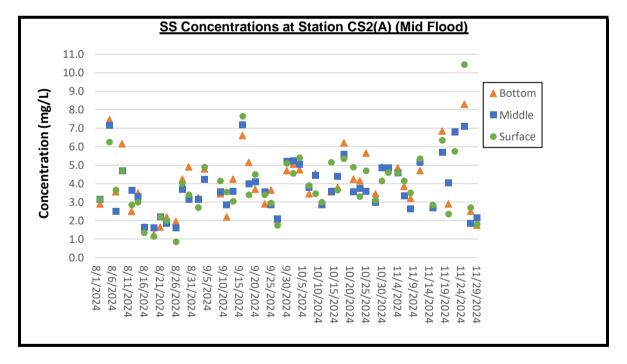
1. No. 8 Storm Signal was in force on 6 September 2024, the water quality monitoring was cancelled due to safety reasons and no subsitute monitoring to be conducted.



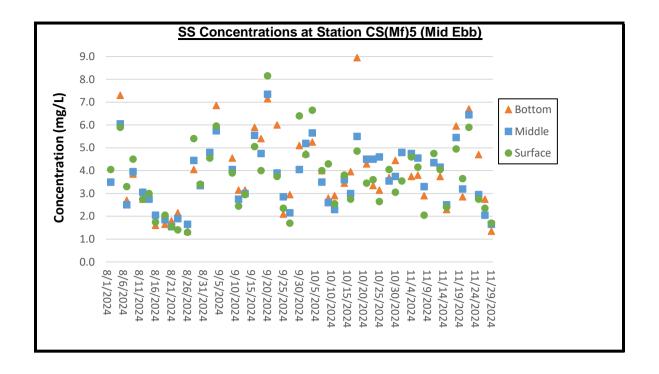
- 1. No. 8 Storm Signal was in force on 6 September 2024, the water quality monitoring was cancelled due to safety reasons and no subsitute monitoring to be conducted.
- 2. No. 3 Strong Wind Signal was issued at 14:40 on 13 November 2024, the water quality montoring for mid-flood tide (17:00) was cancelled due to safety reasons and no substitute monitoring to be conducted.



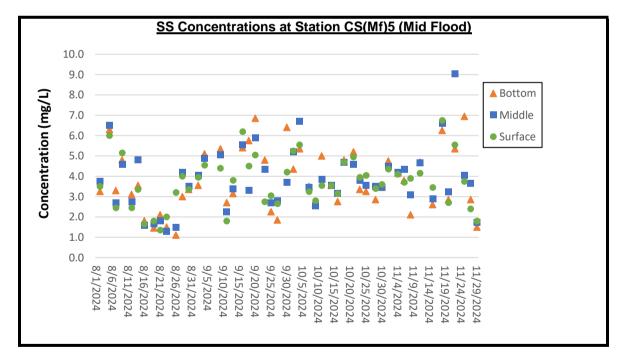
1. No. 8 Storm Signal was in force on 6 September 2024, the water quality monitoring was cancelled due to safety reasons and no subsitute monitoring to be conducted.



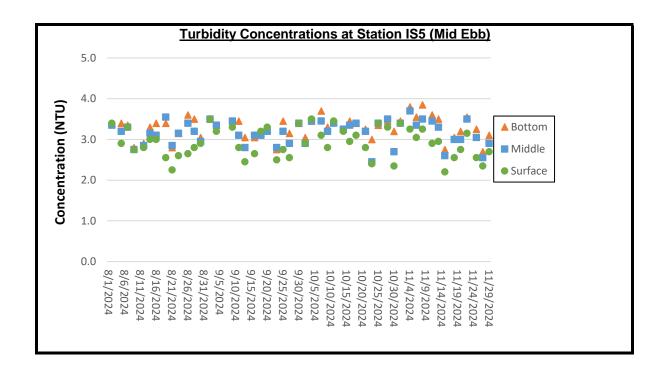
- 1. No. 8 Storm Signal was in force on 6 September 2024, the water quality monitoring was cancelled due to safety reasons and no subsitute monitoring to be conducted.
- 2. No. 3 Strong Wind Signal was issued at 14:40 on 13 November 2024, the water quality montoring for mid-flood tide (17:00) was cancelled due to safety reasons and no substitute monitoring to be conducted.



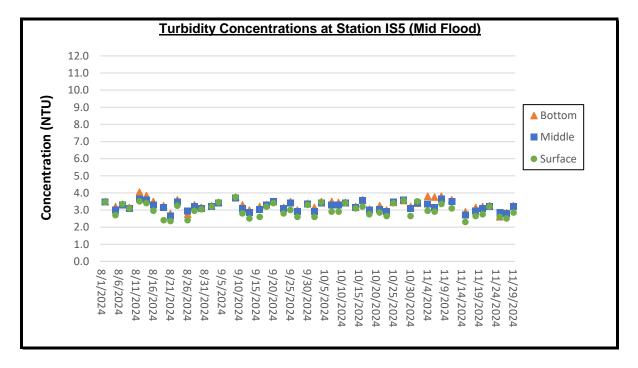
1. No. 8 Storm Signal was in force on 6 September 2024, the water quality monitoring was cancelled due to safety reasons and no subsitute monitoring to be conducted.



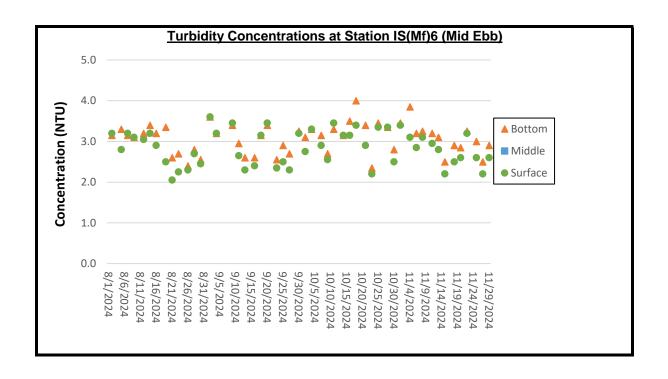
- 1. No. 8 Storm Signal was in force on 6 September 2024, the water quality monitoring was cancelled due to safety reasons and no subsitute monitoring to be conducted.
- 2. No. 3 Strong Wind Signal was issued at 14:40 on 13 November 2024, the water quality montoring for mid-flood tide (17:00) was cancelled due to safety reasons and no substitute monitoring to be conducted.



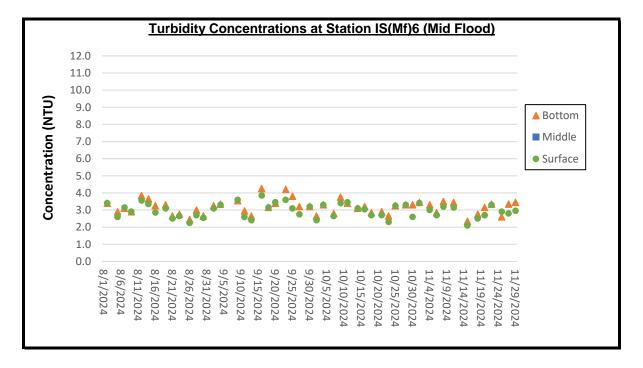
1. No. 8 Storm Signal was in force on 6 September 2024, the water quality monitoring was cancelled due to safety reasons and no subsitute monitoring to be conducted.



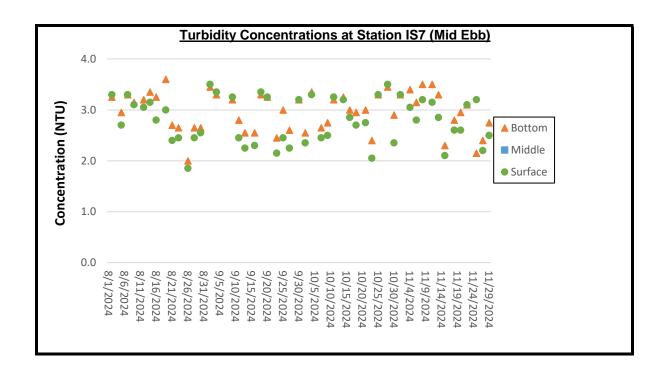
- 1. No. 8 Storm Signal was in force on 6 September 2024, the water quality monitoring was cancelled due to safety reasons and no subsitute monitoring to be conducted.
- 2. No. 3 Strong Wind Signal was issued at 14:40 on 13 November 2024, the water quality montoring for midflood tide (17:00) was cancelled due to safety reasons and no substitute monitoring to be conducted.



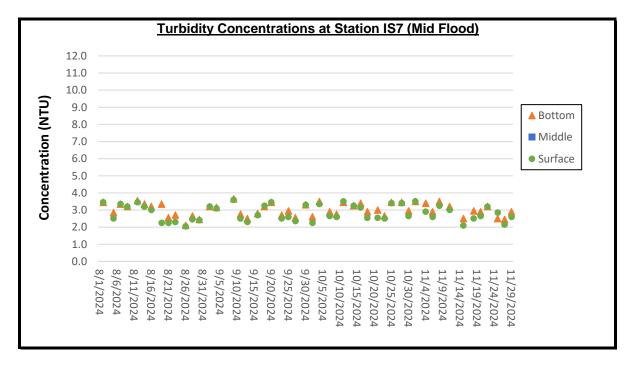
1. No. 8 Storm Signal was in force on 6 September 2024, the water quality monitoring was cancelled due to safety reasons and no subsitute monitoring to be conducted.



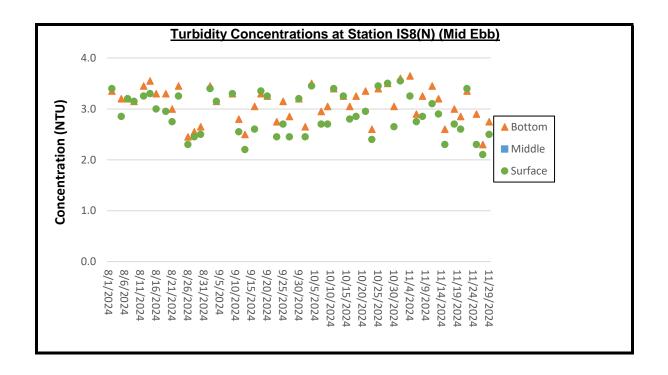
- 1. No. 8 Storm Signal was in force on 6 September 2024, the water quality monitoring was cancelled due to safety reasons and no subsitute monitoring to be conducted.
- 2. No. 3 Strong Wind Signal was issued at 14:40 on 13 November 2024, the water quality montoring for midflood tide (17:00) was cancelled due to safety reasons and no substitute monitoring to be conducted.



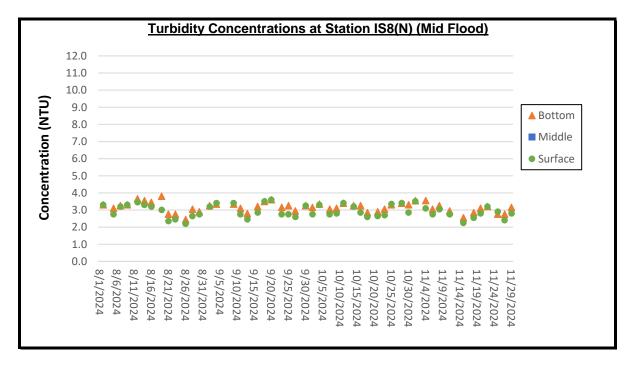
1. No. 8 Storm Signal was in force on 6 September 2024, the water quality monitoring was cancelled due to safety reasons and no subsitute monitoring to be conducted.



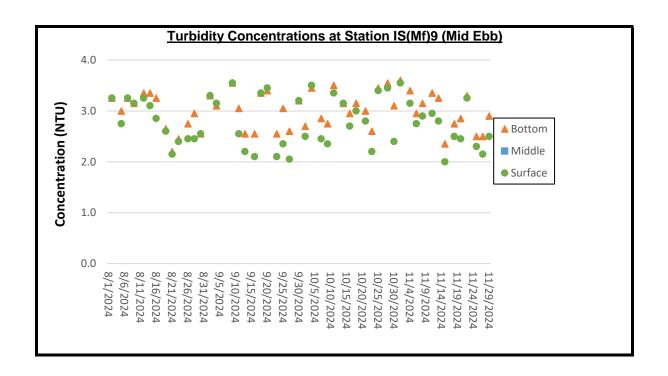
- 1. No. 8 Storm Signal was in force on 6 September 2024, the water quality monitoring was cancelled due to safety reasons and no subsitute monitoring to be conducted.
- 2. No. 3 Strong Wind Signal was issued at 14:40 on 13 November 2024, the water quality montoring for midflood tide (17:00) was cancelled due to safety reasons and no substitute monitoring to be conducted.



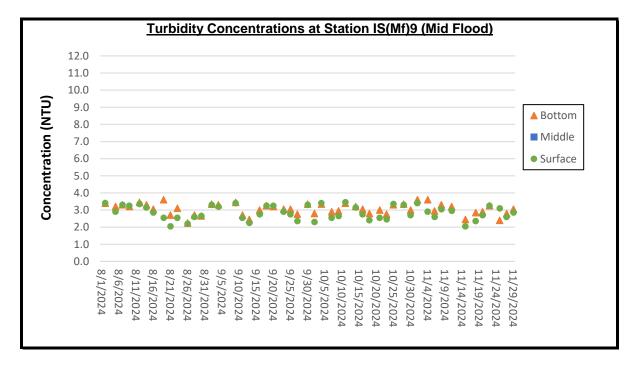
1. No. 8 Storm Signal was in force on 6 September 2024, the water quality monitoring was cancelled due to safety reasons and no subsitute monitoring to be conducted.



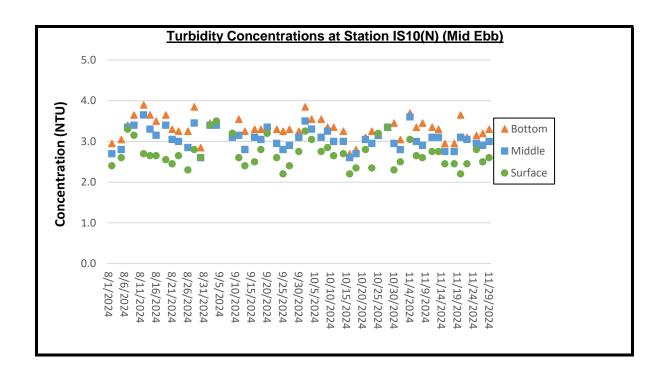
- 1. No. 8 Storm Signal was in force on 6 September 2024, the water quality monitoring was cancelled due to safety reasons and no subsitute monitoring to be conducted.
- 2. No. 3 Strong Wind Signal was issued at 14:40 on 13 November 2024, the water quality montoring for midflood tide (17:00) was cancelled due to safety reasons and no substitute monitoring to be conducted.



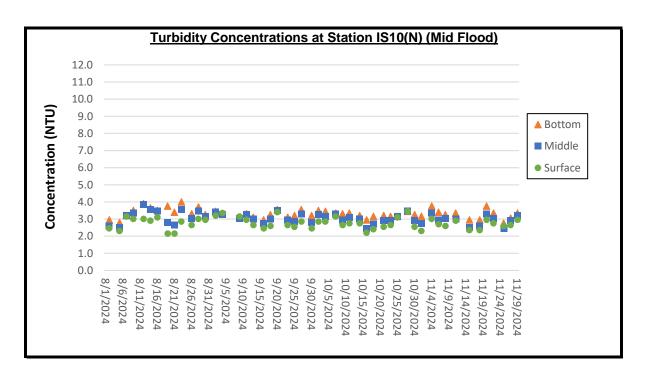
1. No. 8 Storm Signal was in force on 6 September 2024, the water quality monitoring was cancelled due to safety reasons and no subsitute monitoring to be conducted.



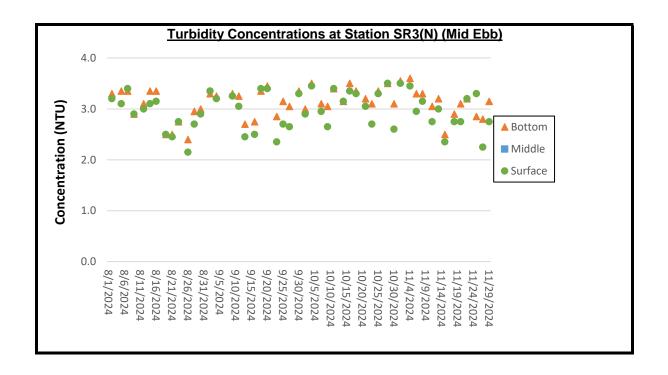
- 1. No. 8 Storm Signal was in force on 6 September 2024, the water quality monitoring was cancelled due to safety reasons and no subsitute monitoring to be conducted.
- 2. No. 3 Strong Wind Signal was issued at 14:40 on 13 November 2024, the water quality montoring for midflood tide (17:00) was cancelled due to safety reasons and no substitute monitoring to be conducted.



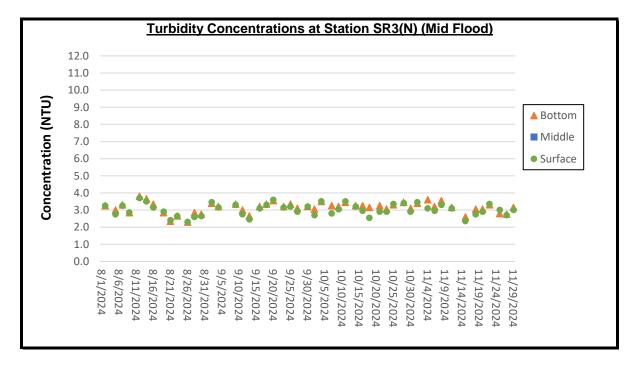
1. No. 8 Storm Signal was in force on 6 September 2024, the water quality monitoring was cancelled due to safety reasons and no subsitute monitoring to be conducted.



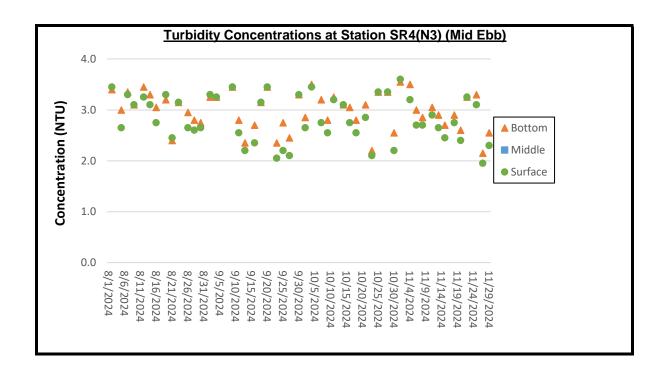
- 1. No. 8 Storm Signal was in force on 6 September 2024, the water quality monitoring was cancelled due to safety reasons and no subsitute monitoring to be conducted.
- 2. No. 3 Strong Wind Signal was issued at 14:40 on 13 November 2024, the water quality montoring for midflood tide (17:00) was cancelled due to safety reasons and no substitute monitoring to be conducted.



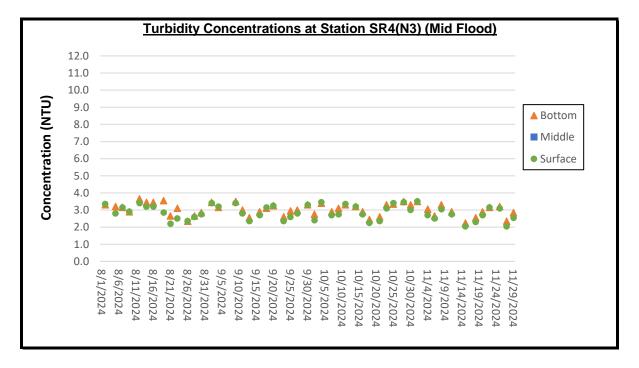
1. No. 8 Storm Signal was in force on 6 September 2024, the water quality monitoring was cancelled due to safety reasons and no subsitute monitoring to be conducted.



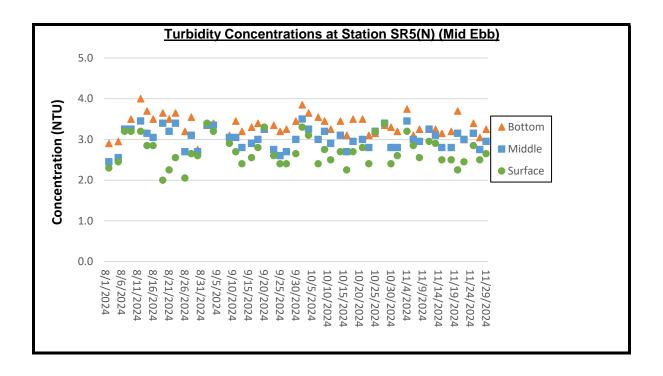
- 1. No. 8 Storm Signal was in force on 6 September 2024, the water quality monitoring was cancelled due to safety reasons and no subsitute monitoring to be conducted.
- 2. No. 3 Strong Wind Signal was issued at 14:40 on 13 November 2024, the water quality montoring for midflood tide (17:00) was cancelled due to safety reasons and no substitute monitoring to be conducted.



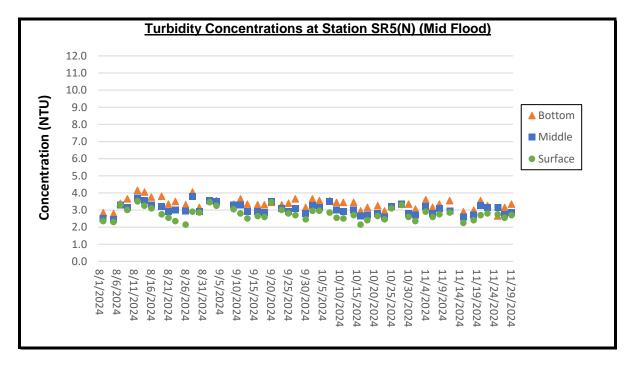
1. No. 8 Storm Signal was in force on 6 September 2024, the water quality monitoring was cancelled due to safety reasons and no subsitute monitoring to be conducted.



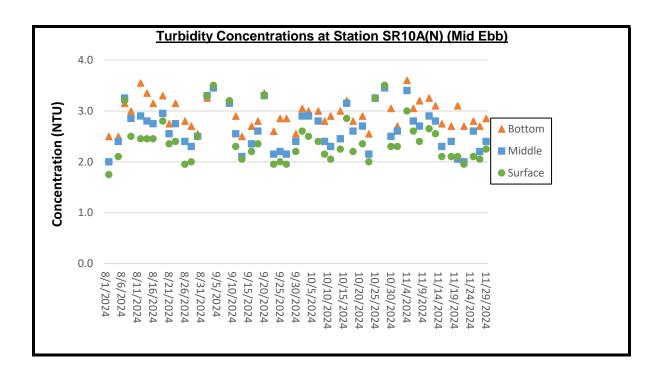
- 1. No. 8 Storm Signal was in force on 6 September 2024, the water quality monitoring was cancelled due to safety reasons and no subsitute monitoring to be conducted.
- 2. No. 3 Strong Wind Signal was issued at 14:40 on 13 November 2024, the water quality montoring for midflood tide (17:00) was cancelled due to safety reasons and no substitute monitoring to be conducted.



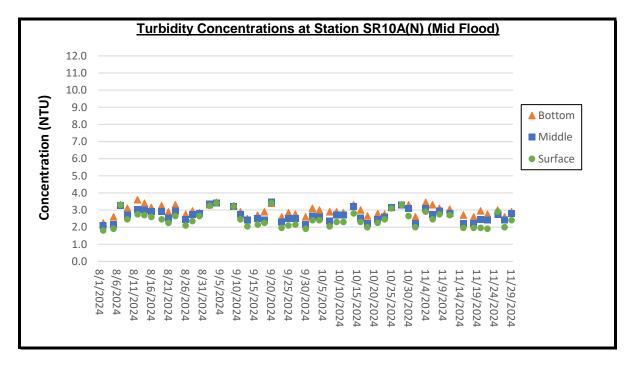
1. No. 8 Storm Signal was in force on 6 September 2024, the water quality monitoring was cancelled due to safety reasons and no subsitute monitoring to be conducted.



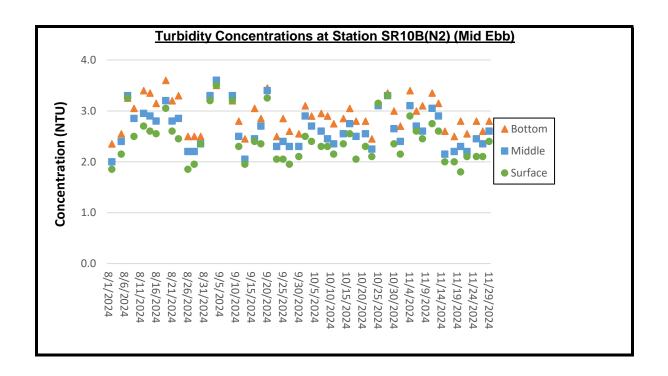
- 1. No. 8 Storm Signal was in force on 6 September 2024, the water quality monitoring was cancelled due to safety reasons and no subsitute monitoring to be conducted.
- 2. No. 3 Strong Wind Signal was issued at 14:40 on 13 November 2024, the water quality montoring for midflood tide (17:00) was cancelled due to safety reasons and no substitute monitoring to be conducted.



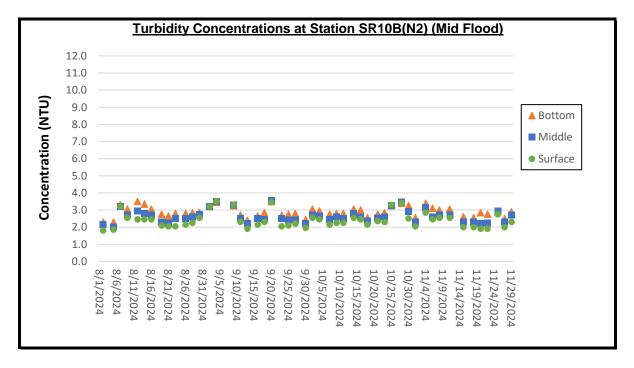
1. No. 8 Storm Signal was in force on 6 September 2024, the water quality monitoring was cancelled due to safety reasons and no subsitute monitoring to be conducted.



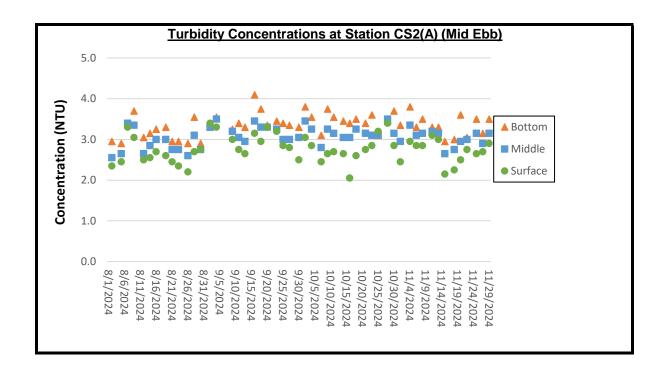
- 1. No. 8 Storm Signal was in force on 6 September 2024, the water quality monitoring was cancelled due to safety reasons and no subsitute monitoring to be conducted.
- 2. No. 3 Strong Wind Signal was issued at 14:40 on 13 November 2024, the water quality montoring for midflood tide (17:00) was cancelled due to safety reasons and no substitute monitoring to be conducted.



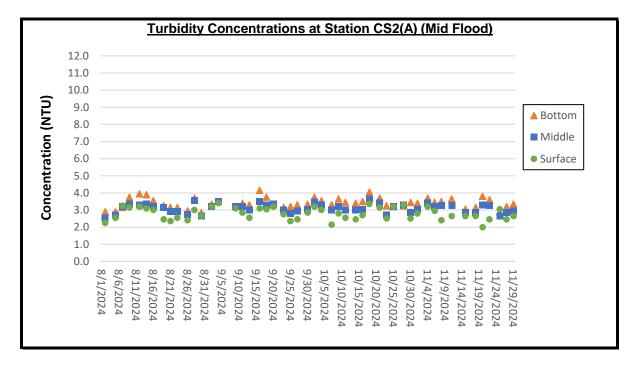
1. No. 8 Storm Signal was in force on 6 September 2024, the water quality monitoring was cancelled due to safety reasons and no subsitute monitoring to be conducted.



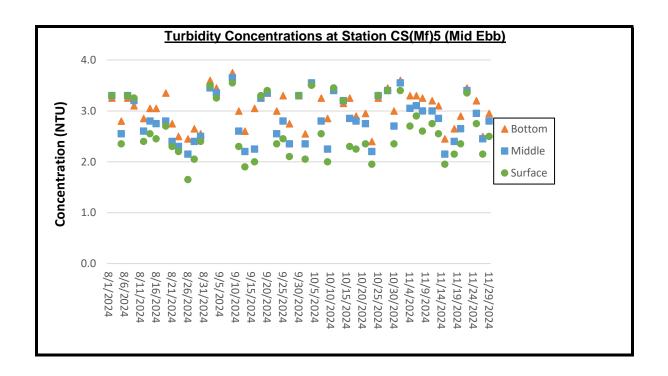
- 1. No. 8 Storm Signal was in force on 6 September 2024, the water quality monitoring was cancelled due to safety reasons and no subsitute monitoring to be conducted.
- 2. No. 3 Strong Wind Signal was issued at 14:40 on 13 November 2024, the water quality montoring for midflood tide (17:00) was cancelled due to safety reasons and no substitute monitoring to be conducted.



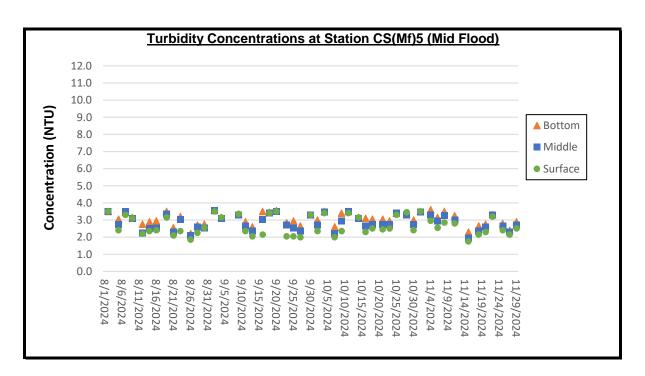
1. No. 8 Storm Signal was in force on 6 September 2024, the water quality monitoring was cancelled due to safety reasons and no subsitute monitoring to be conducted.



- 1. No. 8 Storm Signal was in force on 6 September 2024, the water quality monitoring was cancelled due to safety reasons and no subsitute monitoring to be conducted.
- 2. No. 3 Strong Wind Signal was issued at 14:40 on 13 November 2024, the water quality montoring for midflood tide (17:00) was cancelled due to safety reasons and no substitute monitoring to be conducted.



1. No. 8 Storm Signal was in force on 6 September 2024, the water quality monitoring was cancelled due to safety reasons and no subsitute monitoring to be conducted.



- 1. No. 8 Storm Signal was in force on 6 September 2024, the water quality monitoring was cancelled due to safety reasons and no subsitute monitoring to be conducted.
- 2. No. 3 Strong Wind Signal was issued at 14:40 on 13 November 2024, the water quality montoring for midflood tide (17:00) was cancelled due to safety reasons and no substitute monitoring to be conducted.

Contract No. HY/2011/03: Hong Kong-Zhuhai-Macao Bridge Hong Kong Link Road - Section between Scenic Hill and Hong Kong Boundary Crossing Facilities 49<sup>th</sup> Quarterly EM&A Report

# **APPENDIX J**

**Dolphin Monitoring Results** 

# Contract No. HY/2011/03 Hong Kong-Zhuhai-Macao Bridge Hong Kong Link Road – Section between Scenic Hill and Hong Kong Boundary Crossing Facilities Dolphin Monitoring

Quarterly Progress Report (September-November 2024) submitted to China State Construction Engineering (HK) Ltd.

Submitted by

Samuel K.Y. Hung, Ph.D., Hong Kong Cetacean Research Project

December 1<sup>st</sup>, 2024

### 1. Introduction

- 1.1. The Hong Kong Link Road (HKLR) serves to connect the Hong Kong-Zhuhai-Macao Bridge (HZMB) Main Bridge at the Hong Kong Special Administrative Region (HKSAR) Boundary and the HZMB Hong Kong Boundary Crossing Facilities (HKBCF) located at the northeastern waters of the Hong Kong International Airport. The construction of HKLR is separated into two sections, with the construction for the section between Scenic Hill and Hong Kong Boundary Crossing Facilities being commenced in October 2012.
- 1.2. According to the updated Environmental Monitoring and Audit (EM&A) Manual (for HKLR), monthly line-transect vessel surveys for Chinese White Dolphin should be conducted throughout the construction period to cover the Northwest and Northeast Lantau survey areas as in AFCD annual marine mammal monitoring programme.
- 1.3. Since October 2012, Hong Kong Cetacean Research Project (HKCRP) has been commissioned to conduct the dolphin monitoring study in order to collect data on Chinese White Dolphins during the construction phase (i.e. impact period) of the HKLR03 project in Northwest Lantau (NWL) and Northeast Lantau (NEL) survey areas, and to analyze the collected survey data to monitor distribution, encounter rate, activities and occurrence of dolphin calves. Photo-identification will also be collected from individual Chinese White Dolphins to examine their individual ranging patterns. From the monitoring results, any changes in dolphin occurrence

- within the study area will be examined for possible causes, and appropriate actions and additional mitigation measures will be recommended as necessary.
- 1.4. Notably, the HKLR03 marine works were temporarily suspended in July 2019. During this three-year hiatus of HKLR03 EM&A works, the TMCLKL EM&A team took over the responsibility of dolphin monitoring in North Lantau waters for their final phase of construction and then the subsequent post-construction period between June 2020 and May 2022, to ensure a seamless transition of dolphin monitoring works between different HZMB projects.
- 1.5. The present report is the 38<sup>th</sup> quarterly progress report under the HKLR03 construction phase dolphin monitoring programme submitted to the China State Construction Engineering (HK) Limited, summarizing the results of the survey findings during the quarterly period of September to November 2024.

### 2. Monitoring Methodology

- 2.1. Vessel-based Line-transect Survey
- 2.1.1. According to the requirement of the updated EM&A manual, dolphin monitoring programme should cover all transect lines in NEL and NWL survey areas (see Figure 1) twice per month throughout the entire construction period. The co-ordinates of all transect lines are shown in Table 1.

Table 1. Co-ordinates of transect lines

	Line No.	Easting	Northing	Line No.		Easting	Northing
1	Start Point	804671	815456	13	Start Point	816506	819480
1	End Point	804671	831404	13	End Point	816506	824859
2	Start Point	805476	820800	14	Start Point	817537	820220
2	End Point	805476	826654	14	End Point	817537	824613
3	Start Point	806464	821150	15	Start Point	818568	820735
3	End Point	806464	822911	15	End Point	818568	824433
4	Start Point	807518	821500	16	Start Point	819532	821420
4	End Point	807518	829230	16	End Point	819532	824209

5	Start Point	808504	821850	17	Start Point	820451	822125
5	End Point	808504	828602	17	End Point	820451	823671
6	Start Point	809490	822150	18	Start Point	821504	822371
6	End Point	809490	825352	18	End Point	821504	823761
7	Start Point	810499	822000	19	Start Point	822513	823268
7	End Point	810499	824613	19	End Point	822513	824321
8	Start Point	811508	821123	20	Start Point	823477	823402
8	End Point	811508	824254	20	End Point	823477	824613
9	Start Point	812516	821303	21	Start Point	805476	827081
9	End Point	812516	824254	21	End Point	805476	830562
10	Start Point	813525	821176	22	Start Point	806464	824033
10	End Point	813525	824657	22	End Point	806464	829598
11	Start Point	814556	818853	23	Start Point	814559	821739
11	End Point	814556	820992	23	End Point	814559	824768
12	Start Point	815542	818807	24	Start Point	805476	815900
12	End Point	815542	824882	24	End Point	805476	819100

- 2.1.2. The survey team used standard line-transect methods (Buckland et al. 2001) to conduct the systematic vessel surveys, and followed the same technique of data collection that has been adopted over the last 25 years of marine mammal monitoring surveys in Hong Kong developed by HKCRP (see Hung 2022). For each monitoring vessel survey, a 15-m inboard vessel with an open upper deck (about 4.5 m above water surface) was used to make observations from the flying bridge area.
- 2.1.3. Two experienced observers (a data recorder and a primary observer) made up the on-effort survey team, and the survey vessel transited different transect lines at a constant speed of 13-15 km per hour. The data recorder searched with unaided eyes and filled out the datasheets, while the primary observer searched for dolphins and porpoises continuously through 7 x 50 *Fujinon* marine binoculars. Both observers searched the sea ahead of the vessel, between 270° and 90° (in relation to the bow, which is defined as 0°). One to two additional experienced observers were available on the boat to work in shift (i.e. rotate

every 30 minutes) in order to minimize fatigue of the survey team members. All observers were experienced in small cetacean survey techniques and identifying local cetacean species.

- 2.1.4. During on-effort survey periods, the survey team recorded effort data including time, position (latitude and longitude), weather conditions (Beaufort sea state and visibility), and distance traveled in each series (a continuous period of search effort) with the assistance of a handheld GPS (*Garmin eTrex Legend*).
- 2.1.5. Data including time, position and vessel speed were also automatically and continuously logged by handheld GPS throughout the entire survey for subsequent review.
- 2.1.6. When dolphins were sighted, the survey team would end the survey effort, and immediately record the initial sighting distance and angle of the dolphin group from the survey vessel, as well as the sighting time and position. Then the research vessel was diverted from its course to approach the animals for species identification, group size estimation, assessment of group composition, and behavioural observations. The perpendicular distance (PSD) of the dolphin group to the transect line was later calculated from the initial sighting distance and angle.
- 2.1.7. Survey effort being conducted along the parallel transect lines that were perpendicular to the coastlines (as indicated in Figure 1) was labeled as "primary" survey effort, while the survey effort conducted along the connecting lines between parallel lines was labeled as "secondary" survey effort. According to HKCRP long-term dolphin monitoring data, encounter rates of Chinese white dolphins deduced from effort and sighting data collected along primary and secondary lines were similar in NEL and NWL survey areas. Therefore, both primary and secondary survey effort were presented as on-effort survey effort in this report.

### 2.2. Photo-identification Work

2.2.1. When a group of Chinese White Dolphins were sighted during the line-transect survey, the survey team would end effort and approach the group slowly from the side and behind to take photographs of them. Every attempt was made to photograph every dolphin in the group, and even photograph both sides of the dolphins, since the colouration and markings on both sides may not be

symmetrical.

- 2.2.2. One to two professional digital cameras (*Canon* EOS 7D and/or 60D models), each equipped with long telephoto lenses (100-400 mm zoom), were available on board for researchers to take sharp, close-up photographs of dolphins as they surfaced. The images were shot at the highest available resolution and stored on Compact Flash memory cards for downloading onto a computer.
- 2.2.3. All digital images taken in the field were first examined, and those containing potentially identifiable individuals were sorted out. These photographs would then be examined in greater detail, and were carefully compared to the existing Chinese White Dolphin photo-identification catalogue maintained by HKCRP since 1995.
- 2.2.4. Chinese White Dolphins can be identified by their natural markings, such as nicks, cuts, scars and deformities on their dorsal fin and body, and their unique spotting patterns were also used as secondary identifying features (Jefferson 2000).
- 2.2.5. All photographs of each individual were then compiled and arranged in chronological order, with data including the date and location first identified (initial sighting), re-sightings, associated dolphins, distinctive features, and age classes entered into a computer database.

### 2.3. Data analysis

- 2.3.1. Distribution Analysis The line-transect survey data was integrated with the Geographic Information System (GIS) in order to visualize and interpret different spatial and temporal patterns of dolphin distribution using sighting positions. Location data of dolphin groups were plotted on map layers of Hong Kong using a desktop GIS (ArcView® 3.1) to examine their distribution patterns in details. The dataset was also stratified into different subsets to examine distribution patterns of dolphin groups with different categories of group sizes, young calves and activities.
- 2.3.2. Encounter rate analysis Encounter rates of Chinese white dolphins (number of on-effort sightings per 100 km of survey effort, and total number of dolphins sighted on-effort per 100 km of survey effort) were calculated in NEL and NWL survey areas in relation to the amount of survey effort conducted during

each month of monitoring survey. Dolphin encounter rates were calculated in two ways for comparisons with the HZMB baseline monitoring results as well as to AFCD long-term marine mammal monitoring results.

Firstly, for the comparison with the HZMB baseline monitoring results, the encounter rates were calculated using primary survey effort alone, and only data collected under Beaufort 3 or below condition would be used for encounter rate analysis. The average encounter rate of sightings (STG) and average encounter rate of dolphins (ANI) were deduced based on the encounter rates from six events during the present quarter (i.e. six sets of line-transect surveys in North Lantau), which was also compared with the one deduced from the six events during the baseline period (i.e. six sets of line-transect surveys in North Lantau).

Secondly, the encounter rates were calculated using both primary and secondary survey effort collected under Beaufort 3 or below condition as in AFCD long-term monitoring study. The encounter rate of sightings and dolphins were deduced by dividing the total number of on-effort sightings (STG) and total number of dolphins (ANI) by the amount of survey effort for the present quarterly period.

2.3.3. Quantitative grid analysis on habitat use – To conduct quantitative grid analysis of habitat use, positions of on-effort sightings of Chinese White Dolphins collected during the quarterly impact phase monitoring period were plotted onto 1-km² grids among NWL and NEL survey areas on GIS. Sighting densities (number of on-effort sightings per km²) and dolphin densities (total number of dolphins from on-effort sightings per km²) were then calculated for each 1 km by 1 km grid with the aid of GIS.

Sighting density grids and dolphin density grids were then further normalized with the amount of survey effort conducted within each grid. The total amount of survey effort spent on each grid was calculated by examining the survey coverage on each line-transect survey to determine how many times the grid was surveyed during the study period. For example, when the survey boat traversed through a specific grid 50 times, 50 units of survey effort were counted for that grid. With the amount of survey effort calculated for each grid, the sighting density and dolphin density of each grid were then normalized (i.e. divided by the unit of survey effort).

The newly-derived unit for sighting density was termed SPSE, representing the number of on-effort sightings per 100 units of survey effort. In addition, the derived unit for actual dolphin density was termed DPSE, representing the number of dolphins per 100 units of survey effort. Among the 1-km² grids that were partially covered by land, the percentage of sea area was calculated using GIS tools, and their SPSE and DPSE values were adjusted accordingly. The following formulae were used to estimate SPSE and DPSE in each 1-km² grid within the study area:

SPSE =  $((S / E) \times 100) / SA\%$ DPSE =  $((D / E) \times 100) / SA\%$ 

where S = total number of on-effort sightings

D = total number of dolphins from on-effort sightings

E = total number of units of survey effort

SA% = percentage of sea area

- 2.3.4. Behavioural analysis When dolphins were sighted during vessel surveys, their behaviour was observed. Different activities were categorized (i.e. feeding, milling/resting, traveling, socializing) and recorded on sighting datasheets. This data was then input into a separate database with sighting information, which can be used to determine the distribution of behavioural data with a desktop GIS. Distribution of sightings of dolphins engaged in different activities and behaviours would then be plotted on GIS and carefully examined to identify important areas for different activities of the dolphins.
- 2.3.5. Ranging pattern analysis Location data of individual dolphins that occurred during the 3-month impact phase monitoring period were obtained from the dolphin sighting database and photo-identification catalogue. To deduce home ranges for individual dolphins using the fixed kernel methods, the program Animal Movement Analyst Extension, was loaded as an extension with ArcView<sup>®</sup> 3.1 along with another extension Spatial Analyst 2.0. Using the fixed kernel method, the program calculated kernel density estimates based on all sighting positions, and provided an active interface to display kernel density plots. The kernel estimator then calculated and displayed the overall ranging area at 95% UD level.

### 3. Monitoring Results

- 3.1. Summary of survey effort and dolphin sightings
- 3.1.1. During the period of September to November 2024, six sets of systematic

- line-transect vessel surveys were conducted to cover all transect lines in NWL and NEL survey areas twice per month.
- 3.1.2. From these surveys, a total of 813.60 km of survey effort was collected, with 99.7% of the total survey effort being conducted under favourable weather conditions (i.e. Beaufort Sea State 3 or below with good visibility). Among the two areas, 295.30 km and 518.30 km of survey effort were conducted in NEL and NWL survey areas respectively.
- 3.1.3. The total survey effort conducted on primary lines was 575.36 km, while the effort on secondary lines was 238.24 km. Survey effort conducted on both primary and secondary lines were considered to be on-effort survey data. A summary table of the survey effort is shown in Annex I.
- 3.1.4. During the six sets of monitoring surveys conducted between September and November 2024, only a single group of one Chinese White Dolphin was sighted, with the summary table of dolphin sighting shown in Annex II. This lone dolphin was sighted on primary line during on-effort search.
- 3.1.5. Notably, the only dolphin sighted during the quarter was made in NWL, and no dolphin was sighted at all in NEL.

### 3.2. Distribution

- 3.2.1. Distribution of dolphin sighting made during HKLR03 monitoring surveys conducted from September to November 2024 is shown in Figure 1. The lone dolphin was sighted to the southwest of the airport platform and near the HKLR09 bridge alignment. As consistently recorded in previous monitoring quarters, the dolphins were completely absent from the central and eastern portions of North Lantau waters (Figure 1). Moreover, the single dolphin was located very far away from the HKLR03 and HKBCF reclamation sites as well as the TMCLKL alignment (Figure 1).
- 3.2.2. Sighting distribution of dolphins during the present impact phase monitoring period (September-November 2024) was drastically different from the one during the baseline monitoring period (Figure 1). In the present quarter, dolphins have disappeared from the NEL region, which was in stark contrast to their frequent occurrences around the Brothers Islands, near Shum Shui Kok and in the vicinity of HKBCF reclamation site during the baseline period (Figure 1). The nearly complete abandonment of NEL region by the dolphins has been consistently recorded in the past years of HKLR03/TMCLKL monitoring since 2014, which has resulted in zero to extremely low dolphin encounter rates in this area.

- 3.2.3. In NWL survey area, dolphin occurrence was also drastically different between the baseline and impact phase periods. During the present impact monitoring period, dolphins were rarely sighted there, and their distribution was restricted to the southwestern end of the area, which was in stark contrast to their frequent occurrences throughout the area during the baseline period (Figure 1).
- 3.2.4. Another comparison in dolphin distribution was made between the six quarterly periods of autumn months in 2019-24. Among the six autumn periods, dolphins were infrequently sighted in NWL waters in 2019, and such usage was further reduced to extremely low levels (and nearly absent in 2022-24) in the subsequent autumn periods (Figure 2).

### 3.3. Encounter rate

3.3.1. During the present three-month study period, the encounter rates of Chinese White Dolphins deduced from the survey effort and on-effort sighting data from the primary transect lines under favourable conditions (Beaufort 3 or below) for each set of the surveys in NEL and NWL are shown in Table 2. The average encounter rates deduced from the six sets of surveys were also compared with the ones deduced from the baseline monitoring period (September – November 2011) (Table 3).

Table 2. Dolphin encounter rates (sightings per 100 km of survey effort) during September-November 2024

SURVEY AREA	DOLPHIN MONITORING DATES	Encounter rate (STG) (no. of on-effort dolphin sightings per 100 km of survey effort)  Primary Lines Only	Encounter rate (ANI) (no. of dolphins from all on-effort sightings per 100 km of survey effort)  Primary Lines Only	
	Set 1 (4 & 10 Sep 2024)	0.00	0.00	
	Set 2 (12 & 16 Sep 2024)	0.00	0.00	
Northeast	Set 3 (3 & 8 Oct 2024)	0.00	0.00	
Lantau	Set 4 (10 & 14 Oct 2024)	0.00	0.00	
	Set 5 (4 & 8 Nov 2024)	0.00	0.00	
	Set 6 (15 & 18 Nov 2024)	0.00	0.00	
	Set 1 (4 & 10 Sep 2024)	0.00	0.00	
	Set 2 (12 & 16 Sep 2024)	0.00	0.00	
Northwest	Set 3 (3 & 8 Oct 2024)	0.00	0.00	
Lantau	Set 4 (10 & 14 Oct 2024)	0.00	0.00	
	Set 5 (4 & 8 Nov 2024)	1.66	1.66	
	Set 6 (15 & 18 Nov 2024)	0.00	0.00	

Table 3. Comparison of average dolphin encounter rates from impact monitoring period (September – November 2024) and baseline monitoring period (September – November 2011) (Note: encounter rates deduced from the baseline monitoring period have been recalculated based only on survey effort and on-effort sighting data made along the primary transect lines under favourable conditions; ± denotes the standard deviation of the average encounter rates)

	Encounter r (no. of on-effort do per 100 km of s	olphin sightings	Encounter rate (ANI)  (no. of dolphins from all on-effort sightings per 100 km of survey effort)		
	September – November 2024	September – November 2011	September – November 2024	September – November 2011	
Northeast Lantau	0.0	6.00 ± 5.05	0.0	22.19 ± 26.81	
Northwest Lantau	0.28 ± 0.68	9.85 ± 5.85	0.28 ± 0.68	44.66 ± 29.85	

- 3.3.2. To facilitate the comparison with the AFCD long-term monitoring results, the encounter rates were also calculated for the present quarter using both primary and secondary survey effort. The encounter rates of sightings (STG) and dolphins (ANI) in NWL were 0.19 sightings and 0.19 dolphins per 100 km of survey effort respectively, while the encounter rates of sightings (STG) and dolphins (ANI) in NEL were both nil for this quarter.
- 3.3.3. In NEL, the average dolphin encounter rates (both STG and ANI) in the present three-month impact monitoring period were both zero with no on-effort sighting being made, and such extremely low occurrence of dolphins in NEL have been consistently recorded in past autumn quarters of HKLR03/TMCLKL monitoring since HKLR03 construction began in late 2012 (Table 4). This is a serious concern as the dolphin occurrence in NEL in the past few years (0.0-1.0 for ER(STG) and 0.0-3.9 for ER(ANI)) have remained exceptionally low when compared to the baseline period (Table 4). Dolphins have been virtually absent from NEL waters since August 2014 despite consistent and intensive survey effort being conducted in this survey area.

Table 4. Comparison of average dolphin encounter rates in Northeast Lantau survey area from all autumn quarters of impact monitoring period and baseline monitoring period (September-November 2011) (Note: encounter rates deduced from the baseline monitoring period have been recalculated based only on survey effort and on-effort sighting data made along the primary transect lines under favourable conditions;  $\pm$  denotes the standard deviation of the average encounter rates)

	Encounter rate (STG) (no. of on-effort dolphin sightings per 100 km of survey effort)	Encounter rate (ANI)  (no. of dolphins from all on-effort sightings per 100 km of survey effort)
September-November 2011 (Baseline)	6.00 ± 5.05	22.19 ± 26.81
September-November 2013 (HKLR03 Impact)	1.01 ± 1.59	3.77 ± 6.49
September-November 2014 (HKLR03 Impact)	0.00	0.00
September-November 2015 (HKLR03 Impact)	0.00	0.00
September-November 2016 (HKLR03 Impact)	0.00	0.00
September-November 2017 (HKLR03 Impact)	0.00	0.00
September-November 2018 (HKLR03 Impact)	0.00	0.00
September-November 2019 (HKLR03 Impact)	0.00	0.00
September-November 2020 (TMCLKL Post-Construction)	0.00	0.00
September-November 2021 (TMCLKL Post-Construction)	0.00	0.00
September-November 2022 (HKLR03 Impact)	0.00	0.00
September-November 2023 (HKLR03 Impact)	0.00	0.00
September-November 2024 (HKLR03 Impact)	0.00	0.00

- 3.3.4. On the other hand, the average dolphin encounter rates (STG and ANI) in NWL during the present impact phase monitoring period were only tiny fractions of the ones recorded during the three-month baseline period, indicating a dramatic decline in dolphin usage of this survey area as well during the present impact phase period (Table 5).
- 3.3.5. Notably, when comparing among the 12 quarterly periods in autumn months since 2013, the quarterly encounter rates in NWL in the past six autumn periods of 2019-24 plummeted to the lowest level (Table 5). In fact, the present quarterly period has also recorded the third lowest ER(STG) ever during the HKLR03 construction period (the lowest was recorded during the autumn of 2022 for the post-construction monitoring of TMCLKL with zero occurrence). Such dramatic drop in dolphin occurrence in NWL in recent years should raise serious concerns, and such temporal trend should be closely monitored in the upcoming monitoring quarters as the construction activities of HKLR03 works will soon be completed in coming months.

Table 5. Comparison of average dolphin encounter rates in Northwest Lantau survey area from all autumn quarters of impact monitoring period and baseline monitoring period (September-November 2011) (Note: encounter rates deduced from the baseline monitoring period have been recalculated based only on survey effort and on-effort sighting data made along the primary transect lines under favourable conditions;  $\pm$  denotes the standard deviation of the average encounter rates)

	Encounter rate (STG)	Encounter rate (ANI)
	(no. of on-effort dolphin sightings per 100 km of survey effort)	(no. of dolphins from all on-effort sightings per 100 km of survey effort)
September-November 2011 (Baseline)	9.85 ± 5.85	44.66 ± 29.85
September-November 2013 (HKLR03 Impact)	8.04 ± 1.10	32.48 ± 26.51
September-November 2014 (HKLR03 Impact)	5.10 ± 4.40	20.52 ± 15.10
September-November 2015 (HKLR03 Impact)	3.94 ± 1.57	21.05 ± 17.19
September-November 2016 (HKLR03 Impact)	2.86 ± 1.98	10.89 ± 10.98
September-November 2017 (HKLR03 Impact)	3.12 ± 1.91	10.35 ± 9.66
September-November 2018 (HKLR03 Impact)	1.51 ± 2.25	2.70 ± 3.78
September-November 2019 (HKLR03 Impact)	0.83 ± 0.91	1.10 ± 1.34
September-November 2020 (TMCLKL Post-Construction)	0.54 ± 0.84	1.09 ± 1.69
September-November 2021 (TMCLKL Post-Construction)	0.81 ± 1.36	1.35 ± 2.61
September-November 2022 (HKLR03 Impact)	0.0	0.0
September-November 2023 (HKLR03 Impact)	0.27 ± 0.66	1.62 ± 3.98
September-November 2024 (HKLR03 Impact)	0.28 ± 0.68	0.28 ± 0.68

- 3.3.6. A two-way ANOVA with repeated measures and unequal sample size was conducted to examine whether there were any significant differences in the average encounter rates between the baseline and impact monitoring periods. The two variables that were examined included the two periods (baseline and impact phases) and two locations (NEL and NWL).
- 3.3.7. For the comparison between the baseline period and the present quarter (38<sup>th</sup> quarter of the impact phase being assessed), the p-values for the differences in average dolphin encounter rates of STG and ANI were 0.0003 and 0.0024 respectively. If the alpha value is set at 0.01, significant differences were still detected between the baseline and present quarters in both the average dolphin encounter rates of STG and ANI.
- 3.3.8. For the comparison between the baseline period and the cumulative quarters in impact phase (i.e. the first 49 quarters of the HKLR03/TMCLKL monitoring programme being assessed), the p-values for the differences in average dolphin encounter rates of STG and ANI were 0.000000 and 0.000000 respectively. Even if the alpha value is set at 0.00001, significant differences were still

- detected in both the average dolphin encounter rates of STG and ANI (i.e. between the two periods and the locations).
- 3.3.9. As indicated in both dolphin distribution patterns and encounter rates, dolphin usage has been dramatically and significantly reduced in both NEL and NWL survey areas during the present quarterly period when compared to the baseline period, and such low occurrence of dolphins has also been consistently documented in previous quarters of the past eight years throughout the HZMB construction.
- 3.3.10. The significant decline in dolphin usage of North Lantau region raises serious concern, as the timing of the decline in dolphin usage in North Lantau waters coincided well with the construction schedule of the HZMB-related projects (Hung 2018). Not only there has been no sign of recovery of dolphin usage, such usage has continued to fall to near-absence level for the entire region, even though almost all marine works associated with the HZMB construction have been completed, and the Brothers Marine Park has been established in late 2016 as a compensation measure for the permanent habitat loss in association with the HKBCF reclamation works.

### 3.4. Group size

3.4.1. Only a single group of a lone dolphin was sighted during September to November 2024, and the average group size of one from this quarter was compared with the ones deduced from the baseline period in September to November 2011, as shown in Table 6.

Table 6. Comparison of average dolphin group sizes from impact monitoring period (September – November 2024) and baseline monitoring period (September – November 2011) (Note:  $\pm$  denotes the standard deviation of the average group size)

	Average Dolph	in Group Size
	September – November 2024	September – November 2011
Overall	1.00 (n = 1)	3.72 ± 3.13 (n = 66)
Northeast Lantau		3.18 ± 2.16 (n = 17)
Northwest Lantau	1.00 (n = 1)	3.92 ± 3.40 (n = 49)

3.4.2. The average dolphin group size in NWL waters during September to November 2024 was much lower than the one recorded during the three-month baseline period, but it should be noted with cautions that the sample size of only one dolphin group in the present quarter was a tiny fraction of the sample size of 66 dolphin groups sighted during the baseline period (Table 6).

- 3.5. Habitat use
- 3.5.1. From September to November 2024, only one grid in North Lantau waters recorded dolphin occurrence during on-effort search, which was located to the southwest of the airport platform in very low density as only one dolphin was sighted in that grid (Figures 3a and 3b).
- 3.5.2. Notably, all grids near HKLR03/HKBCF reclamation sites as well as TMCLKL bridge alignments did not record any presence of dolphins at all during on-effort search in the present quarterly period (Figures 3a and 3b).
- 3.5.3. It should be emphasized that the amount of survey effort collected in each grid during the three-month period was fairly low (6-12 units of survey effort for most grids), and therefore the habitat use pattern derived from the three-month dataset should be treated with caution. A more complete picture of dolphin habitat use pattern should be examined when more survey effort for each grid is collected throughout the impact phase monitoring programme.
- 3.5.4. When compared with the habitat use patterns during the baseline period, dolphin usage in NEL and NWL has drastically diminished in both areas during the present impact monitoring period (Figure 4). During the baseline period, many grids between Siu Mo To and Shum Shui Kok in NEL recorded moderately high to high dolphin densities, which was in stark contrast to the complete absence of dolphins there during the present impact phase period.
- 3.5.5. The density patterns were also drastically different in NWL between the baseline and impact phase monitoring periods, with high dolphin usage recorded throughout the area during the baseline period, especially around Sha Chau, near Black Point, to the west of the airport, as well as between Pillar Point and airport platform. In contrast, only one grid with a single dolphin recorded its density was located at the southwest corner of the survey area during the present impact phase period (Figure 4).
- 3.6. *Mother-calf pairs*
- 3.6.1. During the present quarterly period, no young calf was sighted with the lone dolphin.
- 3.7. Activities and associations with fishing boats
- 3.7.1. During the present quarterly period, the single dolphin sighted was not engaged in any activities. Furthermore, it was not found to be associated with any operating fishing vessel during the present impact phase period.

- 3.8. Summary of photo-identification works
- 3.8.1. From September to November 2024, only 85 digital photographs were taken during the impact phase monitoring surveys for the photo-identification work.
- 3.8.2. During the lone sighting, one individual dolphin (WL243) was identified (see summary table in Annex III and photograph of the identified individuals in Annex IV).
- 3.9. Individual range use
- 3.9.1. Ranging patterns of the lone individual identified during the three-month study period was determined by fixed kernel method, and is shown in Annex V. Notably, WL243 mainly utilized West Lantau waters in the past, and seldom ventured into North Lantau waters. In fact, when it was previously re-sighted in North Lantau waters, such re-sightings always occurred near the southwestern end of the NWL survey area adjacent to the WL survey area.

### 4. Conclusion

- 4.1. During the present quarter of dolphin monitoring, no adverse impact from the activities of this construction project on Chinese White Dolphins was noticeable from general observations.
- 4.2. Although dolphins rarely occurred in the area of HKLR03 construction in the past and during the baseline monitoring period, it is apparent that dolphin usage has been dramatically reduced in NEL since 2012, and many individuals have shifted away completely from the important habitat around the Brothers Islands.
- 4.3. It is critical to continuously monitor the dolphin usage in North Lantau region to determine whether the dolphins are continuously affected by the construction activities in relation to the HZMB-related works, and whether suitable mitigation measure can be applied to revert the situation.

### 5. References

Buckland, S. T., Anderson, D. R., Burnham, K. P., Laake, J. L., Borchers, D. L., and Thomas, L. 2001. Introduction to distance sampling: estimating abundance of biological populations. Oxford University Press, London.

Hung, S. K. 2018. Monitoring of Marine Mammals in Hong Kong waters: final report (2017-18). An unpublished report submitted to the Agriculture, Fisheries and Conservation Department, 174 pp.

Hung, S. K. 2022. Monitoring of Marine Mammals in Hong Kong waters: final report (2021-22). An unpublished report submitted to the Agriculture, Fisheries and Conservation Department, 147 pp.

Jefferson, T. A. 2000. Population biology of the Indo-Pacific hump-backed dolphin in Hong Kong waters. Wildlife Monographs 144:1-65.

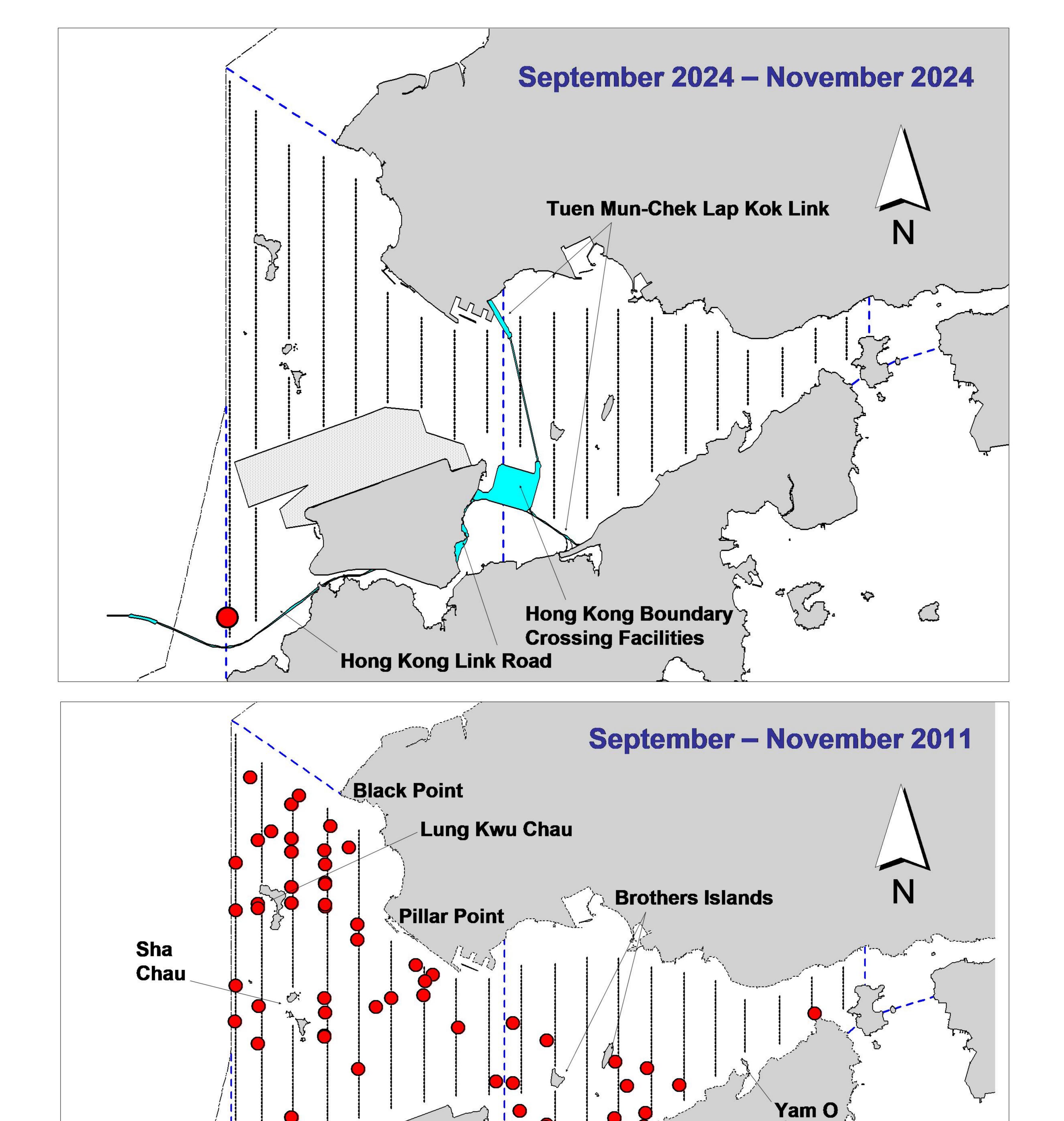


Figure 1. Distribution of Chinese White Dolphin sightings in Northwest and Northeast Lantau during HKLR03 impact phase (top) and baseline monitoring surveys (bottom)

Chek Lap Kok

Airport

Shum Shui Kok

Siu Ho Wan

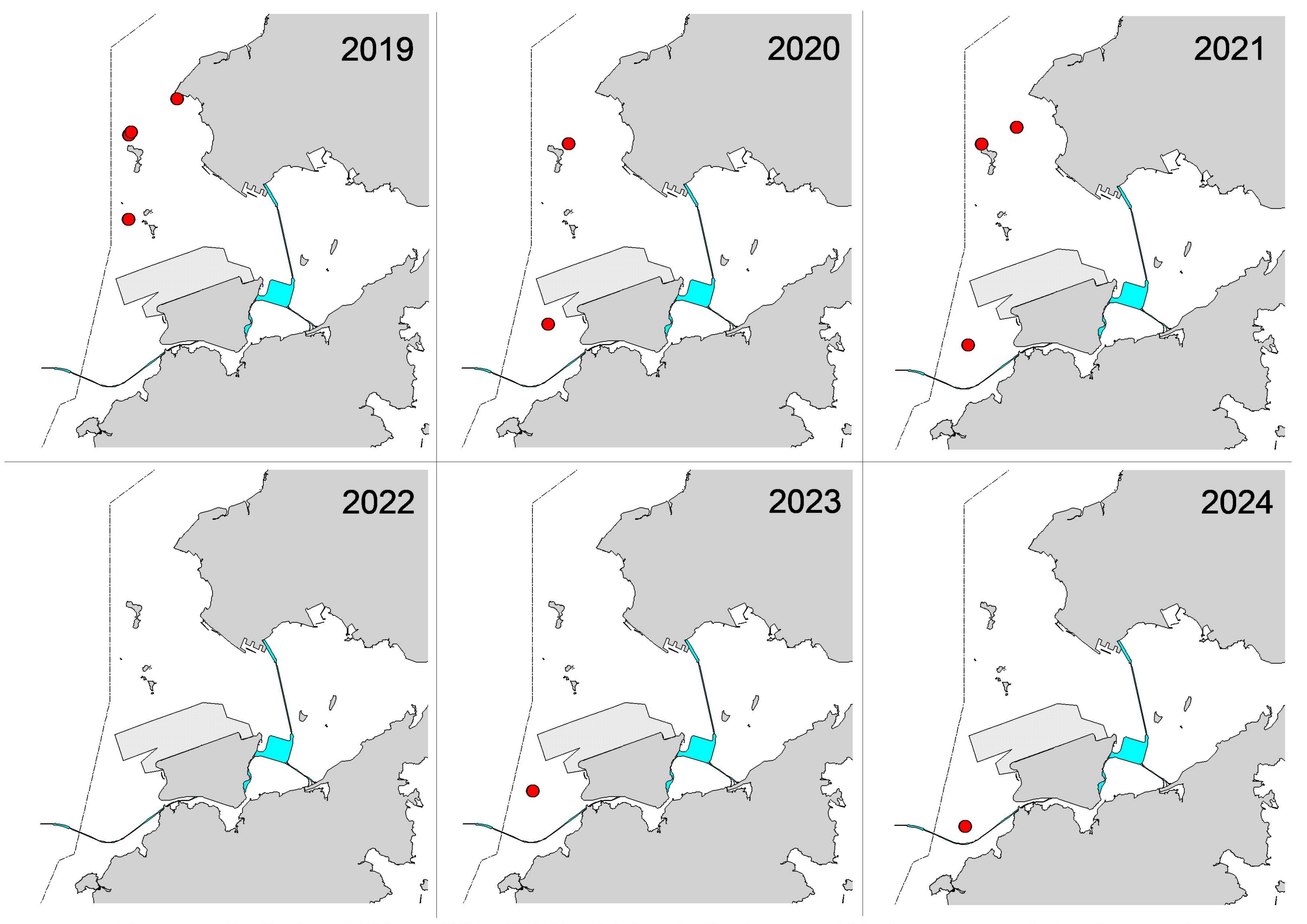


Figure 2. Distribution of Chinese White Dolphin sightings in Northwest and Northeast Lantau during the past six autumn quarters (September-November) of HKLR03 impact phase in 2018-23

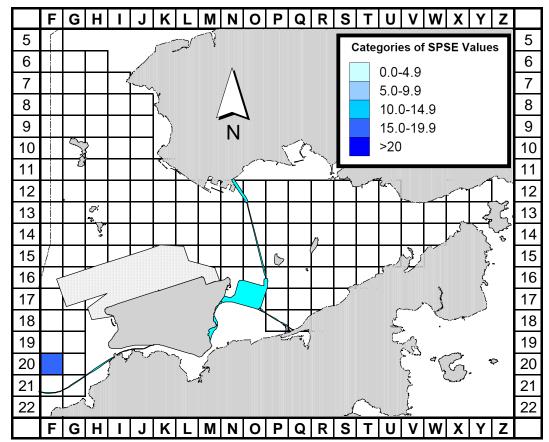


Figure 3a. Sighting density of Chinese White Dolphins with corrected survey effort per km<sup>2</sup> in Northeast and Northwest Lantau survey areas, using data collected during HKLR03 impact monitoring period monitoring period (Sep-Nov 24) (SPSE = no. of on-effort sightings per 100 units of survey effort)

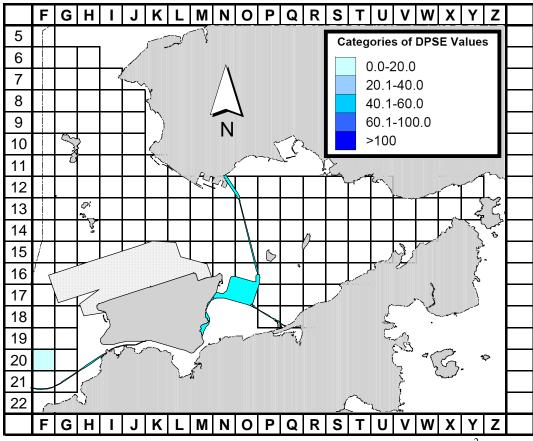


Figure 3b. Density of Chinese White Dolphins with corrected survey effort per km<sup>2</sup> in Northeast and Northwest Lantau survey areas, using data collected during HKLR03 impact monitoring period (Sep-Nov 24) (DPSE = no. of dolphins per 100 units of survey effort)

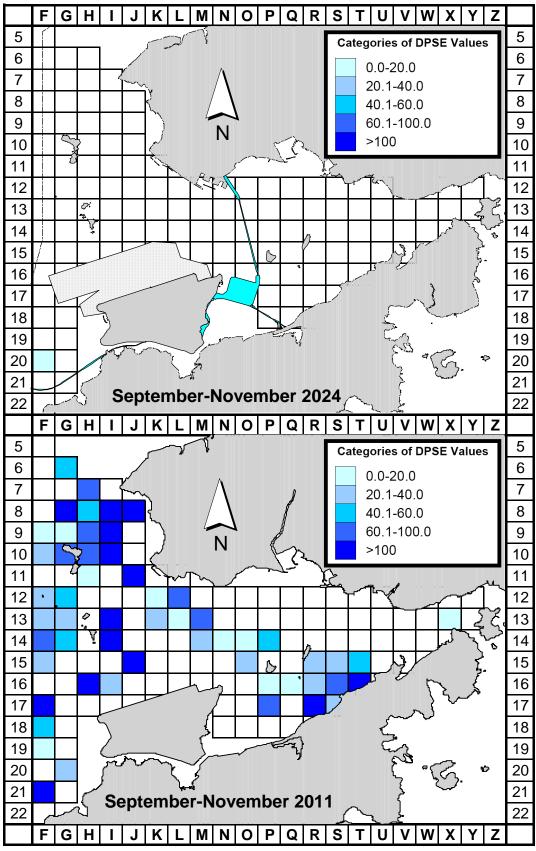


Figure 4. Comparison of density of Chinese White Dolphins with corrected survey effort per km² in Northwest and Northeast Lantau survey area between the impact monitoring period (September - November 2024) and baseline monitoring period (September-November 2011) (DPSE = no. of dolphins per 100 units of survey effort)

## Annex I. HKLR03 Survey Effort Database (September-November 2024)

(Abbreviations: BEAU = Beaufort Sea State; P = Primary Line Effort; S = Secondary Line Effort)

DATE	AREA	BEAU	EFFORT	SEASON	VESSEL	TYPE	P/S
04-Sep-24	NW LANTAU	1	3.11	AUTUMN	STANDARD36826	HKLR	Р
04-Sep-24	NW LANTAU	2	32.09	AUTUMN	STANDARD36826	HKLR	Р
04-Sep-24		1	2.70	AUTUMN	STANDARD36826	HKLR	S
04-Sep-24		2	10.80	AUTUMN	STANDARD36826	HKLR	S
04-Sep-24		2	33.42	AUTUMN	STANDARD36826	HKLR	Р
04-Sep-24		2	12.28	AUTUMN	STANDARD36826	HKLR	S
10-Sep-24		2	23.35	AUTUMN	STANDARD36826	HKLR	Р
10-Sep-24		3	3.21	AUTUMN	STANDARD36826	HKLR	Р
10-Sep-24		2	8.04	AUTUMN	STANDARD36826	HKLR	S
12-Sep-24		2	11.40	AUTUMN	STANDARD25686	HKLR	Р
12-Sep-24		3	24.90	AUTUMN	STANDARD25686	HKLR	Р
12-Sep-24		2	4.60	AUTUMN	STANDARD25686	HKLR	S
12-Sep-24		3	8.80	AUTUMN	STANDARD25686	HKLR	S
12-Sep-24		2	32.78	AUTUMN	STANDARD25686	HKLR	P
12-Sep-24		3	2.94	AUTUMN	STANDARD25686	HKLR	Р
12-Sep-24		2	12.28	AUTUMN	STANDARD25686	HKLR	S
12-Sep-24		3	1.00	AUTUMN	STANDARD25686	HKLR	S
16-Sep-24		2	21.43	AUTUMN	STANDARD25686	HKLR	P
16-Sep-24		3	4.20	AUTUMN	STANDARD25686	HKLR	Р
16-Sep-24		2	13.27	AUTUMN	STANDARD25686	HKLR	S
16-Sep-24		3	0.40	AUTUMN	STANDARD25686	HKLR	S
03-Oct-24	NE LANTAU	2	5.70	AUTUMN	STANDARD25686	HKLR	P
03-Oct-24	NE LANTAU	3	31.90	AUTUMN	STANDARD25686	HKLR	P
03-Oct-24	NE LANTAU	2	3.80	AUTUMN	STANDARD25686	HKLR	S
03-Oct-24	NE LANTAU	3	10.20	AUTUMN	STANDARD25686	HKLR	S
03-Oct-24	NW LANTAU	2	9.24	AUTUMN	STANDARD25686	HKLR	P
03-Oct-24	NW LANTAU	3	24.45	AUTUMN	STANDARD25686	HKLR	P
03-Oct-24	NW LANTAU	3	14.81	AUTUMN	STANDARD25686	HKLR	S
08-Oct-24	NW LANTAU	3	25.48	AUTUMN	STANDARD25686	HKLR	P
08-Oct-24 08-Oct-24	NW LANTAU	3	12.22	AUTUMN	STANDARD25686	HKLR	S
10-Oct-24	NW LANTAU	2	21.65	AUTUMN	STANDARD25686	HKLR	P
10-Oct-24	NW LANTAU	3	10.73	AUTUMN	STANDARD25686	HKLR	P
10-Oct-24 10-Oct-24	NW LANTAU	2	11.82	AUTUMN	STANDARD25686	HKLR	S
10-Oct-24	NW LANTAU	3	4.30	AUTUMN	STANDARD25686	HKLR	S
10-Oct-24	NE LANTAU	2	28.71	AUTUMN	STANDARD25686	HKLR	P
10-Oct-24		3	5.82	AUTUMN	STANDARD25686	HKLR	P
10-Oct-24	NE LANTAU	2	10.75	AUTUMN	STANDARD25686	HKLR	S
10-Oct-24	NE LANTAU	3	2.92	AUTUMN	STANDARD25686	HKLR	S
14-Oct-24	NW LANTAU	3	22.84	AUTUMN	STANDARD25686	HKLR	P
14-Oct-24	NW LANTAU	4	1.00	AUTUMN	STANDARD25686	HKLR	Р
14-Oct-24	NW LANTAU	3	10.16	AUTUMN	STANDARD25686	HKLR	S
14-Oct-24	NW LANTAU	4	1.80	AUTUMN	STANDARD25686	HKLR	S
04-Nov-24	NW LANTAU	2	33.88	AUTUMN	STANDARD25686	HKLR	Р
04-Nov-24	NW LANTAU	2	15.62	AUTUMN	STANDARD25686	HKLR	S
04-Nov-24	NE LANTAU	2	33.26	AUTUMN	STANDARD25686	HKLR	Р
04-Nov-24	NE LANTAU	3	2.70	AUTUMN	STANDARD25686	HKLR	Р
04-Nov-24	NE LANTAU	2	14.14	AUTUMN	STANDARD25686	HKLR	S
08-Nov-24	NW LANTAU	3	26.50	AUTUMN	STANDARD25686	HKLR	Р
08-Nov-24	NW LANTAU	3	11.10	AUTUMN	STANDARD25686	HKLR	S

Annex I. (cont'd)
(Abbreviations: BEAU = Beaufort Sea State; P = Primary Line Effort; S = Secondary Line Effort)

DATE	AREA	BEAU	EFFORT	SEASON	VESSEL	TYPE	P/S
15-Nov-24	NW LANTAU	2	19.64	AUTUMN	STANDARD25686	HKLR	Р
15-Nov-24	NW LANTAU	3	7.10	AUTUMN	STANDARD25686	HKLR	Р
15-Nov-24	NW LANTAU	2	10.76	AUTUMN	STANDARD25686	HKLR	S
15-Nov-24	NW LANTAU	3	0.50	AUTUMN	STANDARD25686	HKLR	S
18-Nov-24	NW LANTAU	2	3.90	AUTUMN	STANDARD25686	HKLR	Р
18-Nov-24	NW LANTAU	3	31.59	AUTUMN	STANDARD25686	HKLR	Р
18-Nov-24	NW LANTAU	2	2.70	AUTUMN	STANDARD25686	HKLR	S
18-Nov-24	NW LANTAU	3	12.21	AUTUMN	STANDARD25686	HKLR	S
18-Nov-24	NE LANTAU	2	25.93	AUTUMN	STANDARD25686	HKLR	Р
18-Nov-24	NE LANTAU	3	10.51	AUTUMN	STANDARD25686	HKLR	Р
18-Nov-24	NE LANTAU	2	9.18	AUTUMN	STANDARD25686	HKLR	S
18-Nov-24	NE LANTAU	3	5.08	AUTUMN	STANDARD25686	HKLR	S

### Annex II. HKLR03 Chinese White Dolphin Sighting Database (September-November 2024)

(Abberviations: STG# = Sighting Number; HRD SZ = Dolphin Herd Size; BEAU = Beaufort Sea State; PSD = Perpendicular Distance; BOAT ASSOC. = Fishing Boat Association; P/S: Sighting Made on Primary/Secondary Lines)

DATE	STG#	TIME	HRD SZ	AREA	BEAU	PSD	EFFORT	TYPE	NORTHING	EASTING	SEASON	BOAT ASSOC.	P/S
04-Nov-24	1	1019	1	NW LANTAU	2	76	ON	HKLR	816012	804580	AUTUMN	NONE	Р

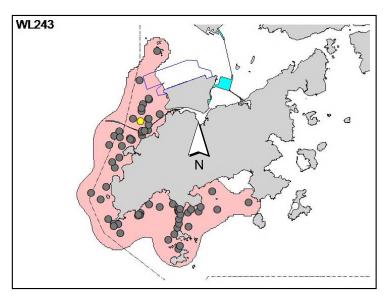
# Annex III. Individual dolphins identified during HKLR03 monitoring surveys in September-November 2024

ID#	DATE	STG#	AREA
WL243	04/11/24	1	NW LANTAU

Annex IV. One individual dolphin that was identified between September and November 2024 under HKLR03 impact phase monitoring surveys



Annex V. Ranging pattern (95% kernel ranges) of one individual dolphin that was sighted during HKLR03 impact phase monitoring period (note: yellow dots indicate sightings made in September-November 2024 during HKLR03 monitoring surveys)



## **APPENDIX K**

Waste Flow Table

### **Monthly Summary Waste Flow Table for 2024**

	Actu	al Quantities	of Inert C&I	O Materials G	enerated Mo	nthly	Actual	Quantities of C	&D Wastes	Generated N	Monthly
Month	Total Quantity Generated	Hard Rock and Large Broken Concrete	Reused in the Contract (Note 8)	Reused in Other Projects (Note 8)	Disposed as Public Fill (Note 6)	Imported Fill (Note 6)	Metals	Paper / Cardboard Packaging	Plastics (Note 3)	Chemical Waste	Others, e.g. general refuse (Note 8)
	(in '000m <sup>3</sup> )	(in '000m <sup>3</sup> )	(in '000m <sup>3</sup> )	(in '000m <sup>3</sup> )	(in '000m <sup>3</sup> )	(in '000m <sup>3</sup> )	(in '000kg)	(in '000kg)	(in '000kg)	(in '000kg)	(in '000m <sup>3</sup> )
Jan	18.027	0.000	0.000	18.027	0.000	0.000	0.000	0.000	0.000	0.000	0.013
Feb	8.762	0.000	0.000	8.762	0.000	0.000	0.000	0.000	0.000	0.000	0.000
Mar	18.689	0.000	0.000	18.689	0.000	0.000	0.000	0.000	0.000	0.000	0.000
Apr	14.353	0.000	0.000	14.353	0.000	0.000	0.000	0.000	0.000	0.000	0.020
May	17.829	0.000	0.000	17.829	0.000	0.000	0.000	0.000	0.000	0.000	0.013
Jun	15.363	0.000	0.000	15.363	0.000	0.000	0.000	0.000	0.000	0.000	0.000
Sub-total	93.023	0.000	0.000	93.023	0.000	0.000	0.000	0.000	0.000	0.000	0.046
Jul	13.966	0.000	0.000	13.966	0.000	0.000	0.000	0.000	0.000	0.000	0.020
Aug	15.036	0.000	0.000	15.036	0.000	0.000	0.000	0.000	0.000	0.000	0.033
Sep	14.416	0.000	0.000	14.416	0.000	0.000	0.000	0.000	0.000	0.000	0.026
Oct	13.557	0.000	0.000	13.557	0.000	0.000	0.000	0.000	0.000	0.000	0.007
Nov	13.220	0.000	0.000	13.220	0.000	0.000	0.000	0.000	0.000	0.000	0.000
Dec	0.000	0.000	0.000	0.000	0.000	0.000	0.000	0.000	0.000	0.000	0.000
Sub- total	70.195	0.000	0.000	70.195	0.000	0.000	0.000	0.000	0.000	0.000	0.085
Total	163.218	0.000	0.000	163.218	0.000	0.000	0.000	0.000	0.000	0.000	0.130

	Forecast of Total Quantities of C&D Materials to be Generated from the Contract*										
Total Quantity Generated	Hard Rock and Large Broken Concrete	Reused in the Contract	Reused in Other Projects	Disposed as Public Fill	Imported Fill	Metals	Paper / Cardboard Packaging	Plastics (see Note 3)	Chemical Waste	Others, e.g. general refuse	
(in '000m <sup>3</sup> )	(in '000m <sup>3</sup> )	(in '000m <sup>3</sup> )	(in '000m <sup>3</sup> )	(in '000m <sup>3</sup> )	(in '000m <sup>3</sup> )	(in '000kg)	(in '000kg)	(in '000kg)	(in '000kg)	(in '000m³)	
310.805	21.788	224.130	40.265	24.622	1362.000	10.000	4.600	0.500	3.400	2.350	

Notes: (1) The performance target are given in ER Appendix 8J Clause 14

- (2) The waste flow table shall also include C&D materials that are not specified in the Contract to be imported for use at the Site
- (3) Plastics refer to plastic bottles/containers, plastic sheets/foam from packaging material
- (4) The Contractor shall also submit the latest forecast of the amount of C&D materials expected to be generated from the Works, together with a break down of the nature where the total amount of C&D materials expected to be generated from the Works is equal to or exceeding 50,000m<sup>3</sup>.
- (5) All recyclable materials, including metals, paper / cardboard packaging, plastics, etc. will be collected by registered collector for
- (6) Conversion factors for reporting purpose: excavated (bulk): rock = 2.0 tonnes/m³; soil = 1.8 tonnes/m³ sand=1.9tonnes/m³ Metal=7.85tonnes/m3
- (7) Numbers are rounded off to the nearest three decimal places
- (8) 30T dump truck carries C&D waste of 8.0m<sup>3</sup>; 24T dump truck carries C&D waste of 6.5m<sup>3</sup>

## **APPENDIX L**

Summary of Environmental Licenses and Permits

Contract No. HY/2011/03 Hong Kong-Zhuhai-Macao Bridge Hong Kong Link Road – Section Between Scenic Hill And Hong Kong Boundary Crossing Facilities License & Permit Register



### **Summary of Environmental Licences and Permits Application and Status**

#### **Environmental Permit**

Date Application Submitted	Status	Date EP Issued	EP No.	EP Holder	Expiry Date
04.12.2014	VEP issued	22.12.2014	EP-352/2009/D	Highways Department	N/A
24.03.2016	VEP Issued	11.04.2016	EP-353/2009/K	Highways Department	N/A

Notification of Carrying Out Notifiable Works under Air Pollution Control (Construction Dust) Regulation

Date Notification Submitted	Notification Ref. No.	Valid Since	Expiry Date
25.05.2012	345690	01.06.2012	N/A

Notification of Carrying Out Notifiable Works under Air Pollution Control (Construction Dust) Regulation Form NB

Date Notification Submitted Notification Ref. No.		Valid Since	Expiry Date
31.07.2015	391702	31.07.2015	N/A

Billing Account for Disposal of Construction Waste

Date Application Submitted	Account No	Valid Since	Expiry Date
01.06.2012	7015313	27.06.2012	N/A

Chemical Waste Producer Registration

Date Registration Submitted	Waste Producer No.	Date Registration Issued	Major Waste Type	Expiry Date
20.06.2012	5213-950-C1169-43	12.07.2012	Spent lubricating oil, spent flammable liquid (diesel), surplus paint, spent organic solvent and their containers, spent batteries, soil containing mineral oil	N/A

#### Construction Noise Permit

Item No.	Date Application Submitted	Works Area Applied	Description	Status	CNP No.	Valid from	Until
1	10.05.2024	All Works Area	All Works	CNP issued on 24.05.2024	GW-RS0470-24	21.06.2024 1900	20.12.2024 2300

## **APPENDIX M**

Record of "Notification of Environmental Quality Limit Exceedances" and Record of "Notification of Summons and Prosecutions"

### **Summary of Notifications of Summons and Prosecutions**

Total No. of Notifications of Summons / Prosecutions Received	No. of Notifications of Summons / Prosecutions Received during Reporting Period	Status of Notifications of Summons / Prosecutions
0	0	N/A

Contract No. HY/2011/03 -

Hong Kong- Zhuhai- Macao Bridge

Hong Kong Link Road Section between Scenic Hill and Hong Kong Boundary Crossing Facilities

Notifications of Environmental Quality Limits Exceedances Notification No.: 308 ver 0

Date of Notification: 9 December 2024

Works Inspected: Not Applicable

Monitoring Location: NEL & NWL

Parameter: Ecology (Chinese White Dolphin Monitoring)

Action & Limit	Levels		Monitoring Results	
	North Lan	tau Social Cluster	The guester of Contember 2024 November 2024	
	Action Level (AL)	Limit Level (LL)	The quarter of September 2024 – November 2024	
Northeast Lantau (NEL)	STG < 4.2 & ANI < 15.5	NEL: (STG < 2.4 & ANI <8.9)	<u>STG=0; ANI=0</u>	
Northwest Lantau (NWL)	STG < 6.9 & ANI < 31.3	and NWL: (STG < 3.9 & ANI <17.9)	STG=0.28; ANI=0.28	

#### Notes:

- 1. STG means quarterly encounter rate of number of dolphin sightings.
- 2. ANI means quarterly encounter rate of total number of dolphins.
- 3. For North Lantau Social Cluster, AL will be triggered if either NEL or NWL falls below the criteria; LL will be triggered if both NEL and NWL fall below the criteria.
- 4. **Bold Italic** means AL exceedances.
- 5. Bold Italic with underline means LL exceedances

#### Possible reason for Limit Level Non-compliance:

There was a Limit Level exceedance of dolphin monitoring for the quarterly monitoring data (between September 2024 and November 2024). According to the contractor's information, toe loading removal works were undertaken for HKLR03 during the quarter of September 2024 – November 2024.

There is no evidence showing the current LL non-compliance directly related to the construction works of HKLR03 (where the amounts of working vessels for HKLR03 have been decreasing), although the generally increased amount of vessel traffic in NEL during the impact phase has been partly contributed by HKLR03 works since October 2012. It should also be noted that work area under HKLR03 (adjoining the Airport Island) situates in waters which has rarely been used by dolphins in the past, and the working vessels under HKLR03 have been travelling from source to destination in accordance with the Marine Travel Route to minimize impacts on Chinese White Dolphin (CWD). In addition, the contractor will implement proactive mitigation measures such as avoiding anchoring at Marine Department's designated anchorage site – Sham Shui Kok Anchorage (near Brothers Island) as far as practicable.

Hong Kong-Zhuhai-Macao Bridge Authority (HZMBA) for the Mainland section of Hong Kong-Zhuhai-Macao Bridge (HZMB) has commenced an survey on fisheries resources and CWD in the Mainland waters. During the one-year HZMBA survey between August 2015 to August 2016, the findings of the HZMBA survey on CWD sighting and photo-identification works which provide solid evidence that some CWD that were previously more often sighted in HK waters have expanded their ranges into the Mainland waters, and some with reduced usage in HK waters. These data were mentioned in Monitoring of Chinese White Dolphins in Southwest Lantau Waters – Ninth Quarterly Report (March to May 2017) which is available on ENPO's website.

#### Actions taken/ to be taken:

Inform the IEC, ENPO, ER/SOR and Contractor

The ETL informed IEC, ENPO, SOR and Contractor via email on 9 December 2024.

#### Repeat statistical data analysis to confirm findings and check monitoring data:

A two-way ANOVA with repeated measures and unequal sample size was conducted to examine whether there were any significant differences in the average encounter rates between the baseline and impact monitoring periods. The two variables that were examined included the two periods (baseline and impact phases) and two locations (NEL and NWL).

For the comparison between the baseline period and the present quarter (38th quarter of the impact phase being assessed), the p-values for the differences in average dolphin encounter rates of STG and ANI 0.0003 and 0.0024 respectively in the present quarter. Even if the alpha value is set at 0.01, significant differences were still detected between the baseline and present quarter in both the average dolphin encounter rates of STG and ANI.

For comparison between the baseline period and the cumulative quarters in impact phase (i.e. first 49 quarters of the HKLR03/TMCLKL monitoring programme phase being assessed), the p-values for the differences in average dolphin encounter rates of STG and ANI were 0.000000 and 0.000000 respectively. Even if the alpha value is set at 0.00001, significant differences were still detected in both the average dolphin encounter rates of STG and ANI (i.e. between the two periods and the locations).

Review all available and relevant data, including raw data and statistical analysis results of other parameters covered in the EM&A, to ascertain if differences are as a result of natural variation or previously observed seasonal differences:

The AFCD monitoring data during September 2024 to December 2024 has been reviewed by the dolphin specialist. During the same quarter, no dolphin was sighted at all from 241.50 km of survey effort on primary lines in NEL and NWL. This review has confirmed that the extremely rare occurrence of dolphins reported by the HKLR03 monitoring surveys in autumn 2024 in NEL and NWL survey area is accurate.

#### Recommendations/ mitigation measures/ actions if necessary:

Review to ensure all the dolphin protective measures are fully and properly implemented and advise on additional measures if necessary:

All dolphin protective measures are fully and properly implemented in accordance with the EM&A Manual, EIA report and EP. According to the Regular Marine Travel Route Plan, the travelling speed of vessels must not exceed 5 knots when crossing the edge of the Brothers Marine Park. The Contractor will continue to provide training for skippers to ensure that their working vessels travel from source to destination to minimize impacts on Chinese White Dolphin and avoid anchoring at Marine Department's designated anchorage site - Sham Shui Kok Anchorage (near Brothers Island) as far as practicable. Also, it is recommended to complete the marine works of the Contract as soon as possible so as to reduce the overall duration of impacts and allow the dolphins population to recover as early as possible.

ET will keep reviewing the implementation status of the dolphin related mitigation measures and remind the contractor to implement the relevant measures.

It was also recommended that the marine works footprint (e.g., reduce the size of peripheral silt curtain) and vessels for the marine works should be reduced as much as possible, and vessels idling / mooring in other part of the North Lantau shall be avoided whenever possible.

HyD updated that the draft map of the proposed Brothers Marine Park (BMP) was gazetted in February 2016. ENPO updated that the BMP was approved by the Chief Executive in the Executive Council in August 2016. The ETs were reminded to update the BMP boundary in the Regular Marine Travel Route (RMTR) Plan. The BMP was designated on 30 December 2016. It was suggested that the protection measures (e.g. speed limit control) for the approved BMP shall be brought forward so as to provide a better habitat for dolphin recovery. It was noted that under the latest RMTR Plan, the contractors have committed to reduce the vessel speed in BMP.

The marine travel route will shift along the edge of the Brothers Marine Park as much as practical under the RMTR Plan. It was noted that even though marine vessels may moor within the mooring site of BMP, commercial activities including loading / unloading / transshipment are not allowed except a permit is obtained. The HZMB works vessels were recommended to avoid the BMP.

It was noted that starting from January 2016, HSF from the SkyPier will be re-routed north to the northern edged of the Sha Chau and Lung Kwu Chau Marine Park. While the HSF will reduce speed to 15 knots, the associated disturbance may still affect CWD in the area. It was implied that the CWDs in the area shall be closely followed.

There was a discussion on exploring possible further mitigation measures, for example, controlling the underwater noise. It was noted that the EIA reports for the projects suggested several mitigation measures, all of which have been implemented.

Reviewed by	Claudine Lee	Title :	ET Leader
	Clare.	Date :	27 January 2025
Copied to	Supervising Officer, ENPO/ IEC, Contractor		

## **APPENDIX** N

Cumulative Statistics on Complaints

#### Complaint Register

Complaint No.	Received Date	Received Time	Source	Category	Complaint Details	Location	Improvement Measures Taken	Status	Remarks
COM-2012-008	22-Oct-2012	16:41	EPD	Environmental (Water Pollution)	X先生投资乘涌搜粤到出港港港大橋地館:有污水排到海中(懷疑是油污),污染環境,要求跟進及回獲。(Photos attached), The "phenomenon"was observed over the past week. The photos attached were taken on 19.10.2012, 22.10.2012 and 23.10.2012	Portion X	The pelican barge as shown in the photos provided on 24 October 2012 did not belong to the Contractor.	Closed	-
COM-2012-009	05-Nov-2012	-	1823 CASE: 1- 391341859	Environmental (Noise and light)	The citizen complained about noise and light pollution from the barges working on the Zhuhai Macau Bridge project. Barge machinery working to about 10pm at night and sometimes can be heard intermittently through the night. The noise is more audible because the machinery is sited on/over the water.	Portion X	The Contractor has adjusted the emission angle of the lights on working vessels with a view to minimizing the glaring effect to the adjoining residential areas	Closed	-
COM-2012-009(2)	11-Nov-2012	-	1823 CASE: 1- 391341859	Environmental (Noise, water quality & air quality	The complainant noted that the barges are still working on a Sunday, up until 10pm at night, very noisy, causing pollution of the water and at times expelling black smoke from their engines. A photograph taken at 10.40am on Sunday 11 November 2012 was attached.	Portion X	-	Closed	-
COM-2012-009(3)	14-Nov-2012	-	1823 CASE: 1- 391341859	Environmental (Noise)	The complainant did not accept the reply. He further said that "All staff has to do is come out either at night or a Sunday to check, so easy. If this continues I will have no choice to call the police out."	Portion X	The Contractor has taken the following further mitigation measures for the reclamation works: (a) Mitigation Measures for Noise Nuisance:  - Improvement of noise covers onto the generators / motors on barges; and - Increase frequency of applying lubricant to all moving parts and gear wheels of the working barges. (b) Mitigation Measures for Smoke Emission: - Increase frequency of maintenance and checking of engines on barges that may emit smoke; and - Installation/ replacement of smoke suppression device such as air filter, at engines where necessary.	Closed	-
COM-2012-010(1)	06-Nov-2012	-	<a display.githus.gith<="" href="https://display.github.gith&lt;/td&gt;&lt;td&gt;Environmental&lt;br&gt;(Noise)&lt;/td&gt;&lt;td&gt;The complainant stated that lately work has started opposite Le Bleu Deux estate using barges. The work in process is generated high level of noise from powered tools used on those barges. Even if the noise was acceptable on weekdays during daytime, it is definitely creating nuisance to local resident at right (past 7pm) and on Sunday. Basically as 5 November 12 evening, he could not leave his window open as the elevel of noise prevent his baby to sleep and he could not even hear the 17 his his flat. the noise coming from the site is higher then the sounds from my TV. He would like to know what measure you are planning to put in place to address this issue. He did not think that the current level of noise are acceptable past 7pm and on Sunday.&lt;/td&gt;&lt;td&gt;Portion X&lt;/td&gt;&lt;td&gt;-&lt;/td&gt;&lt;td&gt;Closed&lt;/td&gt;&lt;td&gt;-&lt;/td&gt;&lt;/tr&gt;&lt;tr&gt;&lt;td&gt;COM-2012-010(2)&lt;/td&gt;&lt;td&gt;15-Nov-2012&lt;/td&gt;&lt;td&gt;-&lt;/td&gt;&lt;td&gt;&lt;a href=" https:="" td=""><td></td><td>The noise can be very annoying, on days depending of the wind direction, you are making more noise than the plane taking off (I measured it myself), to give you an idea of the disturbance you are creating again. I would also like to bring an other topic baside the noise. Since the beginning of the fling operation, very strong small of exhaust pipe gas can be small in the residential area and I think this is a huge health concern for the local population. On certain days when the wind is blowing towards the residential areas, I have the feeling that there is a diesel engine running in my living room! I would like to know how you are planning to address this?</td><td>Portion X</td><td>-</td><td>Closed</td><td>-</td></a>		The noise can be very annoying, on days depending of the wind direction, you are making more noise than the plane taking off (I measured it myself), to give you an idea of the disturbance you are creating again. I would also like to bring an other topic baside the noise. Since the beginning of the fling operation, very strong small of exhaust pipe gas can be small in the residential area and I think this is a huge health concern for the local population. On certain days when the wind is blowing towards the residential areas, I have the feeling that there is a diesel engine running in my living room! I would like to know how you are planning to address this?	Portion X	-	Closed	-

COM-2012-010(3)	15-Nov-2012 19-Nov-2012	- EPD	(Noise, water quality) & air quality & air quality   - Noise   - Suspec   - Suspec   - Environmental   - The com	complainant has copied his reply from HyD dated 15 Nov 2012 to EPD and Health Department and he further ainted not he following issues:  e nuisance generated by diesel engine;  el de devalust pipe again his residence: and sected marine water pollution (see encicsed photo).  complainant also requested EPD to install noise and air quality monitoring at Le Bleu Deux estate.  complainant filled again a complaint for the strong exhaust pipe furnes smell coming for the construction site in Tung  tonight as well as the extremely high level of noise as at at 10:30 pm (19/11/12).	WA6 Portion X WA6	Noise from blowing from from vessels and barges and Metallic Parts thrown on Ground - Reminded the Contractor to requise the capatins of the vessels and barges not blowing the horn except in case of emergency or prevention of ship collisions/serious safety matters;  The supervision teams would enhance their light control on the vessels and barges working at that location, and monitor the situation and take corresponding actions; and - To enhance the work force of RSS to supervise each step of construction activities and the use of hand tools until the completion of the site office erection.  Noise from Engines and Cranes of the Barges during Marine Operation - Installation of noise covers onto the generators / motors on all working barges; - Increase frequency of applying bufficient to all moving parts and gear wheels of the working barges to avoid generation of abnormal sound; and - Review of working hours for the reclamation works and switching off all unnecessary machinery and plants at night time and	Closed	-
COM-2012-010(5)	24-Nov-2012 25-Nov-2012	13:42 hrs. EPD (cc to HyO)  22:02 hrs. 22:08 hrs. EPD (cc to HyO)	(Air quality and Noise) - power ( - engine - noise fr - engine - boats b Gas emit - power ( - marine The com afternoor noise of multiple r floating t floating t A ptcture floating t A At 21:56	cise is coming for the following sources: or generator nes from the barges used for marine operation from the cranes use of the construction barges. In from the cranes use of the construction barges. In from the boat used to transport staff in and out. Showing their horn late in the evening and at night missions: or generators ne operation maplainant file again a complaint against the strong exhaust pipe emission flowing towards le Bleu Deux estate this on 24/11/10 at 13.47. Ican assure you that is it not 'not that bad' whatever that means for you. And again strong of metallic parts being thrown on the ground. I thought you have already sorted out that problem according to your le replies to my complaints since July???"  ures taken this morning (25/11/1/2) around 9:30am-10am showing the water pollution in different area outside the g barriers.  56 hrs., boat used by the Highway Department against blew their horn repetitively at close proximity from the nitial estate.	WA6	Sundays.  Noise from power generators  *All generators shall be either screened or covered by adequate sound reducing materials;  *All generators shall be either screened or covered by adequate sound reducing materials;  *All generators shall be either screened or covered by adequate sound reducing materials;  *All generators stakladed in front of Le Bleu Deux estate will be switched off at 19:00 hrs, except two generators will be kept running up to 22:00 hrs, except two generators will be kept running up to 22:00 hrs, except two generators will be kept running up to 22:00 hrs, except two generators will be terminated in phase starting from 6 December 2012.  **Exhaust Fume Emission**  **Tight control on using the machine and generators in the vicinity of Le Bleu Deux estate; and  **Closely monitor the frequency on engine cleansing and replacement of dust filter.  **Change d Sea Water in Yellow**  **The Contractor was reminded to move their vessels and barges at areas with adequate water depth as practically as possible.		
COM-2012-012(1)	13-Nov-2012	22:27 hrs. HyD	(Noise) used on	again your site continues to work late. The attached photo was taken at 10.15pm on Tuesday 13 Nov. The machinery on the barges is very notey. Why do you continue to work till 10pm and why do you work on a Sunday. Surely this is fled as a construction site for which you are in breach of various ordinances. An early reply is appreciated.	Portion X	The following further mitigation measures during the course of the reclamation works will be taken:  Installation of noise covers onto the generators / motors on all working barges.  Increase frequency of applying lubricant to all moving parts and gear wheels of the working barges to avoid generation of abnormal sound; and  Review of working hours for the reclamation works and switching off all unnecessary machinery and plants at nighttime and Sundays.	Closed	-
COM-2013-015	17-Jan-2013	- EPD		omplainant raised that construction dust was arising from construction site of China State Contruction Engineering Kong) Ltd near Siu Ho Wan Sewage Treatment Works due to insufficient dust suppression and inadequate wheel	WA3	The Contractor of HY/2011/03 would take the following actions with immediate effect  1 or ensure no loosed earth material exposed at the edges of eth stockpiled earth materials i.e. to prevent erosion by wind and water:  1 or cover the stockpiled earth material by adequate trapatin;  1 or enhance the frequency of watering (3 times per day) onto existing haul road and other area as appropriate; and  1 or enhance the frequency of watering (3 times per day) onto existing haul road and other area as appropriate; and  1 or install a water sprinkler system to enhance the existing dust suppression measures once the water point is ready for water supply by WSD.	Closed	

COM-2013-016	18-Jan-2013	-	EPD	Environmental (Water)	The complainant advised that turbid water and concrete/cement has been arising from the Hong Kong-Zhuhal-Macao Bridge Hong Kong Projects to marine water. The complainant did not specify the soure of the turbid water and concrete/cement.	N/A	-	Closed	-
COM-2013-018	02-Mar-2013	-	НуD	Environmental (Noise)	The complainant advised that "It seems that the Contractor's cranes operating on the barges are again in need of bit of lubricant, as this evening i.e. 2 March 2013, the cranes are again polluting the neighborhood with intolerable noise." The complainant requested Mr. Ng from EPD to take note of this complaint and expected a detailed report.	Portion X	The Contractor has been reminded to continue the process of applying lubricant/ grease to all barges which are to be worked in the site area near Le Bleu Deux.	Closed	-
COM-2013-018 (2)	04-Mar-2013	-	EPD	Environmental (Noise)	The complainant complained that the cranes operating on the barges for the HZMB HK project generating squeak noise in the evening of 1 March 2013 causing an annoyance to him/her.	Portion X	The Contractor implemented the following measures:  - Briefing given to the operator for the proper operation of marine vessels; - Keep adequate routine maintenance: - Minimize the quantities of plant after 7pm; & - Review the working hours of night time works and switch off all unnecessary machinery and plants at night time.	Closed	-
COM-2013-018 (3)	13-Mar-2013	-	HyD	Environmental (Noise)	The complainant asked what noise mitigation the Contractor was taking. The complainant pointed out that the noise in question was so strong that it woke up his baby girl.	Portion X	-	Closed	-
COM-2013-018 (4)	22-Mar-2013 24-Mar-2013	14:19 hrs	НуО	Environmental (Noise)	The complainant complained that "the lifting appliance was operated gently and softly to keep the noise emission as low as possible" but the noise still wede up his baby "Luticant was regularly applied to smoothen all moving parts and gear wheels of the working barges" that did not seem to be the case at all.  The complainant pointed that the crane operating at 10:27 hrs on 24 March 2012 needed lubricant.	Portion X	The Contractor will keep on closely monitoring the situation and carry out the necessary noise miligation measures while barges are working in the site area nearby residential area.	Closed	-
COM-2013-018 (5)	31-Mar-2013 1-Apr-2013		НуD	Environmental (Noise)	The complainant complained that noise emitted from a crane at 10:19 hrs. The complainant further complained that noise was generated from a barge at 07:30 hrs.	Portion Y	-	Closed	-
COM-2013-018 (6), (7) & (9)	15-Apr-2013	15:41 hrs	EPD	Environmental (Noise)	The complainant complained that machinery noise generated from the construction site near Tung Chung Development Plet operating for the Hong Kong-Quihael-Macao Bridge Hong Kong during the normal working hours on 6 April 2013 and 13 April 2013 and the late evening of 10 April 2013 causing nuisance to public.	Portion X	The Contractor has been reminded to comply with CNP conditions for construction works undertaken during restricted hours. To minimize the potential noise impact during restricted hours and non-restricted hours, the Contractor has implemented the following additional measures: - Firefing given to the operator of the barges for proper operation of marine vessels; - Operating barge by experienced operators only; - Koeping adequate routine maintenance for barges e.g. application of lubricants into moving parts in order to minimize squeak noise; - Install noise covers onto noisy equipment where practicable Remind subcontractor only well-maintained plant should be operated on-site Minimized the quantities of plant used after 7pm as far as practicable; - Speed up of construction works in order to shorten the duration (days) of potential noise impact/nuisance to the surrounding environment; and - Regular review of working hours for night time works and switch off all unnecessary machinery and plants at night time.	Closed	-

COM-2013-018 (11)	28-Apr-2013	15:44	EPD	Environmental (Noise)	The complainant complained that machinery noise generated from the reclamation site near Tung Chung Development Pier at around 22:00 of 28 April 2013 causing nulsance to public.	Portion X	The Contractor has been reminded to comply with CNP conditions for construction works undertaken during restricted hours.  To minimize the protential noise impact during restricted hours, the Contractor has implemented the following additional measures:  - Briefing given to the operator of the barges for proper operation of marine vessels;  - Operating barge by experienced operators only;  - Keeping adequate routine maintenance for barges e.g. application of lubricants into moving parts in order to avoid squeak noise;  - Install noise covers onto noisy equipment where practicable.  - Remind subcontractor only well-maintained plant should be operated on-site.  - Speed up of construction works in order to shorten the duration (days) of potential noise impact/nuisance to the surrounding environment; and  - Regular review of working hours for night time works and switch off all unnecessary machinery and plants at night time.	Closed	-
COM-2013-022	08-Apr-2013	-	EPD	Environmental (Water)	The complaint alleged that oil was dumped from various vessels operating for HZMB HK projects near Tung Chung Development Pier over the past few months. Photos were provided by the complainant.	Portion X	The Contractor has checked the photos provided by the complainant and confirmed that the vessels and boats shown in the photos do not belong to Contract No. HY/2011/03.As this complaint is not related to this Contract, no follow up action is required. The Contractor has reminded their subcontractors to implement the measures recommended in the Spill Response Plan (SRP) in case of accidental release of oils from vessel.	Closed	-
COM-2013-022(2)	23-May-2013	09:15 hrs	EPD	Environmental (Water)	This complaint was a follow-up of a previous complaint received by EPD on 8 April 2013 regarding oil sticks caused by vessels. It was alloged that oil was still being dumped from various vessels operating for HZMB HK projects near Tung Chung Development Pier over the past few months. On the other hand, the complainant would also like to know whether the owners of the vessels could present engine oil disposal records for the vessels which supported the HZMB project.	Portion X	The Contractor has reminded their subcontractors to implement the measures recommended in the Spill Response Plan in case of accidental release of oils from vessel and handle the chemical waste (waste oil) in accordance with the requirements provided in the EM&A Manual.	Closed	-
COM-2013-023	02-May-2013	-	HyD	Environmental (Noise)	The complainant alleged that there were metal parts dropped on the ground creating noise at 12:58 on 1 May 2013	WA6	If there are metal handling works, the Contractor will not carry out the metal handling works in early morning in order to minimize potential noise disturbance as far as practicable in future.	Closed	-
COM-2013-024	23-May-2013	09:50 hrs	EPD	Environmental (Noise)	A complaint was received on 23 May 2013 regarding noise generated from dropping metal parts on numerous occasion on the pier oppositie Le Blau Deux at around 08-45 to 10:00 hrs of 18 May 2013 and loading/unloading activities creating noise disturbance by the contractor of HY/2011/03.	WA6	If there are metal handling works, the Contractor will not carry out the metal handling works in early morning in order to minimize potential noise disturbance as far as practicable in future.	Closed	-
COM-2013-027	29-Jun-2013	10:02 hrs	RSS	Environmental (Noise)	A complaint was received on 29 June 2013 regarding noise generated from the works area near the site office (WA6) around 10:00 hrs on 29 June 2013	WA6	The Contractor was recommended to minimize the potential noise impacts generated from the construction sites as far as practicable in future.	Closed	-
COM-2013-033	13-Sep-2013	Around 22:00 hrs	RSS	Environmental (Noise)	A complaint was received regarding the noise nuisance from barge at about 22:20 hrs on 13 September 2013 and 02:30 hrs on 14 September 2013.	Portion X	The Contractor has been reminded to comply with CNP conditions for construction works undertaken during restricted hours. To minimize the potential noise impact during restricted hours, the Contractor has implemented the following additional measures: -Minimized the quantities of plan tosed after 7 pm as fra as practicable; and - Regular review of working hours for night time works and switch off all unnecessary machinery and plants at night time.	Closed	-
COM-2013-034	17-Sep-2013	-	HyD	Environmental (Noise)	A complaint was received on 17 September 2013 regarding the noise nuisance from tree transplanting activities in the morning of 14 September 2013.	Portion Y	The Contractor has been reminded to comply with CNP conditions for construction works undertaken during restricted hours.  To minimize the potential noise impact during restricted hours, he Contractor has implemented the following additional measures:  - Minimized the quantities of plant used after 7pm as far as practicable; and  - Powerlar raider of plant used of plant used of the planting of t	Closed	-
COM-2013-037	8-Oct-2013 9- Oct-2013 16- Oct-2013	-	Supervising Officer's Representative	Environmental (Noise)	The complainant complained the noise from barge operation from 21:30 to 22:30 hrs on 4 October 2013.  The complainant complained that several loud bargs were heard starting from 21:00 hrs on 7 October 2013.  The complainant complained that it was very noisy at the noon of 14 October 2013.	Portion X	The Contractor has been reminded to comply with CNP conditions for construction works undertaken during sestricted hours. To minimize the potential noise impact during restricted hours, the Contractor has implemented the following additional measures: -minimize the quantities of plant used during restricted hours as far as practicable; and -regular review of working duration for restricted hours works and switch off all unnecessary machinery and plants during restricted hours.	Closed	-

COM-2013-041	31-Oct-2013	21:52 hrs	EPD	Environmental A complaint was received on 31 October 2013 regarding the noise generated from a barge being moved by a tug boat in the N/A	The Contractor has been reminded to comply with CNP conditions for construction works undertaken during restricted hours.	Closed	-
				(Noise) morning of 31 October 2013 (around 05:55).	To minimize the potential noise impact during restricted hours, the Contractor has implemented the following additional measures:  - minimize the quantities of just used during restricted hours as the as practicable; are practicable; and  - regular review of working duration for restricted hours are has practicable; and  - regular review of working duration for restricted hours works and switch off all unnecessary machinery and plants during the night- time and early morning period (7pm to 7am).		
COM-2013-043	11-Nov-2013	-	EPD	Environmental (Noise)  A complaint was received on 11 November 2013 regarding a barge moving through the southern channel of HyD's construction site after 23:00 hrs on 8 November 2013.	nX The Contractor has been reminded to comply with CNP conditions for construction works undertaken during restricted hours. To minimize the potential noise impact during restricted hours, the Contractor has implemented the following additional measures: - minimize the quantities of plant used during restricted hours as far as practicable; and - regular review of working duration for restricted hours works and switch off all unnecessary machinery and plants during restricted hours.	Closed	-
COM-2013-045	27-Dec-2013	-	НуО	Environmental (Noise)  A complaint was received on 27 December 2013 regarding barges operating at the south channel of Portion X in the afternoon of 26 December 2013.	n X  The Contractor has been reminded to comply with CNP conditions for construction works undertaken during restricted hours.  To minimize the potential noise impact during restricted hours, the Contractor has implemented the following additional measures:  - minimize the quantities of jack russed using restricted hours as ra practicable;  - regular review of working duration for restricted hours and switch off all unnecessary machinery and plants during restricted hours.	Closed	-
COM-2014-046	16-Jan-2014	17:22 hrs	HyD	Environmental A complaint was received on 16 January 2014 regarding heavy exhausts generated at around 8 a.m. and 10 a.m. over past few months and or even midnight.	The Contractor has implemented the following measure to minimize exhaust furnes generated from machinery:  - Maintenance for the all machinery regularly.	Closed	-
COM-2014-048	18-Jan-2014		EPD	Environmental A complaint was received on 18 January 2014 regarding blackish mud along the edge of the construction site of Hong Kong-Portio (Other: Blackish mud)  A complaint was received on 18 January 2014 regarding blackish mud along the edge of the construction site of Hong Kong-Portio (Other: Blackish mud)  A complaint was received on 18 January 2014 regarding blackish mud along the edge of the construction site of Hong Kong-Portio (Other: Blackish mud)  A complaint was received on 18 January 2014 regarding blackish mud along the edge of the construction site of Hong Kong-Portio (Other: Blackish mud)	1X Based on the investigation results, it is considered that the blackish mud raised in the complaint was not related to HKLR03 Contract. In this case, no follow up action is required.	Closed	-
COM-2014-050	24-Mar-2014		EPD	Environmental A complaint was received by EPD on 24 March 2014. The complainant advised that there was dredged material found being (Other: Dredged mixed with soil in the construction site of Hong Kong-Zhuha-Macao Bridge Hong Kong Link Road Project in the vicinity of Marine Sediment)  (ZOA) headquarters and transported out of the site. The complainant suspected that there was improper disposal of dredged marine sediment.	1 X Based on the investigation results, it is considered that the complaint is invalid. In this case, no follow up action is required.	Closed	-
COM-2014-051	29-Apr-2014	-	SOR		n X Based on the Contractor's site dairy and our investigation, no non-compliance was identified.	Closed	-
COM-2014-053	02-May-2014	-	EPD	(Noise)  Environmental A complaint was received by EPD on 1 May 2014. The complainant advised that there was noise nuisance arising during the evening of 1 May 2014.	n X The Contractor has been reminded to comply with CNP conditions for construction works undertaken during restricted hours.  To minimize the potential noise impact during restricted hours, the Contractor has implemented the following additional measures:  - minimize the quantities of plant used during restricted hours as far as practicable; and  - regular review of working duration for restricted hours works and switch off all unnecessary machinery and plant during restricted hours.	Closed	-
COM-2014-063	03-Dec-14		Arup	Environmental (Noise)  According to Arup's email to CSCE and DCVJV on 3 December 2014, "A resident living in Le Bleu Duex addressed a complaint to CE of HyD at about 20:04 hrs last night. He complained about the noise nuisance coming from site office since 19:30 hrs last night. epetitively metal parts had been dropped on the ground by people who seem to be loading or unloading a boat at the pier. Noise was still going on right now at 20:04."	Based on the investigation results, it is found that the noise complaint is not related to Contract No. HY/2011/03. In this case, no follow up action is required.	Closed	-

COM-2014-065	24-Dec-14	Nil	EPD	Environmental (Water Qulity)	A complaint was received on 24 December 2014 regarding the increase of marine refuse (water bottles and debris) along the shore from Yat Tung to Tai O, where the complainant considered might be in relation to the HZMB project(s).	Portion X	Based on the investigation results, it is considered that the complaint is unlikely related to HKLR03 Contract. Nevertheless, the Contractor is reminded to implement all recommended mitigation measures for waste management and avoid dumping rubbish into the sea.	Closed	-
COM-2015-066	08-Apr-15	Nil	EPD (An email forwarded by Arup)	Environmental (Dust)	According to Arup's email to CSCE on 8 April 2015, the ET was informed that a complaint had been received by EPD at about 18:29 hrs on 2 Apr 2015 regarding construction dust from construction site (S15) at Kwo Lo Wan Road, Tung Chung."	S15	Based on the Contractor's information and our investigation, no non-compliance was identified. The Contractor is reminded to continuously implement the dust suppression measures to minimize potential dust impact.	Closed	-
COM-2015-068	10-Apr-15	Nil	EPD (An email forwarded by Arup)	Environmental (Noise)	According to Arup's email to CSCE on 10 April 2015, it is noted that EPD received a noise complaint from a resident of Caribbean Coast. According to the complainant, he was disturbed by noise from construction activities of the HZMB Project during weekens, and holidays. The complainant was referring to those activities carried out between Scenic Hill and HKBCF because the complainant mentioned the contractor was China State.	N/A	Based on the information provided and our investigation, the Contractor had compiled with the conditions laid down in Construction Noise Permit (CNP) soc. GW-RS0113-15 and GW-RS0356-15. Hence, no non-compliance was identified. The Contractor has been reminded to comply with CNP conditions for construction works undertaken during restricted hours and recommended to implement the following measures to minimize the potential noise impact during restricted hours, minimize the quantities of plant used during sestricted hours and se far as a practicable, and regular review of working durind for restricted hours work and which of all universeesary	Closed	-
COM-2015-074	16-Jul-15	Nil	EPD	Environmental (Wastewater)	According to EPD's email to Highways Department, ET, SOR and ENPO, a complaint was received on 16 July 2015 regarding wastewater splashing from vehicles to pedestrian at Tung Fai Road. The complainant complained that wastewater was splashed to people waiting at the bus stop near Civil Aviation Department Headquarters Office Building when vehicles leaving the HZMB site to Tung Fai Road.	Tung Fai Road	Based on the investigation results, it is considered that the complaint is unlikely related to HKLR03 Contract. The Contractor has been reminded to slow down their vehicles when leaving the concerned construction site.	Closed	-
COM-2015-076	17-Jul-15	Nil	EPD (An email forwarded by ENPO)	Environmental (Noise)	According to EPD's email to ENPO on 17 July 2015, it is noted that EPD received a noise complaint from public. The complainant said that he/she was disturbed by the noise generated from construction sites of the LPMB Project during the daytine period of past few Sundays. Alterwards, EPD contacted the complainant and confirmed that the noise was generated from construction sites along Kwo Lo Wan Road and signs of "China State Construction Engineering (HK) Ltd" were noted.	Kwo Lo Wa Road	Based on the information provided and our investigation, the Contractor complied with the conditions laid down in Construction Noise Permit (CNP) Nos. GW-RS0733-15 and GW-RS0740-15 and no noncomplaince was found.  The Contractor has been reminded to comply with CNP conditions for construction works undertaken during restricted hours and recommended to implement the following measures to minimize the potential noise impact during restricted hours:	Closed	-
COM-2015-079	07-Dec-15	Nil	ENPO (EPD referred the email from Complainant to ENPO)	Environmental (Water Quality)	According to ENPO's email to SOR and ET on 7 December 2015, a complaint was received by EPD on 2 December 2015 regarding water quality near HKLR work site. The complainant mentioned that "I moved to Tung Chung since July and I was the second fine I saw similar studiation polluting the sea. Last time at was even worse in red colour. Please lock into this matter and let me know what was being dropped into the sea and whether it was hazardous to the sea." EPD has contacted the complainant and obtained the additional information from the complainant. EPD suspected that the incident happened in the afternoon on 28 November 2015.	Portion X	According to the information provided by the Contractor, the derrick barge belongs to Contract No. HY/2011/03. The concerned sediment plume was likely to be caused by stirring up of mud in the seabed by the derrick barge sailed at the navigation channel situated at shallow water zone where the water depit ranging from 2.57m = 3.75m, Public III materials were placed on the derrick barge. The barge was in good conditions with no materials being dumped into the sea. The Contractor has been implementing the mitigation measure as specified in the implementation Schedule of Environmental Mitigation Measures that is all vessels to be sized such that adequate clearance is maintained between vessels and the sea bed at all states of the tide to ensure that undue turbidity is not generated by turbulence from vessel movement or propeller wash. The Contractor is recommended to arrange vessels to move out of the site area during high tide to avoid the disturbance to the seabed as far as practicable and deploy marine vessels effectively in order to minimize the number of trips and disturbance to seabed in shallow waters.	Closed	-
COM-2016-087	28-Jun-16	Nil	EPD	Environmental (Water Quality)	According to EPD's email, a complaint was received on 28 June 2016 regarding polluted water discharge incident opposite to Tung Chung Development Pier.	N/A	The Contractor has designated competent persons to operate, check and maintain individual wastewater treatment plant as an existing control measures. In case of breakdown of wastewater treatment plants, no discharge of wastewater will be allowed until repair is completed to resume the normal operation of the treatment plant. Specific toolbox / refreshment training trainings have been providing for the staff and workers for each of the wastewater treatment plants. The Contractor has been reminded to implement the above control measures and ensure no untreated wastewater will be discharged into open channel.	Closed	-
COM-2016-098	11-Nov-16	16:33	ENPO (EPD referred the email from Complainant to ENPO)	Environmental (Water Quality)	According to ENPO's email to the Environmental Team, Supervising Officer's Representative and Contractor on 11 November 2016, it is noted that EDP received a complaint lodged by a member of the public regarding sediment plume generated by a vessel named "H#308 (Chang Sheng 308)" during the vessel travelling from construction site of Hong Kong-Zhuhaa- Macao Bridge near Scenic Hill to 1 rung Chung New Development Ferry Pier.	Portion X	The Contractor has been reminded to schedule the vessel to move in / out of the construction site during higher tide and minimize number of tips to avoid the stirring up of the seasoft multi-when the vessel travelling in very shallow water areas as much as practicable. Also, the Contractor was reminded to implement environmental mitigation measures in accordance with Environmental Mitigation Implementation Schedule (EMIS).	Closed	-
COM-2016-099	02-Dec-16	Nil	ENPO (EPD referred the email from Complainant to ENPO)	Environmental (Other: Slurry on public road)	It was noted from ENPO's email to the Environmental Team, Supervising Officer's Representative and Contractor on 2 December 2016 that EPO received a complaint lodged by a member of the public regarding slurry on East Coast Road. The complainant considered the slurry might relate to the construction site of China Harbour Engineering Company Limited next to a hotel.	East Coast Road	During the weekly site inspection undertaken on 7 December 2016, no slurry was observed at the section of East Coast Road adjoining the site boundary of Contract No. HY/2011/03. The Contractor has constructed wheel washing facilities at all the site accesses, including the one near the site access of China Harbour Engineering Company Limited next to the Marriott Holde (which is believed to be the hotel mentioned by the complainant), to wash and clean all wehicles before allowing them to leave the construction site to ensure that no mud or other debris would be trought to the public area. In addition, regular watering is conducted by water truck at least twice per day at the section of East Coast Road adjoining the site boundary of Contract No. HY/2011/03 to minimize dust emission. Based on the investigation results, is considered that the complaint unlikely related to Contract No. HY/2011/03. Notwithstanding that, the Contractor has been reminded to clean wheels and body of vehicles as usual before allowing them to leave construction site.	Closed	-
COM-2016-100	14-Dec-16	Nil	ENPO (Contract No. HY/2010/02 project team received an environmental complaint referred by Government's hotline (1823) on 2 December 2016. ENPO forwarded the Complaint to Contract No. HY/2011/03.)	Environmental (Other: mud/ derbris on public road)	It was noted from ENPO's email to the Environmental Team, Supervising Officer's Representative and Contractor on 14 December 2016 that EPD received a complaint lodged by a member of the public regarding mud/debris on public road. The complainant	East Coast Road and Tung Fai Road	During the ET's inspection on 7 December 2016 (weekly routine inspection) and 16 December 2016, no mud or debris was observed at the section of East Coast Road adjoining the site boundary of Contract No. HY/2011/03 as well as the section of Tung Fa Road leading to the site access of Contract No. HY/2011/03. The Contractor provided wheel washing facilities at all the site accesses, including the one accessing East Coast Road and the one accessing Tung Fa Road, to wash and clean all vehicles before allowing them to leave the construction site to ensure that nor mud or debris would be brought to the public area. It was observed that the areas of the wheel washing facilities and the respective road section between the wheel washing facilities and the site accesses of East Coasts Road and of Tung Fai Road were pawed with concrete. High pressure jets were also provided at the wheel washing facilities for cleaning of vehicles before the vehicles were allowed to leave the construction site. In addition, regular watering at the section of East Coast Road adjoining the site boundary of Contract No. HY/2011/03 was conducted by water trucks at least twice per day to minimize dust emission. Based on our investigation result, it is considered that the complaint is unlikely related to Contract No. HY/2011/03. Workstheatnding that, the Contractor has been reminded to clean the wheels and body of vehicles as usual before allowing them to leave construction site.	Closed	-
COM-2016-103	14-Dec-16	Nil	ENPO (EPD referred the email from Complainant to ENPO)	Environmental (Noise)	It was noted from ENPO's email to the Environmental Team, Supervising Officer's Representative and Contractor on 14 December 2016 that EPD received a noise complaint lodged by a member of public. The complaint was about hammening noise generated from construction sites at midright in the past month. The complainant could not identify the source but suspected that the noise was generated from HZMB Project. It was also noted from ENPO's email on 21 December 2016 that EPD supplemented that the complainant lives in Seewiev (Descend. The complainant sometimes heard noise created by impacting metals or metalliground, particularly in December 2016.	N/A	The Contractor confirmed that no hammering works was conducted and no impact noise was generated at midnight in November 2016 and December 2016. The Contractor complied with the conditions laid down CNP No. GW-RS740-16 and no non-compliance was found. Based on our investigation result, it is considered that the compliant is unlikely related to Contract No. H7207.11/30. In this case, no follow up action is required. However, the Contractor has been reminded to comply with the conditions stipulated in the Construction Notes construction works undertakend uring restricted hours and has been recommended to implement the following measures to minimize the potential noise impact during restricted hours and has been recommended to implement the relatively measures to minimize the potential noise impact during restricted hours as far as practicable; regularly review the working duration for restricted hours works, and - switch off all unnecessary machinery and plant during restricted hours.	Closed	-

COM-2017-104	09-Jan-17	Nil	IEC (EPD referred the email from Complainant to IEC)	Environmental (Other: Cleanliness problem at East Coast Road and Tung Fai Road)	It was noted from IEC's email to the Environmental Team, Supervising Officer's Representative and Contractor on 9 s. January 2017 that EPD received a complaint lodged by a member of the public (a bus operator at the HKIA) regarding cleanliness problem at East Coast Road and Tung Fai Road.	East Coast Road and Tung Fai Road	During the ET's inspection on 10 January 2017, it was observed that the Contractor provided wheel washing facilities at all the site accesses, including the one accessing East Coast Road and the one accessing Tung Fai Road, to wash and clean all whicles before allowing them to leave the construction site to ensure that no mud or detries would be brought to the public rans. An ormud was observed at the section of Tung Fai Road leading to the site access of Contract No. HY/2011/03. However, some mud was observed at the section of East Coast Road adjoining the site boundary of Contract No. HY/2011/03. Based on our investigation result, although there is no officer devidence showing that the complaints in related to Contract No. HY/2011/03. the Orntractor has been	Closed	-
							reminded to clean the wheels and body of vehicles as usual before allowing them to leave construction site. Road sweeper will be employed to sweep along the East Coast Road wive per week and armove the deposited mud underneath the water-filled barrier to facilitate the road-washing water to be drained away from the carriageway. It should be of note that the ground level of site boundary of HY/2011/03 reloining the East Coast Road is lower than that of East Coast Road and the Site of HY/2011/03 receives unidirectional flow of surface runoff from the East Coast Road. In addition, the following measures will be implemented to enhance dust suppression:  1. Stockpile along East Coast Road will be reduced in height and compacted as far as practicable  2. Hauf road will be demarcated to prevent vehicles from ging into non-wetted surface.  3. Site access 316 will be throughly cleaned and all vehicles will be stopped for second vashing after being washed in the wheel washing boy:  4. Water sprinkles will be installed and operated at the stockpiles behind the water-filled barriers along East Coast  Road.		
COM-2017-108	23 February 2017 and 2 March 2017	Nil	Airport Authority Hong Kong (AAHK) via SOR / Referred to ENPO by HyD	Environmental (Air quality, Water quality and Other: Cleanliness problem at East Coast Road)	AAHK stated in their email to SOR on 23 February 2017 that there was sandimutdy water accumulating along the water barriers at East Coast Road Southbound. AAHK also lodged a complaint to HyD, which HyD referred to ENPO on 1 March 2017 (received by ET on 2 March 2017). AAHK reported that the clearliness of East Coast Road remained unsatisfactory with dust all over the water barriers/traffic aids, and sands accumulating along the carriageway.	East Coast Road	During ET's observation on 3 and 13 March 2017, properly functioning wheel washing facilities were provided to wash all vehicles prior to leaving the site. The section of road between the wheel washing facilities and the site access (S.25) was hard pweed and no mud silt was observed at the concerned road section and the site access. As the ground level of site boundary of HY201103 adjoining the East Coast Road is lower than that of East Coast Road, the possibility of muddy water seepage from SE to East Coast Road is low. Based on our investigation result, the complaint is unlikely to be related to Contract No. HY201103. Nevertheless, the Contractor has been reminded to strictly upkeap the proper practice of washing all vehicles leaving the site access (S25). Also, the Contractor has reased the majority of the temporary traffic signs to a higher level to avoid muddy water splashing on them. Also, the temporary traffic signs will be cleaned regularly.	Closed	-
COM-2017-112	27 March 2017	Nil	ENPO (EPD referred the email from Complainant to ENPO)	Environmental (Noise and Water quality)	It was noted from ENPO's email to the Environmental Team, Supervising Officer's Representative and Contractor on 28 March 2017 March 2017. The Complaint was about "影晚" (e. 28 March 2017) 大约十野龙。 BAY 网络内部内部内部内部内部内部内部内部内部内部内部内部内部内部内部内部内部内部内部	Nil	Based on the information provided by the Contractor and our investigation, it was concluded that the Contractor had compliced with the conditions laid down in CNPs No. GW-RS-1131-18 and GW-RS-01916-17 and that no non-compliance on water quality was found. It is considered that the complaint is unlikely related to Contract No. HY/2011/03. In this case, no follow up action is required. However, the Contractor has been reminded to comply with the conditions stipulated in the Construction Noise Permit for construction works undertaken during restricted hours and has been recommended to implement the following measures to minimize the potential noise impact during restricted hours and has been recommended to implement the following measures to minimize the potential noise impact during restricted hour used unting restricted hours as far as practicable;  - iminimize the number of machinery and plant used during restricted hours as far as practicable;  - switch off all unnecessary machinery and plant during restricted hours.  The Contractor was also reminded to schedule, according to the predicted tides of the Hong Kong Observatory, their working vessels to travel to and from work site at high tide in order to reduce the sediment plume at shallow water aress.	Closed	·
COM-2017-113	20-Apr-17	Nil	ENPO (EPD referred the email from Complainant to ENPO)	Environmental (Water quality)	It was noted from ENPO's email to the Environmental Team, Supervising Officer's Representative and Contractor on 20 April 2017 that EPD received a complaint on 19 April 2017 fodged by a green group. The complaint was about "本意以公投訴罪非漢大極所將商於 2 0 1 5 年設置隔泥網的方向不當,產生污染,而屬片是由路及需提供,是真確圖片,本意解註環保署調查圖片中的情况,並對承辦商作出醫告,以及要求承辦商準確放置現時的隔泥網,確保其雙重設計是有效。"	Portion X	Based on the information provided by the Contractor and ET's investigation, It was suspected that the concerned sit plume may be caused by sea current. There was no evidence that the concerned sit plume was caused by yar activities arising from the Contract. The Contractor was reminded once again to implement the mitigation measure as specified in the Implementation Schedule of Environmental Mitigation Measures. The Contractor is also recommended to fully and properly manifain the sits curtain throughout the works in accordance with the requirements in the Updated EM&A Manual through undertaking monthly measurement on the overlapping and separation openings for vessels access for prompt rectification.	Closed	-
COM-2016-095(3)	27-May-17	Nii	SOR (HyD referred the email from Complainant to SOR)	Environmental (Noise)	It was noted from SOR's email to the Environmental Team and Contractor on 28 May 2017 that HyD received a complaint vas and or 12 May 2017 today by a member of public. The complaint was about "Wed like to follow up on this case, Pis help take pictures & point out to us where your noise barriers are located. If those seen in the attached pics are so-called noise barriers, then we believe the contractor needs a lot of improvement in helping to reduce this noise pollution".	Near Dragnair CNAC (Group) Building (HKIA)	Upon the receipt of the compliant in May 2017, the Contractor had been instructed to immediately install additional noise barriers at the appropriate location and cover the breaker tip with acoustic materials as noise mitigation measure against the noise emission associated with the aforesaid construction activities. Moreover, the noise barriers have been located as close as possible to the noise source (rock breaking work). Also, gaps and openings at joints in the barrier material have been minimized.  The rock breaking work was completed on 31 May 2017 and the rock breaking machine had been demobilized off site. According to information from Contractor, removal C&D materials will be carried out at the site near CAD and CNAC buildings in the future. As such, noise nuisiance generated from a site will be minimized, Notwithstanding that, the Contractor has been reminded to implement noise mitigation measures on the site to minimize the proteint and inspiration of the contract No. HY/2011/03. The Contractor has implemented the following measures to minimize the potential noise impact:  - Additional noise barriers have been recreted in the active working area to further mitigate the associated noise emissions as far as practicable;  - Cover the breaker tip with accustic material.  - Noise barriers have been located as close as possible to the noise source. Also, gaps and openings at joints in the barriers material have been minimized.  - Minimize the quantities of noisy plant as far as practicable.  - Regular review of working duration and switch off all unnecessary machinery and plant.	Closed	
COM-2016-095(4)	15-Aug-17	Nii	Ну	Environmental (Noise)	HyD received a complaint concerning the rock breaking works near CNAC Buildings, as described below: "I am writing to let you know re-captioned works interrupted seriously our staff daily office works. Understand the rock encountered was much stronger than the original expected, the rock breaking works near CNAC Tower has been never ending. Recently a buildozer is working nearby and no noise barriers/sound prods were set up. Please take corrective action asap. Kindly advise us when this buildozing work is scheduled to complete."  Page 7 of 9	Dragonair / CNAC	The major rock breaking works near CNAC Tower were substantially completed on 31 May 2017. However, survey record revealed that minor rock breaking works was required at the formation level for the construction of box culvert no. PR14. Hence, the Contractor used a hydraulic breaker for minor rock breaking/trimming work in the afternoon on 15 August 2017. According to the photos provided by the complainant, movable noise barriers were not located near the noise source (rock breaking/trimming work). As such, noise generated by rock breaking/trimming work was not efficiently screened by the roise barriers. According to the Contractor's records and the photos provided by the complainant, no buildozer was used at PR14 on 15 August 2017. In addition, no buildozer was the scheduled at PR14 in near future.  ET conducted an investigation on 16 August 2017. The minor rock breaking/ rock trimming work was completed. Only one excavator was operating for forming he haul road at the concerned location. No significant noisy activity was observed during the investigation on 16 August 2017. Also, buildozer was not deserved on the site.  Based on our investigation result, it was likely that concerned noise emission was due to the minor rock breaking/ trimming works by the hydraulic breaker. It is considered that the complaint is likely related to Contract No. 14/2011/103. According to Contractor's information, no substantial rock breaking works will be conducted at near CNAC Tower. Only minor rock breaking/ trimming work may be occasionally conducted at the concerned work serve. The Contract No. 14/2011/03. According to Contractor's conclusived the concerned work serve. The Contract No. 14/2011/03. According to Contractor's conclusived the concerned work serve. The Contract No. 14/2011/03. According to Contractor's conclusive the potential noise impact when minor rock breaking/ trimming work to be conducted:  - Concerned to working works to be noise source. Also, gaps and openings at joints in the barriers menteral should be min	Closed	·

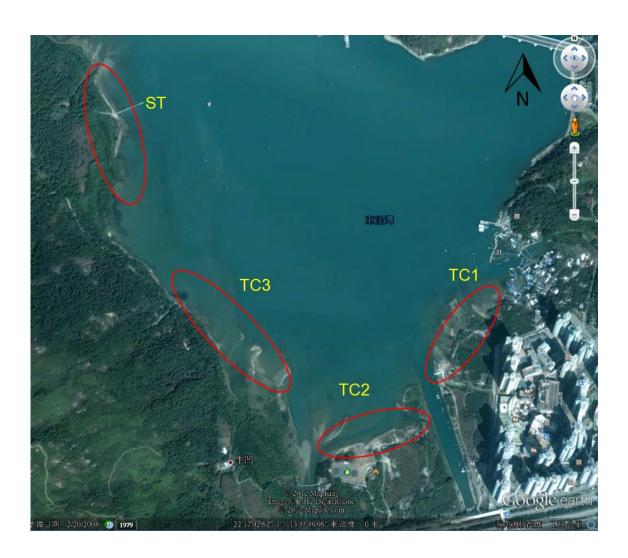
COM-2017-122	03-Oct-17	Nii Nii	1823 Integrated Call Centre received a complaint lodged by a member of the public on 30 September 2017. SOR referred the complaint details from 1823 - HyD to ET on 3 Oct 2017  ENPO's email to the Supervising Officer's Representative and Contractor on 8 January visit Bat January vis	(Other: Cleanliness problem at Tung Fai Road)  Environmental	1823 Integrated Call Centre received a complaint lodged by a member of the public regarding deanliness problem at Tung Fai Road, as described below: "现5万术编山海角央琿路 11號港湖、建野出、巴士达附近、是港珠港大橋地盤其中一個出入口、經常有大量重型工程車稱進出地盤。每逢有巴士或重型車稱與經濟 路別多邊根已退"沙慶署",每候巴士的來客便遭殃,以府有灑水車噴水減低沙塵,現在灑水車部沒有出現。要求部門改善沙塵問題。"  HyD received a complaint lodged by a member of the public regarding deanliness problem at East Coast Road on 29 December 2017. The complaint details are described below: 现5万人及市沃地山東北部、包足港港大地工作的。以26万人设市沃地山東北部、包足港港大地工作的大地大地工作,又是向路面灌水、今年本的沙潭整成泥喷,但但沒沒有海洋有關水池,即使加速大场和技术、与外,有關吸塞中间流流水平型型、现度率吸了比上的沙港格所提出来的氣度排不可以重要的原流水平型,以26万人投币水平均平均平均平均平均平均平均平均平均平均平均平均平均平均平均平均平均平均平均	S16  East Coast Road	During the ET's inspection on 3 October 2017, it was observed that the Contractor did provide wheel washing facility with high pressure jets at the site access S16 at Tung Fai Road to wash and clean all vehicles before allowing them to leave the construction site to ensure that no mud or debries would be trought to the public area. It was also observed that the Contractor did provide water bower to thoroughly clean Tung Fai Road. No mud was observed at the section of Tung Fai Road leading to the site access S16 of Contract No. HYZ01103. Another inspection was conducted on 12 October 2017, the section of the road between the wheel washing facility and the site access S16 was hard paved and no mudsilit was observed at the concerned road section and the site access S16.  Although Contract No. HYZ01103. Site the only construction site connecting to the Tung Fai Road and the mentioned bus stop, wheel washing facility with high pressure jets is provided at the site access S16 to wash and clean all vehicles before allowing them to leave the construction site. No mud or debris would be brought to the public area. Therefore, there is no direct evidence showing that the construction site. No mud or debris would be brought to the public area. Therefore, there is no direct evidence showing that the construction site. No mud or road cleaning by water bowerheads, in order to enhance dust suppression measures, the Contractor we occess the frequency of road cleaning by water bowerheads, in order to enhance dust suppression measures, the Contractor was considered to implement the following measures to minimize dust impact improve cleanliness at East Coast Road.  Part Contractor has been reminded to implement the following measures to minimize dust impact improve cleanliness at East Coast Road is properly whiches entering public road without wheel washing.  - close monitor on the proper functioning of the road sweeper and water truck and provide maintenance to water truck and road sweeper properly for road washing.  - close moni	Closed	
COM-2018-132	13, 14 February 2018	Nil	HyD (SOR referred the email from HyD to Contractor and ET) and EPD (ENPO referred the	Dust, Water Quality, Construction Waste, Noise and vibration	The complaint was received from the SOR's email on 13 February 2018 with the following details:  "We have witnessed increased construction activities causing concerns such as nuisance, air and water pollution, construction waste landfill which may cause health and safety to the surroundings.  Nuisance – construction noise and vibration Air and Water Pollution – poor dust control causing air pollution	Near Dragonair / CNAC (Group) Building	Based on our investigation result, the complaint was related to Contract No. HY/2011/03. The Contractor has implemented Environmental Mitigation Implementation Schedule as per the EM&A Manual. Also, the Contractor was reminded to remove the concerned stockpile of the fill materials as soon as possible to minimize the potential nuisance caused to the nearby sensitive receivers.	Closed	-
			email from EPD to SOR, SOR sent the email to Contractor and ET)		Construction Waste Landfill Hill – increased height, size and degree of the slope of the construction waste landfill Moreover, we are particularly concerned with the stability of the construction waste landfill hill, and has grown taller and larger in size with steep slopes which may cause potential danger and hazardous to the surrounding area.  It is appreciated that if you can investigate on the issue, and rectify the situation to a safe and healthy condition. Please confirm when and how the rectification will be completed. "  Another complaint to EPD was received from the SDR's email on 14 February 2018. The complaint was the same as the abovementioned with two figures showing the location of Dragonair & CNAC (Group) Building and Cathay Dragon House.	(HKIA)			
Follow-ups of Complaint No COM- 2018-132	16 March 2018 and 21 March 2018	Nil	HyD (SOR referred the email from HyD to the Contractor and ET) and EPD (ENPO referred the email from EPD to SOR, who sent the email to the Contractor and ET)	Dust and Construction Waste,	The complaint of 16 March 2018 was addressed to HyD and its details were as follows:  1) It was observed from daily photos that: a. Inadequate dust suppression measures implemented. b. Green tarp does not cover the entire pile of the waste land fill. c. Dry soil constantly being observed, and constantly picked-up by strong gusty winds within CLK area. d. Large boulders and steep slopes on waste landfill, with inadequate safety measures implemented. 2) It was noted that the open stockpile of construction waste landfill will be removed by the end of March 2018. Please confirm the date of completion of the removal of the stockpile. 3) Please advise if the slope and setting of the piles of earth complies within Building and other relevant Regulations. 4) The works on the site should be within a valid gazetted period, please confirm if the works are within a valid gazette period, within CLK Lot No1 Land lease or otherwise."  The complaint of 21 March 2018 was addressed to EPD and its details were as follows: 'Re: Large construction landfill waste outside Cathay Dragon House, CLK,	Near Dragonair / CNAC (Group) Building (HKIA)	Based on our investigation result, the complaint was related to Contract No. HY/2011/03. It was noted that no Action and Limit Level exceedances of 1-hr and 24-hr 159 were recorded at air monitoring station AMS6 - Dragonair Bulling during the period from 1 February 2018 to 30 April 2018. Part of the stockpile was observed dry during ET's site inspection on 27 March 2018. Proper watering on the stockpiles was observed understeam afterwards. The Contractor has been continuously reminded to properly implement Environmental Mitigation Measures as per the EM&A Manual. The Contractor was also reminded to remove the concerned stockpile of the fill materials as soon as possible to minimize the potential nuisance caused to the nearby sensitive receivers.	Closed	-
					We refer to your letter ref; [FE3/N09/RS00004678-18] dated 09 March 2018, would like to further draw your attention to the open stockypole of construction waste landfill, and the enclosed daily photo.  We have continued to observe the following: - Inadequate dust suppression measures implemented. o Green tarp does not cover the whole of the waste landfill. o Dry soil constantly observed, and constantly picked-up strong gusty winds within CLK area Large boulders and and steep slopes on waste landfill, with inadequate safety measures implemented Poor housekeeping of the construction site. Fruthermore, we would like to raise the query regarding the validity period for the occupation of the site under the current gazette.				
COM-2018-142	29 June 2018 & 6 July 2018	Nii	EPD (ENPC) referred the email to SOR, Contractor and ET)	Noise	The complaint of 29 June 2018 was received from EPO and its details were as follows:-  EPD have recently received a complaint regarding frequent noise from construction works next to Cathay Dragon House, facing Tung Chung direction. The complaint details are described as below:  "We would like to raise your attention and forward a complaint regarding frequent noise from construction works next to our Cathay Dragon House, facing Tung Chung direction.  From the video link below, it seems like the noise is mainly from the breaking of rocks using powered mechanical equipment.  https://www.dropbox.com/s/654sf2p3op399s/JIMG_3137.MOV7d1=0  Our colleagues at Cathay Dragon House has complaint that such disturbance has been going on for a week and works are carried out throughout the whole day.  Please advise whether:  1. Such noisy works have been carried out with EPD or Highways' "Approved Permit";  2. The noise level have been limited by your permit;  3. Any regular monitoring works or report have been sent to your department.  4. When will the work/noise stops;  Furthermore,  5. Mr Lai mentioned in your previous email 18 April 2018 that the works should have completed end April 2018. Why is the works still going on?  6. Mr Lo mentioned in the letter dated 11 April 2018, you would conduct site inspections. Have you noticed any non-compliance?  7. The compliance?  8. Mr Lo mentioned in the letter dated 11 April 2018, you would conduct site inspections. Have you noticed any non-compliance?  8. Mr Lo mentioned in the letter dated 11 April 2018, you would conduct site inspections.	Near / Dragonair / CNAC (Croup) Building (HKIA)	Based on our investigation result, the complaint was related to Contract No. HY/2011/03. The Contractor has implemented Environmental Mitigation implementation Schedule as per the EM&A Manual, such as cover the breaker by with muffler, minimize the quantities of noisy plant as far as practicable. Although the rock breaking works outside the Cathay Dragon Housef Dragonair & CNAC (Group) Building were completed on 9 July 2018, the Contractor has been continuously reminded to properly implement Environmental Mitigation Measures as per the EM&A Manual to minimize the potential noise nuisance caused to the public/surrounding.	Closed	

				"A further complaint was received on 6 July 2018 from EPD and its details were as follows:- "Further to our previous complaints which are in vain, we would like to continue to put forward the complaint against the				
				noise from the construction works next to Cathay Dragon House at CLK, which has never been ceased and been causing great disturbance to the accommodations (aviation control centre) and staff within our Cathay Dragon building and CNAC tower.  Below is the time schedule our staff regarding the noise disturbance from the site which is frequent and continuous.				
				Date Time 3 July 2018 8:30am – 11:30am, 1:30pm – 5:30pm 4 July 2018 8:30am – 11:30am, 1:30pm – 5:30pm 5 July 2018 8:30am – 11:30am, 1:30pm – 5:30pm				
				Please advise what has been your action upon this matter. This has been intolerable for months. If there is nothing that your depts., can impose to stop the disturbance, we may need to seek other alternative complain channel.				
				Your immediate action on this matter is highly appreciated."				
				"We would like to get your urgent attention to the noise nuisance matters that is occurring outside Cathay Dragon House (facing sesside Tung Chung). There have been externe noisy works conducted, without proper noise mitigation matter, with noise DB levels reaching 70-100dB, and is seriously affecting our company operations.				
				Please urgently attend to the matter and advise further on the email below, and implement the proper noise reducing and mitigation procedures.				
COM-2018-158	24-Dec-18	10:17 AM HyD (SOR in the email fro Contractor, E IEC/ENPO c am, on 24 D	om HyD to Construction wo on Sunday Morni on 10:17	The details of the complaint were as follows:  "In the de	N.A.	Based on our investigation result, the concerned work activity complied with the valid CNP. In this case, no follow up action is required. However, the Contractor has been reminded to comply with the conditions stipulated in the Construction Noise Permit for construction works undertaken during restricted hours.	Closed	
				Email received by HyO on 23 December 2018 at 11:11hrs "by the way have you issue a "permit to annoy people" based on merit to operate a crane this sunday? If not I am looking forwards to know the action you will take. Don't esitate to contact Chief Lam he will surely be very happy to provide any assistance you need to find out who is the rogue employee working under him so you can take the necessars local action."				
N/A	03-Apr-19	Nil EPD (ENPO the email fro HyD, SOR, ( and ET) thro	m EPD to Contractor ough email	Email received by EPD on 3 April 2019 "投訴人表示病理專幹國有港珠港大橋的地盤正維行工程,工程期間會揭起大體產士,引起污染,影響海堤灣畔居民,要求部門跟進事宜。"	N.A.	Based on our investigation result, there is no observation of dust emissions airsing from the Contract No. HY/2011/03. The Contractor has implemented the Environmental Miligration implementation Schedule aper the EM&A Manual, the Contractor has been reminded to strictly maintain the dust miligation measures during carrying out of their construction works to minimize the dust nuisances to inearly sensitive receivers.		-
COM-2019-163	30-Apr-19	Nii SOR referre of complaint Contractor, IEC/ENPO t email	to ET and	The details of the complaint were as follows:- "rubbish and refuse pile up by the road near a bus stop breeding numerous flies and pests. huge annoyance and hygiene problem to the public. pis clean up."	Near Dragonair / CNAC (Group) Building (HKIA)	Based on our investigation result, there was no observation of works in the area of complaint on issue of general refuse arising from the Contract N+VZO11/03. The Contractor has implemented the Environmental Miligiation implementation Schedule as per the EM&A Manual, the Contractor has been reminded to strictly maintain waste management procedures during their construction works to avoid the hygiene impacts to nearby sensitive receivers.	Closed	-
COM-2020-165	18-Mar-20	Nii Hotiline *18: deferred cl comple Comple Contraction IEC/ENPC ema	details of aint to r, ET and through	The details of the complaint were as follows:- "Rubbish are found along the landscape area at Tung Yiu Road.  Dear 1823 officer, Regarding the captioned case, I have previously made my complaint to the Airport Authority (AA) on the subject. Yet, AA advises that the concerned area at Tung Yiu Road is not managed by the AA and suggests me to contact 1823 for follow up."		Based or our investigation result, there was no observation of works in the area of complaint on issue of general refuse siring from the Contract N- N-ViZOH103. The Contractor has implemented the Environmental Miligiation Implementation Schedule as per the EM&A Manual, the Contractor has been reminded to strictly maintain waste management procedures during their construction works to avoid the hygiene impacts to nearby sensitive receivers.		
COM-2022-166	28-Jun-22	Nil EPP (IEC referred d comple Contractor SOR throw	details of aint to r, ET and	The details of the complaint were as follows: "有關來源映瀏園與數艺为海岸對出海面位級問題"  1. 近來海周未鑑角機場接點的大橋附近,即赤體角南路附近的海旁有貨機辦公室建築材料、廢料及鐵架;及海面有大塘沙丘 培養實實官"。  2. 近觀景山經道旁之海面有大塊沙丘及不少漂浮物件被震置數年, 上述位置 (見附圖)的臨時沙丘及建築廢料懷髮是興建港港澳大橋時的建築材料。惟與時港珠澳大橋已於2018年落成及通車後,上述提及的鐵築材料及發料仍未有安徽處理。此都不單會說成環境污滅、更得機會對極髮航行追成危險,有現及此,我們用能 實處可減損脫減	S7 and PR10	Based on our investigation result, there was no observation of works in the area of complaint on issue of general refuse arising from the Contract N+VZO11/03. The Contractor has implemented the Environmental Miligiation Implementation Schedule as per the EM&A Manual, the Contractor has been reminded to strictly maintain waste management procedures during their construction works to avoid the hygiene impacts to nearby sensitive receivers.	Closed	-

## **APPENDIX O**


**Mudflat Monitoring Results** 





**Figure 2.1.** Locations of sampling zones. The study site was divided into three sampling zones (TC1, TC2, TC3) in Tung Chung Bay and one zone in San Tau (ST) (map generated from Google Map).





**Figure 2.2** Photographic record of the environment in every sampling zone. (September 2024)





Figure 2.3 Examples of photographic record of the big trashes found on the mudflat.

(record in June 2017)







Trash gill net (recorded in September 2024)

ST

Trash nets deposited at ST for several years, where horseshoe crab occasionally tangled on them (record in September 2024)

**Figure 2.3 (Continued)** Examples of photographic record of the big trashes found on the mudflat.



### ST Carcinoscorpius rotundicauda

ST Tachypleus tridentatus





Sep. 2023

**Figure 3.1** Examples of photographic records of horseshoe crab Carcinoscorpius rotundicauda (Mar 2023), Tachypleus tridentatus (September 2023).





Photo taken in March 2024

Photo taken in September 2024

**Figure 3.1 (Cont'd)** Examples of photographic records of horseshoe crab Tachypleus tridentatus (March 2024 and September 2024).



 Table 3.1. Summary of horseshoe crab survey in September 2024

	TC1	TC2	TC3	ST
Search duration (hr)	2	2	3	3
Carcinoscorpius				
rotundicauda				
No. of individuals	0	0	0	0
Mean prosomal width (mm)	\	\	\	\
Maxprosomal width (mm)	\	\	\	\
Min. prosomal width (mm)	\	\	\	\
Search record (ind. hr-1 person-	0	0	0	0
1)				
Tachypleus tridentatus				
No. of individuals	0	0	0	2
Mean prosomal width (mm)	\	\	\	42
Maxprosomal width (mm)	\	\	\	44
Min. prosomal width (mm)	\	\	\	40
	0	0	0	
Search record (ind. hr-1 person-				
1)				0.33



### March 2015 - ST



June 2017 - TC2





(Female)







Figure 3.2 Photographic records of mating pairs of horseshoe crab



## December 2017 - TC3





June 2018 - TC3







(Female) (Male)

Figure 3.2(Cont'd) Photographic records of mating pair of horseshoe crab





Figure 3.2 (Cont'd). Photographic records of mating pair of horseshoe crab



TC1



TC2



**Figure 3.3** Photographic records of newly hatched individuals of horseshoe crab (September 2018)



# Carcinoscorpius rotundicauda



Figure 3.4 Photographic records of large individuals (>100 mm) of horseshoe crabs records were excluded from data analysis



## Tachypleus tridentatus September 2017



June 2019



March 2020



June 2022



September 2022

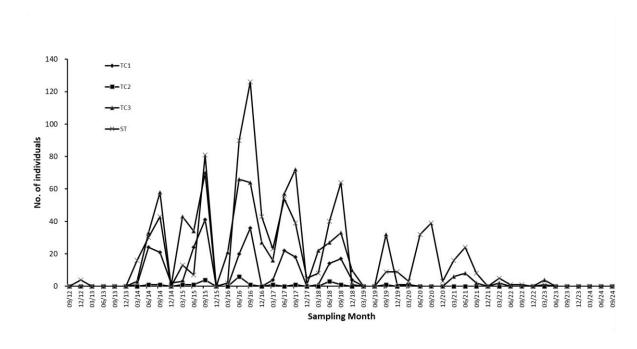


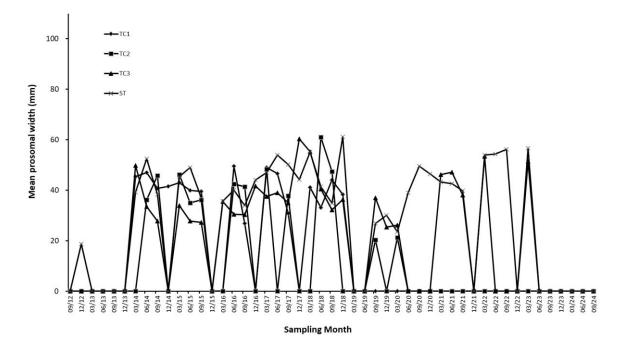
September 2023



**Figure 3.4 (Cont'd)** Photographic records of large individuals (>100 mm) of horseshoe crabs records were excluded from data analysis

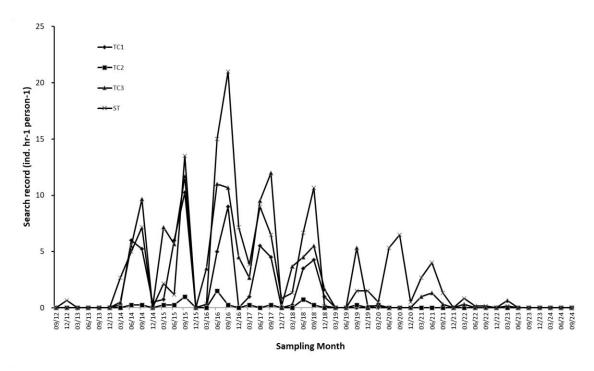






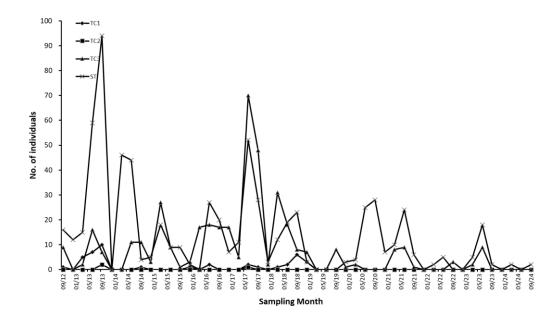
**Figure 3.5** Changes of number of individuals mean prosomal width and search record of horseshoe crab Carcinoscorpius rotundicauda in every sampling zone along the sampling months

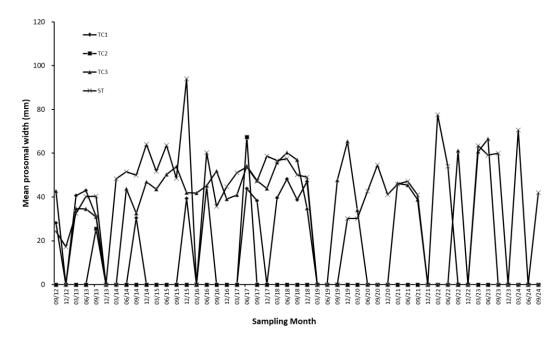




**Figure 3.5 (Cont'd)** Changes of number of individuals mean prosomal width and search record of horseshoe crab Carcinoscorpius rotundicauda in every sampling zone along the sampling months

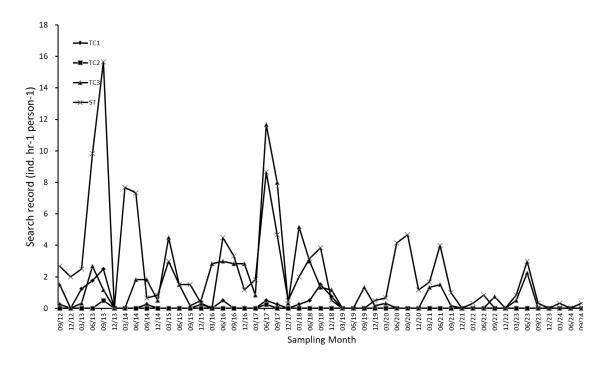






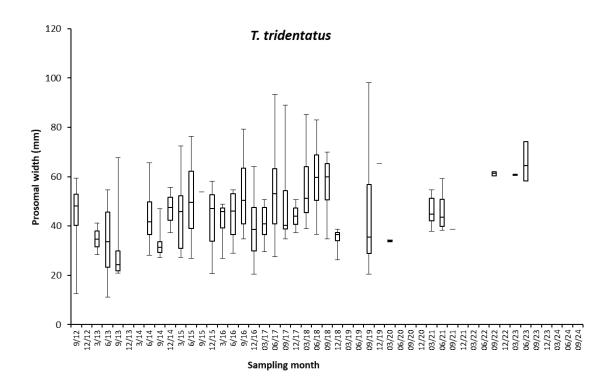
**Figure 3.6** Changes of number of individuals mean prosomal width and search record of horseshoe crab Tachypleus tridentatus in every sampling zone along the sampling months

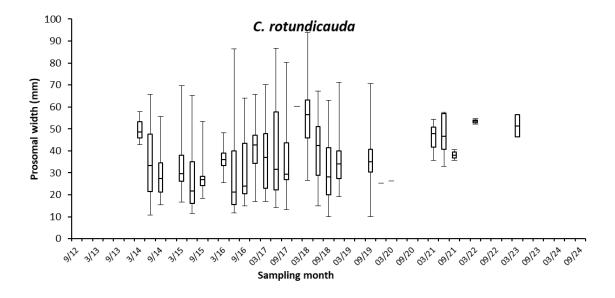




**Figure 3.6 (Cont'd)** Changes of number of individuals mean prosomal width and search record of horseshoe crab Tachypleus tridentatus in every sampling zone along the sampling months

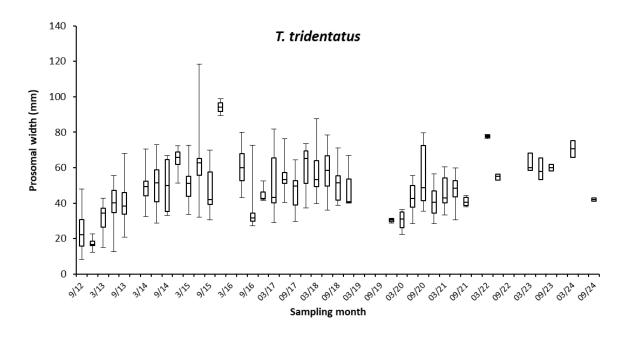


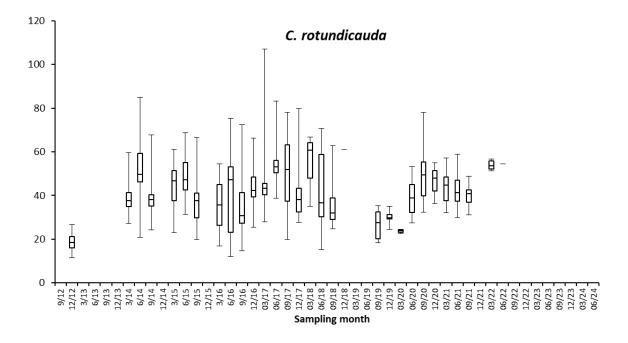




**Figure 3.7** Box plot of prosomal width of horseshoe crab in the sampling zone TC3 along the sampling months. (The box represents 50% of the sample (upper to lower quartile) with a middle line showing the median value. The upper whisker and lower whisker showed the 25% of sample above upper quartile and below the lower quartile respectively)







**Figure 3.8** Box plot of prosomal width of horseshoe crab in the sampling zone ST along the sampling months. (The box represents 50% of the sample (upper to lower quartile) with a middle line showing the median value. The upper whisker and lower whisker showed the 25% of sample above upper quartile and below the lower quartile respectively.)



#### Photos below: Brown filamentous algae bloom at ST, March 2022



# Photos below: Brown filamentous algae at seagrass bed at ST disappeared, June 2022

Halophila ovalis covered large area of mudflat



Figure 3.9 Examples of Photographic record of seagrass beds.



## Halophila ovalis in TC3, June 2024



Halophila ovalis (left) and Zostera japonica (right) in ST June 2024



Figure 3.10 Photographic records of seagrass beds in 2024 survey



## Halophila ovalis in TC3, September 2024



Halophila ovalis (below left) and Zostera japonica (below right) in ST September 2024



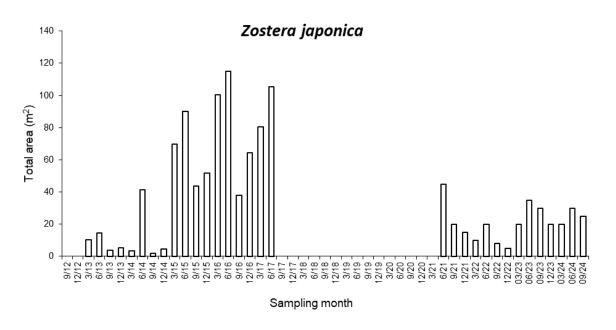
Figure 3.10 (Cont'd) Photographic records of seagrass beds in 2024 survey



Table 3.2. Summary of seagrass beds survey

Sampling zone	TC3	ST	ST
	Halophila ovalis	Halophila ovalis	Zostera japonica
Number of patches	3	6	1
Total area (m²)	16000	22300	25
Average area (m <sup>2</sup> )	5333	3717	25.00





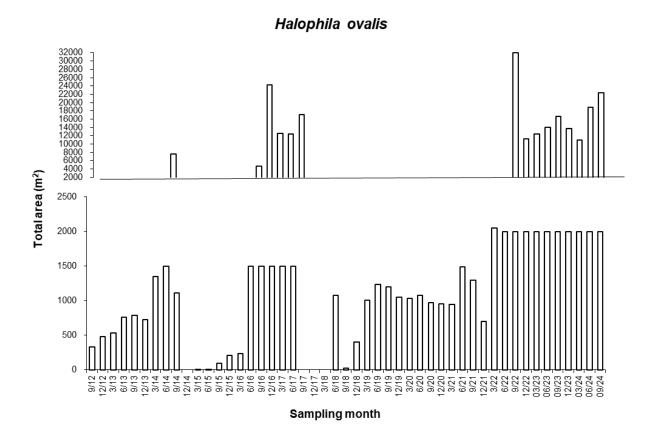


Figure 3.11 Temporal changes of estimated total area of seagrass beds in ST.



#### June 2014



#### December 2014 (no seagrass)



September 2015





September 2017-March 2018 (no seagrass)



September 2018



Figure 3.12 Comparison of pictures taken in different sampling months shows the successive disappearance and recolonization of seagrass beds in ST. The picture of December 2018 was lacking due to night-dawn survey time.



**March 2019** 



June 2019



September 2019



December 2019





March 2020



June 2020



September 2020



December 2020



March 2021



June 2021





## September 2021



December 2021



March 2022



June 2022




September 2022



December 2022







**Figure 3.12 (Cont'd)** Comparison of pictures taken in different sampling months shows the successive disappearance and recolonization of seagrass beds in ST.



# September 2024



**Figure 3.12 (Cont'd)** Comparison of pictures taken in different sampling months shows the successive disappearance and recolonization of seagrass beds in ST.




**Table 3.3**. Relative distribution (%) of types of substratum along the horizontal transect at every tidal level and in every sampling zone.

		Pe	rcentage	
Sampling zone	Tidal level	<b>Gravels and Boulders</b>	Sands	Soft mud
TC1	Н	85	15	0
	M	80	10	10
	L	0	10	90
TC2	Н	90	5	5
	M	70	15	15
	L	5	5	90
TC3	Н	80	10	10
	М	60	20	20
	L	0	5	95
0.7		00	_	_
ST	Н	90	5	5
	M	70	20	10
	L	0	5	95

H: 2.0 m above C.D.; M: 1.5 m above C.D.; L: 1.0 m above C.D.



**Figure 3.13** Examples of photographic records of quadrat for intertidal soft shore community survey in September 2024 (H: 2.0 m above C.D.; M: 1.5 m above C.D.; L: 1.0 m above C.D.)





**Figure 3.13.(Cont'd)** Examples of photographic records of quadrat for intertidal soft shore community survey in September 2024 (H: 2.0 m above C.D.; M: 1.5 m above C.D.; L: 1.0 m above C.D.)






Table 3.4 Total abundance, density and number of taxon of every phylum

Phylum	Total Abundance	%	Density (ind. m <sup>-2</sup> )	Number of Taxon
<u>Sep 2024</u>				
Mollusca	6633	87.5	221	32
Arthropoda	559	7.4	19	6
Annelida	102	1.3	3	3
Sipuncula	172	2.3	6	2
Nemertea	39	0.5	1	1
Cnidaria	60	0.8	2	1
Platyhelminthes	15	0.2	1	1
Total	7580			

<sup>0.0</sup> %: Total abundance of the phylum is less than 0.1% of relative abundance.

<sup>0</sup> ind.  $m^{-2}$ : Density of the phylum is less than 1 ind.  $m^{-2}$ .



Table 3.5 The number of individuals, relative abundance (percentage) and density of each phylum in every sampling zone

		D	ensity		D	ensity		D	ensity		D	ensity
Phylum	TC1	% (	ind. m <sup>-</sup>	TC2	% <b>(</b> i	ind. m <sup>-</sup>	TC3	% (i	nd. m <sup>-</sup>	ST	% (i	ind. m <sup>-</sup>
			2)			<sup>2</sup> )			<sup>2</sup> )			2)
Mollusca	1585	88.7	211	1548	83.6	206	1707	88.4	228	1793	89.2	239
Arthropoda	114	6.4	15	225	12.1	30	111	5.7	15	109	5.4	15
Annelida	39	2.2	5	0	0.0	0	44	2.3	6	19	0.9	3
Sipuncula	31	1.7	4	30	1.6	4	53	2.7	7	58	2.9	8
Nemertea	0	0.0	0	20	1.1	3	2	0.1	0	17	0.8	2
Cnidaria	18	1.0	2	29	1.6	4	0	0.0	0	13	0.6	2
Platyhelminthes	0	0.0	0	0	0.0	0	15	8.0	2	0	0.0	0
Sub-total	1787			1852			1932			2009		

<sup>0.0 %:</sup> Total abundance of the phylum is less than 0.1% of relative abundance of the sampling zone.

<sup>0</sup> ind. m<sup>-2</sup>: Density of the phylum is less than 1 ind. m<sup>-2</sup> of the sampling zone.



**Table 3.6** The abundant species (relative abundance >10%) in every sampling zone

one TC1 Group Species		Group Species (ind. m <sup>-2</sup> )		Relative abundance (%)	Cumulative relative abundance (%)	
D:	Connectors according	400	20	20		
G G	Monodonta labio	65	23	39 62		
Bi	Saccostrea cucullata	80	33	33		
G	Monodonta labio	51	21	54		
G	Batillaria zonalis	36	15	69		
G	Batillaria multiformis	44	22	22		
G	Nodilittorina radiata	39	20	42		
Bi	Barbatia virescens	32	16	58		
	Bi G Bi G G	Bi Saccostrea cucullata G Monodonta labio Bi Saccostrea cucullata G Monodonta labio G Batillaria zonalis G Batillaria multiformis G Nodilittorina radiata	Bi Saccostrea cucullata 109 G Monodonta labio 65 Bi Saccostrea cucullata 80 G Monodonta labio 51 G Batillaria zonalis 36 G Bodilittorina radiata 39	Bi Saccostrea cucullata 109 39 G Monodonta labio 65 23  Bi Saccostrea cucullata 80 33 G Monodonta labio 51 21 G Batillaria zonalis 36 15  G Boundance (%)		



Table 3.6(Cont'd) The abundant species (relative abundance >10%) in every sampling zone

Sampling zone TC2	Group	Species	Mean density (ind. m <sup>-2</sup> )	Relative abundance (%)	Cumulative relative abundance (%)
High	Bi	Saccostrea cucullata	113	38	38
	G	Monodonta labio	60	20	58
	G	Batillaria multiformis	38	13	71
Mid	Bi	Saccostrea cucullata	79	34	34
	G	Batillaria zonalis	32	14	48
	G	Monodonta labio	38	16	64
Low	Bi	Barbatia virescens	54	26	26
	G	Batillaria multiformis	40	19	45



Table 3.6(Cont'd) The abundant species (relative abundance >10%) in every sampling zone

Sampling zone TC3	Group	Species	Mean density (ind. m <sup>-2</sup> )	Relative abundance (%)	Cumulative relative abundance (%)
High	Bi	Saccostrea cucullata	117	40	40
-	G	Monodonta labio	66	22	62
Mid	Bi	Saccostrea cucullata	86	35	35
	G	Monodonta labio	40	17	52
Low	Bi	Barbatia virescens	51	22	22
	G	Lunella granulata	37	16	38
	G	Batillaria multiformis	35	15	53



Table 3.6(Cont'd) The abundant species (relative abundance >10%) in every sampling zone

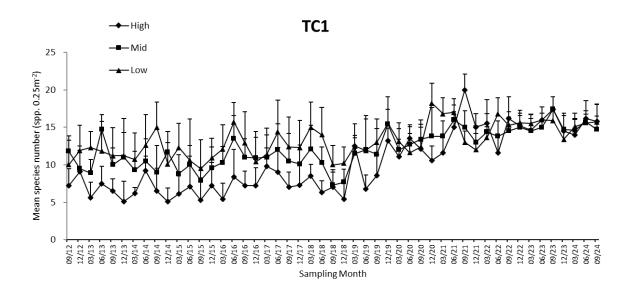
Sampling zone ST	Group	Species	Mean density (ind. m <sup>-2</sup> )	Relative abundance (%)	Cumulative relative abundance (%)
High	Bi	Saccostrea cucullata	110	38	38
	G	Monodonta labio	48	16	54
	G	Batillaria multiformis	32	11	65
Mid	Bi	Saccostrea cucullata	82	27	27
	G	Monodonta labio	100	33	60
Low	G	Batillaria zonalis	61	29	29
	G	Lunella granulata	39	18	47

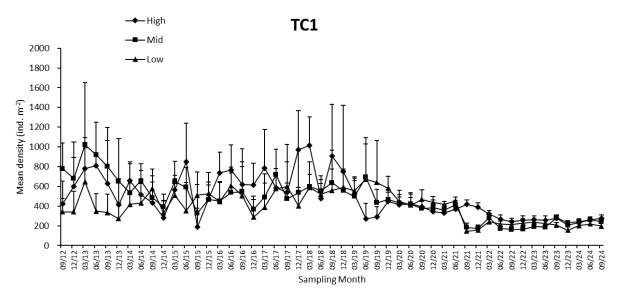


**Table 3.7** Mean values of species number, density, Shannon-Weaver Diversity Index (H') and Pielou's Species Evenness (J) at every tidal level and in every sampling zone

Samling	Tidal	•	Mean species number	_	Mean density	Mean H	Mean H' across	Mean J	Mean J across
zone		(spp. 0.25m-2)	across tidal levels	(ind. m-2)	across tidal levels		tidal levels		tidal levels
TC1	Н	16	16	278	238	1.9	2.07	0.7	0.77
	M	15		240		2.0		0.8	
	L	16		197		2.3		0.8	
TC2	Н	16	15	298	247	2.0	2.13	0.7	0.77
	М	15		236		2.1		0.8	
	L	15		207		2.3		0.8	
TC3	Н	16	16	295	257	2.0	2.23	0.7	0.80
	М	18		240		2.3		0.8	
	L	15		237		2.4		0.9	
ST	Н	16	16	293	269	2.1	2.20	0.8	0.80
	М	17		301		2.2		0.8	
	L	16		212		2.3		0.8	

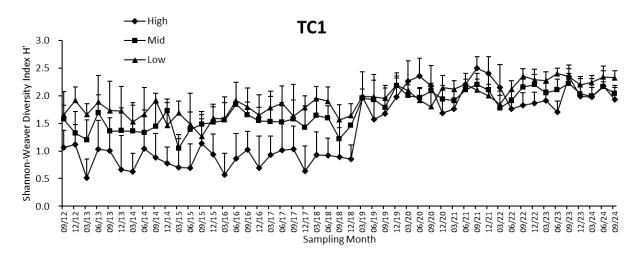


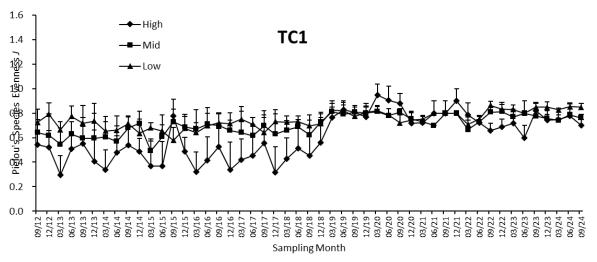




**Figure 3.14** Temporal changes of mean number of species, mean density, Shannon-Weaver Diversity Index (H') and Pielou's Species Evenness (J) (mean + SD)at every tidal level in sampling zone TC1

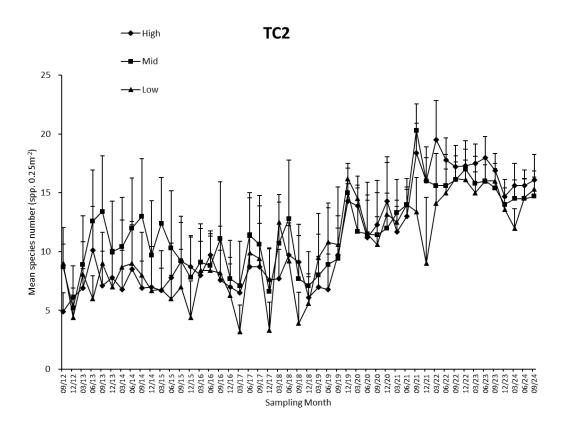


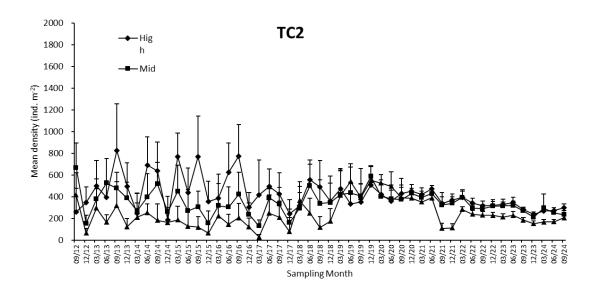




**Figure 3.14(Cont'd)** Temporal changes of mean number of species, mean density, Shannon-Weaver Diversity Index (H') and Pielou's Species Evenness (J) (mean + SD)at every tidal level in sampling zone TC1

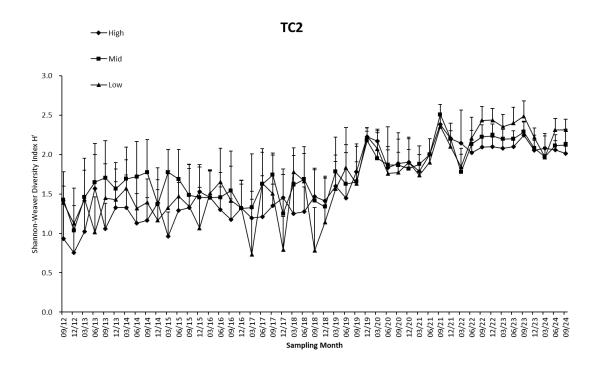


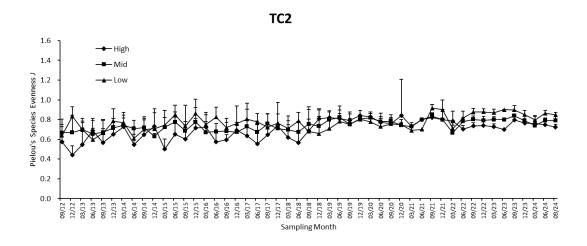




**Figure 3.15** Temporal changes of mean number of species, mean density, Shannon-Weaver Diversity Index (H') and Pielou's Species Evenness (J) (mean + SD) at every tidal level in sampling zone TC2.

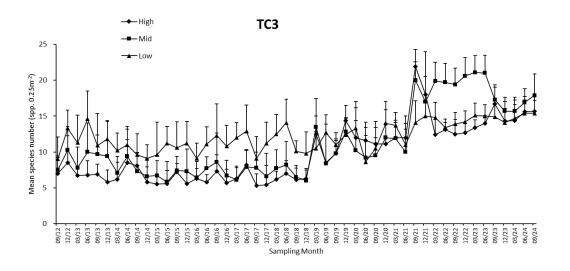


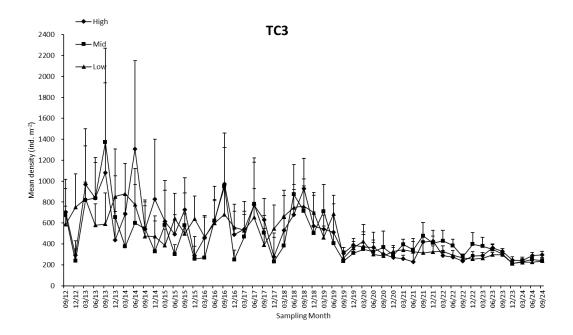




**Figure3.15 (Cont'd)** Temporal changes of mean number of species, mean density, Shannon-Weaver Diversity Index (H') and Pielou's Species Evenness (J) (mean + SD) at every tidal level in sampling zone TC2.

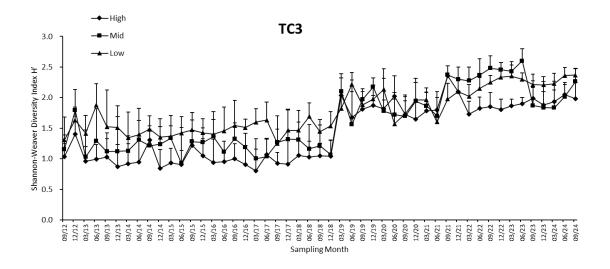


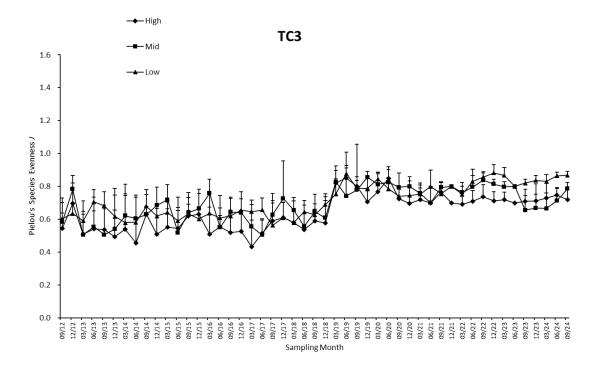




**Figure 3.16** Temporal changes of mean number of species, mean density, Shannon-Weaver Diversity Index (H') and Pielou's Species Evenness (J) (mean + SD) at every tidal level in sampling zone TC3.

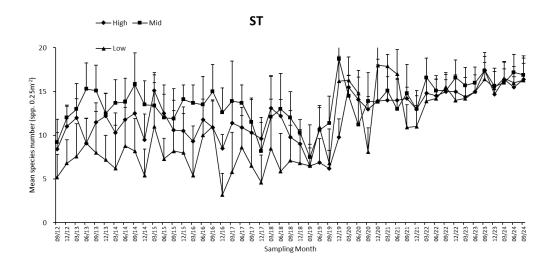


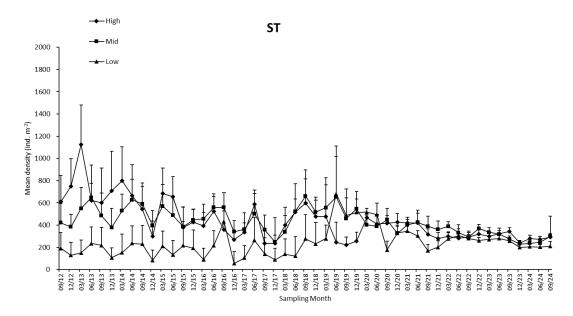




**Figure 3.16 (Cont'd)** Temporal changes of mean number of species, mean density, Shannon-Weaver Diversity Index (H') and Pielou's Species Evenness (J) (mean + SD) at every tidal level in sampling zone TC3.

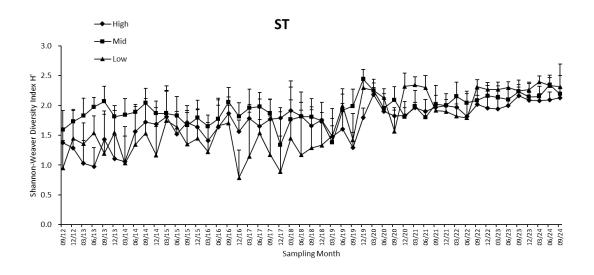


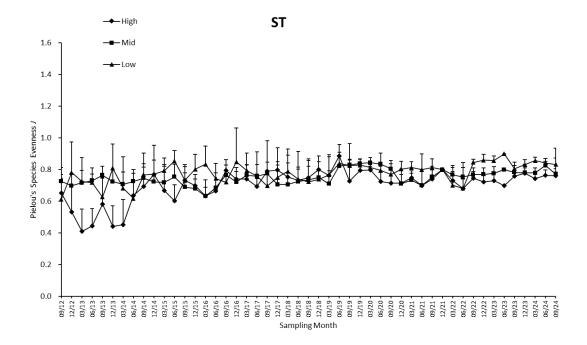




**Figure 3.17** Temporal changes of mean number of species, mean density, Shannon-Weaver Diversity Index (H') and Pielou's Species Evenness (J) (mean + SD) at every tidal level in sampling zone ST.



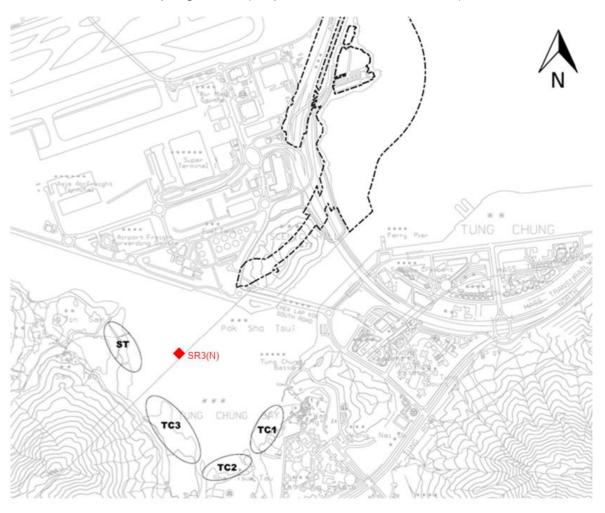




**Figure 3.17(Cont'd)** Temporal changes of mean number of species, mean density, Shannon-Weaver Diversity Index (H') and Pielou's Species Evenness (J) (mean + SD) at every tidal level in sampling zone ST.



Annex I. Location of sampling zones (map from ATKINS China Ltd.)





# Annex II Record of horseshoe crab survey in every sampling zone.

No. Sub.	GPS coordinate	Record of prosomal width (mm)	
Sampling site TC	1 (Search hour = 2 hrs)	Carcinoscorpius rotundicauda	Tachypleus tridentatus
	No record		
	No. of ind.	0	0
Sampling site TC	2 (Search hour = 2 hrs) No record	Carcinoscorpius rotundicauda	Tachypleus tridentatus
	No. of ind.	0	0
Sampling site TC	3 (Search hour = 3 hrs)	Carcinoscorpius rotundicauda	Tachypleus tridentatus
	No record		
	No. of ind.	0	0
Sampling site ST (Search hour = 3 hrs)		Carcinoscorpius rotundicauda	Tachypleus tridentatus
1 M	22°17'012"N 113°55'030"E E 1 113°55'030"E		40.0
2 M	22°17'013"N 113°55'029"E		44.0



No. of ind. 0 2

Ind. #: number of Individuals (individuals in a group are shown at the same row)

<u>Underlined</u>: size of mating pair or large individual (excluded from data analysis)

Sub.: Substratum type; G = Gravel and Boulders, M = Soft mud, S = Sand



## **Annex III** Record of seagrass beds survey in every sampling zone.

Estimated	Estimated				
area (m²)	coverage (%)	)	GPS coordinate		Remark
TC1& TC2	(search hour =	: 2 hrs)			
No record					
TC3 Haloph	hila ovalis <b>(sear</b>	ch hour = 3 h	rs)		
10000	50-60	horizontal	22°17'007"N	113°55'033"E	A horizontal strand of seagrass bed nearby the seaward side of mangrove
10000	50-60	line	22°17'007"N	113°55'033"E	area at tidal level 1.5 m above C.D.
4000	40-50	horizontal	22°17'001"N	113°55'038"E	A horizontal strand of seagrass bed nearby the seaward side of mangrove
4000		line	22°17'001"N	113°55'038"E	area at tidal level 1.5m above C.D.
2000	15-30	horizontal	22°17'007"N	113°55'034"E	A horizontal strand of seagrass bed nearby the seaward side of mangrove
2000		line	22°17'007"N	113°55'034"E	area at tidal level 1.5m above C.D.
ST Zostera	Japonica (sear	ch hour = 3 h	ars)		
05	40.00	horizontal	22°17'012"N	113°55'029"E	A horizontal strand of seagrass bed nearby the seaward side of
25	40-60	line	22°17'012"N	113°55'029"E	mangrove area at tidal level 2.0 m above C.D.
ST Halophi	la ovalis <b>(searc</b>	h hour = 3 hrs	s)		
12000	60.00	horizontal	22°17'018"N	113°55'030"E	A horizontal strand of seagrass bed nearby the seaward side of mangrove
12000	60-80	line	22°17'018"N	113°55'030''E	area at tidal level 1.5 m above C.D.
9000	50-60	horizontal	22°17'017"N	113°55'031"E	A horizontal strand of seagrass bed nearby the seaward side of mangrove

#### Ecological impact mudflat monitoring (Quarterly) at Tung Chung 2024/09



			line	22°17'017"N	113°55'031"E	area at tidal level 1.5 m above C.D.
1000	.00	00.50	horizontal	22°17'015"N	113°55'030"E	A horizontal strand of seagrass bed near the seaward side of mangrove area
10	00	30-50	line	22°17'015"N	113°55'030"E	at tidal level 1.5 m above C.D.
00	900 20-30	horizontal	horizontal	22°17'013"N	113°55'029"E	A horizontal strand of seagrass bed near the seaward side of mangrove area
90	U	20-30	line	22°17'013"N	113°55'029"E	at tidal level 1.5 m above C.D.
80	.0	10-20	horizontal	22°17'012"N	113°55'032"E	A horizontal strand of seagrass bed near the seaward side of mangrove area
00	U	10-20	line	22°17'012"N	113°55'032"E	at tidal level 1.5 m above C.D.
00		40.00	horizontal	22°17'010"N	113°55'032"E	A horizontal strand of seagrass bed near the seaward side of mangrove area
600	10-20	line	22°17'010"N	113°55'032"E	at tidal level 1.5 m above C.D.	



**Annex IV.** Taxonomic resolution of every recorded species of intertidal soft shore community survey.

Kingdom	Phylum	Class	Order	Family	Species
Animalia	Annelida	Polycheata	Phyllodocida	Nereididae	Nereididae spp.
Animalia	Annelida	Polycheata	Sabellida	Sabellidae	Sabellidae imbricatus
Animalia	Arthropoda	Malacostraca	Decapoda	Grapsidae	Gaetice depressus
Animalia	Arthropoda	Malacostraca	Decapoda	Grapsidae	Metopograpsus latifrons
Animalia	Arthropoda	Malacostraca	Decapoda	Grapsidae	Metopograpsus quadridentatus
Animalia	Arthropoda	Malacostraca	Decapoda	Paguridae	Pagurus dubius
Animalia	Arthropoda	Malacostraca	Decapoda	Varuniae	Hemigrapsus penicillatus
Animalia	Arthropoda	Maxillopoda	Sessilia	Balanidae	Balanus amphitrite
Animalia	Cnidaria	Anthozoa	Actiniaria	Diadumenidae	Diadumene lineata
Animalia	Mollusca	Bivalvia	Arcoida	Arcidae	Barbatia virescens
Animalia	Mollusca	Bivalvia	Mytioida	Mytilidae	Brachidontes variabilis
Animalia	Mollusca	Bivalvia	Mytioida	Mytilidae	Xenostrobus atratus
Animalia	Mollusca	Bivalvia	Ostreoida	Ostreidae	Saccostrea cucullata
Animalia	Mollusca	Bivalvia	Venerida	Veneridae	Ruditapes philippinarum
Animalia	Mollusca	Bivalvia	Venerida	Glauconomidae	Glauconome chinensis
Animalia	Mollusca	Bivalvia	Venerida	Veneridae	Anomalocardia squamosa
Animalia	Mollusca	Gastropoda	Archaeogastropoda	Trochidae	Monodonta labio
Animalia	Mollusca	Gastropoda	Archaeogastropoda	Turbinidae	Lunella coronata
Animalia	Mollusca	Gastropoda	Archaeogastropoda	Turbinidae	Lunella granulata
Animalia	Mollusca	Gastropoda	Caenogastropoda	Batillariidae	Batillaria multiformis
Animalia	Mollusca	Gastropoda	Caenogastropoda	Batillariidae	Batillaria zonalis
Animalia	Mollusca	Gastropoda	Caenogastropoda	Potamididae	Pirenella asiatica
Animalia	Mollusca	Gastropoda	Caenogastropoda	Potamididae	Pirenella incisa
Animalia	Mollusca	Gastropoda	Cycloneritimorpha	Neritidae	Clithon faba
Animalia	Mollusca	Gastropoda	Cycloneritimorpha	Neritidae	Clithon retropictus
Animalia	Mollusca	Gastropoda	Cycloneritimorpha	Neritidae	Nerita chamaeleon
Animalia	Mollusca	Gastropoda	Cycloneritimorpha	Neritidae	Nerita lineata
Animalia	Mollusca	Gastropoda	Cycloneritimorpha	Neritidae	Nerita polita
Animalia	Mollusca	Gastropoda	Cycloneritimorpha	Neritidae	Nerita squamulata
Animalia	Mollusca	Gastropoda	Littorinimorpha	Littorinidae	Littoraria articulata
Animalia	Mollusca	Gastropoda	Neogastropoda	Muricidae	Thais clavigera
Animalia	Mollusca	Gastropoda	Neotaenioglossa	Littorinidae	Nodilittorina radiata



Animalia	Mollusca	Gastropoda	Patellogastropoda	Lottiidae	Lottia dorsuosa
Animalia	Mollusca	Gastropoda	Patellogastropoda	Lottiidae	Lottia luchuana
Animalia	Mollusca	Gastropoda	Patellogastropoda	Lottiidae	Nipponacmea concinna
Animalia	Mollusca	Gastropoda	Trochida	Tegulidae	Chlorostoma argyrostomum
Animalia	Mollusca	Gastropoda		Lottiidae	Patelloida pygmaea
Animalia	Mollusca	Polyplacophora	Chitonida	Ischnochitonidae	Lepidozona spp.
Animalia	Nemertea				Nemertea spp.
Animalia	Platyhelminthes				
	•				Platyhelminthes sp.
	0:	0	0.15	O: 11.1	0: /
Animalia	Sipuncula	Sipunculidae	Golfingiida	Sipunculidae	Siphonosoma sp.
Animalia	Sipuncula	Sipunculidae	Golfingiida	Sipunculidae	Sipunculus nudus



Annex V. List of recorded fauna of intertidal soft shore community survey in every sampling zone

time

Sep 2024 Sampling Zone TC1 High tidal level (2.0 m above C.D.)

		1		2		3		4		5		6		7		8		9		10		
Gp	Taxon	Q	С	Q	С	Q	С	Q	С	Q	С	Q	С	Q	С	Q	С	Q	С	Q	С	Sub tota
За	Balanus amphitrite	1	1	0		1						2				1				1	1	8
Bi	Barbatia virescens					3		2		2		2		0		3		1		0		13
Bi	Brachidontes variabilis	0		2		0						1		1						2		6
Bi	Glauconome chinensis			0				0		0		2		0		1		1	1	3		8
Bi	Saccostrea cucullata	33		25		27		32		26		24		22		30		33		21		273
3i	Xenostrobus atratus			1			1	1		1				0		1		2		1		8
С	Gaetice depressus	1		2						0		3	1	2				0				9
С	Metopograpsus latifrons	2		0		2		2		2		3				2	1	0				14
С	Pagurus dubius	0				0		2				0				2	1	1		4		10
G	Batillaria multiformis	1		2					1			2		1		1				3		11
G	Batillaria zonalis	1	1	4			1	2				4		4		2				2		21
Cn	Diadumene lineata	0				0								1		3						4
G	Cellana toreuma			0		4		0		2								2		1		9
3	Chlorostoma argyrostomum			0				1	1	2		1		0		2		1				8
G	Clithon faba	1			1	1			2	3		1		1		0		2		0		12
G	Littoraria articulata			0				1		2				0		2		1	1	2		9

CHKEC

												CHKEC
G	Lottia dorsuosa		1		2	0		0	1	3	2	9
G	Lottia luchuana	1	1	1	1	1	0	1	1 1			8
G	Lunella coronata	2	0	3	0	3	0		3 1	0		12
G	Lunella granulata	1		1	0	0	2	1	2		0	7
G	Monodonta labio	21	18	11	16	16	17	14	20	18	11	162
G	Nipponacmea concinna	2	2	3	0	0	2	2	1	1		13
G	Nodilittorina radiata	1	0		2	1 1 1	1	1		0		7
G	Patelloida pygmaea	1						2	2	2		7
Р	Nereididae spp.				0	2		2	0			4
G	Pirenella asiatica	0	0	0	0	2	1	2 1	2	0	0	8
P	Sabellidae imbricatus	0	3	1 2	1	2	1	l	1	0		11
Po	Lepidozona spp.	1	1 0	3	1 2	1 3	2	2	0	2	1 1	20
Sp	Siphonosoma sp.		1			0		1		1	0	3
-												

Key for faunal groups (Gp):

Ba: Barnacle, Bi: Bivalve, C: Crab, Cn: Cnidarin, Eh: Echiuran, F: Fish, G: Gastropod, Hc: Hermit crab, Ne: Nemertean, Ol: Oligochaete,

P: Polychaete, PI: Platyhelminthes, Po: Polyplacophores, S: Shrimp, Sc: Scaphopods, Sp: Sipunculan

Total

694



Sep 2024	Sampling Zone TC1	Mic	l tida	ıl leve	el (1.	.5 m	abov	/e С.	D.)													
		1		2		3		4		5		6		7		8		9		10		
Gp	Taxon	Q	С	Q	С	Q	С	Q	С	Q	С	Q	С	Q	С	Q	С	Q	С	Q	С	Sub- total
Ва	Balanus amphitrite	0		1		0		3		0		1		1		0		1				7
Bi	Barbatia virescens	1		0										0						0		1
Bi	Brachidontes variabilis	2		3		0		2		0		2		1		0		1				11
Bi	Glauconome chinensis	0						2		0		2		2				1		1		8
Bi	Saccostrea cucullata	1 8		2 5		16		23		18		23		19		21		15		21		199
Bi	Xenostrobus atratus	2				1		1		1		1				0						6
С	Gaetice depressus	1		2	1	1				2				2		1		1		1		12
С	Hemigrapsus penicillatus			1	2	0		0		0		0		1				0		1		5
С	Metopograpsus latifrons	1		0		1		1		0		3	2	0		1		1		1		11
G	Batillaria multiformis	1			1	0		1		2		1	1			0						7
G	Batillaria zonalis	1		7		9		6		13	2	6		11		7		9		10		91
G	Chlorostoma argyrostomum	1				2				0						1		0		1		5
G	Clithon faba			1		1		0		1		0		0	1	0				0		4
G	Clithon retropictus					1		0				0		1		1						3



G Noo G Pat G Pire P Ner Po Lep Sp Sip	oponacmea concinna dilittorina radiata telloida pygmaea enella asiatica reididae spp. pidozona spp. phonosoma sp.	2 3 1 1	1	0 2 4 2 0 1	<ul><li>6</li><li>1</li><li>1</li><li>0</li><li>1</li><li>1</li></ul>	0 1 2 0 0	1 1 0 2	1 3 0	1	0 1 0 0 0	1	2 1 0 1 2		1 2 0 0	1	1 0 2	6 6 11 13 3 5
G Noo G Pat G Pire P Ner Po Lep	dilittorina radiata telloida pygmaea enella asiatica reididae spp. pidozona spp.	_	1	2 4 2	1	1 2	•	1 3	1	0 1	1	1 0 1		2	1	1 0 2	6 6 11 13 3
G Noo G Pat G Pire P Ner	dilittorina radiata telloida pygmaea enella asiatica reididae spp.	_	1	2	1	1	1 1 1 0	1	1	0		1		2	1	1 0	6 6 11 13
G Noo G Pat G Pire	dilittorina radiata telloida pygmaea enella asiatica	_	1	2	1	1	1 1 1	1	1	-		1		2	1	1 0	6 6 11
G Noo	dilittorina radiata telloida pygmaea	_		2	1	1	1			-		2			1	1	6
G Noo	dilittorina radiata	_			1	U	1	U		-		2		1	1	•	6
• •		_			6	U	1	U		-						•	-
G Nip	pponacmea concinna	2		0	6	U	1	U		U						U	Ð
	,	_		^	_	^	4	^		0						0	9
G Ner	rita squamulata	1		0	0	1		1		0		1		3		2	9
G Moi	nodonta labio	8		1	16	16	11	16		13		12	1	12		11	127
G Lun	nella granulata	2		0	2	0	1	0		0		2				0	7
	nella coronata	1		3	0	2	1	2		1		2		1			13
G Lot	ttia dorsuosa	0			0		1 1			1		2		1		2	8
G Litte	oraria articulata	0		5			0			0							5

Key for faunal groups (Gp):

Ba: Barnacle, Bi: Bivalve, C: Crab, Cn: Cnidarin, Eh: Echiuran, F: Fish, G: Gastropod, Hc: Hermit crab, Ne: Nemertean, Ol: Oligochaete,



Sep 2024	Sampling Zone TC1	Lov	v tid	al le	vel (	0.5 m	n abo	ove C	C.D.)													
		1		2		3		4		5		6		7		8		9		10		
Gp	Taxon	Q	С	Q	С	Q	С	Q	С	Q	С	Q	С	Q	С	Q	С	Q	С	Q	С	Sub- total
Ва	Balanus amphitrite	1				2				0		0		0		0		0		1		4
Bi	Barbatia virescens	7		5		9		7		7		13		12	1	9		5		5		80
Bi	Anomalocardiasquamosa	0		0		1		0		0		1		3								5
Bi	Brachidontes variabilis		1					2		0		2		0		1				2		8
Bi	Glauconome chinensis	1										2	1			3				1		8
Bi	Saccostrea cucullata					2		2				0				0		2		0		6
Bi	Xenostrobus atratus			1		2		1		3				2		3			1			13
С	Gaetice depressus					0		0	1			0		3		0		2		1		7
С	Hemigrapsus penicillatus	0				1						2				2		2		0		7
С	Metopograpsus latifrons		1	1			2													1		5
С	Pagurus dubius	2		2	1	1				2		2		2		2		0		1		15
Cn	Diadumene lineata			0		2		2		1		3	1	3		0		1		1		14
G	Batillaria multiformis	8		11		13		15		6		14		14		13		4		11		109
G	Batillaria zonalis											1				1		1		1		4
G	Chlorostoma argyrostomum	1		1		0		2		0				0				2				6
G	Clithon retropictus			0		1		1				3				3				1		9



														Total	492
Sp	Sipunculus nudus	3					0	2	1 0		3	0		1	10
Sp	Siphonosoma sp.			0		1	1		1	1		0			4
o o	Lepidozona spp.	1		0	1		0	1	0			0		0	3
)	Sabellidae imbricatus	2		1	0			1			1	2			7
)	Nereididae spp.	0		2			1		1			0		0	4
3	Nodilittorina radiata	8		9	14	11	9	15	11	1	10	7		2	97
3	Nipponacmea concinna			1	1			0			0			2 1	5
ì	Nerita squamulata	0	1	1	1	0	1	0	2		0	1		2	9
ì	Nerita polita	0	1			2	0	1	0		0			1	5
€	Nerita lineata	1		0			0	2	1		1			1	6
}	Monodonta labio			1	0	3	3	2	2	2	1				14
}	Lunella granulata	0			2		1		1	1			1	0	6
ì	Lunella coronata			1	2	1	1	0	3		0				8
ì	Lottia luchuana	1			2	0	0	0	0		0				3
i	Lottia dorsuosa					1						0		2	3
}	Littoraria articulata	1		1		1		1			1			3	8
															CHKEC

Key for faunal groups (Gp):

Ba: Barnacle, Bi: Bivalve, C: Crab, Cn: Cnidarin, Eh: Echiuran, F: Fish, G: Gastropod, Hc: Hermit crab, Ne: Nemertean, Ol: Oligochaete, P: Polychaete, Pl: Platyhelminthes, Po: Polyplacophores, S: Shrimp, Sc: Scaphopods, Sp: Sipunculan



Sep 2024	Sampling Zone TC2	Hig	h tid	lal le	vel (2	2.0 r	n abo	ove (	C.D.)													
		1		2		3		4		5		6		7		8		9		10		
Gp	Taxon	Q	С	Q	С	Q	С	Q	С	Q	С	Q	С	Q	С	Q	С	Q	С	Q	С	Sub- total
Ва	Balanus amphitrite	0		1						0		1				2				1		5
Bi	Barbatia virescens	1														0						1
Bi	Brachidontes variabilis			1						1		2				0						4
Bi	Glauconome chinensis	2		3		0		1		2		1		0		2		0		3		14
Bi	Saccostrea cucullata	2		3		2		3		2		3		2		25		31		33		282
ы	Saccostrea cucunata	5		3		2		1		6		0		6		23		31		33		202
Bi	Xenostrobus atratus	1		1	1	0		3		2		2		3		1		1				15
С	Gaetice depressus			3		2						0		0				2	1	3		11
С	Hemigrapsus penicillatus	1										0		1	1					3		6
С	Metopograpsus latifrons		1					1						1								3
С	Metopograpsus quadridentatus	3		2		1		2				0				1		1		2		12
Cn	Diadumene lineata		1			2						0		3				3		1		10
G	Batillaria multiformis	1		1		8	0	1		1		5		7		11		7	0	8		95
G	Datiliana multionnis	3		0		0	U	5		1		5		,		11		,	U	0		95
G	Batillaria zonalis	2						2		0		0				1						5
G	Chlorostoma argyrostomum	1		1		3		0		1				1				0		1		8



																		СНКЕС
G	Clithon retropictus					1			1	0		0		0				2
G	Littoraria articulata	2			1	1				1			0	2			1	8
G	Lottia dorsuosa	0				2	1		1			0	0	1	1			6
G	Lunella coronata			2		1	1		1	2				3		2		12
G	Lunella granulata					0	3			1			1	0				5
0	Manadanta lahia	1		1		1	1		1	0		2	40	40		45		454
G	Monodonta labio	4		2		8	8		2	8		0	16	18		15		151
G	Nerita squamulata	1		3			1	1	1	0		1	1			3		12
G	Nipponacmea concinna	2		1		1			3			2	1	1		1		12
G	Nodilittorina radiata	1			1					1		1						4
G	Patelloida pygmaea			0			1		3	0		0	1			0		5
G	Pirenella asiatica	0	;	3 2							1	1	0			2		9
G	Pirenella incisa	2		0		1						3		3		0		9
Ne	Nemertea sp.	0		1 1		1	1			0		1	3	1	1	1		11
Po	Lepidozona spp.			1		0	3		2	1		3	0	0		1		11
Sp	Siphonosoma sp.	1		2		3	2		1	1		1	2	1		2	1	17
																To	tal	745

Key for faunal groups (Gp):

Ba: Barnacle, Bi: Bivalve, C: Crab, Cn: Cnidarin, Eh: Echiuran, F: Fish, G: Gastropod, Hc: Hermit crab, Ne: Nemertean, Ol: Oligochaete,



Sep 2024	Sampling Zone TC2	Mid tid	al lev	el (1.	.5 m	abov	/e C.	D.)													
		1	2		3		4		5		6		7		8		9		10		_
Gp	Taxon	Q C	Q	С	Q	С	Q	С	Q	С	Q	С	Q	С	Q	С	Q	С	Q	С	Sub- total
Ва	Balanus amphitrite		2		0		1				0		3		0				1		7
Bi	Barbatia virescens	1	2								0		2				1				6
Bi	Brachidontes variabilis	2	3				3	1			1		1				3				14
Bi	Glauconome chinensis	1	0		2				1		0		3		2		2				11
Bi	Saccostrea cucullata	20	14		17		22		23		23		21	1	24		15		18		198
Bi	Xenostrobus atratus	2	2		0		1	1	2	1	2				0		2		3		16
С	Gaetice depressus	1	1		3		3		1				1		2		0		1		13
С	Metopograpsus latifrons		0						2				1				3		2		8
С	Pagurus dubius						0		0				0		3		0		0		3
Cn	Diadumene lineata		1		1				0		1				1		0		0		4
G	Batillaria multiformis	1	3		1		6		5		2		2		1		6		9		36
G	Batillaria zonalis	8	5		8		7		5		7		7		24		4		6		81
G	Clithon faba	0	1		2		1		0		2		3		2		2		2		15
G	Clithon retropictus	1			1		0				0				1		3		1		7
G	Littoraria articulata	0	1		3		3		1						3		1				12



															Total	589
Sp	Sipunculus nudus			1	0		1	1	2	1	0		0		0	6
Po	Lepidozona spp.	0		1	1		1	0	0		1		0			4
Ne	Nemertea spp.	0					4	0	2	0			1		2	9
G	Pirenella incisa	0		1	1			1	1	1	2					7
G	Patelloida pygmaea	1		0			1	1	0	3				1	1	8
G	Nodilittorina radiata	1		3											3	7
G	Nipponacmea concinna	2	1	0	0		1		2	1	0		3		0	10
G	Monodonta labio	7		9	8	1	14	1 9	8	1 10	11	1	8		6	94
G	Lunella granulata	1			0			0			0		0		1	2
G	Lunella coronata			2	1		1	0	1	0	1		2			8
G	Lottia dorsuosa	1			0		0			1	0		0		1	3
		_														CHKE

Ba: Barnacle, Bi: Bivalve, C: Crab, Cn: Cnidarin, Eh: Echiuran, F: Fish, G: Gastropod, Hc: Hermit crab, Ne: Nemertean, Ol: Oligochaete,



		a. 101	GI (U	.5 111	abo	ve C	.D.)													
1		2		3		4		5		6		7		8		9		10		
Q	С	Q	С	Q	С	Q	С	Q	С	Q	С	Q	С	Q	С	Q	С	Q	С	Sub- total
0		2		2		2		0		3		3		2		3		2		19
2	1							1												4
13	1	15		16		14		15		16		17		8		9		11		135
0		2				2				0				2						6
		1		1		1				3		0		3		2				11
								0				2		1		3		3		9
		2	1	1		2				1						2		0		9
2			1	1	1		1	1	1	1		2		0		2		1		14
		1		1		1	1							2		2		2		10
3		0				0		2			1	1						2		9
								1				0		2						3
2	1	1	1	3		0	1	2		3		1		0		1				16
		0				0		1		0				2				1		4
11		10		8		6		8		10		8		11		12		15		99
		1		2		1				6		3		4		2		1		20
	Q 0 2 13 0	Q C 0 2 1 13 1 0 2 3	Q C Q  0 2 2 1 13 1 15 0 2 1 2 2 2 1 3 0	Q C Q C  0 2 2 1 13 1 15 0 2 1 2 1 2 1 3 0	Q C Q C Q  0 2 2 2 1 13 1 15 16 0 2 1 1 1 1 2 1 1 2 1 1 3 0  2 1 3 0 11 10 8	Q       C       Q       C       Q       C         0       2       2       2         2       1       1       16         13       1       15       16         0       2       1       1         2       1       1       1         2       1       1       1         3       0       1       1         2       1       1       3       0         11       10       8       8	Q       C       Q       C       Q       C       Q         0       2       2       2       2         2       1       1       16       14         0       2       1       1       1         1       1       1       1       1         2       1       1       1       1         2       1       1       1       1         3       0       0       0       0         1       1       1       3       0       0         1       1       1       3       0       0         2       1       1       3       0       0         0       0       0       0       0         11       10       8       6	Q       C       Q       C       Q       C       Q       C         0       2       2       2       2       2         2       1       15       16       14       0         2       1       1       1       1         1       1       1       1       1         2       1       1       1       1         3       0       1       1       1         1       1       1       3       0       1         0       0       0       0       0         11       10       8       6       6	Q       C       Q       C       Q       C       Q       C       Q         0       2       2       2       2       0       0       1       2       1       1	Q       C       Q       Q	Q       C        Q       C       Q       C       Q       C       Q       C       Q       C       Q       C       Q       C       Q       Q       C       Q       Q	Q       C        Q       C       Q       C       Q       C       Q       C       Q       C       Q       Q       Q       Q       Q       Q       Q       Q       Q	Q       C        Q       C       Q       C       Q       C       Q       C       Q       C       Q       C       Q       C       Q       Q       Q       C       Q	Q       C        Q       C       Q       C       Q       C       Q       C       Q       C       Q       C       Q       C       Q       C       Q       C       Q	Q       C        Q       C       Q       C       Q       C       Q       C       Q       C       Q       C       Q       C       Q       C       Q       C       Q	Q       C        Q       C       Q       C       Q       C       Q       C       Q       C       Q       C       Q       C       Q       C       Q       C       Q	Q       C        Q       C       Q       C       Q       C       Q       C       Q       C       Q       C       Q       Q       Q       Q       Q       Q       Q	Q       C        Q       C       Q       C       Q       C       Q       C       Q       C       Q       C       Q       C       Q       Q       Q       Q       Q	Q       C        Q       C       Q       C       Q       C       Q       C       Q       C       Q       C       Q       Q       C       Q       Q       Q       Q	Q       C        Q       C       Q       C       Q       C       Q       Q       Q       Q       Q       Q       Q       Q       Q       Q       Q       Q       Q

CHKEC

															Total	518
Sp	Sipunculus nudus	1				0			1		1	1	0	0	0	4
Sp	Siphonosoma sp.	1		0		0		0			0	0			2	3
Po	Lepidozona spp.	2		2		0		0	2		0		0	0		6
G	Pirenella incisa	1		1		0	1	1	2		0	2	1	1	1	11
G	Patelloida pygmaea	0				0					1	3	1			5
G	Nodilittorina radiata			2				2	0				3		3	10
G	Nipponacmea concinna	0		3				3	0			0		2	0	8
G	Monodonta labio	3		0		3		0			2		2		2	12
G	Lunella granulata	2	1	3	1	2	1	1	2			6	8	11	7	45
G	Lunella coronata	3		0		2	1	0			3	0	3	1	1	14
G	Lottia dorsuosa	0		2		2		2				3	1	2	2	14
G	Littoraria articulata			0		3		0	1	1	1	3		2	0	11
G	Clithon retropictus	0		2		2		0				2	0	1	0	7
																CHKEC

Key for faunal groups (Gp):

Ba: Barnacle, Bi: Bivalve, C: Crab, Cn: Cnidarin, Eh: Echiuran, F: Fish, G: Gastropod, Hc: Hermit crab, Ne: Nemertean, Ol: Oligochaete,



**Annex V (Cont'd)**. List of recorded fauna of intertidal soft shore community survey in every sampling zone

Sep 2024	Sampling Zone TC3	Hig	h tid	lal lev	/el (2	2.0 m	abo	ove C	:.D.)													
		1		2		3		4		5		6		7		8		9		10		
Gp	Taxon	Q	С	Q	С	Q	С	Q	С	Q	С	Q	С	Q	С	Q	С	Q	С	Q	С	Sub- total
Bi	Barbatia virescens	2				3				3				2		0		0				12
Bi	Brachidontes variabilis			0				0				0				0						3
Bi	Glauconome chinensis	3	1	0		1		0		1		0		1		2		1		1		11
Bi	Saccostrea cucullata	31		33		25		31		25		24		33	2	24		30		33	2	277
Bi	Xenostrobus atratus	3		0		0		0		0		0		3		0		2		3		14
С	Gaetice depressus	1		0		0		0	1	0		0	1	2	2	5	2	2		2	2	10
С	Metopograpsus latifrons	2	1			1				3	1				1			5				12
С	Pagurus dubius			0				0				0		0		5		2		1		4
G	Batillaria multiformis	1		1		1		1		2		1		2		1	1	2	1	2		13
G	Batillaria zonalis	3	1	0		0		2	1	1	1	0			2			0		2	2	6
G	Clithon oualaniensis	1		1				1				1		1		2	2			1		6
G	Clithon retropictus	0		1		2		3		1	1	1				1		1				10
G	Littoraria articulata	2		1	1	1	1	1		1		1		1			1	1	2	1		20



															Total	718
기	Platyhelminthes	1	3	0	3	0		3		0	1	3			0 1	13
)	Sabellidae imbricatus	3	1	0	1	0		1	1	0				2	0	13
)	Perinereis sp.	1		3		3	1			0					0	13
	Nereididae spp.	3										1	2	2	2	13
}	Thais clavigera			0		0								1		3
ì	Pirenella incisa	1	4	1	4	3		4		3		1		0	3	17
}	Patelloida pygmaea	1		1		1						0			2	7
i	Nodilittorina radiata		1	1	1	1	1	1		1		2			1	14
i	Nipponacmea concinna			2		2								2		8
i	Nerita squamulata			2		2								2		17
	Nerita polita	1								2		3		1	2	15
3	Nerita chamaeleon			1		3	1			0				0		4
i	Monodonta labio	18	26	8	26	14		26		11	1	9		14	13	155
}	Lunella granulata	3	1		1			1	1	1					1	10
3	Lunella coronata	2	1 1	1	2	2	1	1				3	2	5		18
		-														СН

Ba: Barnacle, Bi: Bivalve, C: Crab, Cn: Cnidarin, Eh: Echiuran, F: Fish, G: Gastropod, Hc: Hermit crab, Ne: Nemertean, Ol: Oligochaete,



**Annex V (Cont'd)**. List of recorded fauna of intertidal soft shore community survey in every sampling zone

Sep 2024	Sampling Zone TC3	Mic	l tida	ıl lev	el (1	.5 m	abo	ve C.	D.)													
		1		2		3		4		5		6		7		8		9		10		
Gp	Taxon	Q	С	Q	С	Q	С	Q	С	Q	С	Q	С	Q	С	Q	С	Q	С	Q	С	Sub- total
Ва	Balanus amphitrite	0		1		1		2		1		0		1		0		0		0		6
Bi	Barbatia virescens	0		2						2		0						1				5
Bi	Brachidontes variabilis	1		0				0				1		1		1						4
Bi	Glauconome chinensis	2		3		3		1		3		2		3	1	2		2				22
Bi	Saccostrea cucullata	22		21		22		19		25		19		26		20		17		22		213
Bi	Xenostrobus atratus	2				0				0		2				1		2		3		10
С	Gaetice depressus	0	1	2		3				3	1	0	1	2						2		15
С	Metopograpsus latifrons	3				0		0		0		3				2		0	1	2		11
G	Batillaria multiformis	1		1							1	3		1		6		6				19
G	Batillaria zonalis	2		1	1	5				5		1		1	1					2		19
G	Clithon faba	2				0		0		0		2				2	1	0				7
G	Clithon oualaniense			0										0			1	0		1		2
G	Clithon retropictus	2		1								2		2		1		0	1			9
G	Littoraria articulata	1				2		1		2		1		1						2		10



															Total	601
р	Sipunculus nudus		2	2	1	2				2			1		3	13
р	Siphonosoma sp.				1							1	0			2
	Lepidozona spp.	0	1		0			0		1		3	1		1	7
	Sabellidae imbricatus	0	1		0			0		1						2
	Nemertea spp.	0						0				1			1	2
	Pirenella incisa	2	1	0	0	2		2		1	1	1	1		0	11
	Pirenella asiatica	1	1 0	1	1	1	1	1	1	0			3		0	11
	Patelloida pygmaea	0			1		1	1				3				6
	Nodilittorina radiata	1	1	1	1	1		2		1		1			3	12
	Nipponacmea concinna	0		2	2	2		0	1			1	3			11
	Nerita squamulata					1						1	0		2	4
	Nerita polita	2			1			2		1			1	1	1	9
	Nerita lineata		2	0	0	1				2		1	1			7
	Nerita chamaeleon	2			0			2				1	2		1	8
	Monodonta labio	11	12	8	7	10		11		14	1	5	9		13	101
	Lunella granulata	1		2	5	2		1				4	4		1	20
	Lunella coronata	2	0	3	0	3		2		0		0			1	11
	Lottia dorsuosa	2	2	1		1		2		2			2		0	12

Ba: Barnacle, Bi: Bivalve, C: Crab, Cn: Cnidarin, Eh: Echiuran, F: Fish, G: Gastropod, Hc: Hermit crab, Ne: Nemertean, Ol: Oligochaete,



Sep 2024	Sampling Zone TC3	Low t	idal lev	el (0	.5 m	abo	ve C	C.D.)	)												
		1	2		3		4		5		6		7		8		9		10		
Gp	Taxon	Q (	C Q	С	Q	С	Q	С	Q	С	Q	С	Q	С	Q	С	Q	С	Q	С	Sub- total
Ва	Balanus amphitrite	1	3		2				3		3		0				1				13
Bi	Barbatia virescens	13	11		17		8		16		14		14		12		11		12		128
Bi	Anomalocardia squamosa		1		0		0		1		1		1		0				3		7
Bi	Ruditapes philippinarum	0					2				2		2		2		0				8
Bi	Brachidontes variabilis	0	2		0				2				3				0		0		7
Bi	Glauconome chinensis	3	2				0		0				0		0		1		2		8
Bi	Saccostrea cucullata	2	0		0				0		2		1				0				5
Bi	Xenostrobus atratus	2			0		0						1		0		4		1		8
С	Gaetice depressus	0			2	1	1				3		1		1		0		0		9
С	Metopograpsus latifrons	0	3		1		2	1	3		2		1		0	1	0		1		15
С	Pagurus dubius	6	13		11		8		11		9		5		7		8		10		88
G	Batillaria multiformis	5	4		3		7		8		5		2		7		2		8		51
G	Batillaria zonalis	2			0		0				0		0		0		2				4
G	Clithon oualaniensis		0		1				0				3						2		6
G	Littoraria articulata	1	2				1		1		1				1		1		2		10



																Total	593
Sp	Sipunculus nudus	3	3	1		2		3	0	1	1	2		3		0	19
Sp	Siphonosoma sp.	3	3	2	1	0	1	3		1		0	1	3		1	19
Р	Sabellidae imbricatus	0		0		1			0	0		1		0		2	4
Р	Nereididae spp.	2		2		2	1		1			0	1	2		0	11
G	Pirenella incisa					0			1	2		0					3
G	Patelloida pygmaea	2	1	1		2			2	1		2					11
G	Nipponacmea concinna	3	4					2	3	1				1		0	14
G	Monodonta labio	2	3	3	1	0		3		1		0		2			15
G	Lunella granulata		3	3		4		7	5	1		1		5	1	3	33
G	Lunella coronata	12	10	7		9		10	11	11		6		9		8	93
G	Lottia dorsuosa	1	0	2		0		0	0	0		0		1		0	4
																	СНКЕС

Ba: Barnacle, Bi: Bivalve, C: Crab, Cn: Cnidarin, Eh: Echiuran, F: Fish, G: Gastropod, Hc: Hermit crab, Ne: Nemertean, Ol: Oligochaete,



**Annex V (Cont'd)**. List of recorded fauna of intertidal soft shore community survey in every sampling zone

Sep 2024	Sampling Zone ST	High	h tidal le	evel (2	.0 m																
Sep 2024	Sampling Zone ST	abo	ve C.D	)																	
		1	2		3		4		5		6		7		8		9		10		
Gp	Taxon	Q	C C	) C	Q	С	Q	С	Q	С	Q	С	Q	С	Q	С	Q	С	Q	С	Sub- total
Ва	Balanus amphitrite	2	0		2		0		1		1		0		0				2		8
Bi	Barbatia virescens		0			1			1				1				2				5
Bi	Brachidontes variabilis	1			1		2		3								0		1		8
Bi	Glauconome chinensis	1	3		1				3		3		1				1		2		15
Bi	Saccostrea cucullata	31	2	0	25		31		34		24		24		25		30		31		275
Bi	Xenostrobus atratus		3				0		2		2		0		0		0				7
С	Gaetice depressus						3				0		0		3		0				6
С	Metopograpsus latifrons				1	1		1								1	0		1		5
С	Pagurus dubius	2											3	1			2				8
Cn	Diadumene lineata		0		2		2		2		2	1	0		2		1				12
G	Batillaria multiformis	5	1	0	14		11		3		4		2		6		8		16		79
G	Batillaria zonalis	0	3		0		0		3		2		0		0				0		8
G	Cellana toreuma	1	0		3		2						3		1		2		2		14



			_														СНК
G	Clithon faba	2		2		2		2	1	0	0	0			0		9
G	Clithon retropictus	0		1		3		4	3		0		0	1	0		12
G	Littoraria articulata	1		3		1		0		3	0	0	1		1		10
G	Lottia dorsuosa	4	1	4			1		4	1	2					1	18
G	Lunella coronata	1				1			1	3	3				1		10
G	Lunella granulata			1					0		0		2				3
G	Monodonta labio	12		8		12		13	14	17	9	11	15		9		120
G	Nerita chamaeleon	1		1				1	2	0	0	1	2				8
G	Nerita polita			1	1			0		1	2	0	3				8
G	Nipponacmea concinna	1				1		2	0	3	2	2	2		2		15
G	Nodilittorina radiata	0		3	1	0	1	2	0	1	1		2		0		11
G	Patelloida pygmaea	4		0				3			2	3					12
G	Pirenella incisa	0		2		0		2	0	0	2	2	2		0		10
Р	Sabellidae imbricatus	0		3		0		0		2	1	0			0		6
Po	Lepidozona spp.	1		1		1		2			0	2	0		1		8
Sp	Sipunculus nudus			2				3			0	3	3				11
Sp	Siphonosoma sp.	2		0		2		1		0	1	1	3		2		12
															Tota	1 7	733

Ba: Barnacle, Bi: Bivalve, C: Crab, Cn: Cnidarin, Eh: Echiuran, F: Fish, G: Gastropod, Hc: Hermit crab, Ne: Nemertean, Ol: Oligochaete,



**Annex V (Cont'd)**. List of recorded fauna of intertidal soft shore community survey in every sampling zone

Sep 2024	Sampling Zone ST	Mid tidal level (1.5 m above C.D.)																				
		1		2		3		4		5		6		7		8		9		10		
Gp	Taxon	Q	С	Q	С	Q	С	Q	С	Q	С	Q	С	Q	С	Q	С	Q	С	Q	С	Sub- total
Bi	Barbatia virescens	2		1		1				1		1				2		1		1		10
Bi	Glauconome chinensis			1		0				1		0				0		0		0		2
Bi	Brachidontes variabilis			3		0		3		3				0		0				2		11
Bi	Saccostrea cucullata	17	1	16		18		23		16		19		21		25		22		26		204
Bi	Xenostrobus atratus	1	1	1		1		3		1		3		3		0		1		0		15
С	Gaetice depressus			2		2		1		3				4		2				1		15
С	Metopograpsus latifrons					1								3		3				1		8
С	Pagurus dubius	2				2		1		1				4	1	1	1	2				15
G	Batillaria multiformis	2	1	2				2				3		3		1						14
G	Batillaria zonalis					2		0				1		2		1		3				9
G	Chlorostoma argyrostomum	3		2	1			2		2	1	3		2	1	0		0		0		17
G	Clithon faba			0		0		1		0		1		0		0		1		0		3
G	Clithon oualaniense			2	1	2			1	1		2		2		2		2				15
G	Clithon retropictus	2		3		1		0		3		0		2		0				1		12
G	Littoraria articulata	3		2		0						0		0		2		1		0		8

CHKEC
-------

																Total	752
unculus nudus	3		0		0		0		0	1		0	0		1	0	5
honosoma sp.	3		2		0		2		2	2		1	1				13
oidozona spp.	1						2			0						2	5
bellidae imbricatus	1		2				1		2	0			3		3		12
mertea spp.						2	4	2		3			2				13
enella incisa	1	1	2		4				1	1			3	2	4		19
telloida pygmaea					2		3								2		7
dilittorina radiata			2	1	1				2				3		2		11
ponacmea concinna	1	1					1								4		7
rita squamulata													1		3		4
rita lineata	0				2					2	1	0	1			2	8
rita chamaeleon	1		1	1	1	2	0		1	0		2	2		2	0	13
nodonta labio	11		12		8		6		9	7		8	13		15	161	250
nella granulata	3				3					1		3	2		0	1	13
nella coronata	1		2		1				1				0		2	2	9
tia dorsuosa					0		1			1		1	1		0	1	5
																	СНКЕС

Key for faunal groups (Gp):

Ba: Barnacle, Bi: Bivalve, C: Crab, Cn: Cnidarin, Eh: Echiuran, F: Fish, G: Gastropod, Hc: Hermit crab, Ne: Nemertean, Ol: Oligochaete,



Annex V (Cont'd). List of recorded fauna of intertidal soft shore community surveys in every sampling zone

Sep 2024	Sampling Zone ST	Low	tidal le	evel (	).5 m	abo	ve C	:.D.)													
-		1	2		3		4		5		6		7		8		9		10		
Gp	Taxon	Q	C Q	С	Q	С	Q	С	Q	С	Q	С	Q	С	Q	С	Q	С	Q	С	Sub-
	Taxon	Q	<u> </u>		Q		Q		Q		Q		Ġ.		Q		Q		ų.		total
Ва	Balanus amphitrite		1		1				1		5		1				5		1		15
Bi	Anomalocardia squamosa	0	0		1				1				3						0		5
Bi	Barbatia virescens	7	2		2				4				7				7		2		31
Bi	Brachidontes variabilis	2	2				2		2						1				3		12
Bi	Glauconome chinensis	1	3		1		2		1		1		0		1		1		3		14
Bi	Saccostrea cucullata	0	1		3		2		3		2		2				1		1		15
Bi	Xenostrobus atratus	2	0		0		3		0								1		0		6
С	Gaetice depressus	1					2		1				3		0			1			8
С	Hemigrapsus penicillatus				0	1	1						0				0				2
С	Metopograpsus latifrons	3	3		2		1				2						0		1		12
С	Metopograpsus quadridentatus		1		3		2						0		0				1		7
Cn	Diadumene lineata	1	1		1		3				0		0		0				2		8
G	Batillaria multiformis		3		2				2		3				1			1	3		15
G	Batillaria zonalis	12	16	6	15		14		15		13		15		15		16		21		152

CHKEC

														СНКЕС
G	Chlorostoma argyrostomum	0	1			0	1	0		2	1	2	1	8
G	Clithon faba	3	3			1	0	2	3	1		0	3	16
G	Lottia dorsuosa					2		1		1		1		5
G	Lunella coronata	2	1	2		1	0	2	0	1		0	1	10
G	Lunella granulata	1	2	2		1	2	0	2	1		1	1	13
G	Monodonta labio	7	10	8	1	11	7	11	9	5		8	21	98
G	Nerita lineata	3	0	0		3			3	0		1	0	10
G	Nerita squamulata	0	0	2		3		0		0		2	0	7
G	Nipponacmea concinna		3	2				1	2				1	9
G	Nodilittorina radiata		4			1		2		2		4	4	17
G	Patelloida pygmaea		1				1		1	1			1 1	6
G	Pirenella incisa	0		3		0	1	0	1			1		6
Ne	Nemertea spp.	2	0					0	2	0			0	4
Р	Sabellidae imbricatus						1					0		1
Po	Lepidozona spp.	0		0						1		1		2
Sp	Siphonosoma sp.	3		3			0	0		2		1		9
Sp	Sipunculus nudus	1		3		0	1	0	0	0		3		8
													Total	531

Key for faunal groups (Gp):

Ba: Barnacle, Bi: Bivalve, C: Crab, Cn: Cnidarin, Eh: Echiuran, F: Fish, G: Gastropod, Hc: Hermit crab, Ne: Nemertean, Ol: Oligochaete,

P: Polychaete, PI: Platyhelminthes, Po: Polyplacophores, S: Shrimp, Sc: Scaphopods, Sp: Sipunculan

End of the report