


LCA-PP2 - Pillar Point Upland Fringe Landscape



LCA-PP10 – Lung Mun Road Highway Corridor Landscape



LCA-PP12 – Pillar Point Mixed Modern Institutional Urban Landscape



LCA-PP13 – Pillar Point Mixed Modern Industrial Urban Landscape

В	SECOND ISSUE	LFM	08/23
Α	FIRST ISSUE	LFM	06/22
Rev	Description	Ву	Date

Consultan

ARUP

Project title

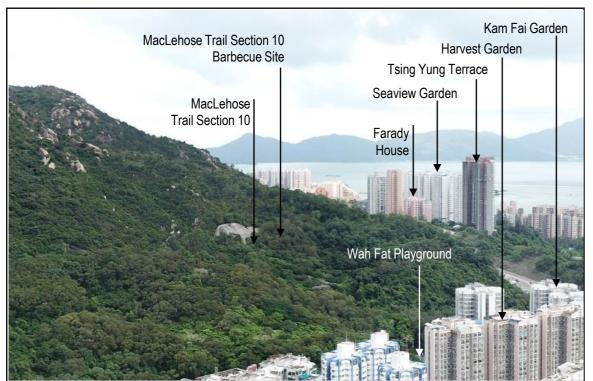
Agreement No. CE 65/2021(HY) Tuen Mun Bypass - Investigation

Drawing titl


LANDSCAPE CHARACTER AREAS PHOTOGRAPHS – PILLAR POINT

Drawing	no.	FIGL	JRE '	11.6.1	Rev. B
Drown	RY	Date	06/22	Checked	Approved SK
Scale	NTS			Status	IMINARY
		0.0	DUDIOLIT	DEGERMEN	





LCA-TM2 – Tuen Mun Upland Fringe Landscape



LCA-TM11 – Tuen Mun Residential Urban Landscape



LCA-TM4 - Tuen Mun Upland Landscape

С	THIRD ISSUE	LFM	08/23
В	SECOND ISSUE	LFM	04/23
Α	FIRST ISSUE	LFM	06/22
Rev	Description	Ву	Date

Consultant

ARUP

Project title

Agreement No. CE 65/2021(HY) Tuen Mun Bypass - Investigation


Drawing title

LANDSCAPE CHARACTER AREAS PHOTOGRAPHS – TUEN MUN


Drawn RY Date 06/22 Checked AW Approved SK Scole NTS Status PRELIMINARY	Drawing		IGURE 1	1.6.2	Rev. C
	Drown	RY	Date 06/22	Checked	Approved SK
	Scale	NTS	•		MINARY








LCA-LT4 – Lam Tei Upland Landscape



LCA-LT3 - Lam Tei Rural Landscape



Consultant

ARUP

oject title

Agreement No. CE 65/2021(HY) Tuen Mun Bypass - Investigation

Drawing title


LANDSCAPE CHARACTER AREAS PHOTOGRAPHS – LAM TEI

,	F	IGU	RE 1	1.6.3		В
Drown	RY	Dote	06/22	Checked AW	Ap	oproved SK
Scale	NTS			Stotus PREL	M	INARY
		CC	PYRIGHT	RESERVED		





LCA-NL8 - Northern Landfall Maritime Landscape



LCA-NL10 – Northern Landfall Highway Corridor Landscape



LCA-NL13 – Northern Landfall Mixed Modern Industrial Urban Landscape

С	REVISION	LFM	08/23
В	REVISION	LFM	06/23
Α	FIRST ISSUE	LFM	04/23
Rev	Description	Ву	Date

Consultant

ARUP

Project title

Agreement No. CE 65/2021(HY) Tuen Mun Bypass - Investigation

Drawing title

LANDSCAPE CHARACTER AREAS PHOTOGRAPHS – NORTHERN LANDFALL

	F	IGURE 1	1.6.4	C
Drawn	RY	Date 06/22	Checked AW	Approved SK
Scale	NTS	•	Stotus PREL I	MINARY
		COPYRIGHT	RESERVED	

